

MAPI - EXISTING AND PROPOSED PARKLAND

Official Community Plan Last Updated: March 11, 2025

Draft - Subject to further and more detailed review



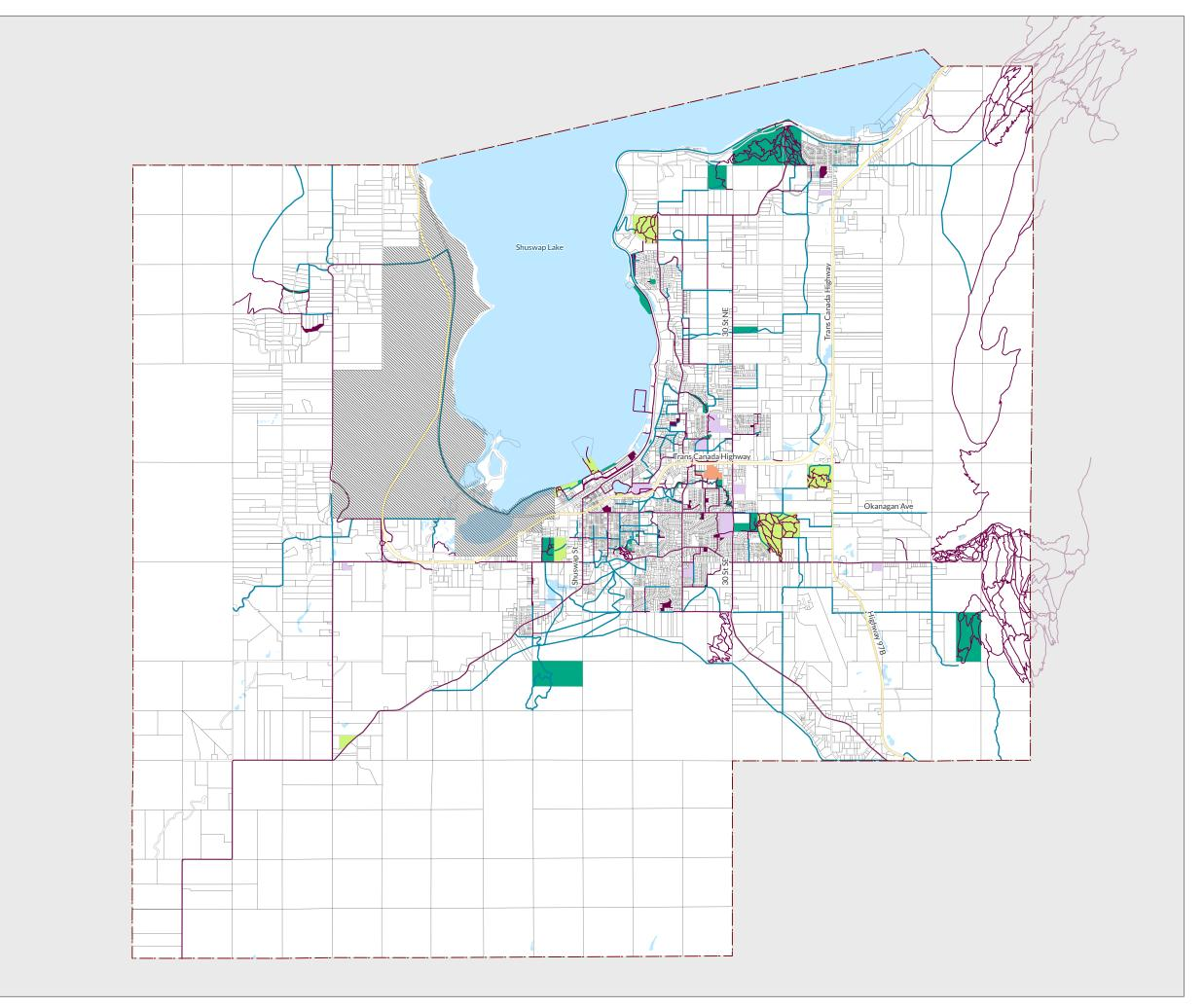
Parcels

Highways

City Boundary

IR/First Nations Lands

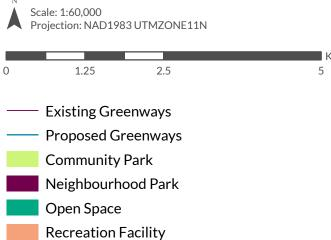
Recreation Facility



MAP J - EXISTING AND PROPOSED GREENWAYS

Official Community Plan Last Updated: March 11, 2025

Draft - Subject to further and more detailed review



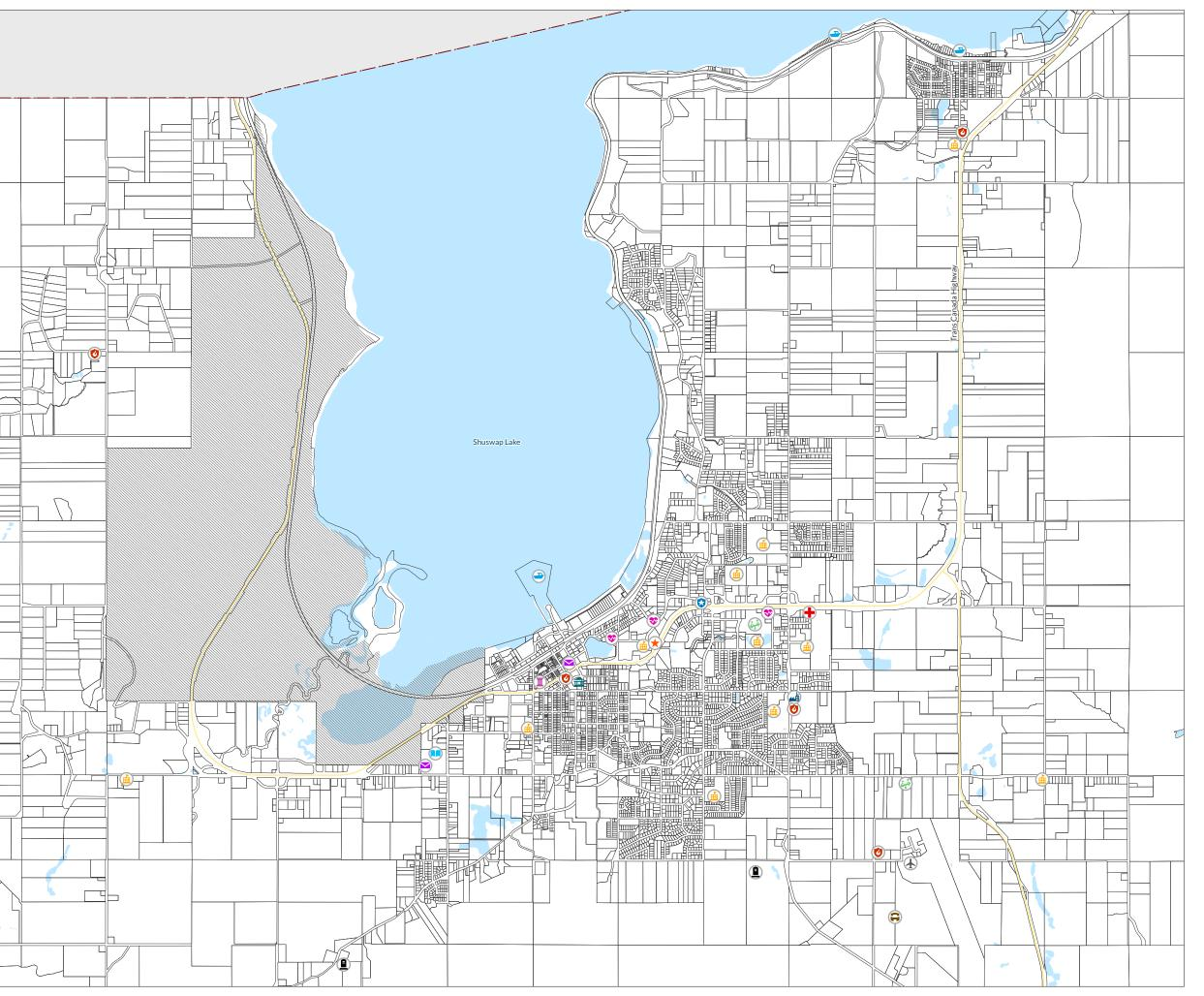
Parcels

- Highways

Schools

City Boundary

IR/First Nations Lands
Watercourse/Wetland/Lake

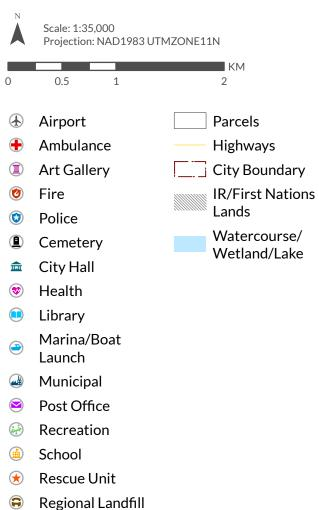


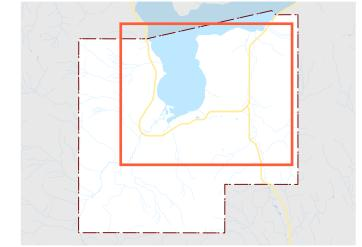
Official Community Plan

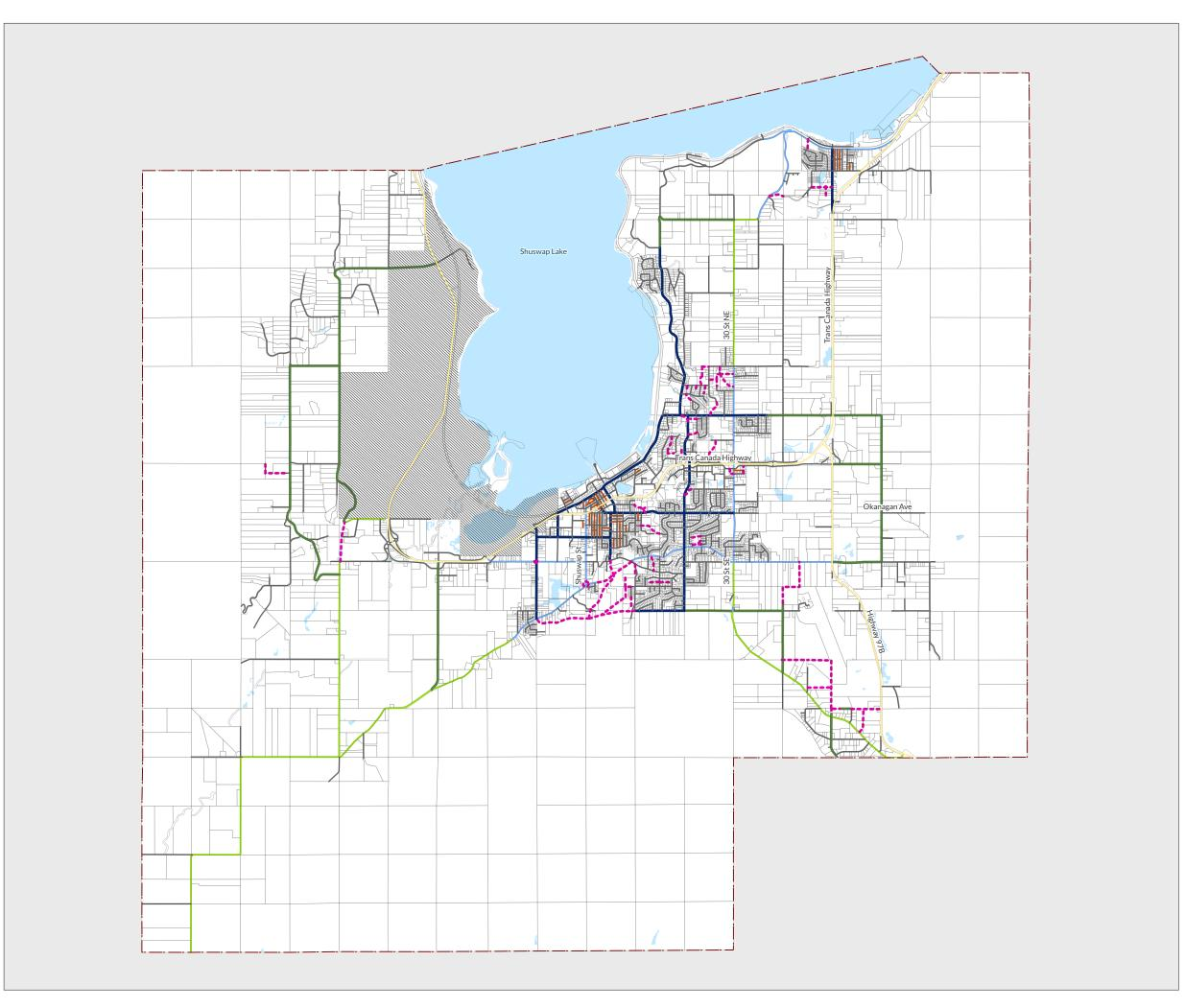
MAP K - COMMUNITY FACILITIES

Last Updated: March 11, 2025

Draft - Subject to further and more detailed review








MAP L - ROAD NETWORK PLAN

Official Community Plan Last Updated: March 11, 2025

Draft - Subject to further and more detailed review



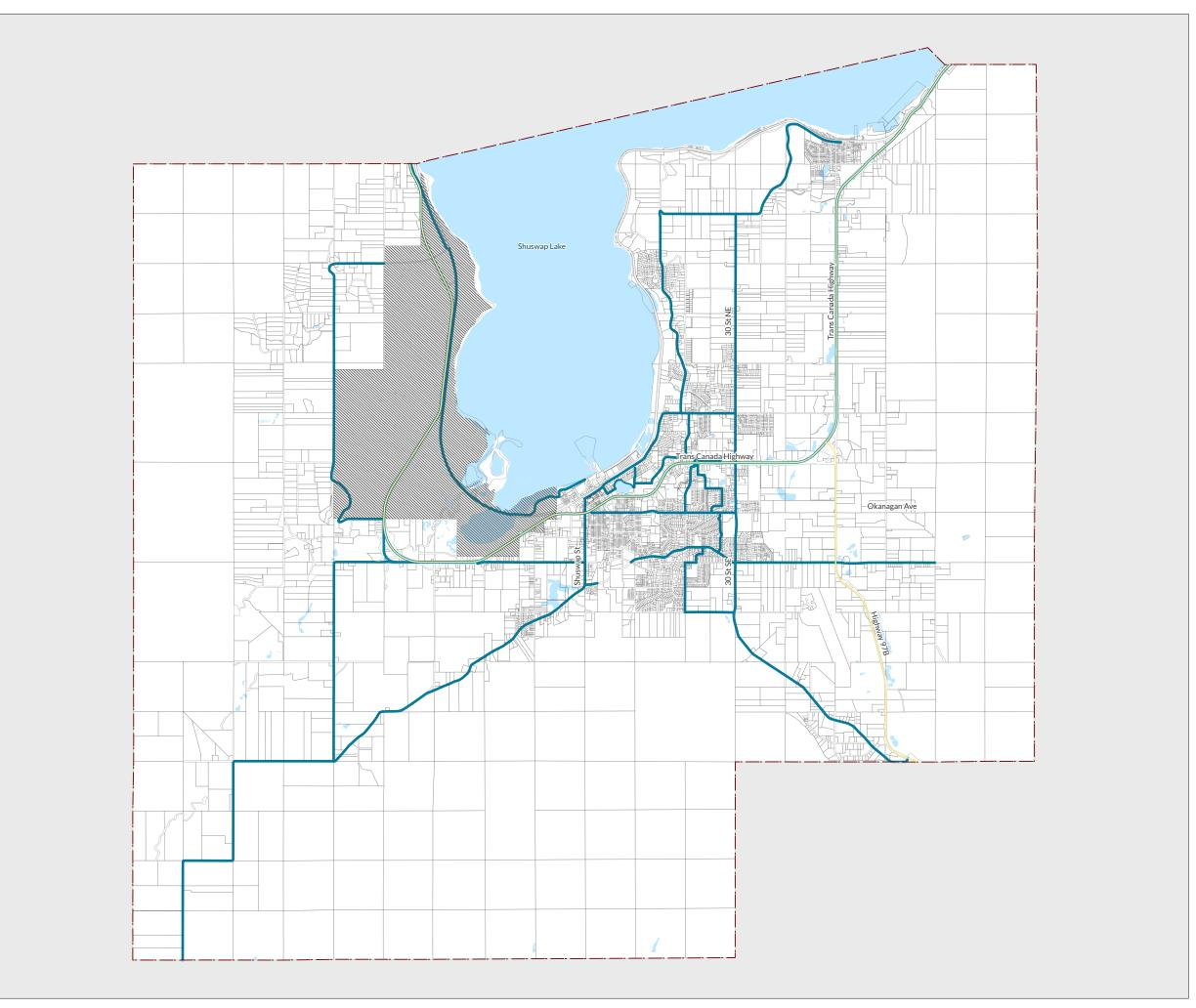
Parcels

—— Local Roads

Highways

City Boundary


IR/First Nations Lands

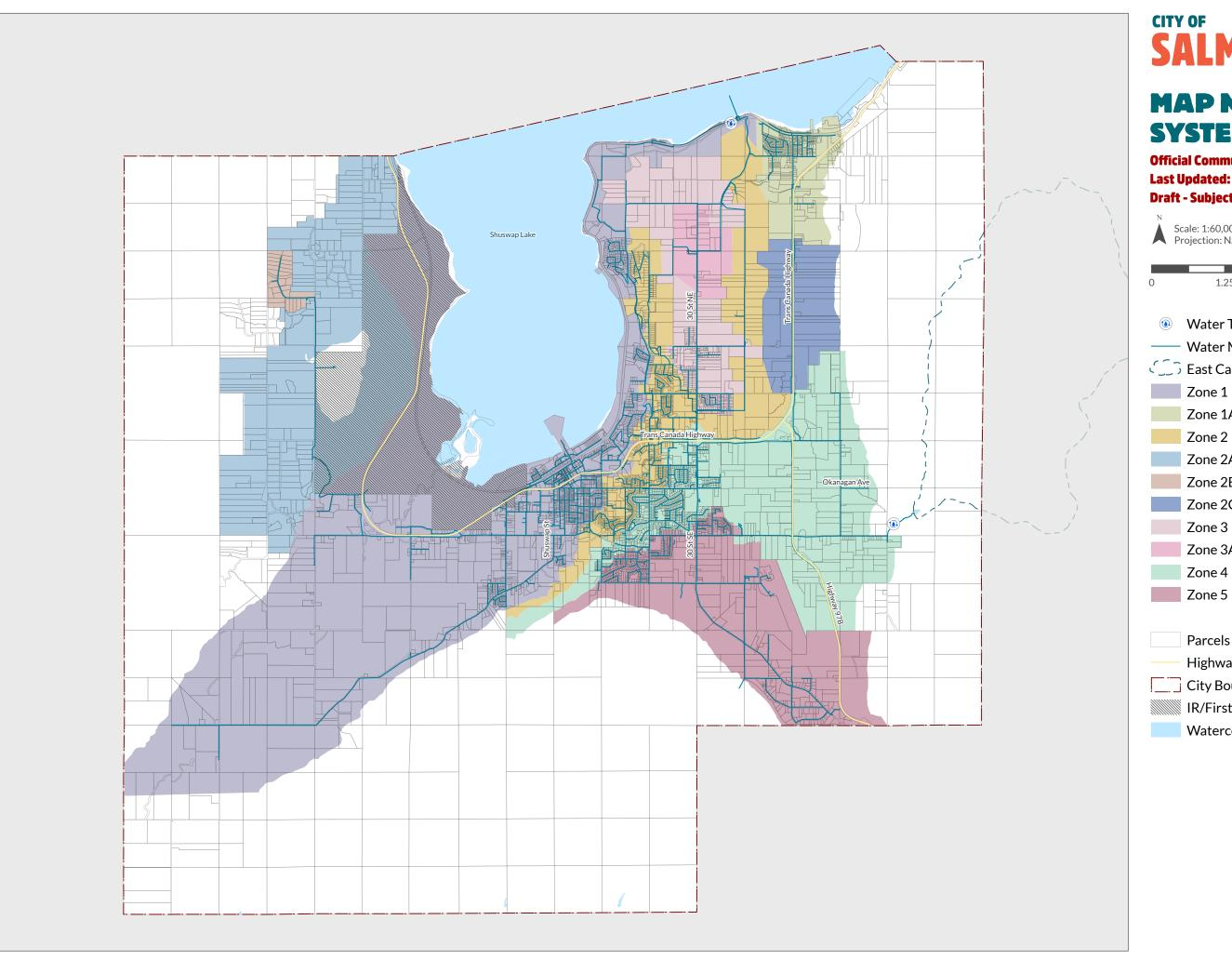


MAP M - ACTIVE TRANSPORTATION

Official Community Plan Last Updated: March 11, 2025

Draft - Subject to further and more detailed review





CITY OF SALMONARM

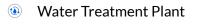
MAPN-WATER SYSTEM

Official Community Plan Last Updated: March 11, 2025

Draft - Subject to further and more detailed review



2.5



— Water Main

1.25



Zone 1A

Zone 2

Zone 2A

Zone 2B

Zone 2C

Zone 3

Zone 3A

Zone 4

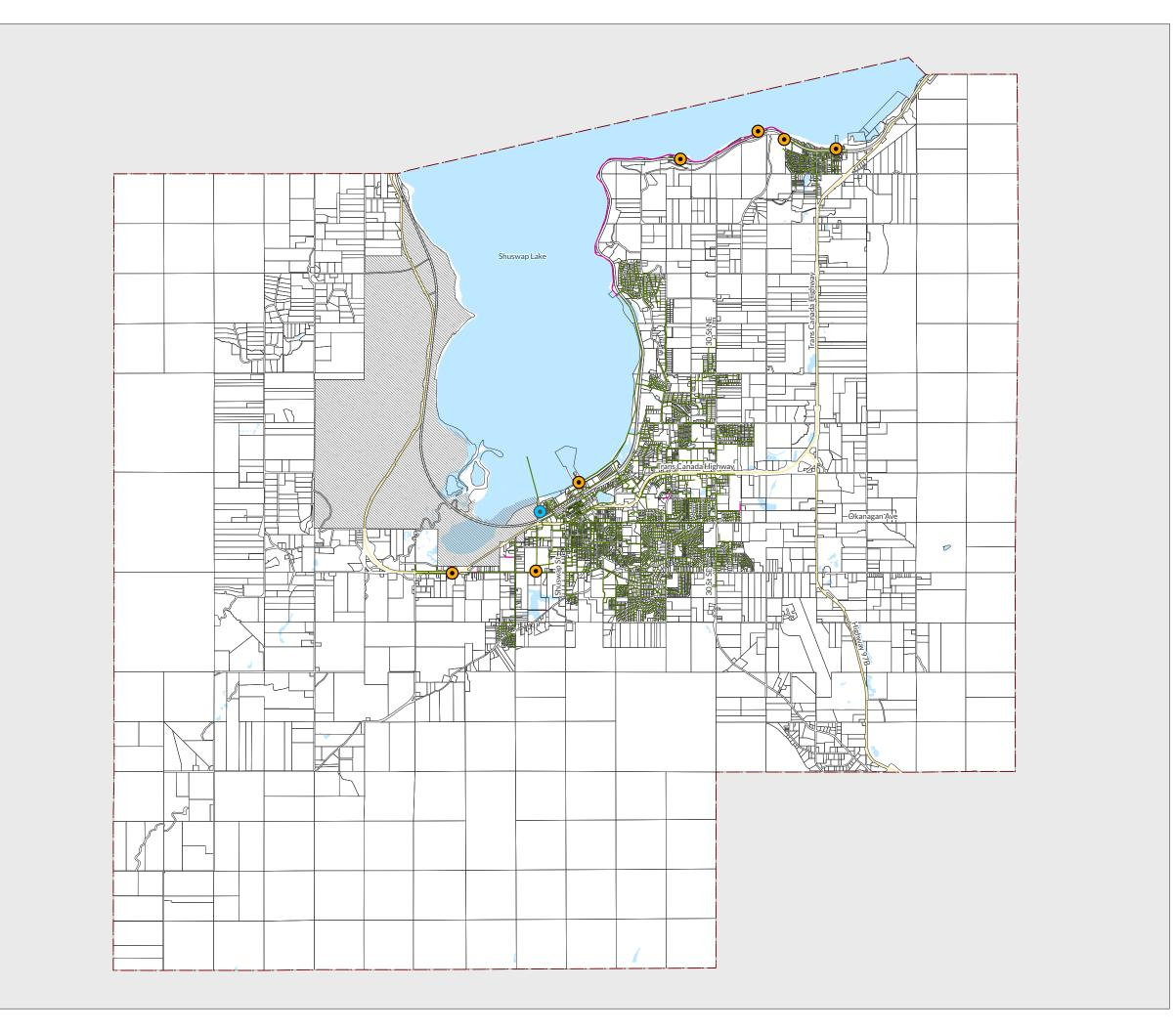
Zone 5

Parcels

Highways

City Boundary

IR/First Nations Lands



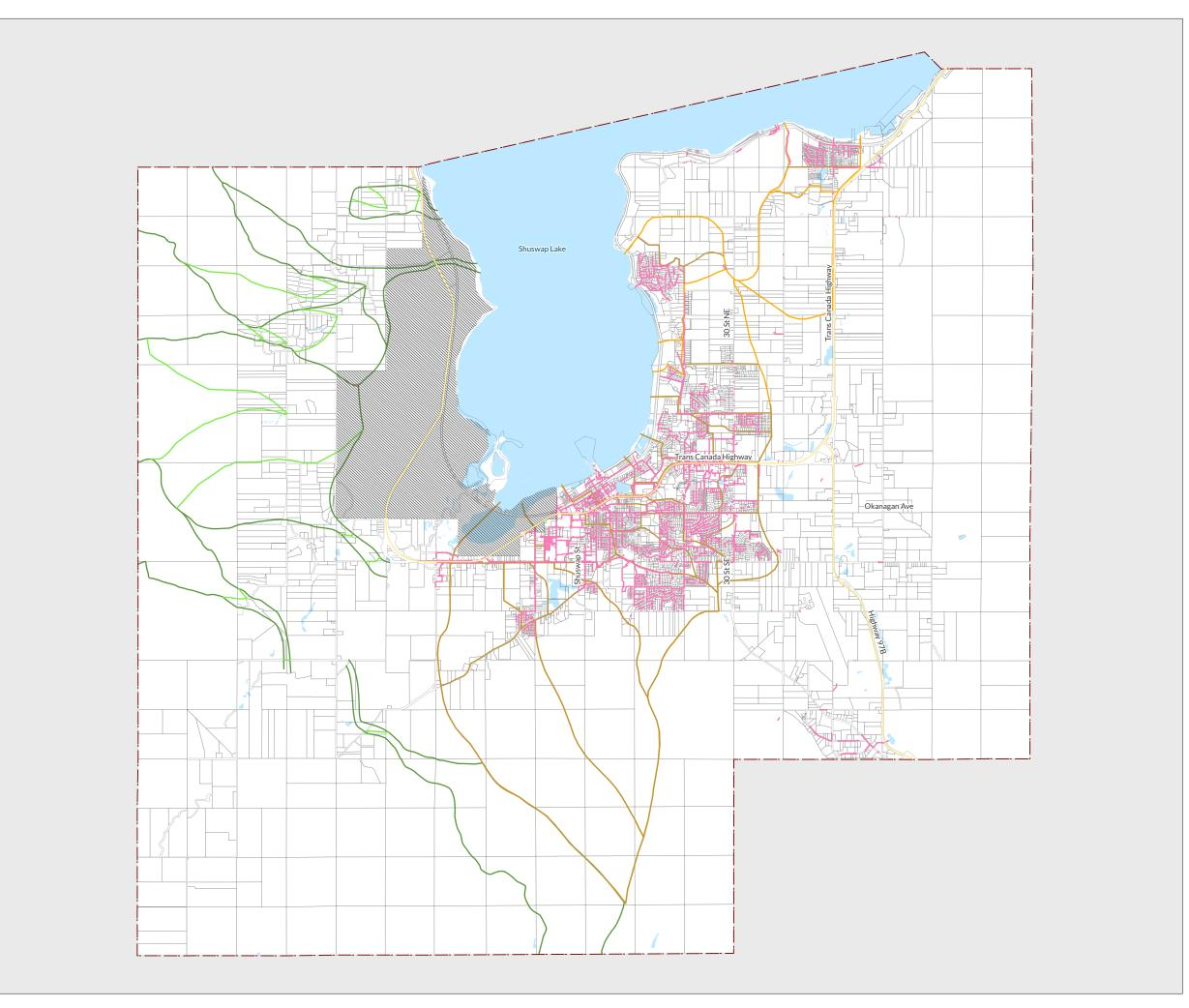
MAP O - SANITARY SEWER SYSTEM

Official Community Plan Last Updated: March 11, 2025

Draft - Subject to further and more detailed review




- Water Pollution Control Center
- Sanitary Liftstation
- Force Main
- Gravity Main
- Parcels
- Highways
- City Boundary
- IR/First Nations Lands
- Watercourse/Wetland/Lake

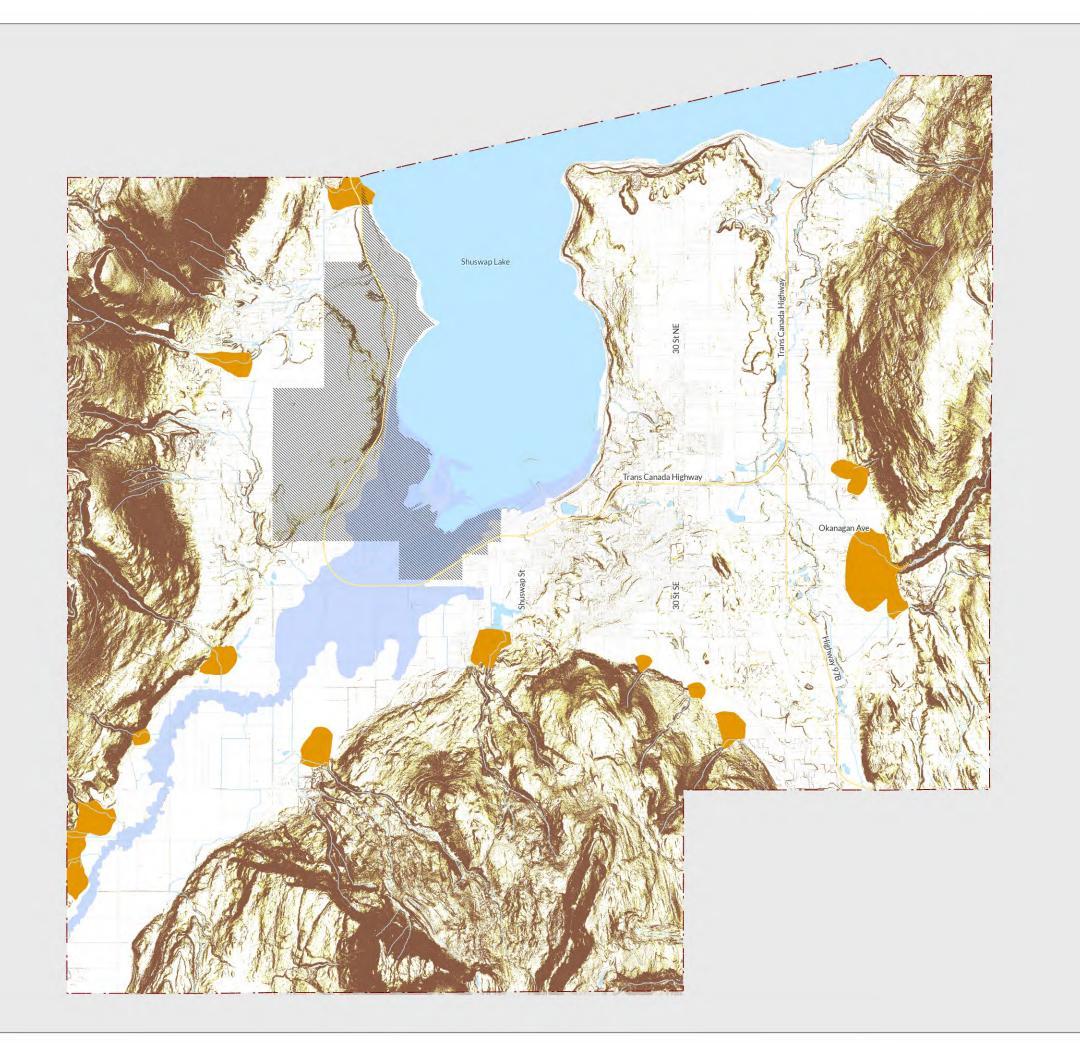


MAP P - STORM DRAINAGE SYSTEM

Official Community Plan
Last Updated: March 11, 2025

Draft - Subject to further and more detailed review





MAP Q - POTENTIAL HAZARDS

Official Community Plan
Last Updated: March 11, 2025

Draft - Subject to further and more detailed review

200 Year Floodplain

Steep Creek Hazards - data is from CSRD and referenced in the CSRD's Geohazard Risk Prioritization (BGC 2020) report

Slope 20-30%

Slope > 30%

Parcels

Highways

City Boundary

IR/First Nations Lands

Watercourse/Wetland/Lake

Stream