INFORMATIONAL CORRESPONDENCE - May 9, 2022

| 1. | Building Department - Building Statistics - April 2022 | N |
|-----|---|---|
| 2. | Building Department - Building Permits - Yearly Statistics | N |
| 3, | T. Armstrong - email dated May 5, 2022 - Blackburn Park Saturday, April 30 Protest | R |
| 4. | T. Vicars, Swim Meet Manager, Salmon Arm Sockeyes – letter dated April 26, 2022 – Approval for onsite RV camping at the Salmon Arm Recreation Centre for the 2022 Sockeye swim meet | R |
| 5. | S. Caner, Executive Director, Eat Local Shuswap Food Action – letter dated April 27, 2022 – Reporting on 2021 COVID Safe Re-start Grant-in-aid | N |
| 6. | C. Langenfeld, Executive Director, Shuswap Hospice Society – letter dated May 4, 2022 – Marine Peace Park Sandcastle | |
| 7. | K. Jensen, Chair, Shuswap Community Foundation Organizing Committee – email dated May 3, 2022 – A Gathering of Gratitude event | N |
| 8. | L. Chisholm, Project Coordinator, Secwépemc Landmarks Project and S. Witzky, Councillor Adams Lake Indian Band – email dated April 12, 2022 – Secwépemc Landmarks Unveiling Celebration June 25, 2022 Marine Peace Park | R |
| 9. | E. Vieira, Program Manager, Shuswap Watershed Council – email dated April 27, 2022 – Shuswap Watershed Council Annual Report for 2021-2022 | N |
| 10. | Social Planning and Research Council of British Columbia (SPARC BC) - letter dated May 4, 2022 - Celebrating Access Awareness Day | |
| 11. | A. Singh, Councillor, City of Kamloops, Chair, BC Municipal Climate Leadership Council – email dated May 3, 2022 – Climate Leaders Institute 2022. | N |
| 12. | Interior Health - Public Service Announcement dated May 2, 2022 - What you need to know about algae blooms | N |

CITY OF SALMONARM

CITY OF SALMON ARM BUILDING DEPARTMENT REPORT APRIL 2022

LAST YEAR (2021)
CURRENT MONTH YEAR-TO-DATE

CURRENT YEAR (2022)
CURRENT MONTH YEAR-TO-DATE

| | | NO. | VALŲE | NO, | VALUE | NO. | VALUE | NO. | VALUE |
|----|---|-----|-----------|------|------------|-----|-----------|-----|-----------------|
| 1 | New Single Family Dwellings | 8 | 3,195,000 | 23 | 7,750,000 | 4 | 1,775,000 | 16 | 6,685,000 |
| 2 | Misc. Additions etc. to SFD's | 10 | 533,500 | 32 | 1,918,930 | 8 | 111,765 | 16 | 889,765 |
| 3 | New Single Family Dwellings with suites | 3 | 1,300,000 | 6 | 2,800,000 | - | | 5 | 2,122,000 |
| 4 | New Secondary/Detached Suites | - | - | 2 | 80,000 | 4 | 408,000 | 8 | 923,348 |
| 5 | New Modulars/MH's (Factory Built) | - | - | 3 | 590,500 | 2 | 842,262 | 2 | 842,262 |
| 6 | Misc. Additions etc. to Modulars/MH's | 1 | 10,000 | 2 | 53,692 | 2 | 32,700 | 2 | 32,700 |
| 7 | MFD's (# Units) | - | - | - | _ | - | - | _ | |
| 8 | Misc. Additions etc. to MFD's | 1 | - | 1 | 1,000 | _ | _ | 1 | 47,000 |
| 9 | New Commercial | ш | | _ | - | _ | | 11 | 1,900,000 |
| 10 | Misc. Additions etc. to Commercial | 1 | 10,000 | 7 | 557,600 | 2 | 70,000 | 3 | 650,000 |
| 11 | New Industrial | _ | - | _ 1 | 150,000 | | | | |
| 12 | Misc. Additions etc. to Industrial | _ | | 4- | _ , | _ | | | |
| 13 | New Institutional | Ħ | - | - | - | _ | | - | |
| 14 | Misc. Additions etc. to Institutional | - | _ | 1 | 500,000 | - | | 1 | 700,000 |
| 15 | Signs | 4 | 16,239 | 17 | 91,956 | 1 | 195 | 4 | 38,3 <u>5</u> 7 |
| 16 | Swimming Pools, Pool Buildings | _ | | 1 | 110,000 | 2 | 173,752 | 6 | 368,752 |
| 17 | Demolitions | 2 | - | 6 | _ | 2 | _ | 4 | _ |
| 18 | Temporary Trailers, A & B Permits | 1 | w | 1 | | - | _ | _ | - |
| 19 | Misc. Special Inspections, etc. | 6 | - | _ 11 | _ | 2 | - | 12 | _ |
| | TOTAL PERMITS ISSUED | 36 | 5,064,739 | 114 | 14,603,678 | 29 | 3,413,674 | 81 | 15,199,184 |

MFD's - Apartment, Row, Duplex, Strata (# of dwelling units created) Farm building values not included

| BUILDING PERMITS - YEARLY | | | | | | | | | | | | |
|---------------------------|-----------|------------|------------|------------|------------|------------|------------|------------|------------|------------|------------|------------|
| | JAN | FEB | MAR | APR | MAY | JUNE | JULY | AUG | SEPT | OCT | NOV | DEC |
| 2001 | 585,500 | 11,938,550 | 12,265,250 | 12,842,790 | 13,534,790 | 14,712,550 | 16,330,650 | 17,717,625 | 19,031,075 | 19,895,255 | 21,318,855 | 21,458,195 |
| 2002 | 585,500 | 1,952,500 | 3,340,850 | 3,821,240 | 5,455,840 | 6,411,690 | 8,844,690 | 10,932,510 | 15,780,890 | 16,705,600 | 17,738,200 | 17,923,700 |
| 2003 | 130,110 | 920,780 | 2,974,020 | 4,486,120 | 5,993,320 | 13,294,120 | 15,555,250 | 17,937,005 | 20,318,920 | 22,000,340 | 24,005,740 | 24,782,360 |
| 2004 | 430,700 | 1,506,500 | 5,903,780 | 8,379,104 | 10,122,768 | 12,086,319 | 14,779,343 | 21,598,763 | 30,371,023 | 33,614,173 | 34,957,458 | 35,881,343 |
| 2005 | 1,072,000 | 2,269,650 | 4,344,750 | 6,806,152 | 12,110,482 | 28,031,457 | 29,985,585 | 34,743,645 | 37,600,445 | 42,915,856 | 45,525,611 | 47,576,746 |
| 2006 | 815,550 | 3,224,468 | 8,012,449 | 11,501,929 | 16,084,809 | 20,066,533 | 23,714,194 | 26,370,890 | 36,479,806 | 37,278,358 | 42,332,995 | 43,077,170 |
| 2007 | 1,531,087 | 3,901,669 | 16,148,674 | 22,413,118 | 27,232,134 | 32,401,472 | 35,657,297 | 42,829,750 | 51,945,799 | 55,703,387 | 65,885,802 | 66,289,555 |
| 2008 | 1,797,604 | 4,203,429 | 12,947,058 | 27,647,379 | 33,857,533 | 36,582,025 | 39,759,375 | 42,395,454 | 45,412,474 | 50,699,301 | 53,383,541 | 53,522,880 |
| 2009 | 409,369 | 864,839 | 2,039,460 | 5,207,311 | 6,763,615 | 7,800,085 | 9,677,455 | 11,579,746 | 18,882,737 | 20,713,554 | 23,523,664 | 24,337,664 |
| 2010 | 1,518,563 | 2,708,062 | 5,931,546 | 10,081,816 | 12,260,236 | 13,526,546 | 16,597,121 | 18,790,511 | 19,848,804 | 21,174,632 | 22,953,692 | 27,249,702 |
| 2011 | 568,645 | 2,003,976 | 5,063,837 | 7,449,773 | 9,471,416 | 11,761,850 | 12,794,028 | 14,222,970 | 18,194,801 | 19,682,061 | 30,563,013 | 31,934,415 |
| 2012 | 2,189,660 | 3,128,562 | 4,794,040 | 6,337,260 | 10,000,544 | 12,120,246 | 17,883,185 | 24,375,078 | 26,118,787 | 26,493,820 | 28,130,500 | 28,666,430 |
| 2013 | 881,740 | 1,440,110 | 13,907,060 | 15,814,195 | 17,433,454 | 20,194,778 | 23,204,628 | 24,180,485 | 26,567,302 | 29,195,224 | 30,890,086 | 31,231,349 |
| 2014 | 665,304 | 2,806,404 | 8,075,941 | 20,789,869 | 27,574,834 | 29,877,686 | 33,456,523 | 41,971,923 | 42,784,769 | 44,804,191 | 46,460,471 | 47,707,993 |
| 2015 | 1,172,285 | 1,853,539 | 3,894,754 | 6,750,389 | 8,575,425 | 18,388,180 | 20,475,407 | 26,442,225 | 29,143,303 | 31,248,595 | 35,417,465 | 37,368,595 |
| 2016 | 1,268,865 | 2,298,280 | 4,987,625 | 8,904,610 | 12,253,660 | 16,279,464 | 19,265,124 | 23,811,029 | 29,823,014 | 36,084,949 | 40,154,959 | 41,418,659 |
| 2017 | 1,183,280 | 2,841,725 | 7,219,495 | 11,761,657 | 18,136,656 | 23,823,576 | 30,793,243 | 36,066,891 | 52,130,226 | 59,858,542 | 63,366,686 | 64,675,041 |
| 2018 | 1,970,104 | 3,943,104 | 10,028,787 | 14,363,122 | 20,252,322 | 30,488,747 | 37,540,412 | 40,421,060 | 55,689,215 | 59,634,580 | 64,988,531 | 66,797,572 |
| 2019 | 6,060,645 | 6,835,345 | 10,699,845 | 18,074,843 | 22,220,523 | 26,015,593 | 31,103,281 | 45,971,877 | 48,902,359 | 52,267,409 | 56,765,409 | 58,511,534 |
| 2020 | 2,218,950 | 4,293,250 | 6,900,060 | 9,289,060 | 12,891,318 | 23,340,638 | 26,757,691 | 32,516,960 | 37,062,215 | 46,505,927 | 51,472,227 | 54,065,527 |
| 2021 | 3,180,132 | 5,500,747 | 9,538,939 | 14,603,678 | 21,402,310 | 29,030,210 | 33,528,039 | 37,494,801 | 41,729,005 | 46,006,620 | 50,263,120 | 53,739,370 |
| 2022 | 2,742,700 | 4,614,700 | 11,785,510 | 15,199,184 | | | | | | | | |

----- Original message -----

From: noreply@civicplus.com

Date: 2022-05-05 11:10 a.m. (GMT-08:00)

To: Alan Harrison aharrison@salmonarm.ca, Chad Eliason celiason@salmonarm.ca, Debbie Cannon

dcannon@salmonarm.ca, Louise Wallace-Richmond

slindgren@salmonarm.ca, Tim Lavery

<tlavery@salmonarm.ca>, Barb Puddifant

bpuddifant@salmonarm.ca>, Erin Jackson <ejackson@salmonarm.ca>

Subject: [External] Online Form Submittal: Mayor and Council

Mayor and Council

First Name Reid

Last Name

Armstrong

Address:

Return email

address: Subject:

Blackburn Park Saturday April 30 Protest

Body

Dear Mayor and Council. This past Saturday April 30 we (my wife and I) went by Blackburn Park to get some Mexican food. There was a large protest there again, and we did not feel safe stopping. I noticed the kids park and skate park were also empty, I guess we were not alone in feeling unsafe. These protests have taken over the park almost every weekend and taken away our freedom to use the park. I do not even understand what they are protesting about considering all of the covid restrictions have been dropped.

I spoke with bylaw about this and asked if they needed a permit to gather in the park. Debbie responded with a no and said there is nothing she can do about it. I would like to suggest that the city make a bylaw that any gathering over 25 people at Blackburn or any other park requires a permit, this would also bring in revenue to the city. We pay the city a lot of money in taxes and would like to enjoy Blackburn Park and feel safe doing so. Please address this matter in a timely manner.

Would you like a response:

Yes

Disclaimer

Written and email correspondence addressed to Mayor and Council may become public documents once received by the City. Correspondence addressed to Mayor and Council is routinely published within the Correspondence Section of Regular Council Agendas.

April 26th, 2022

Dear Shuswap Recreation Society,

In the past the Sockeye Swim Club has worked city hall and city council to request and gain consent for onsite camping for up to 20 self-contained RVs during swim meets hosted by the Salmon Arm Sockeys at the Salmon Arm Recreation Centre. I would like to discuss the possibility of on-site RV camping at the Recreation Centre for up to 20 self-contained RVs for our 20122 Sockeye swim meet scheduled for June 11-12. Campers would arrive July 10th after 3 pm and depart June 12th by 5:30 pm.

We are very thankful for your support and help in the past. In previous swim meets the camping option is welcome by many of the attendees and they have always abided by the rules and left the site clean and as they found it. In the past the camp was set up and supervised while campers arrived, and sites were clearly delineated so that we did not take more than our designated space.

The camping we are to provide our swimming families is critical to the success of our meet. Many of the campers are volunteer officials and families that need to be close to the pool.

The last time we hosted a meet our designated camping site was by the Hucul Pond and the Trans Canada Highway. This provided adequate space but was not a preferred site for our campers as it was noisy and they felt, removed from the pool. This year if possible we would like to request a designated camping spot between the pool and the curling rink within the Recreation Centre parking lot.

Please let me know how you prefer to correspond about my request. I am available to meet with you in person or through phone calls and emailing.

Sincerely,

Thomas Vicars

Salmon Arm Sockeyes swim meet manager



April 27, 2022

re: Reporting on 2021 COVID Safe Re-start Grant-in-aid

Dear Mayor and Council,

Shuswap Food Action Society would like to begin by thanking the City of Salmon Arm for their ongoing support of the Downtown Farmer's Market. This was our third season and despite COVID protocols and ongoing smoke, we had a successful season. We had 31 full-time vendors, along with another 24 drop-in vendors and continued to have consistent attendance of 1,000-1,500 attendees at the market each week during the summer months. We continued our seasonal Shubox program and ran the BCFMA Nutrition Coupon program to provide "market dollars" to low-income populations to purchase fruit, vegetables, eggs or meat. Given our community's support of local food, we decided to host a bi-weekly winter market that had between 12-18 vendors each Saturday, which persisted throughout the winter and spring and will run until our regular summer season begins on May 7th.

Covid-19 Safe Restart money was used to purchase hand sanitizer and masks for visitors to the market. It was also used to provide Shuboxes for our volunteers who assisted with keeping the market safe. Again, we appreciate all the City's support and look forward to the upcoming season! We are also happy to report that the Downtown Farmer's Market now has a Steering Committee, bookkeeper/manager and its own separate bank account, which will facilitate its growth and development.

Sincerely,

Serena Caner

Executive Director



Suite 4, 781 Marine Park Drive, Salmon Arm, BC V1E 2W7 P. 250.832.7099 E. admin@shuswaphospice.ca

www.shuswaphospice.ca

May 4, 2022

To Mayor Harrison and Council

RE: Marine Peace Park Sandcastle

Shuswap Hospice Society is reaching out today to ask for your support once again on our Awareness Campaign for 2022. COVID-19 has certainly impacted our ability to promote and maintain awareness of the services and programs that are offered at the Resource Centre.

We would like to take this time to request approval from City of Salmon Arm by allowing SHS to build a sandcastle in Marine Peace Park as an awareness piece to the community. This had been very successful for SHS pre-COVID and would like to build on that previous success.

The location we would like considered is on the north side of the gazebo as in years past. To review, the space would be 25'x25'. A drop cloth would be laid down, then plywood, followed by the sand. A wood frame would contain the sand. The drop cloth and plywood would protect the grass. The grass would go brown but would green up easily upon removal. We would need to work with the City staff to coordinate the logistics for delivery of the sand. Plywood would be place on the grass during the time of delivery so that no damage is incurred to the grass. We expect that it will take a week of set up time. We would like access to a water source while building the sandcastle. If there is a water tap within 300 feet it would greatly help. We will provide the hoses needed and will be sure to shut off water when not in use. Once the sandcastle is complete we would put a 2' fence around it to keep the dogs from playing in the sand and so no one accidently falls into the space. SHS would like to display the castle for approximately 3-4 weeks depending on the start date of the castle with an end date of September long weekend. Take down would take a couple days as well. Marc has worked well with the support of the City staff and I feel everyone is quite familiar with the process.

An opportunity to discuss the benefits of hospice occurs during the building of the sandcastle. People are naturally drawn to the sandcastle and questions are asked. Marc Dansereau is the

builder of the castle and shares his family's experience with hospice through easy conversations and thus creates awareness of the services we have to offer.

We thank you for taking this time to consider our proposal.

Respectfully,

Cookie Langenfeld

Executive Director

From: Kris Jensen

Sent: Tuesday, May 3, 2022 12:39 PM

To: Barb Puddifant < bpuddifant@salmonarm.ca>

Subject: Fwd: [External] Shuswap Community Foundation Marine Park Event June 4

----- Forwarded message -----

From: Kris Jensen

Date: Mon, May 2, 2022 at 11:07 AM

Subject: Shuswap Community Foundation Marine Park Event June 4

To: < bpuddifant@sallmonarm.ca>, < dflatman@salmonarmrecreation.ca>

I am the chair of the committee organizing this event and wish to confirm that we will be having a food truck at this event and please seek the permission of Council if this is necessary. Additionally I wish to invite the Mayor or a representative from council to attend and make any

remarks or greetings they feel appropriate. I can be reached by email or phone

Kris Jensen



A GATHERING OF GRATITUDE

Saturday, June 4, 2022, 11AM - 3PM Marine Peace Park, Salmon Arm

A celebration of the donors and organizations that improve life in the Shuswap for all.

- Live Entertainment
- · Vendor Booths and Displays
- Food Vendors
- · Childrens' Area with Games and Activities
- · Eco Friendly

Everyone is welcome!

CONNECTING PEOPLE WHO CARE WITH CAUSES THAT MATTER



102 - 160 Harbourfront Dr NE, Salmon Arm, BC V1E 3M3 250.955-0383

event@shuswapfoundation.ca

Shuswap Community Foundation works within Secwépemc'ulucw, the unceded and ancestral home of the Secwépemc People whose deep connection to this land continues to this day.

From: Libby Chisholm < lchisholm@shuswaptrails.com>

Sent: April 12, 2022 10:27 AM

To: Rob Niewenhuizen < rniewenhuizen@salmonarm.ca>

Cc: Darin Gerow dgerow@salmonarm.ca; Shelley Witzky <switzky@alib.ca>

Subject: [External] Request to present on May 9th Council Agenda re: Secwepemc Landmarks Unveiling

Celebration on Saturday June 25th

Hello Rob,

This email is a request for Councilor Shelley Witzky and myself to present to the City of Salmon Arm Mayor and Council on the May 9th Council agenda, regarding the sculpture unveiling celebration for the Secwepemc Landmarks sculpture located at the Salmon Arm Marine Peace Park. We would like to request to host the sculpture unveiling celebration on Saturday, June 25th 2022 at the Salmon Arm Marine Peace Park, and expect approximately 50-60 people to attend. We would also like to request the presence of Mayor Alan Harrison and dignitaries from the City of Salmon Arm at the event, and can include Mayor Alan Harrison on the agenda if he is available to speak this day.

Thank you,

Libby (on behalf of the Secwepemc Landmarks Project team)

Libby Chisholm (she/her)
Project Coordinator, Secwépemc Landmarks Project
Gratefully living as a guest in Secwepemcúl'ecw (unceded Secwépemc territory).

Important notice to recipient: This message is confidential and if you are not the intended recipient, please notify the sender immediately. Any unauthorized distribution, copying or other use is strictly prohibited.

From: Erin Vieira < EVieira@fraserbasin.ca> Sent: Wednesday, April 27, 2022 3:05 PM

Subject: [External] Shuswap Watershed Council Annual Report for 2021-22

Hello,

I hope this finds everyone well.

I am happy to let you know that the Shuswap Watershed Council has just published its Annual Highlights Report. It covers the SWC's activities and accomplishments for the period April 1st 2021 - March 31st 2022.

The 6-pg report is attached; it is also available on the SWC website: www.shuswapwater.ca.

Administrators: the SWC members have received their copy of the Annual Report, there is no action needed on your part.

Kind regards,

NN

Erin Vieira, BNRS **Program Manager Shuswap Watershed Council** c/o Fraser Basin Council 200A - 1383 McGill Road Kamloops, BC V2C 6K7 Secwepemc'ulecw (territory of the Secwepemc Peoples) 250 314-9660 evieira@fraserbasin.ca (NOTE: updated e-mail address) www.shuswapwater.ca

















APRIL 2021

MARCH 2022

Photo Credit: Darren Robinson Photography

In this Annual Report you'll find the highlights of the SWC's work on water quality monitoring and reporting, water quality improvement and protection, aquatic invasive mussel prevention, safe boating and recreation, communications and advocacy, administration, and a summary of expenditures.

The SWC humbly acknowledges that its work takes place in Secwepemc'ulecw, the traditional unceded territories of the Secwepemc Peoples.

- Water quality monitoring
- Water quality reporting
- Water quality protection and improvement
- Aquatic invasive species prevention
- Safe boating and swimming
- Communications and advocacy
- Council administration and governance
- **Expenditures**

Message from the Chair

JAY SIMPSON

Chair, Shuswap Watershed Council Director, Columbia Shuswap Regional District Area F —North Shuswap

As the new Chair of the Shuswap Watershed Council, I want to thank past Chair Paul Demenok and the past and present members of the Council, as well as our staff from Fraser Basin Council, for their efforts towards the health of Shuswap Lake and surrounding waters. Together we have brought the diversity of provincial agencies, First Nations, local and regional governments, and responsible individuals together to maintain and enhance the quality of these waters.

We are so lucky to have this abundance of fresh, clean water. Yet, clean as it is, there are challenges we face. We know there are sources of pollution that contribute to lake problems such as algal blooms. There are existential threats posed by invasive Zebra and Quagga mussels that have devastated many lakes from Manitoba eastward. Climate change is contributing to shrinking high mountain glaciers, and exacerbating forest fires and floods. Lakes and streams have been monitored for several years to create a baseline to measure our efforts against. Our goal and our challenge from here is to work with our local, provincial and federal partners to raise awareness of these threats, and take action to reduce or remove them.

Since joining the SWC in 2018 I have watched and learned from Paul, the SWC, our committees and partners. I encourage you to read this report, find out what we're doing, and join us as we continue to learn about and steward the Shuswap watershed.

Water Quality Monitoring

The Shuswap Watershed Council serves as a facilitator for the **Shuswap Water Quality Monitoring Group**, which has members from several organizations with responsibilities for monitoring. Regular meetings of the Monitoring Group enable dialogue, data and information sharing, and planning water quality monitoring across the watershed—large lakes, small lakes, and rivers. The Monitoring Group also implements the Shuswap Regional Algal Bloom Response Plan, when the need for it arises.



different organizations representing municipal, regional, indigenous, and provincial bodies participate in the Monitoring Group 850⁺

water samples collected and analyzed by these groups in 2021

Shuswap Regional Algal Bloom Response Plan

The SWC developed the Shuswap Regional Algal Bloom Response Plan in 2021, after a persistent algal bloom in Salmon Arm Bay (Shuswap Lake) in 2020. Large algal blooms should be monitored to ensure public safety because they sometimes make the water unfit for drinking or for swimming. Additionally, the results of algal bloom monitoring should be communicated to the public so they are aware of the

risks. Various organizations have responsibilities for water quality monitoring and reporting, and algal bloom response is not done by a single agency or authority. The Response Plan describes how several organizations in the Shuswap have agreed to help with monitoring algal blooms, and how to help keep the public informed in addition to responsibilities held by Interior Health and First Nations Health Authority.

When conditions for algae are favourable, algae reproduction and growth can be prolific resulting in a dense mass of algae called a bloom. Algal blooms can be unsightly and make the lake less desirable for swimming and recreation; in a worst-case scenario, some types of blooms can produce toxins harmful to people, pets and livestock.

Water Quality Grant Program

2021 was the second year the SWC offered its Water Quality Grant Program. The purpose of the grant program is to provide financial support to farms and stewardship groups in the Shuswap watershed for projects that improve on-farm nutrient management or restore wetlands and riparian areas, thereby protecting water quality in nearby creeks, rivers, and downstream to Shuswap Lake. Four grants were awarded in 2021, worth a total of \$78,763. The grant funding leveraged an additional \$93,740 cash and \$63,825 in-kind contributions from the grant recipients for a total investment of \$236,328 in new water quality protection projects.

4

grants awarded \$78,763

SWC funds toward better nutrient management and watershed restoration \$157,565


other funds and resources leveraged for better nutrient management and watershed restoration



Understanding Nutrients and Water Quality in the Shuswap River and Salmon River, The grant program was developed by the SWC in response to the findings of a three-year research project done in partnership with UBC-Okanagan. Research results showed that the greatest proportion of nutrients in Shuswap and Mara Lakes originate from the settled valley bottoms of the Salmon and Shuswap Rivers, where there are farms and homes. These are the areas where new nutrient management strategies will have the most impact in improving water quality.

Standing next to the Shuswap River, Ralph Van Dalfsen (right) of Trinity Dairies in Enderby discusses his project with SWC committee members and staff. Trinity Dairies received grant funding for drainage and flood mitigation works.





Rack cards and posters describing 7 top tips for safety were distributed to nearly 60 locations throughout the Shuswap.

Safe Boating and Recreation

The SWC wants everyone in the Shuswap to be safe on and near the water whether boating, paddling, or beach-going. In 2021, the SWC raised awareness for unsafe behaviours and promoted safe practices such as wearing a lifejacket, boating sober, and drowning prevention. The SWC promoted "7 top tips" through a combination of editorials, social media. and advertising. The SWC also promotes national campaigns including Lifejacket Day, Water Safety Week, and Drowning Prevention Week. Additionally, the SWC partners with the Royal Canadian Marine Search & Rescue, Station 106 Shuswap (based in Sicamous) to raise awareness of the availability of lifejacket loaner kiosks for children at several locations throughout the Shuswap.

PFD Loaner-Station

Kids port
Float!

Lifejackets in various kids' sizes can be borrowed from this kiosk at Sunnybrae Park, and from 17 other locations.

Did you know there are 18 lifejacket loaner klosks

around the Shuswap, equipped with child-sized lifejackets to borrow for free on the honour system? The kiosks are provided by the Royal Canadian Marine Search and Rescue, Station 106 Shuswap, with support from several community sponsors. The SWC has proudly sponsored the installation of three kiosks.



The SWC's safety messaging had up to...

82,400

Impressions on Social Media


242,800

Impressions in the News and in Print

60,000

Impressions on the Radio

Communications and Community Engagement



Throughout the year, the SWC publishes various communiqués about its operations, decisions, expenditures, and achievements. It also strives to engage Shuswap residents and visitors in important issues and announcements relevant to the Shuswap watershed. These communiqués include:

- Completion and distribution of the SWC's fifth annual water quality report, the 2020 Shuswap Water Quality Summary
- SWC Meeting Highlights Summaries (4 times per year)
- Media releases about the SWC's activities and achievements
- The SWC maintains an informative website and an active presence on social media

Local voices for local issues

The SWC is an advocate for the Shuswap watershed. This year, the SWC was engaged by the Province of BC to review and respond to the Provincial Watershed Security Strategy and Fund Discussion Paper. The SWC submitted a response, describing its views and concerns about water security, to the ideas presented in the Discussion Paper.

The SWC also wrote to provincial and federal authorities to ask for the steps and investments necessary to protect British Columbia from the introduction of aquatic invasive mussels. You can find this correspondence on the SWC's website.

shuswapwater.ca



Invasive Zebra and Quagga Mussel Prevention

The SWC partnered with the Columbia Shuswap Invasive Species Society (CSISS) to monitor the Shuswap watershed for invasive Zebra and Quagga Mussels (ZQM) throughout boating season, and to conduct educational seminars and outreach with boaters, paddlers, and marina staff about preventing the spread of ZQM. The SWC promoted watercraft inspection and Clean-Drain-Dry best practices through news articles and print media, social media, and signage.

116

samples collected and tested for the presence of Zebra and Quagga Mussels



sites on 8 waterbodies were repeatedly monitored in 2021

The SWC's media messaging had:


530,000

Impressions in the news and travel literature 15,000

Impressions on radio listeners 16,000

Impressions on social media 1.5 million

Impressions on travellers through billboard campaigns



Staff are pictured here with sampling equipment at a monitoring location in Captain's Village Marina in Scotch Creek. A marina is an excellent site to look for Zebra and Quagga Mussels because mussels are often introduced to a waterbody via watercraft; therefore, where there is a high density of watercraft, there is a higher likelihood of detecting ZQM. Erin is holding a phytoplankton net which would capture microscopic mussel larvae if they were present at this site.

"By monitoring for Zebra and Quagga Mussels, essentially we are looking for something that we hope desperately not to find."

-Erin Vieira, SWC Program Manager

TMOVEAMUSSEL

Zebra and Quagga mussels would have negative effects on water quality, beaches, and fish; they would also cause nuisance clogging in domestic water intakes, hydro-power facilities, and irrigation systems.

Fortunately, lakes in the Shuswap—and all of British Columbia—remain invasive mussel-free. The SWC is helping to keep it that way!



Surveying invasive freshwater clams

Invasive freshwater clams—also known as pygmy clams, golden clams, or Asian clams—were found on the shores of Shuswap Lake in 2019. In 2020, the SWC sponsored CSISS to survey beaches on the shores of the Salmon arm and Main arm of Shuswap Lake, and on Mara Lake; these surveys found live clam populations at Sunnybrae and Canoe. In 2021, beach surveys continued with CSISS training local First Nations groups on survey methodology. No new infestations of adult invasive clams were found through these surveys. In addition to beach surveys, the water samples that are collected in Zebra and Quagga Mussel monitoring are also tested for invasive clam larvae. More surveys and monitoring are planned for 2022.



If the clam populations grow, they will start to have negative effects on the lake ecosystem. We should all be diligent about preventing their spread to new areas of the Shuswap. Here's what you should do:

- always clean, drain, and dry watercraft when moving from one lake or river to another, or from one area of Shuswap Lake to another area (if you remove your watercraft from the lake)
- stop for watercraft inspection when travelling
- · avoid using invasive species as fishing balt
- never release aquarium plants, animals, or water into the environment
- report sightings of invasive clams and other invasive species using the Report Invasives BC app

Invasive freshwater clams are about the size of a fingernail, and are golden brown often with visible ridges. They have been discovered at Sunnybrae and Canoe.

Photo credit: Columbia Shuswap Invasive Species Society



You can help!

Report suspected sightings of aquatic invasive species via the Report Invasives BC app.

Administration and Governance

Four Council meetings were held throughout the year to approve projects and work plans, receive operational updates from staff, hear informative presentations from other groups, and discuss arising issues. Meetings were held virtually in 2021 due to the Covid-19 pandemic. SWC meetings are open to observers.

2021-22 Budget

(April 1st 2021-March 31st 2022)

The SWC's work is supported by contributions from the following organizations:

| Contributor | Amount (\$) | | |
|---|-------------|--|--|
| 2020-21 surplus (carried forward from March 31st, 2021) | 69,072 | | |
| Operating Reserve ¹ | 198,995 | | |
| Columbia Shuswap Regional District Areas C, D, E, F and the District of Sicamous | 97,200 | | |
| Thompson-Nicola Regional District | 32,590 | | |
| City of Salmon Arm | 24,320 | | |
| Adams Lake Indian Band | 790 | | |
| Regional District of North Okanagan – Area F | 5000 | | |
| Shuswap Lifeboat Society | 3200 | | |
| Revenue for 2020-21 | 431,167 | | |

Operational Expenses

| Program | Budgeted (\$) | Expenses (\$) | Variance (\$) |
|-----------------------------------|---------------|---------------|---------------|
| Water Quality Program: Monitoring | 32,950 | 25,274 | 7,676 |
| Water Quality Program: Protection | 111,650 | 46,751 | 64,899 |
| ZQM Prevention | 42,750 | 44,354 | -1,604 |
| Safe Recreation | 21,550 | 24,085 | -2,535 |
| Communications & Advocacy | 48,100 | 35,996 | 12,104 |
| Administration & Governance | 41,500 | 40,193 | 1,307 |
| Sub-total operational expenses | 298,500 | 216,652 | 81,8482 |
| Operating Reserve | 132,667 | 0 | 132,667 |
| Summary of expenses | 431,167 | 216,652 | 214,515 |



Two of the SWC's Community Representatives -Lorne Hunter and Sharon Bennett-have completed 6- and 3-year terms with the SWC, respectively. The SWC gratefully acknowledges their contributions to its work during that time. **New Community** Representatives join the SWC membership as of April 1st, 2022. See the full SWC membership list on the back page.

² Of the \$81,848 surplus as of March 31st 2022, \$71,430 is allocated toward projects that are carried forward to 2022-23.



The Operating Reserve has been growing since 2016 because of annual surpluses. In 2021, the SWC requisitioned less funds from each of its four primary funders, proportionately, to draw down the reserve. Within the reserve the SWC holds a \$20,000 water quality contingency fund that can be drawn from in case of arising water quality issues that require additional, unplanned monitoring or response.



Who We Are

About the Shuswap Watershed Council

The SWC was established in 2014 as a watershed-based partnership of several organizations with an interest in or responsibility for protecting water quality. There are up to 22 members that represent three regional districts, two municipalities, the Secwepemc Nation, two provincial government agencies, and Shuswap communities. The SWC is a collaborative, non-regulatory group that focuses on strategic initiatives to protect, maintain, and enhance water quality and promote safe recreation in the Shuswap. The SWC works alongside organizations that have regulatory roles in managing the Shuswap watershed, complementing their work and carefully avoiding duplication.

Staff

The Fraser Basin Council, a provincial nongovernment organization, provides staff services to the Shuswap Watershed Council.

Our Vision

Enhanced water quality that supports human and ecosystem health and the local economy in the Shuswap watershed.

What We Do

Our Goals

The SWC's primary goal is to maintain and improve water quality in the Shuswap watershed for the benefits of a healthy ecosystem, a thriving tourism economy and a desirable lifestyle for residents. Its other goals are to be the trusted, go-to source for water quality information in the Shuswap; that people practice safe water-based recreation: and that the SWC is a well-governed, transparent, collaborative organization.

The Work

The SWC's work is guided by its Strategic Plan for 2021-2026.







SWC Members

as at March 31, 2022

CHAIR—Jay Simpson CSRD Area'F'

VICE CHAIR—Paul Demenok CSRD Area 'C'

Director Rene Talbot CSRD Area 'D'

Director Rhona Martin CSRD Area 'E'

Mayor Ken Christian TNRD, City of Kamloops

Mayor Rod Crowe TNRD, Village of Chase

Councillor Debbie Cannon City of Salmon Arm

Councillor Colleen Anderson District of Sicamous

Councillor Howard Nordquist Secwepemc Nation,

Adams Lake Indian Band

Councillor Dave Nordquist

Secwepemc Nation, Adams Lake Indian Band

Director Rick Fairbairn RDNO, Area 'D'

Director Denis Delisle RDNO, Area 'F'

Lorne Hunter Community Representative

Natalya Melnychuk Community Representative


Sharon Bennett Community Representative

Kym Keogh


BC Ministry of Environment & Climate Change Strategy

Lindsay Benbow BC Ministry of Agriculture, Food & Fisheries

Dennis Einarson Senior Scientific Advisor











social planning & research council of british columbia 4445 Norfolk Street, Burnaby, BC, V5G 0A7 T- 604-718-7733, 1-888-718-7794 www.sparc.bc.ca

May 04, 2022

Dear Mayor and Council;

RE: Please Join Us in Celebrating Access Awareness Day on June 4, 2022

The year 2022 would mark the 25th annual Access Awareness Day celebrated by British Columbians! Access Awareness Day provides an opportunity for communities to come together to celebrate their successes and show what it means to be truly accessible and inclusive for everyone. Access Awareness Day also falls within National AccessAbility Week which is celebrated from May 29th to June 4th, 2022. National AccessAbility Week is designed to celebrate and recognize the contributions that individuals living with disabilities make in their communities every day.

The theme for this year's Access Awareness Day is "Accessibility Is Inclusion". We have adopted this theme to draw attention to the fact that when we focus on addressing issues of accessibility in our communities, we are also creating opportunities to build true inclusion.

Enclosed is a copy of our Access Awareness Day poster for this year. We recognize that many communities no longer have a practice of passing proclamations and therefore welcome your participation in other ways. For example, you may wish to access our small grant funding of \$500 to host an Accessibility Event in your community to highlight some of the ways your community is working to make accessibility a reality.

Please reflect on different ways your community can join the conversation. We appreciate your efforts in creating an accessible and inclusive community where everyone can share their talents, experiences, and abilities in real and meaningful ways.

We look forward to the opportunity to work with you and others in your community to show that by investing in accessibility and believing in the community the possibilities are limitless.

Thank you for the role that you play every day in making this vision a reality!

Sincerely,

Lorraine Copas

Executive Director, SPARC BC











ACCESS AWARENESS DAY

This year marks the 25th annual celebration of Access Awareness Day. The theme for this year's Access Awareness Day is "Accessibility Is Inclusion".

We have adopted this theme to draw attention to the fact that when we focus on addressing issues of accessibility in our communities, we are also creating opportunities to build true inclusion.

Please join us in celebrating Access Awareness Day on June 4, 2022. We know the difference that we can make together in building truly inclusive and accessible communities.







From: bcmclc <bcmclc@communityenergy.bc.ca>

Sent: Tuesday, May 3, 2022 12:13 PM

To: bcmclc < bcmclc@communityenergy.bc.ca>

Subject: [External] Information Item Request for Council Meeting Agenda - Climate Leaders Institute

2022

The BC Municipal Climate Leadership Council and Community Energy Association are organizing a 3-day event on June 8-10, 2022, called the Climate Leaders Institute (CLI). CLI is a unique opportunity for BC local elected officials to come together for peer mentorship, support, tools, and inspiration on accelerating climate action in their communities. We would appreciate you forwarding the details of this valuable event (see below and the attached PDF) to your Mayor and Councillors either in advance of your next council meeting or as an info item on the next meeting agenda.

Greetings on behalf of the BC Municipal Climate Leadership Council (BCMCLC) and the Community Energy Association (CEA). Together, we are working to present the 2022 Climate Leaders Institute (CLI) for elected officials – from June 8-10 at UBC's Vancouver campus.

The Climate Leaders Institute is less like a conference and more like a retreat; we prioritize small group discussions and interactive activities alongside short, relevant presentations. Our focus is on helping you build your knowledge of what to do to be a climate leader and how to do it. CLI is a unique opportunity for BC local elected officials to come together for peer mentorship, support, tools, and inspiration on accelerating climate action in your community.

In short, if you want to lead climate action in your community, this is the event for you.

For more information, see https://bcclimateleaders.ca/cli/. The web page provides up-to-date information on the program, accommodation options, and registration info. Note that those attendees from CEA member municipalities will receive a discount on their registration.

I hope to see you there. The Climate Leaders Institute is one of the events I have really enjoyed as an elected official, and the testimonials are similarly positive from other past attendees. Climate change is one of the defining issues of our time. People are looking to local governments for leadership on land use, zero-emission transportation and buildings, utilization of waste, and the sustainability of our corporate operations and activities. I feel confident that we can and will provide that leadership, and there is much we can learn from each other.

For any questions, please email bcmclc@communityenergy.bc.ca.

Arjun Singh, Councillor, City of Kamloops Chair, BC Municipal Climate Leadership Council





2022 CLIMATE LEADERS INSTITUTE

June 8-10, 2022

at UBC Centre for Interactive Research on Sustainability



As an elected leader in BC, you are invited to this 3-day event to learn, share and contextualize proven climate action solutions to meet your community's unique needs.

At this year's CLI, our focus is on helping you build your knowledge of what to do to be a climate leader and how to do it*:

-) Learn about youth engagement
- Develop and communicate your future vision for a low carbon community
- Social and peer networking (evening social events are an extra opportunity to connect with other elected leaders and build your network)
- Learn about big impact climate solutions and how to adapt them to your community context
- How to communicate the benefits of climate action to gain community and council support

*The CLI program prioritizes small group discussions and interactive activities alongside short relevant presentations.

Learn more & register: BCclimateleaders.ca/cli

CLI is brought to you by:





If you want to lead climate action in your community, this is **the** event for you.

Corinne Boback

From:

Barb Puddifant

Sent:

Monday, May 2, 2022 10:30 AM

To:

Corinne Boback

Subject:

FW: What you need to know about algae blooms

Attachments:

IB AlgaeBlooms 2May2022.pdf



Interior Health From: Media < Media@interiorhealth.ca>
Sent: Monday, May 2, 2022 10:01 AM

Subject: PSA: [External] What you need to know about algae blooms

PUBLIC SERVICE ANNOUNCEMENT

For Immediate Release | May 2, 2022

What you need to know about algae blooms

Spring is here and the warmer weather means algae can start growing in your favorite lake and may form a bloom. Algae are a natural part of the aquatic ecosystems of lakes and algae blooms can occur throughout the Interior Health region.

Blue-green algae or Cyanobacteria can produce several types of toxins that can be poisonous to people, pets or livestock. Cyanobacteria blooms often cause the water to look bad and may also smell bad.

Two of the most important ways to reduce the risk is to rinse off with clean water after swimming and do not consume lake water. As well, follow these additional precautions:

- If there is a bloom always use caution. Avoid all direct contact with a bloom. If contact is made, it is important to rinse your body with clean water.
- If you see a bloom recreational activities are discouraged, such as swimming.
- Consider using an alternate source for drinking water, if the bloom is in your drinking water source. **Boiling** the water will not remove any toxins. Contact your water supplier for more information.
- Consider providing pets and livestock with an alternate source of drinking water.

You can report an algae bloom online with the Province of BC Algae Watch to have it identified.

Interior Health does not routinely test water of algae blooms to find a type of algae or its toxin. Algae blooms can change all the time.

If you're showing any of the symptoms listed below and believe they may be from exposure to cyanobacteria, see your health care provider.

 Headaches, nausea, fever, sore throat, dizziness, stomach cramps, diarrhea, abdominal pain, vomiting, muscle aches, mouth ulcers, blistering of the lips, rashes and irritation of the ears and eyes.

For the most up to date information, please visit Interior Health's Cyanobacteria (Blue-Green Algae) page.

<u>www.interiorhealth.ca</u> > Your Environment > Recreational Water > Public Beaches > Blue-Green Algae (Cyanobacteria) Blooms

Additional information on Cyanobacteria Blooms (Blue-Green Algae) is available at HealthLinkBC: <u>Cyanobacteria Blooms</u> (Blue-green Algae) | HealthLink BC; https://www.healthlinkbc.ca/healthlinkbc-files/cyanobacteria-blooms-blue-green-algae

Additional information on algae is available on Ministry of Environment's Algae Watch website:

https://www2.gov.bc.ca/gov/content/environment/air-land-water/water-quality/algae-watch



PUBLIC SERVICE ANNOUNCEMENT

For Immediate Release | May 2, 2022

What you need to know about algae blooms

Spring is here and the warmer weather means algae can start growing in your favorite lake and may form a bloom. Algae are a natural part of the aquatic ecosystems of lakes and algae blooms can occur throughout the Interior Health region.

Blue-green algae or Cyanobacteria can produce several types of toxins that can be poisonous to people, pets or livestock. Cyanobacteria blooms often cause the water to look bad and may also smell bad.

Two of the most important ways to reduce the risk is to rinse off with clean water after swimming and do not consume lake water. As well, follow these additional precautions:

- If there is a bloom always use caution. Avoid all direct contact with a bloom. If contact is made, it is important to rinse your body with clean water.
- · If you see a bloom recreational activities are discouraged, such as swimming.
- Consider using an alternate source for drinking water, if the bloom is in your drinking water source. Boiling the water will not remove any toxins. Contact your water supplier for more information.
- Consider providing pets and livestock with an alternate source of drinking water.

You can report an algae bloom online with the Province of BC Algae Watch to have it identified.

Interior Health does not routinely test water of algae blooms to find a type of algae or its toxin. Algae blooms can change all the time.

If you're showing any of the symptoms listed below and believe they may be from exposure to cyanobacteria, see your health care provider.

 Headaches, nausea, fever, sore throat, dizziness, stomach cramps, diarrhea, abdominal pain, vomiting, muscle aches, mouth ulcers, blistering of the lips, rashes and irritation of the ears and eyes.

For the most up to date information, please visit Interior Health's Cyanobacteria (Blue-Green Algae) page.

<u>www.interiorhealth.ca</u> > Your Environment > Recreational Water > Public Beaches > Blue-Green Algae (Cyanobacteria) Blooms

Additional information on Cyanobacteria Blooms (Blue-Green Algae) is available at HealthLinkBC: Cyanobacteria Blooms (Blue-green Algae) | HealthLink BC; https://www.healthlinkbc.ca/healthlinkbc-files/cyanobacteria-blooms-blue-green-algae

Additional information on algae is available on Ministry of Environment's Algae Watch website:

https://www2.gov.bc.ca/gov/content/environment/air-land-water/water-quality/algae-watch

We recognize and acknowledge that we are collectively gathered on the traditional, ancestral, and unceded territories of the seven Interior Region First Nations. This region is also home to 15 Chartered Métis Communities. It is with humility that we continue to strengthen our relationships with First Nation, Métis, and Inuit peoples across the Interior.

