1. October 15, 2019 Council Agenda And Correspondence

Documents:

OCTOBER 15, 2019 COUNCIL CORRESPONDENCE.PDF
OCTOBER 15, 2019 LATE ITEM 11.3 OKANAGAN REGIONAL LIBRARY.PDF
OCTOBER 15, 2019 ADDITIONAL INFORMATION ITEM 18.1 2019 COMMUNITY
RESILIENCY INVESTMENT PROGRAM.PDF
OCTOBER 15, 2019 LATE ITEM 11.2 S. CHALMERS EMAIL DATED OCTOBER
9, 2019 CLIMATE LEADERS.PDF
OCTOBER 15, 2019 AGENDA.PDF

INFORMATIONAL CORRESPONDENCE - OCTOBER 15, 2019

1.	Building Department - Building Statistics - September 2019	N
2.	Building Department - Building Permits - Yearly Statistics	N
3.	R. Parenteau, on behalf of the Friends and Family of Robert Nash - letter dated August	Α
	22, 2019 - Letter of Request	
4.	M. Sinhuber - letter dated September 4, 2019 - Request for Memorial Bench	Α
5.	J. Hindbo – email dated September 9, 2019 – Rats in Hillside	N
6.	S. Ladner - letter dated September 9, 2019 - Request for evidence for declaration of	
-	Climate Emergency	٨
7.	J. Seydell – letter to City of Salmon Arm, Centenoka Park Mall and No Frill's Owner	Α
0	dated September 9, 2019 - No Handicap Zone Parking in Front of Store Entrance	٨
8.	B. Leyenhorst, Gemm Diesel Ltd email dated September 12, 2019 - Cell Phone Tower	A
9. 10	A. Morris – email dated September 13, 2019 – Motor Vehicle Engine Idling	A
10.	A. Morris – email dated October 6, 2019 – Follow-up letter regarding unnecessary	A
11	vehicle engine idling (for Council discussion on October 15)	Α
11.	K. and R. Popham. – letter dated September 16, 2019 – Request for Paving of 45 th Avenue NE	A
12.	M. Zsadanyi – letter dated September 17, 2019 – Peter Jannink Nature Park	Α
13.	N. Harrish – letter dated September 19, 2019 – Condition of 45 Avenue between 25 and	A
15.	30 Streets	А
14.	C. Jarvis - email dated September 24, 2019 - Climate Change	Α
15.	D. Lovestone and R. Owa - letter dated September 25, 2019 - Jake Brakes	Α
16.	R. Lipscomb - letter dated October 1, 2019 - Request for "refrain from using retarder	Α
	brakes" signage	
17.	P. Peach – letter dated October 2, 2019 – Request for blue lights in the bollard lighting	A
	at City Hall	
18.	P. Webb – letter received October 2, 2019 – Upgrading of 45 Avenue NE to Community	Α
	Standards	
19.	B. Wilson – email dated October 4, 2019 – How will Salmon Arm act on this initiative?	A
20.	L. Wong, Manager, Downtown Salmon Arm – letter dated September 11, 2019 –	R
01	Christmas Pole Decorations	ъ
21.	S. Desautels, Executive Driector, Royal Canadian Legion #62, Salmon Arm, BC - letter	R
22	dated September 17, 2019 - Annual Poppy Campaign	N
22.	P. McIntyre-Paul, The Shuswap Trail Alliance – email dated September 24, 2019 –	TA
22	Shuswap Trail News L. Wang Managar Dovertovus Salman Arm. letter detad Santambar 27, 2019. Winter	R
23.	L. Wong, Manager, Downtown Salmon Arm – letter dated September 27, 2019 – Winter Bonfire Night	11
24.	L. Wong, Manager, Downtown Salmon Arm – letter dated October 1, 2019 – Treat Trail	R
2 4 . 25.	L. Wong, Manager, Downtown Salmon Arm – letter dated October 3, 2019 – Treble Clef	R
20.	Launch Celebration	-`
26.	T. Letham, President, Salmon Arm Pottery Club – letter dated October 3, 2019 – Grant-	N
_ U,	in-aid Funding	- •
27.	S. Caner, Chairperson, Shuswap Food Action Society – letter dated October 7, 2019 –	A
•	Application for funding area food action security plan	

28.	K. Conroy, Minister of Children and Family Development - email dated October 2,	N
	2019 – October is Foster Family Month	
29.	R. Vanderfluit, Registar, Youth Parliament of BC Alumni Society - letter dated	N
	September 12, 2019 - British Coulumbia Youth Parliament, 91st Parliament	
30.	I. Mackenzie, Seniors Advocate, Province of British Columbia - letter dated October 1,	N
	2019 - Statement from the Seniors Advocate on International Day of the Older Person	

CITY OF SALMONARM

CITY OF SALMON ARM BUILDING DEPARTMENT REPORT SEPTEMBER 2019

LAST YEAR (2018)
CURRENT MONTH YE

YEAR-TO-DATE

CURRENT YEAR (2019)
CURRENT MONTH YEAR-TO-DATE

_		NO.	VALUE	NO.	VALUE	NO.	VALUE	NO.	VALUE
1	New Single Family Dwellings	9	2,600,000	94	29,816,999	4	793,000	34	11,433,000
2	Misc. Additions etc. to SFD's	15	414,155	89	3,150,864	12	353,400	74	2,962,838
3	New Single Family Dwellings with suites					1	325,000	13	4,693,000
4	New Secondary/Detached Suites	L					_	9	569,600
5	New Modulars/MH's (Factory Built)	1	185,000	7	1,455,000	-	-	7	1,450,000
6	Misc. Additions etc. to Modulars/MH's	<u> </u>	-	66	75,155			12	70,770
7	MFD's (# Units)	1 (6)	1,700,000	9 (33)	6,400,000	2 (4)	880,000	5 (73	13,380,000
8	Misc. Additions etc. to MFD's			1	1,500	_		8	233,600
9	New Commercial	11	10,145,000	2	10,745,000		1	3	7,210,000
10	Misc. Additions etc. to Commercial	4	162,000	15	1,041,223	3	57,000	17	645,049
11	New Industrial			5	545,000	1	225,500	4	3,569,498
12	Misc. Additions etc. to Industrial		-	4	2,067,000			3 .	1,285,000
13	New Institutional			11	100,000			2	586,033
14	Misc. Additions etc. to Institutional	11	48,000	5	137,000	1	150,000	7	306,000
15	Signs	3	14,000	28	114,474	_ 2	12,582	29	253,971
16	Swimming Pools, Pool Buildings			1	40,000	1	134,000	3	254,000
17	Demolitions		<u>-</u>	5	<u></u>	2		17	_
18	Temporary Trailers, A & B Permits		<u> </u>	5	-	<u> </u>		3	_
19	Misc. Special Inspections, etc.		_	11		11		27	**
	TOTAL PERMITS ISSUED	34	15,268,155	288	55,689,215	30	2,930,482	277	48,902,359

MFD's - Apartment, Row, Duplex, Strata (# of dwelling units created) Farm building values not included



BUILDING PERMITS - YEARLY												
	JAN	FEB	MAR	APR	MAY	JUNE	JULY	AUG	SEPT	OCT	NOV	DEC
2001	585,500	11,938,550	12,265,250	12,842,790	13,534,790	14,712,550	16,330,650	17,717,625	19,031,075	19,895,255	21,318,855	21,458,195
2002	585,500	1,952,500	3,340,850	3,821,240	5,455,840	6,411,690	8,844,690	10,932,510	15,780,890	16,705,600	17,738,200	17,923,700
2003	130,110	920,780	2,974,020	4,486,120	5,993,320	13,294,120	15,555,250	17,937,005	20,318,920	22,000,340	24,005,740	24,782,360
2004	430,700	1,506,500	5,903,780	8,379,104	10,122,768	12,086,319	14,779,343	21,598,763	30,371,023	33,614,173	34,957,458	35,881,343
2005	1,072,000	2,269,650	4,344,750	6,806,152	12,110,482	28,031,457	29,985,585	34,743,645	37,600,445	42,915,856	45,525,611	47,576,746
2006	815,550	3,224,468	8,012, 44 9	11,501,929	16,084,809	20,066,533	23,714,194	26,370,890	36,479,806	37,278,358	42,332,995	43,077,170
2007	1,531,087	3,901,669	16,148,674	22,413,118	27,232,134	32,401,472	35,657,297	42,829,750	51,945,799	55,703,387	65,885,802	66,289,555
2008	1,797,604	4,203,429	12,947,058	27,647,379	33,857,533	36,582,025	39,759,375	42,395,454	45,412,474	50,699,301	53,383,541	53,522,880
2009	409,369	864,839	2,039,460	5,207,311	6,763,615	7,800,085	9,677,455	11,579,746	18,882,737	20,713,554	23,523,664	24,337,664
2010	1,518,563	2,708,062	5,931,546	10,081,816	12,260,236	13,526,546	16,597,121	18,790,511	19,848,804	21,174,632	22,953,692	27,249,702
2011	568,645	2,003,976	5,063,837	7,449,773	9,471,416	11,761,850	12,794,028	14,222,970	18,194,801	19,682,061	30,563,013	31,934,415
2012	2,189,660	3,128,562	4,794,040	6,337,260	10,000,544	12,120,246	17,883,185	24,375,078	26,118,787	26,493,820	28,130,500	28,666,430
2013	881,740	1,440,110	13,907,060	15,814,195	17,433,454	20,194,778	23,204,628	24,180,485	26,567,302	29,195,224	30,890,086	31,231,349
2014	665,304	2,806,404	8,075,941	20,789,869	27,574,834	29,877,686	33,456,523	41,971,923	42,784,769	44,804,191	46,460,471	47,707,993
2015	1,172,285	1,853,539	3,894,754	6,750,389	8,575,425	18,388,180	20,475,407	26,442,225	29,143,303	31,248,595	35,417,465	37,368,595
2016	1,268,865	2,298,280	4,987,625	8,904,610	12,253,660	16,279,464	19,265,124	23,811,029	29,823,014	36,084,949	40,154,959	41,418,659
2017	1,183,280	2,841,725	7,219,495	11,761,657	18,136,656	23,823,576	30,793,243	36,066,891	52,130,226	59,858,542	63,366,686	64,675,041
2018	1,970,104	3,943,104	10,028,787	14,363,122	20,252,322	30,488,747	37,540,412	40,421,060	55,689,215	59,634,580	64,988,531	66,797,572
2019	6,060,645	6,835,345	10,699,845	18,074,843	22,220,523	26,015,593	31,103,281	45,971,877	48,902,359			

August 22, 2019

From: Roger Parenteau, on behalf of the Friends and Family of Robert Nash

5220 11th Street NE, Salmon Arm, BC, V1E 3N3

To: Salmon Arm Mayor and Council

Box 40, 500 2 Avenue NE Salmon Arm, BC V1E 4N2

Re: Letter of Request

Honorable Mayor Harrison & Council Members,

As you are all likely aware, Salmon Arm recently lost a tireless community volunteer, a much-loved son, husband and father. Robert (Rob) Nash was killed while assisting the victims of a motor vehicle accident on the Coquihalla Highway on May 16, 2019.

In the weeks following his death, the outpouring of support from the community has inspired Heather, Leah and Andrew Nash, along with many of those who knew Rob, to come together to consider how to celebrate Rob's life and his commitment to our community.

Working in collaboration with individuals and groups that have been touched by Rob's passion for the outdoors, we wish to create a public space for anyone to enjoy and share in his love of the natural beauty of Salmon Arm. Robs' commitment to volunteerism, and the South Canoe and Larch Hills areas in particular, has led us to request your approval for the construction of a covered public shelter as part of the upcoming South Canoe Park redevelopment.

In keeping with the care and selflessness that the Nash family has exhibited toward their community, Heather has offered to provide the necessary funding for the construction of a shelter. She has further offered to donate timber from the Nash property for construction. Numerous friends have offered their skills, material and labour as well.

Following consultation with City Staff regarding this request, we have begun inquiries into geotechnical assessments and sourcing of materials. In addition, the Shuswap Trail Alliance is working to adapt an existing design for a shelter that will conform to design and building requirements.

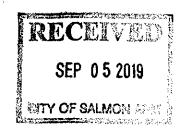
At present, we are not including a request that the structure be dedicated in honor of Rob. Heather has expressed her concern that such a request may cause a delay in construction and, that her priority is the creation of a space for all to enjoy; just as Rob would have wanted it.

Should you need any more information about the project, please do not hesitate to contact us.

Sincerely,

The Friends and Family of Robert Nash

September 4, 2019



Mayor and Council, Salmon Arm City Council, Salmon Arm, BC

Dear Mayor and Councilors

My family resided on 33rd Street, SE, in the vicinity of Little Mountain Park, from 1976 to 2014. During this time, we cycled, snow skied, hiked and walked our dog on the trails of this lovely space. Needless to say, the park provided us with many hours of enjoyment .The park was my husband's favorite spot to walk our dog and he much regretted that our move to the downtown, made the park less accessible.

As Henry recently passed away, the family has indicated an interest in acquiring a bench for the park in his memory. .I am now asking the permission of Council to do so. If permission is granted, could you please give me some guidance as to how I could accomplish this.

Yours truly,

Mary Sinhuber

#8, 51 8th Avenue, SW

Salmon Arm, BC

V1E 3L9

----Original Message----

From: Julie Hindbo

Sent: September 9, 2019 5:55 PM

To: Marcel Bedard

Subject: Rats in Hillside

Just want to make sure you are aware of the multiplying rats in this area (Hillside).

I caught two in rat traps this spring (at 611-21 Street SE). See photos below - one very large black rat and one smaller grayish one.

There was still snow on the ground when these were trapped and I could see by their footprints in the snow they came from under a hedge from neighbour on other side of hedge to the west. They were likely attracted by birdseed falling from a feeder above.

Just a few weeks ago my neighbour, across the street on east side, moved a shed and discovered a whole family of young rats. He put them in a deep pail and the mother rat came along and jumped in the pail and ran off with one of the little ones.

Please add this to your rat complaints file so this problem can be addressed asap!!

Thank you



Dear Councillor Louise Wallace-Richmond,

I would like to ask the council if they have considered any scientific evidence going into this vote on a climate emergency. I am also requesting all data and reports that the Salmon Arm City Hall is basing the emergency.

Councillor Lindgren made a comment about looking outside and that climate change was apparent. Can she please specify? She stated that we are having fires and floods. Does the SA City Council pass legislation on events that occurred last year and may not occur again for years?

I would like it to be put on record that I am a concerned citizen and I do not want any of the budget going towards the consultants in the EAC. This group has already presented fraudulent, fear-based information. On July 8th, 2019, Amy Vallerino stated that "By the end of summer when the province is on fire again." This has proven to be a false statement.

Is this the consultant that SA City Councillors will be creating a new "climate" job for? She is clearly unqualified and unknowledgeable about what is occurring in our climate. The EAC has shown that they have not considered all of the science available at this moment in time, and science is about looking at all of the facts.

Has the EAC and the City Councillors considered that fires do occur, and we have historical evidence of them? Has it been considered that in the late 1880s fires were a regular occurrence in British Columbia? G.M. Sproat reported in 1883 that much Kootenay timber had been burned, and that he had difficulty seeing the country for smoke haze. Miners at Idaho Peaks often had to remove minerals through "the char of recent fires."

This year we are not in smoke and the province is not burning up. It has been cold and wet due to the solar minimum. Surely the SA City Councillors have considered this solar cycle, as many scientists have brought forth this important information. What plans are our Councillors making for the coming Grand Solar Minimum? Farms will have to adjust; are the crops we grow being looked at and have heat growing days been considered?

It must be considered that the United Nations Intergovernmental Panel on Climate Change (UN IPCC) has been misleading humanity about climate changes. A UN scientist, Mörner, tried to warn the UN IPCC that it was publishing false information that would inevitably be discredited, but they simply ignored him. "They claim that there are 97 percent who are for it," Mörner said. "I claim that it is 97 percent of scientific facts against them." The data will not change, he said. And it is clear. If nothing else, when the next cooling phase begins — "everything points to that we are going into a new so-called grand solar minimum and that is in the middle of this century, maybe even as early as 2030" — then everybody will realize how wrong the warmists have been. He also expressed shock that the UN

¹ Cole Harris, "Industry and the Good Life around Idaho Peak," Canadian Historic Review 66, no. 3 (1985): 319.

and governments would parade children around at UN climate summits. Mörner also criticized that children would be used as **propaganda props**. "That is an insult to science." Will the SA City Councillors be basing a decision on the voices of children on September 9, 2019? Have all voices in the community been considered?

It must also be considered that Greta Thunberg offers only one path to salvation: an immediate halt to all carbon emissions – there can be no compromise. She arrived in North America on a racing yacht that was once named the **Edmond de Rothschild**, its construction cost upwards of €4 million.³

Yet, we are in a carbon drought. And there is less C02 on the planet than before humans arrived. Has the SA City Council considered the C02 present on the planet from 800,000 years ago and the C02 present today? I think these scientific facts will shock the Council, and I trust they have been considered before taking a vote that entails reducing carbon emissions. I am requesting the documents that have been considered regarding C02.

Has the British Columbia Supreme Court ruling been considered? As Councillor Lavery discussed the IPCC. Do all SA Councillors know that the IPCC is based on a MODEL? Has this model been considered and compared to what has actually occurred within the 20 years since it was concocted?

The BC Supreme Court outcome is expected to trigger severe legal repercussions for Dr Mann in the U.S. and may prove fatal to climate science claims that modern temperatures are "unprecedented." Dr Mann lost his case because he refused to show in open court his R2 regression numbers (the 'working out') behind the world-famous 'hockey stick' graph. He was found to be in contempt of court.

This is because under Canada's unique 'Truth Defense', Mann is now proven to have wilfully hidden his data, so the court may rule he hid it because it is fake. As such, the court must then dismiss Mann's entire libel suit with costs awarded to Ball and his team.⁴

Have the SA City Councillors considered this serious outcome before moving forward with a vote that is based on this model?

²Alex Newman, UN IPCC Scientist Blows Whistle on Lies About Climate, Sea Level, Tuesday, 12 February 2019, https://www.thenewamerican.com/tech/environment/item/31472-un-ipcc-scientist-blows-whistle-on-un-climate-lies

³ Graham Dockery, RT.com, Jul 31, 2019, Let them sail yachts: Why Greta Thunberg and the environmental elite hate you, https://www.rt.com/news/465501-greta-thunberg-hates-you/?fbclid=IwAR307Jd7O9xsfDUOGa0Kq9lcAviVnIW7E5-W3D3IUNJSS_dUShN5StmzW6o

⁴ https://www.thenewamerican.com/tech/environment/item/31472-un-ipcc-scientist-blows-whistle-on-un-climate-lies, see also: https://principia-scientific.org/breaking-news-dr-tim-ball-defeats-michael-manns-climate-lawsuit/

I would like to view all the documents and science that SA City Hall has on the climate science. It is my observation from the past two council meetings that 31,000 scientists have been ignored. I would like this to be addressed.

I strongly advise that the public's Constitutional right (Section 2 of the Charter) be honoured before this vote is taken. **If this does not occur, it will be shown that our council no longer represents the public**. What obligations does our council have to notify the public concerning important legislation? I have not seen anything that has notified the public about this vote.

I am asking for a "no" vote on the "climate crisis" and for every councillor to take the time to study why. World renowned scientists must be considered. Thus far in the last two SA City Council meetings it has not been proven that there is a "climate emergency."

Sincerely,

Susan Ladner

#4 121 3rd street SE

Salmon Arm, BC

V1E-1H5



Janice Seydell PO Box 312 McBride, BC VOJ 2E0

September 9, 2019

City of Salmon Arm Hall Council Administration 500 – 2Ave NE Salmon Arm, BC V1E 4N2

Centenoka Park Mall General Manager Brittney Lewis #317 – 360 Trans-Canada Highway Salmon Arm, V1E 1B4

No Frill's Owner Brad Housden Suite #2- 306 Trans-Canada Highway Salmon Arm, BC V1E 1B4

Re: NO Handicap Zone Parking in Front of Store Entrance

I'm writing this letter to inform you about my experience as a person with a permanent disability within the Province of BC. I was not aware you do not accommodate the handicap in front of the No Frill's grocery store. Only the mall entrance. Yet, you provide time slot – designated area parking for those who to choose to buy groceries online.

This leaves me frightened and distressed for all disabled individuals as well as handicap and the elderly, and those recovering from injuries, who pay to have handicap parking zone tags.

I had written previously to the No Frill's owner Brad Housden (June 24,2019) With No Reply. Therefore I'm taking the next steps to address this parking issue to the Mall and City of Salmon Arm.

At your next meetings, the grocery store, the mall and upcoming city council meeting, I request that you put my concern (Handicap Parking Zone's) on the Agenda to resolve the issue on Handicapped parking in the Centenoka Parking lot in front of the No Frill's Entrance.

I look forward to hearing from you with a written response. Thank you for addressing my concern.

Sincerely,

Janice Seydell

janice.seydell@outlook.com

Janie Seydell

Cc: Councillors:

Debbie Canon
Chad Eliason
Kevin Flynn
Louise Wallace Richmond
Tim Lavery
Sylvia Lindgren

Mayor Alan Harrison

Centenoka Park Mall Manager **Brittney Lewis** No Frill's Owner **Brad Housden** From: noreply@civicplus.com [mailto:noreply@civicplus.com]

Sent: Thursday, September 12, 2019 8:49 AM

To: Alan Harrison; Chad Eliason; Debbie Cannon; Kevin Flynn; Louise Wallace-Richmond; Sylvia

Lindgren; Tim Lavery; Carl Bannister; Erin Jackson **Subject:** Online Form Submittal: Mayor and Council

Mayor and Council

First Name

Brett

Last Name

Leyenhorst

Address:

#8 5270 Auto Road SE

Return email address:

Subject:

Cell Phone Tower

Body

Good Morning,

I am writing today in regards to cell service in our area of the Industrial Park. Over the last several months, the signal has deteriorated substantially. It is mainly noticeable for me at our facility (Gemm Diesel Ltd.) and the area around our building. It is at the point where I am unable to use my Cell Phone to make or receive calls and text messages can take hours before coming through. I have the same complaint from many of my co-workers along with customers who do business with us. In fact, in discussions with other companies within the Industrial Park, they are all experiencing the same issue affecting their businesses very negatively. In this day, it is becoming more and more common for customers to email and text parts and service request via text and as I'm sure you can appreciate, it can be very frustrating when no response is given from the service provider (us).

Within our company, we have people using many different cell phone providers all having issues meaning, I can not isolate just one provider (Telus, Bell, etc.). I have spent time on the phone being passed from department to department with the service providers only to be told that there is no planned improvements for this area and the only way that I can get something moving is to contact my City Officials. So, here we are.

I realize that the installation of another tower in this area is not something that will happen with just one email however, I am expecting that at the very least, a discussion will be opened up on the topic. As so many businesses and employers are being affected, I cannot imagine this is the first that the City of Salmon Arm is hearing about this issue. As I understand from the service providers, the fix would be another tower to help carry the ever increasing amount of cell phones and usage.

If this was only affecting our ability to use novelty things like social media, I would not entertain the thought of writing you about this but, it is having an affect on our business and customers which moves the issue up the priority list for me.

Thank you for your time and I look forward to hearing back.

Have a great day!!

Brett Leyenhorst General Manager Gemm Dlesel Ltd.

Would you like a response:

Yes

Disclaimer

Written and email correspondence addressed to Mayor and Council may become public documents once received by the City. Correspondence addressed to Mayor and Council is routinely published within the Correspondence Section of Regular Council Agendas.

Email not displaying correctly? View it in your browser.

From: Anne Morris

Sent: Friday, September 13, 2019 9:43 AM

To: Alan Harrison; Tim Lavery; Sylvia Lindgren; Louise Wallace-Richmond; Kevin Flynn; Debbie Cannon;

Chad Eliason

Cc: Erin Jackson

Subject: Motor Vehicle Engine Idling

His Worship, Mayor Alan Harrison, and Members of Council City of Salmon Arm

Your Worship and Members of Council:

I commend you for adopting the motion to have Salmon Arm declare a climate emergency and work towards achieving carbon neutrality consistent with the research of the Intergovernmental Panel on Climate Change (IPCC) and the BC Climate Leadership Plan.

However, I'm concerned that some members of Council seem to think Salmon Arm is already taking action commensurate with the IPCC Special Report of October 2018. This is not the case.

The IPCC Report concluded that aiming for a maximum warming of 2°C above pre-industrial levels will *not* protect the Earth from the worst effects of climate change, and it stressed that we need policies that will keep warming to within <u>1.5°C</u>. To do that, we need to cut greenhouse gas (GHG) emissions by 45 per cent below 2010 levels by 2030, and reach net zero GHG emissions by 2050. *Under current government policies, the world is heading for warming of at least 3°C*.

The Canadian Government's plan is to reduce GHG emissions 30 per cent below 2005 levels by 2030. But the government has already acknowledged that under this plan, coupled with provincial efforts, Canada is likely to miss that target.

My point is that the status quo is not enough. Bolder action is needed at the national, provincial, and local government levels. The City of Salmon Arm could contribute towards reducing GHG emissions by undertaking a public education program on the effects of motor vehicle engine idling, which in my experience is common in Salmon Arm.

An idling vehicle emits 20 times more GHG than one travelling at 50 km/hr. Idling is not only harmful to health; it is also detrimental to the modern automotive engine, and it wastes gasoline and money. In fact, one of the most powerful arguments in favour of reduced idling is an economic one.

For the average vehicle with a 3-litre engine, every 10 minutes of idling costs 300 millilitres (over 1 cup) in wasted fuel — and one half of a litre (over 2 cups) if your vehicle has a 5-litre engine.

Unnecessary idling wastes fuel – and wasted fuel is wasted money. If drivers of light-duty vehicles avoided idling by just three minutes a day, over the year Canadians would collectively save 630 million litres of fuel, and \$630 million in fuel costs (assuming a fuel cost of \$1.00 per litre). <https://www.nrcan.gc.ca/energy/efficiency/communities-infrastructure/transportation/idling/4459>

Both Kamloops and the Regional District of Central Okanagan have web pages with information about the effects of idling and what can be done to reduce it. https://www.kamloops.ca/our-community/environment-sustainability/air-quality/idle-reduction

https://www.regionaldistrict.com/your-services/air-quality-program/vehicle-idling.aspx

I encourage Salmon Arm City to undertake a public education campaign to inform citizens about the effects of idling. I find that most citizens are unaware of these effects, and when informed, are often willing to take action to reduce it. I would also appreciate receiving information regarding what has been done to implement the City's proposal to adopt an anti-idling policy for the City fleet.

With best wishes,

Anne Morris 281 - 8 St. NE From: Anne Morris

Sent: Sunday, October 6, 2019 8:44:11 PM

To: Alan Harrison; Tim Lavery; Sylvia Lindgren; Louise Wallace-Richmond; Kevin Flynn; Debbie Cannon;

Chad Eliason

Cc: Erin Jackson

Subject: Follow-up letter regarding unnecessary vehicle engine idling (for Council discussion on October

15th)

His Worship Mayor Alan Harrison and Members of City Council

City of Salmon Arm

Your Worship and Members of Council,

I am encouraged to learn that at your October 15 meeting, you will discuss my letter of September 13 in which I urged Council to engage in public education on the effects of unnecessary engine idling as a means of reducing it. That letter focused on the environmental and economic effects of idling. However, I would like to bring to your attention the health effects.

Vehicle exhaust is linked to health problems such as asthma and lung disease. Children are particularly vulnerable to this pollution because they inhale more air per pound of body weight. Canada has the highest rate of asthma in the world, and is the major reason for hospital admissions of children. In addition, studies have found links between exhaust exposures and stroke, cancers (including childhood leukemia), lower IQ levels in children, and adverse reproductive outcomes such as stunted fetal development, low birth weight, and premature birth.

Also, vehicle exhaust contains ultrafine particulates — small bits of unburnt fuel that are associated with a range of negative health effects. They can enter the bloodstream; they can also get into a pregnant woman's womb thus affecting the growing fetus. These particulates can also bypass the blood-brain barrier and enter the brain through our olfactory structures, thus increasing the risk of Alzheimer's disease. A study of six million Ontario residents showed that living within 50 metres of a major roadway was associated with a 7 to 11 per cent increase in the incidence of dementia.

The Ministry of Transportation informs me that the 2016 Annual Average Daily Traffic Count for the Highway passing the counter at 5th Street (AADT) is 23,862. This figure includes vehicle trips that originate in Salmon Arm. For vehicles passing through, the number is approximately 15,000, and 10 per cent of these are large trucks. Diesel vehicles produce 15 per cent more greenhouse gas emissions than gasoline vehicles.

The above information focuses on the health effects of vehicle exhaust from moving traffic. However, an idling vehicle emits nearly 20 times more pollution than one travelling at 50 km/h, thus multiplying greatly the health effects described above.

I strongly urge the City of Salmon Arm to engage in public education to inform citizens about the effects of unnecessary engine idling — the contribution to climate change, the waste of fuel, the negative effects on the modern automotive engine, as well as the economic and health effects.



The City could begin by creating an informative web site similar to that of the City of Kamloops. https://www.kamloops.ca/our-community/environment-sustainability/air-quality/idle-reduction

Further steps could be 1) discouraging the use of 'take out' windows, which are 'idling hotspots'; 2) encouraging the use of 'no idling' signs in shopping centre parking lots; 3) declaring downtown Salmon Arm a 'no idling' zone; 4) passing a 'no idling' bylaw to discourage unnecessary idling.

Hook forward to hearing your discussion of this important topic and hope you will decide in favour of engaging in public education around the issue of unnecessary engine idling.

Respectfully,

Anne Morris

281 - 8 St. NE

Salmon Arm

1790 50 AVE NE Salmon Arm BC VIE 2×3 Sept 16,2019.

To Mayor Haverson and City Council Members,

As you are now working on the city budget for 2020, please include the paving of 45 th AVE N.E. The condition of the road is just not acceptable for local residents use. It is own understanding that any lasement that is needed will we granted by the homeowner who is affected.

Gorns truly.

Kathy and Russell Pophery

City of Salmon Arm 500 2nd Ave. NE Salmon Arm, B.C. Sept . 17, 2019

To: Whoever it may concern

Re: Peter Jannink Nature Park

MacLean's magazine voted this city the best place to live in British Columbia. They obviously didn't set foot inside the above-named park.


I have phoned before about the constant garbage being dumped in the bushes and trees on the west side of the park, but it is now beyond a joke. Of course, it is known that homeless people camp in there and, if they don't or won't go elsewhere, they may have to be taught to clean up after themselves. However, they now make no secret of using this city park as a garbage dump, and not only the park but the property next door, West Harbour Village. Just beyond the gate at the border of the Village, one can easily see a lot of bulky trash which has been thrown amongst the burdock and other weeds.

Bicycles are frequently in the picnic area under the roof, and they are often seen being dismantled for parts to make other untraceable bikes, or vehicles to be towed behind them. The unused parts are thrown into the surrounding bushes, and screws are found in the grass. It is suspected that these bikes are stolen.

So our park is being used, not only by the homeless, but by thieves as well. Please do something about it. Many folk like the park for it's birdlife and view over the lake, and we'd hate to see it become more of an eyesore than it is now.

Margaret Zsadanyi





Norma and Bill Harisch 2826 45th Avenue NE Salmon Arm, BC

September 19, 209

Mayor and Council City of Salmon Arm PO Box 40 Salmon Arm, BC V1E 4N2

Mayor and Council;

I am writing to once again draw your attention to the condition of 45th Avenue NE. The unpaved section of the road between 25th and 30th Streets has continued to deteriorate and public works efforts to make repairs are short lived really a waste of public money, when a more permanent solution is available. In my opinion, when the city approved the Arsenault and Laitinen developments on 20th Street, paving this section of 45th should have been considered. Now with a third development on 20th street starting, the increase of heavy truck and work trucks will just make things worse. On paper it might appear that only two houses are affected by this situation, but in reality this is a busy road. There is a lot of daily traffic with people living along 20th and Raven using this as a cut through road to get to the highway. I know other people who use this route to get to Canoe in order to avoid highway traffic. Currently, the dump trucks and construction trucks hauling equipment and trailer have increased the amount of potholes and washboard to the point where we have been told by Public works that they are un-repairable. Trucks come around the corner off of 30th and hit the pot holes and bounce down the road over the washboard. The noise and dust is very disruptive to our enjoyment of our property. We understand that the construction will eventually come to an end but, it has been going on for four years and now with the new project will likely continue for another five years. There will still be the increased traffic from the new housing created.

My gardens, vegetables, and fruit are covered in dust most of the summer. I am told our garden has become something of a local attraction, and I often see busloads of seniors being driven by to enjoy looking at the roses. It can't be a comfortable ride for them. Crews applied dust control for the first time this year in mid-July and it did not last two weeks. It has been a month since we requested a second application and nothing to date. There is a daily stream of cyclists, walkers, and runners who also use this road, and they can be seen holding their hand to their face to stop from breathing in dust as vehicles pass. However, repeated dust control is not the long term answer.

The new houses being constructed on 20th are in the half- to a million dollar and up range, so I believe the taxes being paid by the new homeowners justify the cost of paving a stretch of five blocks. Please give serious consideration to this request, and if you haven't been on this road I suggest you come and have a look. Enjoy the roses while you are here.

Sincerely

Norma Harisch aus d

From: noreply@civicplus.com <noreply@civicplus.com>

Sent: Tuesday, September 24, 2019 1:45 PM

To: Alan Harrison aharrison@salmonarm.ca; Chad Eliason celiason@salmonarm.ca; Debbie Cannon

<<u>dcannon@salmonarm.ca</u>>; Kevin Flynn <<u>kflynn@salmonarm.ca</u>>; Louise Wallace-Richmond

lwallacerichmond@salmonarm.ca>; Sylvia Lindgren < slindgren@salmonarm.ca>; Tim Lavery

<tl>almonarm.ca</tl>
cbannister@salmonarm.ca; Erin Jackson

<eiackson@salmonarm.ca>


Subject: Online Form Submittal: Mayor and Council

Mayor and Council						
First Name	Cyndi					
Last Name	Jarvis					
Address:						
Return email address:						
Subject:	Climate Change					
Body	Good afternoon,					
	I would like to know from the Mayor and Council what steps are being taken to encourage residents to reduce their carbon footprint and assist in our climate change. I acknowledge the curbside recycle program, reduction of single-use plastic bags as well as the food waste program, but it's not enough. With our neighbor Kelowna, setting an example and being awarded for it, I would hope Salmon Arm is not just sitting idly by but instead working to set an example and take the lead in the Shuswap area. https://www.kelownacapnews.com/news/city-of-kelowna-receives-award-for-climate-change-commitment/					
	I believe a review of your city's open burning policy is urgently needed as recently done by the Regional District of Central Okanagan. https://www.regionaldistrict.com/media/232668/OutdoorBurningRelease.pdf					



	Thank you
Would you like a response:	Yes
documents on	mail correspondence addressed to Mayor and Council may become public ce received by the City. Correspondence addressed to Mayor and Council is shed within the Correspondence Section of Regular Council Agendas.

Email not displaying correctly? <u>View it in your browser.</u>



The City of Kelowna has again recieved recognition from the UBCM for its commitment to addressing climate change. (File)

City of Kelowna receives award for climate change commitment

The city was recognized for accelerating progress on B.C. Climate Action Charter commitments

MICHAEL RODRIGUEZ / Sep. 24, 2019 9:30 a.m. / LOCAL **NEWS / NEWS**

For the second year in a row, the City of Kelowna has been recognized by the Union of B.C. Municipalities for its commitment toward addressing climate change in the community.

The city was again awarded a Level 3 recognition, which is given to local governments for accelerating progress on B.C. Climate Action Charter commitments.

"The City has done a lot of great work to help reduce emissions and prepare the community for climate change," said Tracy Guidi, City of Kelowna sustainable coordinator.

"But we still have a long way to go to deliver on Imagine Kelowna's goals and Council's Priorities to take action and be resilient in the face of climate change."

Some of the initiatives the city has undertaken include:

- Implementing the Energy Step Code to make new buildings more energy-efficient and lower operating costs
- Converting 10,000 streetlights to LED that resulted in a 62 per cent reduction in energy use
- Hiring a Community Energy Specialist to focus on strategies, policies and opportunities for energy efficiency
- Expanding the City's active transportation network with a combined 73.3 km of new buffered bike lanes, multi-use paths, sidewalks and bike lanes added in 2018

- Collaborating with regional partners on the Clean Air and Safe Routes 4 Schools program: Pearson, Raymer, Belgo and South Kelowna Elementary schools participate in helping reduce school emissions
- Celebrating 10 years of the NeighbourWoods program, contributing more than 4,000 trees being planted by residents that help reduce pollution in the air, water and soil while providing shade, oxygen and humidity


"We know that the two biggest contributors to GHG emissions in Kelowna are on-road transportation and buildings," said Guidi.

"Climate change is happening now and affects everyone, and while the City is taking steps to make a difference, successfully reducing emissions requires the public to take an active role in impacting real change."

READ MORE: Okanagan breweries part of special collaboration

READ MORE: Kelowna has experienced a wetter September than usual

@michaelrdrguez michael.rodriguez@kelownacapnews.com Like us on Facebook and follow us on Twitter.



The City of Kelowna has again recieved recognition from the UBCM for its commitment to addressing climate change. (File)

City of Kelowna receives award for climate change commitment

The city was recognized for accelerating progress on B.C. Climate Action Charter commitments

MICHAEL RODRIGUEZ / Sep. 24, 2019 9:30 a.m. / LOCAL **NEWS / NEWS**

For the second year in a row, the City of Kelowna has been recognized by the Union of B.C. Municipalities for its commitment toward addressing climate change in the community.

The city was again awarded a Level 3 recognition, which is given to local governments for accelerating progress on B.C. Climate Action Charter commitments.

"The City has done a lot of great work to help reduce emissions and prepare the community for climate change," said Tracy Guidi, City of Kelowna sustainable coordinator.

"But we still have a long way to go to deliver on Imagine Kelowna's goals and Council's Priorities to take action and be resilient in the face of climate change."

Some of the initiatives the city has undertaken include:

- Implementing the Energy Step Code to make new buildings more energy-efficient and lower operating costs
- Converting 10,000 streetlights to LED that resulted in a 62 per cent reduction in energy use
- Hiring a Community Energy Specialist to focus on strategies, policies and opportunities for energy efficiency
- · Expanding the City's active transportation network with a combined 73.3 km of new buffered bike lanes, multi-use paths, sidewalks and bike lanes added in 2018

- Collaborating with regional partners on the Clean Air and Safe Routes 4 Schools program: Pearson, Raymer, Belgo and South Kelowna Elementary schools participate in helping reduce school emissions
- Celebrating 10 years of the NeighbourWoods program, contributing more than 4,000 trees being planted by residents that help reduce pollution in the air, water and soil while providing shade, oxygen and humidity

"We know that the two biggest contributors to GHG emissions in Kelowna are on-road transportation and buildings," said Guidi.

"Climate change is happening now and affects everyone, and while the City is taking steps to make a difference, successfully reducing emissions requires the public to take an active role in impacting real change."

READ MORE: Okanagan breweries part of special collaboration

READ MORE: Kelowna has experienced a wetter September than usual

@michaelrdrguez
michael.rodriguez@kelownacapnews.com
Like us on Facebook and follow us on Twitter.



News Release

1450 K.L.O. Road Kelowna, B.C. V1W 3Z4 Telephone: (250) 763-4918 Fax: (250) 763-0606 www.rdco.com www.facebook.com/regionaldistrict www.cordemergency.ca

September 23, 2019

Open Burning Changes with new Provincial Regulations

Starting October, 1st, open burning will be allowed for those eligible property owners with permits from their local fire department.

As in the past, fire departments in the Central Okanagan will issue permits to those who qualify and meet the requirements of local fire protection bylaws. If necessary each department enforces its own bylaw regulations.

However, as of September 15th, with the introduction of the Provincial Open Burning Smoke Control Regulations by the BC Ministry of Environment, before lighting any fire, anyone with a permit issued by their local fire department is also required to separately ensure compliance with those new regulations.

The new BC regulations divide the province into zones: the Central Okanagan is within the High Sensitivity Zone which means many new requirements must be met including new setbacks near neighbouring properties, hospitals, schools and health care facilities. As well, they must make efforts to reduce the amount of vegetative debris to be burned through alternative methods (reducing, reusing or recycling). The BC Ministry of Environment has detailed information available on its website to assist any property owner to comply with its regulations. Property owners should contact the Ministry if they have questions about the Open Burning and Smoke Control Regulations.

Burning permits issued under Central Okanagan bylaws are available from local fire departments.* Those eligible to burn within the four Central Okanagan East or Central Okanagan West electoral area fire protection areas (Ellison, Joe Rich, North Westside, Wilson's Landing) may call the Regional District at 250-469-6223 to obtain a permit. (Long Distance Collect Calls are accepted weekdays only between 8:00 am and 4:00 pm, excluding holidays). Residents with questions about the burn permit process in the Central Okanagan should contact their local fire jurisdiction.

Property owners with a valid permit from their local fire service and meeting all of the Provincial Open Burning Smoke Control Regulation must call the toll-free Outdoor Burning Hotline: 1-855-262-2876 (BURN) before lighting any fire to determine if open burning is allowed on a particular day. In order for burning to take place, both the Venting and Air Quality conditions must be good. This information will also be available each day after 8:00 am at rdco.com/airquality.

Under the Regional District Smoke Control Bylaw, nuisance smoke from open burning is not allowed in the City of Kelowna, the District of Lake Country, City of West Kelowna and the Central Okanagan East and Central Okanagan West Electoral Areas or under the bylaws of the District of Peachland. Yard waste such as leaves, pine needles, grass clippings, weeds and other garden waste are not allowed to be burned.

Violators of local bylaws could receive a fine or be charged with the cost of putting out the fire by their fire service. Residents are encouraged to report anyone violating local bylaws by burning on a non-burning

day by calling the Regional Fire Dispatch Center at 250-469-8577. Potential violations of the Provincial regulations should be reported to the BC RAPP line (1-877-952-7277).

Under Regional District and local fire bylaws permitted open burning must be complete on April 30th although the date may be adjusted depending on the local fire hazard. Central Okanagan residents should check with their local fire jurisdiction regarding regulations and restrictions on campfires, chimineas and other outdoor wood burning devices. Campfires are not allowed in the City of Kelowna.

-30-

Contacts:

Local Fire Chiefs Numbers Listed below Bruce Smith Communications Officer 250-469-6339

* Fire Department Jurisdictions for Permits

- Central Okanagan East or Central Okanagan West Electoral Areas (Residents of Ellison, Joe Rich, Wilson's Landing, North Westside fire departments):
 - Call the Regional District 250-469-6223 weekdays only 8:00 am 4:00 pm excluding holidays
 - Note: North Westside residents may call 'Collect'
- City of Kelowna residents Kelowna Fire Department 250-469-8801
- District of Lake Country residents Lake Country Fire Department 250-766-2327
- District of Peachland residents Peachland Fire Rescue Service 250-767-2841
 - Weekdays only 8:00 am 4:00 pm excluding holidays
- City of West Kelowna residents West Kelowna Fire/Rescue 778-797-3200
 - All burning permits are issued from Lakeview Station 32, 2708 Olalla Road



September 25, 2019

Dear Alan Harris and all of city council,

We are two Salmon Arm homeowners who have concerns about the increase in highway noise caused by the use of Jake brakes at all hours of the day and night. Given the increase of residents and hotel patrons on both sides of the highway, I would invite council to look at this issue to reduce noise and create safety.

As a resident who lives in Burlington Heights, the noise of the Jake brakes wakes us from a sound sleep nightly. Is there a possibility to place a sign requesting "Residential Area, use of Jake Brakes prohibited."?, Also, a reduction of speed sign closer to the top of the hill to give the trucks warning would be helpful. The truckers seem to be surprised in the reduction of speed halfway down the curved hill between Mcdonalds and the New Mariotte hotel. This is the place where they seem to engage their Jake breaks.

Thank for your consideration looking into this matter. I feel this is an important issue to the residents and businesses on both sides of the Trans Canada Highway.

Best Regards, Debbie Lovestone Rachel Owa, #2

8 881 16th Street, N.E. Salmon Arm

achiel Dwa.



October 1, 2019

Ruby Lipscomb 2111 – 12 Ave. NE Salmon Arm, BC



To Salmon Arm Council,

I am writing to request that signs stating "Refrain from using retarder brakes" be put up on Hwy. # 1, especially at the east end of Salmon Arm.

Trucks coming into the city from the east are often able to keep up a steady speed until they are going down the long hill to the city centre. This is when they use the retarder brakes. This loud abrasive noise can be heard for a long way along the highway and down the valley. If a truck does not have to stop at the lights on 30th street and highway #1 they are able to speed down the hill. It may help to have a lower speed limit for big trucks before 30th street.

I would very much appreciate consideration of these two suggestions at the Traffic Safety Committee meeting on November 14, 2019

Yours truly,

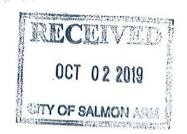
Ruby Lipscomb

October 2, 2019.

Mayor and Council and Erin Jackson, Director of Corporate Services.

Salmon Arm, BC.

Dear Mayor, Council and Erin Jackson,



Please accept this letter for November 2019 Diabetes Month and subsequent Novembers until a Cure has been found, to repeat last year's request of the installation of blue lights in all the bollard lighting at City Hall.

The November 14, 2018 acknowledgement letter to you mentioned of all the places I shared your kind deed, celebrating all people living with diabetes.

https://www.worlddiabetesday.org/about-wdd.html.

Regards and in Good Health,

Nel Peach

Petronella (Nel) Peach



1780 50th Ave NE Salmon Arm, BC, V1E 2X3 RECEIV

OCT 0 2 2019

OTY OF SALMON /

City of Salmon Arm Box 40, Salmon Arm, BC, V1E 4N2

Dear Mayor and Council

RE: Upgrading of 45th Ave NE to community standards

I wish to request that Council actively consider upgrading the present gravel portion of 45th Ave. NE, west from 30th St NE for approximately 300 meters.

I moved to my residence approximately 2 years ago and immediately noticed that this portion was the only segment of the all nearby roadways that was not paved. I do not know the history of why this was not completed when other local roadways were paved but believe it should be completed at this time.

I have noticed that there has been an large influx of new homes in this area, with even more now in the planning and construction stages, whose occupants normally utilize this roadway when travelling east as it is the most logical route to 30th Street NE. During the times I have used this section of roadway, either driving or walking, I have regularly noticed a significant number of vehicles either east or westbound. This traffic load is constant and should be included in your consideration.

I have been advised by city staff, and appreciate, that the roadbed is inadequate and therefore requires improvement that obviously will increase costing over simple paving. I was also advised that this segment of roadway was regularly graded but so far this year I believe this was done only once or twice, with the resultant surface improvement only lasting a week or so, before the surface reverted to potholes and wash boarding. I have noted vehicles travelling on the opposing side of the roadway to minimize potholes.

I may stand to be corrected but I have not identified any other segments of gravel portions of any significant vehicle route within city limits. I also have recently noted several instances of already paved city roadways being repaved to simply maintain the surfaces while this segment is in need of initial paving.

Based on the forgoing factors I request that this roadway segment be allocated for improvement within the 2020 construction period.

Sincerely,

Patrick WEBB

From: noreply@civicplus.com <noreply@civicplus.com>

Sent: Friday, October 4, 2019 12:50:44 PM

To: Alan Harrison aharrison@salmonarm.ca; Chad Eliason celiason@salmonarm.ca; Debbie Cannon

<<u>dcannon@salmonarm.ca</u>>; Kevin Flynn <<u>kflynn@salmonarm.ca</u>>; Louise Wallace-Richmond

Iwallacerichmond@salmonarm.ca>; Sylvia Lindgren < slindgren@salmonarm.ca>; Tim Lavery

<<u>tlavery@salmonarm.ca</u>>; Carl Bannister <<u>cbannister@salmonarm.ca</u>>; Erin Jackson

<ei>ejackson@salmonarm.ca>

Subject: Online Form Submittal: Mayor and Council

Mayor and Council			
First Name	Barry		
Last Name	Wilson		
Address:	Field not completed.		
Return email address:			
Subject:	How will Salmon Arm act on		. .
Body	Hi all. I'm interested to know the resource industry on clim the UBCM vote https://www.municipalities-to-work-with-change/	nate change? see t .mining.com/britis	his article about sh-columbias-
Would you like a response:	Yes		
documents once received by to routinely published within the	ence addressed to Mayor and he City. Correspondence addre Correspondence Section of Re	ssed to Mayor and gular Council Ager	l Council is adas.

Email not displaying correctly? <u>View it in your browser.</u>



British Columbia's municipalities to work with resource industry on climate change

MINING.COM Staff Writer | September 30, 2019 | 6:12 am Energy Canada



UBCM's 2019 Convention in Vancouver. (Image courtesy of the Union of British Columbia Municipalities).

The Union of British Columbia Municipalities endorsed resolution B135, a motion put forward by the city of Fort St. John, calling for municipalities to work collaboratively with industry to address the challenges posed by climate change and recognizing the importance of the resource industries working in the Canadian western province.

Back in February, Fort Saint John City Council passed its resolution for consideration at municipal associations in response to a growing number of municipalities across British Columbia sending letters to energy companies demanding they help pay for the costs of climate change.

A growing number of municipalities across British Columbia were sending letters to energy companies demanding they help pay for the costs of climate change

Among those municipalities was Port Moody whose Council was calling on the province to pass legislation holding energy companies financially liable for costs related to climate change. Similarly, Victoria City Council was calling for a class-action lawsuit.

The former proposal was recently dismissed by UBCM delegates, while the latter was withdrawn by Victoria Mayor Lisa Helps back in April.

"These are historic votes of confidence in the ability of British Columbians to work together to resolve the challenges presented by climate change, and a rejection of divisive legal action," said in a media statement Stewart Muir, executive director of Resource Works, a non-profit organization researching and promoting natural resources in B.C.

According to Muir, the vote promotes more positive interactions between authorities and resource companies. "[It sends] a strong message that B.C.'s mayors and councillors get that launching legal action against energy companies is not just ineffective grand-standing, but can prove costly and acrimonious. Instead, B.C.'s municipalities are ready to sit at the table with all stakeholders, including oil and gas companies, to move together towards a low-carbon future."

DOWNTOWN SALMONARM

City of Salmon Arm PO Box 40 Salmon Arm, BC, V1E 4N2

September 11, 2019

To Mayor and Council

RE: Christmas Pole Decorations

The Salmon Arm Downtown Improvement Association has commissioned a Salmon Arm business to manufacture hanging pole decorations for the winter season.

Last year, we commissioned 16 from this business which were installed along Alexander Street. This year we have another 16 on order for the coming season. DSA budgets for capital expenses every year to acquire the decorations and increase inventory.

There is a cost in not just the hardware, but the installation. We are requesting that for the 2019/2020 winter season, the City of Salmon Arm contributes to the downtown decorating by funding the cost of installation. This includes the rotating of the armatures, hanging and removing of the decorations.

We would like the decorations to be hung well before November 29th, the date of the Downtown Light Up. I would communicate with Public Works well in advance.

Thank you for considering this request and as always, appreciate your support for Downtown Salmon Arm events and activities.

Respectfully submitted

Lindsay Wong

Manager

DOWNTOWN SALMON ARM 250 SHUSWAP STREET NE, PO BOX 1928 SALMON ARM, BRITISH COLUMBIA V1E 4P9



September 17, 2019

City of Salmon Arm, Box 40, Salmon Arm, B.C. V1E 4N2

Dear Council Members,

The Royal Canadian Legion #62 requests permission to conduct our <u>Annual Poppy Campaign</u> and public canvassing for funds October 25, 2019 to November 10, 2019.

We also request permission to hold <u>Annual Remembrance Day Ceremonies</u> on November 11th, at the Cenotaph, with a Parade of Veterans along the usual route from the Legion premises, via Lakeshore Dr. and Alexander St. crossing the Trans-Canada Highway to the Cenotaph and return. (Attached route map)

Would you please forward a copy of this letter to the Public Works Foremen so that the borrowing of barricades and "No Parking" signs can be arranged for the day of Ceremonies.

A letter of liability insurance with City of Salmon Arm will be forwarded by our insurance agent.

We would like to invite you to attend our Annual Remembrance Day Celebrations on November 11th, 2019.

Our Parade will form up at the Legion at 10:30 a.m. Following the return of the Parade, we invite you to join us for an afternoon of entertainment and comradeship at the lounge.

We look forward to your Approval, Confirmation & Participation.

Fraternally,

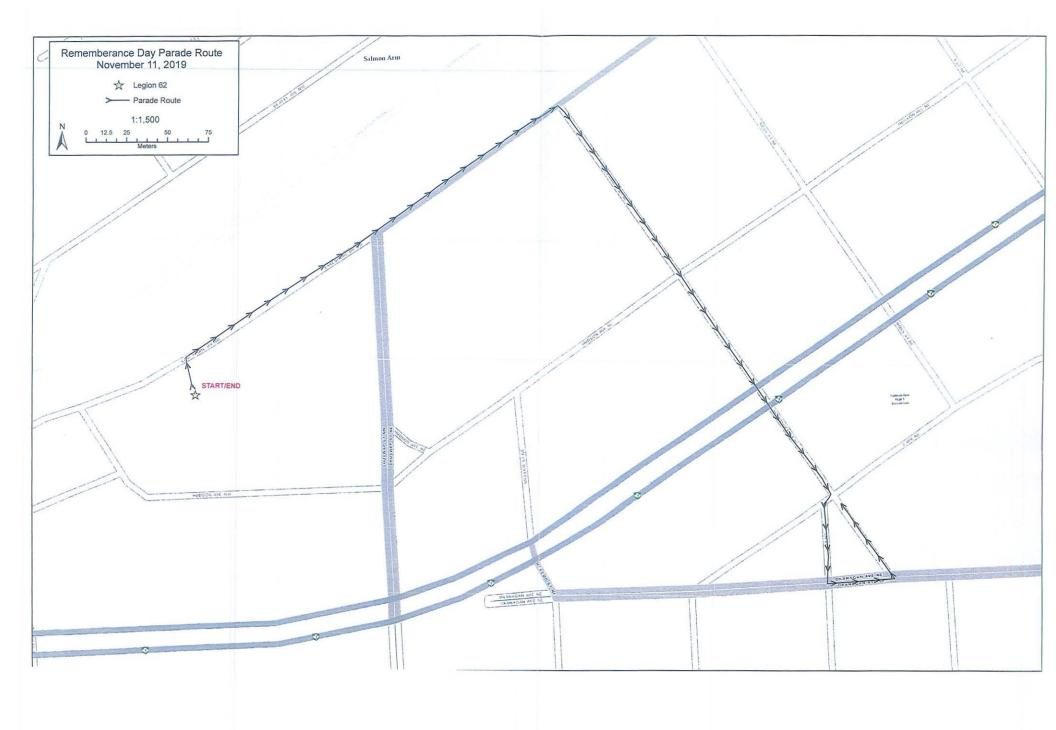
Shawn Desautels, CD Executive Director Royal Canadian Legion #62 Salmon Arm, BC

shawnlegion62@gmail.com

Cc:

RCMP Detachment Ministry of Transportation





From: Phil McIntyre-Paul

Sent: September 24, 2019 5:02 PM

To: Shuswap Trail News

Subject: BC Rural Dividend Program grants put on hold

Dear Shuswap Trail Alliance partners,

With great disappointment, I'm sending this to update you that we received a letter from the Province last last week to inform us that the BC Rural Dividend Program grant program has been put on hold.

As many of you know, we had submitted applications last month to support continued implementation of trails planning and development priorities throughout the region in 2020. The funds will apparently be redirected to offset the current forestry down-turn.

The BC Rural Dividend Program was thoughtfully administered to target strategic incremental planning and implementation of community economic development initiatives of benefit to rural communities over a succession of years. Growing more diverse, resilient rural economies was its goal.

It is also one of the few grants to specifically include a trails infrastructure stream, acknowledging the significant importance trails play for rural destination development, tourism, lifestyle attraction, and overall community health. It has allowed us to significantly work towards supporting strategic priorities within our regional trails and tourism economic development plans throughout the Shuswap. And has also been a noted catalyst for helping to launch Secwepeme First Nation economic development initiatives.

We gratefully acknowledge the financial support of the Province of British Columbia for these projects through the BCRDP each year since 2017, including the support for the Shuswap North Okanagan Rail Trail, the Secwepemc Landmarks and Trailhead Sign Project, regional trail

(22)

planning, and trail development with our partners in every area of the Shuswap Trails region. It has allowed us to significantly leverage annual local fund raising and in-kind contributions.

So we apologize on behalf of each of the communities and regions we had hoped to support in 2020 by leveraging our local fundraising through the BCRDP grants. We remain committed, however, to ensure our annual fundraising dollars have the greatest impact toward advancing our regional trails strategy and project priorities. So will search for new partners willing to join with us in improving the resiliency and health of our communities.

Please let us know of any grant opportunities you see that might allow us to leverage additional support for trail planning, construction, and improvements. And if you do have an opportunity to share the importance of the BC Rural Dividend Program with provincial leadership and encourage them to reinstate the program, please feel free to include our statement of support.

It continues to be a privilege to serve you all. Thank you.

With regards,

Phil McIntyre-Paul for the Shuswap Trail Alliance 250-804-1964

Phil McIntyre-Paul
The Shuswap Trail Alliance
c/o 250-804-1964
phil@shuswaptrails.com
www.shuswaptrailalliance.com

Mayor and Council City of Salmon Arm PO Box 40 Salmon Arm BC V1E 4N2

September 27, 2019

Dear Mayor Harrison and Council,

RE: Winter Bonfire Night

Downtown Salmon Arm's 2019 Christmas festivities include the 4th Annual Winter Bonfire Night, Thursday December 19, 5-7pm, along with Late Night Shopping.

We are requesting a street closure to vehicle traffic along Alexander Street, between Hudson Avenue and Lakeshore Drive. The closure would be in effect from 4-8pm.

We are planning on adding street hockey to the event, in addition to the already established activities! Of course, Santa and the Winter Queen will make special appearances.

Our members affected by the street closure request are encouraged to host their own activity to further increase the lively atmosphere.

We are seeking Council's approval for the event and for the street closure to vehicle traffic on Thursday December 19th, from 4-8pm.

Should you have further questions, please do not hesitate to contact me.

Thank you for your continued support of Downtown Salmon Arm.

Kind regards

Lindsay Worrg

Manager



Mayor and Council City of Salmon Arm PO Box 40 Salmon Arm, BC V1E 4N2

October 1, 2019

Dear Mayor and Council

Re: Treat Trail

We are requesting Mayor and Council's presence at our 29th Annual Treat Trail, Thursday October 31, 3-5pm 2019 as a Safety Volunteer.

This annual event brings out well over a thousand trick-or-treaters and their families to downtown. We are committed to offering a safe and fun event for the community.

Groups such as Citizens Patrol are so important to see that humans and vehicles are moved about safely throughout the core.

This year the Silverbacks are also volunteering their time.

Please consider volunteering a few hours on this day and participating in costume.

If you can be there, contact admin@salmonarmdowntown.com or info@salmonarmdowntown.com

by October 25 to be included as this year's Safety Volunteers.

Thank you for your time.

Regards

Lindsay Wong

Manager

DOWNTOWN SALMON ARM 250 SHUSWAP STREET NE, PO BOX 1928 SALMON ARM, BRITISH COLUMBIA V1E 4P9



SALMONARM SALMONARM

Mayor and Council City of Salmon Arm PO Box 40 Salmon Arm, BC V1E 4N2

October 3, 2019

Dear Mayor and Council

Re: Treble Clef Launch Celebration

Salmon Arm Downtown Improvement Association in partnership with Salmon Arm Economic Development is hosting a community celebration to launch the unveiling of the Treble Clef at Shuswap Park Mall.

The event date is Saturday November 2nd, 11-1pm along Alexander Street and Shuswap Park Mall.

We are requesting Council support for Alexander Street Closure (from Hudson Avenue to Lakeshore Drive) to vehicle traffic on November 2nd, from 7am -2pm.

There are plans to have musicians, choirs, a drum band, entertainers and food, surrounding the official launch.

The street closure early request is to accommodate the Downtown Farmer's Market vendors who will also be a part of the event.

We are expecting a large turn-out for the unveiling of this highly anticipated art piece.

Should you have further questions, please don't hesitate to contact me.

Thank you for your continued support for downtown events and activities.

Regards


Lindsay Wong

Manager

cc. Bill Laird

Lana Fitt - SAEDS

DOWNTOWN SALMON ARM 250 SHUSWAP STREET NE, PO BOX 1928 SALMON ARM, BRITISH COLUMBIA V1E 4P9





Salmon Arm Pottery Club

C/O 1610 - 18th St. NE Salmon Arm, BC, V1E 2T9

City of Salmon Arm Mayor and Council PO Box 40 Salmon Arm, BC, V1E 4N2

Oct. 3, 2019

Dear Mayor Harrison and City Council,

The Salmon Arm Pottery Club is extremely grateful for your generous funding (via a Grant-in-Aid) in support for our project to replace the ceiling light fixtures in the lower level of the City-owned Art Gallery building. Our project commenced last year with the completion of the light fixture upgrades in 3 smaller rooms and now, with supplemental funding from the Salmar Community Association, on Sept.18th the large multipurpose room has also received upgrades.

We are appreciative of your support and welcome you to see the improvements for yourself and to tour our pottery studio. You may drop in on us on a Monday, Wednesday, or Saturday morning when we rent the space or call me to make other arrangements.

Sincerely,

Tina Letham, Salmon Arm Pottery Club President

250-832-8676(home) or ctletham@telus.net

Tina Letham

Dear Mayor and Council,

re; Application for funding, area food security plan.

Further to our recent discussions and correspondence regarding local food security, I have recently received notice of a significant funding opportunity sponsored by the Interior Health Authority, a multiyear funding grant for municipalities to develop a food security plan (up to \$15K per year for 3 years).

Food security planning is not only about ensuring that we all have access to food, but creating opportunities to develop the local economy in the areas of agriculture, food processing and food tourism.

For example, part of the plan might be to create a current list of all of the food producers and processors in our area. This information could then be used to connect people to the proposed Food Hub. It could also be used to connect local producers with restaurants, to attract vendors to our Farm Markets and build local Agritourism.

A food security plan could reduce the City's costs by redirecting food waste from the landfill. For example, having a public list of organizations and programs that rescue and re-direct food (such as local gleaners and Second Harvest) available will help interested residents and businesses find homes for their excess food.

A food security plan can help foster a strong food culture, where local food becomes a significant part of daily food experience for both residents and visitors alike. People with strong food culture support local producers and grocery stores, rather than shopping in other communities. Tourists want to visit and spend their money in cities with strong food culture because they want to taste delicious food and wine.

A food security plan can be a bridge to reconciliation with local Indigenous groups, discussing how it could incorporate access to traditional food and how it can promote stewardship of both land and water.

And finally, a food security plan could fulfill some of the recommendations of the Shuswap Agricultural Strategy and build on it.

It is our opinion that since Revelstoke is part of the CSRD, and already has a food security plan, the CSRD would not be as strong a candidate as the City of Salmon Arm to partner with the Shuswap food action Society in applying for this funding opportunity.

I understand that the grant funds can be used to pay for human resources or a consultant to develop the food security plan. The funds can also pay for the cost of community engagement. The one grant requirement that you should be aware of is that,

"Local government are expected to provide matching investment for the duration of the project. Reasonable in-kind contributions are acceptable but committed monetary contribution is preferred."

I will be pleased to discuss this funding opportunity further, at your convenience.

Thank you for your consideration of this request

Serena Caner, chairperson

Shuswap Food Action Society



Objectives of Funding

- Development of a food security plan (1,2) and adoption of the plan for implementation.
- · Implementation of an existing food security plan.
- Development of and/or coordination of a Regional Food Security Network. (3)

Eligible Applicants

A local government, such as a municipality or regional district located within Interior Health are eligible to apply. Collaboration between two or more local governments is acceptable, but one should be designated as the lead.

Local government are expected to provide matching investment for the duration of the project. Reasonable in-kind contributions are acceptable but committed monetary contribution is preferred.

Preference will be given to local governments who have not received CFAI multi-year funding in the past.

Funding Streams

This funding is one stream of the Community Food Action Initiative grant program. The two funding streams are: 1) local government 2) Aboriginal

First Nation Governments that are interested in developing a food security plan or network can apply through the Aboriginal Funding stream.

Funding Available

For the two funding streams combined, a total of four multi-year grants are available for up to \$15,000 per year, which will be provided annually between April 1, 2020-March 31, 2023. The total grant over the three years will not exceed \$45,000. Annual funding is contingent upon two conditions:

- 1. Delivery of provincial funds to Interior Health.
- 2. Satisfactory completion of all requirements in the Letter of Agreement.

Eligible Uses for Funds

- Funding human resources or a consultant to develop and/or implement a food security plan.
- Costs associated to engage multiple sectors of the community to guide the development and/or implementation of the plan, e.g. community engagement process, formation of an advisory group, such as a Food Policy Council or Food Action group, travel costs etc...
- Funding human resources or a consultant to develop and/or coordinate a Regional Food Security Network.

Ineligible Uses of Funds

Funds are not to be used for the operation or creation of a food action project. For example, establish a Community Garden, operate a Community Kitchen, fund emergency food aid or meal programs, or personnel costs to coordinate or operate a food action project.



Application Process

The complete application and Letters of Commitment must be received via email by <u>4:00 pm PST, Monday, December 9, 2019</u> to Jill Worboys, jill.worboys@interiorhealth.ca.

Proposals must be submitted in PDF format and have standard page borders, size eleven font and **not** exceed ten pages total.

Applications received after the deadline or incomplete applications will NOT be accepted.

Should you have any additional questions, or do not receive confirmation of the receipt of your completed application, please phone Jill Worboys at 250-469-7070 ext 12292.

An Interior Health Committee will review applications. By January 17, 2020, all successful and unsuccessful applicants will be notified. Interior Health reserves the right not to release CFAI funds if no applicant meets the selection criteria.

We encourage applicants to contact Jill Worboys to discuss eligibility. A webinar will be scheduled to explain the funding and answer questions. Please contact Jill Worboys for dates and times: jill.worboys@interiorhealth.ca or 250-469-7070 ext 12292. Jill is not part of the IH Review Committee.

Definitions

- (1) Food Security, is a complex term without a single definition. Interior Health aligns with how the BC Centre for Disease Control outlines the goals of food security: increasing the physical, social and economic access to nutritious, safe, personally and culturally acceptable food with a focus on increasing availability of healthy food produced in a sustainable manner. Food Security encompasses two different elements:
 - a. Household Food Insecurity The primary cause of household food insecurity is due to the inadequate or insecure access to food due to financial constraints.
 - Food System A food system is understood as the production, harvesting, processing, distribution, consumption and waste management of food.
- (2) A Food Security Plan takes a systems approach to achieve Food Security including both the food system and household food insecurity.

A systems approach can include but are not limited to:

- a. How and where is food grown in the community?
- b. What public and private land is available to grow food now and in the future?
- c. How can existing and new food growers be helped?
- d. Do places exist that can process and prepare food locally?
- e. Do adequate food distribution systems exist to get locally produced food to retailers, restaurants, and institutions?
- f. Can the public purchase or get food in different ways and locations within the community.
- g. How are local agriculture and food production promoted culturally, environmentally and economically?



- h. Can food waste be reduced or used (across production, processing, distribution, retail and household)?
- i. Can resources such as fuel, water or soil used to grow food be conserved or recycled?
- j. How can the local food system plan incorporate access to traditional food for urban Aboriginal people and people living on surrounding reserves?
- k. How will education about the importance of the food system to the community, businesses and organizations be undertaken?
- I. What activities can build individual community members' food skills?
- m. How can businesses, organizations, and public and private institutions support the use of local food?
- n. What policies can be adopted to support a sustainable food system?
- o. Is local food accessible by everyone? What barriers can be reduced to increase equitable access to food? What social policies might be needed at local, provincial and federal level to address household food insecurity?

For examples of Food Security plans, see examples on the following community websites:

Town of Oliver Food Security Plan
Kamloops Food and Urban Agriculture Plan
Metro Vancouver Regional Food Security Plan
Revelstoke Food Security Plan

(3) Regional Food Security Network

a. What is a food security network?

A food security network acts as a connector and a leader by identifying opportunities for collaboration and alignment between many partners who are working to improve food security with in a region. The goal of a food security network is to support collective action toward a common set of goals and priorities for a region and improve the capacity of partners to address their own food security goals. Networks vary in structure and comprise of many organizations collaborating. A Network may not be formally called a network.

Examples of network members:

- Local governments
- Food policy/food action groups
- Interior Health
- Academia
- Indigenous organizations and communities
- Farmers, farming associations, food processors and distributors
- Organizations that offer food programming (food banks, community kitchens and gardens etc.)
- Schools
- Economic development organizations



b. Why develop regional food security networks?

A community engagement process was completed in 2018 to determine interest in and feasibility of supporting Regional Food Security Networks across the Interior Health region. The engagement included connecting with community members, organizations and local government across the Interior Health regions through surveys, interviews and focus groups. The results of this engagement show that many regions have an interest in Regional Food Security Networks; however, regions differ in capacity, structure and ability to lead the work. More information about the community engagement process and feedback received can be found in the attached document "Regional Food Security Network Feasibility Assessment Highlight Sheet".

c. What does regional mean?

A region can be defined in many ways. It is generally a particular land area based on geography, political boundary, a particular characteristic or something that it is well known for.

A region can follow political boundaries such as regional district and traditional territory boundaries eg. Cariboo Regional District, Ktunaxa. A region can also follow other boundaries such as food sheds and water sheds eg. Columbia Basin. A region may also cover areas of similar topography and climate eg. Okanagan Valley. A number of municipalities can also make up a region.

d. Why would a local government be interested in supporting a Regional Food Security Network?

Networks can bring people together and catalyze action to meet local government priorities. Food systems, agriculture, food security in our community, economic development and climate action all require commitment and action from various sectors. Networks can facilitate partnerships amongst a variety of sectors to help move forward common goals.

What is local government's role in regional food security networks or development/implementation of a food security plan?

When developing and coordinating a regional food security network or developing and implementing a food security plan, a local government's involvement has the potential to contribute to the sustainability of the work. A local government can play different roles:

- · Lead the project
 - Use CFAI funds to support staff time to carry out the project.
- Act as a key partner and work alongside an organization(s).
 - Use CFAI fund to hire a consultant such as a local community group or academic to lead the project.

From: MCF Info MCF:EX [mailto:MCF.Info@gov.bc.ca]

Sent: Wednesday, October 02, 2019 11:46 AM

Subject: Letter from the Honourable Katrine Conroy, Minister of Children and Family Development

VIA E-MAIL

Ref: 244644

His Worship Mayor Alan Harrison and Council

City of Salmon Arm

E-mail: cityhall@salmonarm.ca

Dear Mayor Harrison and Council:

It is my pleasure to once again proclaim October as Foster Family Month in British Columbia. As Minister of Children and Family Development, I am honoured to recognize some of our province's most dedicated people. October presents an opportunity to express our gratitude for the selfless work of a foster parent, who provides not only food and shelter but also, more importantly, positively nurtures and guides the lives of British Columbia's most vulnerable children and youth.

Government relies on foster caregivers to provide day-to-day stability, care and support to these young people; without them our system would be inoperable, and we would fail to support those who need it most. It brings me great joy to report that, as part of government's commitment to supporting foster caregivers in their important work, the BC Government announced an increase to the Family Care Rate (also called the maintenance rate) in February 2019. This increase took effect in April 2019 and marks the first maintenance rate increase since 2009. Although alleviating some financial pressures is a step in the right direction, our province continues to owe foster caregivers a huge debt of gratitude.

This month, I invite you to show the people in your community how important these everyday heroes are to our province. I want to encourage you to get involved in celebrating these amazing individuals and their families for working day and night to provide support to children and youth in care. It is my hope that you take the time to acknowledge, host, celebrate, and participate in Foster Family Month appreciation events in your community.

On behalf of the Government of British Columbia, thank you for your continued support in recognizing the foster caregivers in your community.

Sincerely,

ORIGINAL SIGNED BY

Katrine Conroy

Minister

Youth Parliament of British Columbia



Alumni Society

509 – 1383 Marinaside Cr Vancouver, BC V6Z 2W9

(604) 604-646-6623 registrar@bcyp.org

Dear Sir or Madam:

12 September 2019

Re: British Columbia Youth Parliament, 91st Parliament

The British Columbia Youth Parliament's 91st Parliament will hold its parliamentary session in Victoria at the Provincial Legislative Chambers from December 27 to 31, 2018. The Youth Parliament is a province-wide non-partisan organization for young people ages 16 to 21. It teaches citizenship skills through participation in the December parliamentary session and in community service activities throughout the year. Youth Parliament is a one-year commitment.

I invite you to encourage eligible youth from your municipality or region to apply to sit as members of the Youth Parliament. BCYP is non-partisan, and applicants need only be interested in learning more about the parliamentary process and in serving their community. If your municipality sponsors a "youth of the year" award or has a municipal youth council, young people with that sort of initiative and involvement are ideal candidates for BCYP.

Each applicant who is accepted to attend as a member of BCYP must pay a \$399 registration fee. Thanks to fundraising efforts, a portion of the cost of transportation and accommodation is reduced but we encourage your municipality to contribute to the fees for those applicants in need. Many municipalities are able to provide generous financial support by covering the registration fee. This is certainly something that we appreciate and encourage since we are only able to provide bursaries to a small number of applicants. If the approval of financial support causes any delay, we encourage the applicant to send in their forms on time along with a note saying that the cheque will arrive after the deadline. In this case, if we receive the completed form and personal statement before the deadline, it will be considered received on time. If you are not able to aid, a limited number of bursaries are available for applicants who cannot meet the expense of the registration fee. Requesting financial assistance will not affect an applicant's chance of being selected as a member.

Members will sit and debate in the Legislative Chambers for five days and will be accommodated for four nights at the Quality Inn in Victoria. During that time, participants are supervised by members of the Board of Directors of the Youth Parliament of B.C. Alumni Society and other youth parliament alumni. In addition, transportation to and from Victoria will be provided for all members who require it.

I have enclosed an application form and a brochure about BCYP. I encourage you to make the application form and brochure available to interested young people and to make copies of the forms as needed. A soft copy of the form, brochure and poster are available from our website at https://bcyp.org/applying/.

All applications must be received by October 29, 2019. Applicants will be notified whether they have been selected in mid-November. If you require more information, please contact me by telephone or e-mail as indicated above, or visit our website at www.bcyp.org.

Yours truly,

Rhonda Vanderfluit

Registrar, Youth Parliament of B.C. Alumni Society





British Columbia Youth Parliament

Application Package & Background Information 91st Parliamentary Session December 27-31, 2019 - Victoria, BC

WHAT IS BCYP?

British Columbia Youth Parliament (BCYP) is a youth organization that recognizes every young person's potential to lead and serve in the community. Since 1924, BCYP has provided a forum for young people to develop skills in leadership, organization, public speaking, and the parliamentary process, and to put these skills into practice through service to youth in their local communities.

BCYP is not affiliated with any political party and is a non-profit organization.

Membership in BCYP begins with attending the Parliamentary Session in Victoria and continues throughout 2020. For detailed information about BCYP's activities, visit our website, www.bcyp.org.

BCYP'S ACTIVITIES

BCYP's year begins with the Parliamentary Session from December 27 – 31, 2019. Members sit in the Legislative Assembly in Victoria and use the parliamentary style of debate to plan educational and service projects, establish BCYP's financial commitments, and amend BCYP's governing legislation.

At Session, Members:

- · Meet young people from all over the province;
- Debate Cabinet's legislation which sets out BCYP's activities for 2020;
- Debate current local, national, and international issues;
- Learn about debating and the rules of parliamentary procedure;
- Elect BCYP's Premier, Deputy Speaker, and Leader of the Opposition for the 92nd Parliament.

After Session, Members put into action the plans made at Session, which usually include:

- · Volunteer service projects in their home communities;
- Group volunteer service projects with summer camps, food banks charity walks, soup kitchens, and other service groups;
- Special projects which vary depending on annual legislation but have included summer festivals, children's day camps and Camp Phoenix;
- Regional Youth Parliaments;
- Fundraising events;
- Social activities with other Members.

WHO CAN ATTEND?

Each year 97 youth are "elected" to BCYP as representatives of their communities. Each applicant must be nominated by an organization committed to youth (i.e. a school, community group, club, municipality or church). Five members of that group must indicate their support by signing the application form.

To be eligible for membership you must be:

- Age 16 21 (inclusive) as of Dec. 31, 2019;
- A resident of British Columbia;
- Nominated by an organization committed to youth;
- Willing and able to participate in BCYP's activities for one year.

Due to the limited number of seats in the Provincial Legislature, only 97 applicants will be selected to become Members.

SESSIONAL ARRANGEMENTS

Accommodations: Accommodation at the Quality Inn in Victoria is provided for all Members for the nights of December 27 – 30 (inclusive). Members share rooms with other Members of the same gender.

Transportation: Transportation for Members residing outside the Victoria area is included in the registration fee. Members living in the Interior, North, or North Island will be required to travel on December 26 and January 1.

Meals: Each Member is responsible for the cost of all meals in Victoria. Some dinners will be at assigned restaurants, others free-choice.

PRE-SESSIONAL INFORMATION

The Registrar will notify all applicants by email or mail as to their acceptance status by mid-November. Accepted Members are provided with an orientation package prior to Session and are invited to attend one of the Pre-Sessional Workshops held in different regions of the province. The details of the workshops will be announced in the acceptance letters.

FOR MORE INFORMATION

Inquiries from applicants, parents and nominating organizations are welcomed. Please contact:

Rhonda Vanderfluit, Registrar registrar@bcyp.org 604-646-6623

APPLICATION PROCEDURE

Complete the attached application form (pages 3 and 4 of this package) and forward it with your personal statement and registration fee (or financial support request form) to: (please hold onto pages 1 and 2 for future reference)

Rhonda Vanderfluit, Registrar 509 – 1383 Marinaside Cres. Vancouver, BC V6Z 2W9

e-mail: registrar@bcyp.org

Fax: 604-731-0081

Applications must be *RECEIVED* by Tuesday, October 29, 2019 by mail, fax, or email attachment. If you send the application by email attachment, please also mail the original signed copy with your application fee.

Please print clearly. Illegible or incomplete applications may be rejected.

REGISTRATION FEE

The registration fee for each member is \$399. A cheque or money order made payable to the Youth Parliament of B.C. Alumni Society must be sent with the application form. If the application form is sent by fax or e-mail, payment must be sent by mail, to follow, with the original signed application as soon as possible (any acceptance is not final until the registration fee is received). We are not able to receive payment by credit card or eTransfer. Registration fees will be held until Session (but not cashed) for those on the waitlist, and returned to those not accepted. NSF cheques are subject to a \$45 fee.

Applicants who are in financial need are first encouraged to approach school and community groups to contribute to the cost of the application fee. For those who are not able to secure outside funding, a limited amount of **financial support is available from BCYP.** For more information, please contact the Registrar **before** the October 29 application deadline to receive a **financial support request form** to include along with your application form. So that we can provide support for as many members as possible, we encourage applicants to submit a cheque for whatever portion of the application fee they can afford. Requests for financial assistance cannot be considered after applicants have been accepted as members.

CANCELLATION

Accepted members who cancel on or before December 12 will receive a refund of their registration fee minus a \$25 cancellation fee, unless travel tickets have been purchased in which case no refund is issued. No refunds will be issued to any member cancelling after December 12.

THANKS TO OUR SPONSOR

British Columbia Youth Parliament is sponsored by the Youth Parliament of BC Alumni Society, a registered, non-profit organization composed of past members of BCYP.

Please keep this information page for future reference and only mail in the application on page 3 and 4.

APPLICATION FORM - NINETY-FIRST BC YOUTH PARLIAMENT

LAST name:	FIRST name:	GENDER:	Room with: M	□F
☐ I identify as an indigeno	us/aboriginal person			
CURRENT ADDRESS (incl	uding temporary/University residen	ice):		
STREET / PO BOX:		CITY:		
POSTAL CODE:	P	PHONE: ()		_
E-MAIL:	CELL	PHONE: ()		_
PERMANENT ADDRESS (i	.e. parents) or STREET ADDRESS if o	different from above:		
STREET / PO BOX:		CITY:		
POSTAL CODE:	HOME	 = Phone: ()		
	CTORIA REQUIRED FROM:			
	RESS PERMANENT ADDRESS [☐ OTHER:		
BIRTHDATE: (YYYY/MM/DD)	SCHO	OL/UNIVERSITY:		
NOMINATING ORGANIZATIO	ON:			
STREET:	<u>.</u>	CITY:		
POSTAL CODE:	P	PHONE: ()		
CONTACT TEACHER / COOR	DINATOR NAME:	E-MAIL:		
SIGNATURE OF TEACHER / 0	GROUP COORDINATOR:			
Would you (teacher/coordina	ator) like to receive a personal print and e		package each year?	
THE FOLLOWING MEMBERS/STU	JDENTS of		NOMINATE	
	<i>(NAME)</i> A MEMBER/STUDENT OF OUR ORG.	E OF ORGANIZATION/SCHOOL)		
FTUE MOMENTAL TYPE				
Name	NG SIGNATURES REQUIRED: (other m Signature	email	nization/school)	
-				

APPLICATIONS MUST BE RECEIVED BY OCTOBER 29, 2019

PERSONAL STATEMENT

At the Parliamentary Session in Victoria, Members of BCYP participate in parliamentary debating and plan activities and community service for the upcoming year. During the year, Members are responsible for service and fundraising in their communities and organize and participate in projects such as Regional Youth Parliaments, fundraising events, community outreach projects, and other service and debating activities.

Please attach a **one-page** personal statement, outlining:

1. Why you would like to be a Member of BCYP;

VOLUTH DARLTAMENT EXPERTENCE

- 2. What type of activities you have been/are, or intend to become, involved with in your community;
- 3. Any activities you have been/are involved with that relate to debate or public speaking;
- 4. With reference to the preceding paragraphs, how you believe you can personally contribute to BCYP, including debate at Session AND its projects and other activities throughout the Sessional year.

100 III I AKETAMENI EXIE	KILIKCL	
Have you attended BCYP before?	☐ Yes	☐ No
If yes, do you wish to become	a member of the A	Alumni Society?
	Yes	☐ No ☐ Already on the list
may include requests for donati	ons or other items	or consent to receive e-mail communications from the Alumni Society, which of a commercial nature? (Note: answering "No" below means you will not snewsletter <i>The Speaker</i> or email invitations to alumni events.)
	Yes	☐ No
Have you attended a Regional Youth Par	liament as a Memb	
Yes (as a member) Ye	s (as an ambassad	or)
How did you first hear about BCYP? (Ple	ase choose one op	otion)
☐ From a teacher ☐ From	ı a group leader	Saw a poster/brochure (where?)
☐ Through a Regional Youth Pa	liament	☐ From a member or alumnus of BCYP or a RYP
(which one?)	(name of individual:)
☐ Facebook ☐ Instagram		Other (please specify:)
		WAIVER
executors and administrators, waives an Society, and their directors, officers, and	y and all claims for agents for any and	Parliament (BCYP), the undersigned on behalf of the Applicant and all heirs, damages against BCYP and the Youth Parliament of British Columbia Alumni d all injuries or loss which the Applicant may suffer during, or in connection ortation to or from Session or any other activity.
Applicant's Signature:		
If under 19, Signature of Parent or Guard	dian:	
Printed Name of Parent or Guardian Sign	ing:	
(Applicant should sign even if a parent o	r guardian is also r	required to sign.)
Please remember to:		
☐ Save a legible scan of this form fo	r your records. As a	a backup, you may email the scan to:
registrar@bcyp.org or fax: attn to	Rhonda Vanderflui	it at: 604-731-0081 but still follow up with the next step:
Mail or courier a signed hard copy	of this completed	form along with a cheque or money order for \$399.
509 1383 Marinacido Croc Man	couver RC V67.2V	MΩ

British Columbia Youth Parliament (BCYP)
is about youth taking responsibility and
initiative to make a positive impact
in their communities. BCYP is a nonprofit, non-partisan, parliamentary
education and service organization.
BCYP is an extraordinarily unique

BCYP is an extraordinarily unique organization - for youth and by youth.

For a full year, 97 members pool their resources, creativity and determination for a common purpose: to advance, better and improve the youth of British Columbia. BCYP brings together youth from across the Province and unites them to fulfill the motto of "Youth Serving Youth". The youth of BCYP reach out and make a difference across British Columbia.

Why?

Because they Can!

And more importantly, because they care.





BCYP is unique in that it is not simply a "mock" or model parliament - the legislation members debate translates into real action in the community.


CONTACT US

For more information on BCYP and its projects, visit our website:

www.bcyp.org

or contact the Premier:

premier@bcyp.org
For application info contact our Registrar
registrar@bcyp.org



BRITISH COLUMBIA YOUTH PARLIAMENT

Youth Serving Youth


Why We Are a Parliament

British Columbia Youth Parliament began as the TUXIS Older Boys' Parliament in 1924. It became the BC Youth Parliament in 1974, upon the admittance of girls, and 2018 marked its 90th Session.

year, between December Each 31st, 95 young people from across BC gather at the Legislative Chambers in Victoria Members BCYP's annual session. sit as independents; they do not represent any political party and they vote according to their own consciences. They learn about parliamentary process, debate topics of interest, and plan activities for the coming year.

Proposed activities are presented in the form of government bills. The debate is led by a Cabinet of experienced youth parliamentarians who spend months before preparing to present their plans. First-time members are also able to raise issues through debate on government legislation and by writing and presenting Private Members' Resolutions dealing with issues ranging from local to international in scope.

Once BCYP's bills are passed they must be put into effect. This is where BCYP differs from other youth parliaments in that BCYP is not a "model" or "mock" parliament - the legislation members pass translates directly into positive action in the community.





Youth Serving Youth

BCYP members plan and participate in group service events organized around the province. Members come together to volunteer with different organizations or special events, or provide service to the community in ways of their own devising. They volunteer with summer camps, food banks, charity walks, soup kitchens, community support services, and other service organizations.

As well, all over British Columbia throughout the year, individual members of BCYP perform solo acts of service in their communities and lend a hand through their involvement with other organizations. Across the province, BCYP members help others in myriad ways, limited only by their imaginations and the will to carry out the projects they envision.



Community Fundraising

Each year BCYP organizes a variety of fundraising events across the province. Members work in groups and in their communities to raise the funds required to run BCYP's projects and cover its operational expenses. They also engage in service-related fundraising, working in groups and individually to raise money for a variety of causes.

Members participate in a variety of fundraisers such as pledge events, car washes, and BCYP's annual auction. Members also solicit donations from local businesses and prominent members of their local communities.

Regional Youth Parliaments

To increase the number of youths who are able to participate Youth Parliament activities, BCYP members organize and run Regional Youth Parliaments in various regions of these events, BC Youth province. Through furthers its goals of promoting Parliament the community service. education in public parliamentary process, and training and debating. speaking

BCYP. More local scope than Regional Youth Parliaments hold weekend-long aimed at high school students between sessions Regional Youth ages of 14 and 18. Parliament members gather to discuss local national, and international issues in a parliamentary setting.



Camp Phoenix

Camp Phoenix is BCYP's most ambitious project. It involves BCYP members organizing and running a summer camp for children from across BC who would otherwise be unable to live the summer camp experience. It is about pushing our limits and redefining terms like "hard work" and "commitment". It is about truly making a huge difference in the community.

This project is fully initiated, developed, and staffed by volunteer members of our organization. Our fundraising and efforts throughout the year come together to send up to 50 children aged 8-12 to enjoy a very special week of their summer and their lives. Camp Phoenix moves to different campsites across BC so that it provides the opportunity for children from all regions of the Province to attend. This major project can comprise almost half of BCYP's annual budget.



October 1, 2019

Statement from the Seniors Advocate on International Day of the Older Person

In 1990, the United Nations General Assembly declared October 1st of each year as *International Day of the Older Person*.

Over the ensuing 29 years, the population aged 65 and older has been growing worldwide. While there are many challenges faced by all of us as we age, let us take a moment today to realize how fortunate we are to age in a country like Canada. Yes, we absolutely have issues related to income insufficiency, access to care services, appropriate and affordable housing and accessible transportation but no one in Canada, whatever their age, needs to create a GoFundMe campaign to pay for basic medical care as they do in some other countries.

Let us also be thankful we live in a province that recognizes the value of older adults through initiatives such as ending mandatory retirement and creating the first statutory office of a Seniors Advocate.

As we look to the future and the work that lies ahead to ensure all B.C. seniors can age with dignity, living where they want and with whom they want, we should take great comfort in the huge commitment that seniors make to better their communities. There are literally hundreds of thousands of seniors throughout this province volunteering to: deliver meals; provide rides to medical appointments; raise money for hospital foundations; lead chair yoga sessions and visit those who cannot get to the seniors centre. Without this selfless donation of time, government would be spending close to a billion more dollars each year on services.

And just in case you think it is only about seniors helping other seniors, take a careful look at the faces (and hair colour) of those who have galvanized their efforts to raise awareness about the environment and other global issues. You will find that B.C. seniors care very much about future generations and the greater world around them.

Yes, today let us celebrate the incredible resource we have in this province with almost a million citizens endowed with the wisdom, experience, perspective and generosity that can only come with age.

Isobel Mackenzie Seniors Advocate Province of British Columbia



Member Assessment Levy Spreadsheet OKANAGAN REGIONAL LIBRARY Year 2020 Draft Library Levy

	T					•									
	Provincially su "A"	pplied formula ir	nput factors which determine percentage "B"	ge of ORL budget paid	"C" (50% A/total A + 5		2020-2019		"D"		Ι		"E" = (D)/A)	Quarterly
	POPULA	TION	CONVERTED VALU		(50% A/total A + 50% B/total B) APPORTIONMENT PER \$100 OF SHARED COSTS		Change per \$100 of	Current Year Levy	Prior Year Levy	Prior Year Total	Change due apportionment	change due	PER CAPITA LEVY		Quarterly
Municipalities	2020	2019	2020	2019	2020	2019	shared costs	2020	2019	in levy	formula	increase	2020	2019	2020
Armstrong	5,447	4,876	\$99,714,103	\$90,438,698	1.090	1.040	0.050	\$199,174	\$180,947	\$ 18,228	\$8,699	\$9,528	\$36.57	\$37.11	\$49,793.61
Coldstream	11,395	11,083	\$285,571,219	\$266,697,991	2.596	2.639	-0.043	\$474,344	\$459,076	\$ 15,268	(\$7,425)	\$22,693	\$41.63	\$41.42	\$118,585.96
Enderby	3,122	2,794	\$50,588,220	\$47,051,387	0.598	0.575	0.023	\$109,240	\$99,955	\$ 9,286	\$4,060	\$5,226	\$34.99	\$35.77	\$27,310.09
Golden + E.Area A	7,327	6,823	\$208,215,459	\$188,714,428	1.770	1.735	0.035	\$323,431	\$301,794	\$ 21,637	\$6,164	\$15,473	\$44.14	\$44.23	\$80,857.83
Kelowna	138,052	129,329	\$4,883,345,151	\$4,432,415,812	37.289	36.723	0.566	\$6,813,465	\$6,389,123	\$ 424,342	\$98,387	\$325,955	\$49.35	\$49.40	\$1,703,366.18
Keremeos	1,590	1,345	\$26,664,370	\$24,075,975	0.308	0.283	0.025	\$56,310	\$49,232	\$ 7,078	\$4,384	\$2,694	\$35.41	\$36.60	\$14,077.39
Lake Country	14,027	13,294	\$463,307,005	\$425,710,800	3.654	3.640	0.013	\$667,661	\$633,373	\$ 34,288	\$2,348	\$31,941	\$47.60	\$47.64	\$166,915.26
Lumby	1,929	1,624	\$36,926,793	\$33,131,547	0.393	0.360	0.033	\$71,745	\$62,619	\$ 9,126	\$5,694	\$3,432	\$37.19	\$38.56	\$17,936.26
Oliver	5,355	4,681	\$116,555,139	\$104,582,582	1.148	1.078	0.069	\$209,691	\$187,594	\$ 22,097	\$12,066	\$10,032	\$39.16	\$40.08	\$52,422.87
Osoyoos	5,073	4,866	\$198,669,095	\$184,441,043	1.449	1.461	-0.012	\$264,777	\$254,205	\$ 10,572	(\$2,095)	\$12,667	\$52.19	\$52.24	\$66,194.20
Peachland	5,671	5,079	\$182,695,393	\$170,323,301	1.458	1.425	0.033	\$266,471	\$247,985	\$ 18,487	\$5,739	\$12,748	\$46.99	\$48.83	\$66,617.79
Princeton	2,921	2,745	\$66,037,514	\$64,249,485	0.636	0.645	-0.009	\$116,224	\$112,291	\$ 3,933	(\$1,627)	\$5,560	\$39.79	\$40.91	\$29,056.01
Revelstoke	8,129	7,336	\$230,751,581	\$203,649,885	1.963	1.868	0.094	\$358,643	\$325,069	\$ 33,574	\$16,417	\$17,157	\$44.12	\$44.31	\$89,660.65
Salmon Arm	19,299	19,661	\$432,438,641	\$400,750,115	4.187	4.356	-0.169	\$764,990	\$757,820	\$ 7,170	(\$29,427)	\$36,597	\$39.64	\$38.54	\$191,247.58
Sicamous	2,571	2,456	\$94,141,223	\$87,538,739	0.708	0.713	-0.005	\$129,285	\$123,963	\$ 5,323	(\$862)	\$6,185	\$50.29	\$50.47	\$32,321.32
Spallumcheen	5,422	5,120	\$124,544,250	\$110,918,497	1.189	1.164	0.025	\$217,209	\$202,473	\$ 14,735	\$4,344	\$10,391	\$40.06	\$39.55	\$54,302.16
Summerland	12,213	11,651	\$328,086,133	\$302,163,165	2.873	2.872	0.001	\$524,891	\$499,643	\$ 25,248	\$137	\$25,111	\$42.98	\$42.88	\$131,222.75
Vernon	42,574	42,199	\$1,148,962,649	\$1,066,783,777	10.035	10.277	-0.242	\$1,833,695	\$1,788,070	\$ 45,625	(\$42,099)	\$87,724	\$43.07	\$42.37	\$458,423.84
West Kelowna	34,883	33,590	\$1,071,762,306	\$984,445,774	8.757	8.789	-0.032	\$1,600,118	\$1,529,052	\$ 71,066	(\$5,483)	\$76,549	\$45.87	\$45.52	\$400,029.46
Municipal Totals	327,000	310,552	\$10,048,976,244	\$9,188,083,001	82.099	81.643	0.456	\$ 15,001,365	\$ 14,204,283	\$ 797,082	\$79,418	\$717,663	\$45.88	\$45.74	\$ 3,750,341
Regional Districts															I
CORD I,J	5,829	5,817	\$246,767,470	\$230,359,384	1.741	1.796	-0.055	\$318,091	\$312,460	\$ 5,631	(\$9,586)	\$15,217	\$54.57	\$53.71	\$79,522.76
CSRD B,C,D,E,F	17,587	16,242	\$612,377,611	\$568,501,035	4.710	4.679	0.031	\$860,703	\$811,651	\$ 49,052	\$5,459	\$41,176	\$48.94	\$49.97	\$215,175.72
NORD B,C,D,E,F	19,849	18,760	\$426,851,591	\$388,732,907	4.232	4.201	0.032	\$773,371	\$728,054	\$ 45,317	\$5,528	\$36,998	\$38.96	\$38.81	\$193,342.70
OSRD A,B,C,D,E,F,G, I	19,633	21,373	\$591,312,461	\$504,786,834	4.880	5.064	-0.184	\$891,667	\$877,858	\$ 13,810	(\$32,027)	\$42,657	\$45.42	\$41.07	\$222,916.84
Regional District Totals	62,898	62,192	\$1,877,309,133	\$1,692,380,160	15.564	15.740	-0.176	\$ 2,843,832	\$ 2,730,023	\$ 113,809	(\$30,626)	\$136,049	\$45.21	\$43.90	\$ 710,958
Westbank First Nation	9,953	9,479	\$266,478,071	\$247,533,085	2.337	2.352	-0.015	\$ 427,089	\$ 409,247	\$ 17,842	(\$2,590)	\$20,432	\$42.91	\$43.17	\$106,772.28
2019 (One-Time) Adjustment	N/A	N/A	N/A	N/A	0.000	0.266	-0.266	\$ -			(\$46,202)	\$0	N/A	N/A	N/A
Regional Library Total	399,851	382,223	\$12,192,763,448	\$11,127,996,246	100.000	100.0000	0.000	\$ 18,272,286	\$ 17,398,142	\$ 874,144	\$0.00	\$874,144	\$45.70	\$45.52	\$ 4,568,071.50

OKANAGAN REGIONAL LIBRARY

2020 BUDGET PRESENTATION



- Why are we doing this again?
- Answer: Preparing and approving a budget is the Board's obligation according to the Library Act.
 - To accomplish this the Board has structured itself to have a Finance Committee to direct and work with senior staff.
 - The Finance Committee met on June 4th and again on June 28th with staff to create a budget that they are satisfied with, which they could then recommend for approval to the Board.

- The budget, as recommended by the Finance Committee, is provided as Appendix 1 along with the August 2, 2019 dated report from the CFO.
 - The budget is separated into Income (Receipts) and Expenditures (Disbursements) with the difference between these two categories being the funding requirement.
 - Within the Income and Expenditures are the various categories, such as the annual Provincial grant (Income) or the Rents and property expenses (Expenditures).

- ullet Changes within Expenditures are the primary reason for increases to the funding requirement.
 - These changes were divided into two types:
 - 1) Required changes: inflation, contractual obligations, other i.e. CAD/USD exchange
 - \$383,557 (2.2%)
 - 35% remuneration and benefits; 13% facilities; 17% books and electronic material;
 35% other expenses & reserve transfers.
 - **2) Proposed additions: \$495,188 (2.8%)**
- The remainder of this presentation will focus on the proposed additions, of which there are four...

- Proposed additions to the 2020 budget (rounded \$495,000, 2.8%):
 - 1) Additional funding for IT device replacements: \$60,000 (\$30,000 funded by reserve);
 - 21 Two new staff positions to address high priority service deficits: \$150,000;
 - 3) Increased technology resources (STEAM kits and tech programming supplies): \$15,000; and
 - 4) A "placeholder budget" to action the strategic plan updates: \$300,000

- 11 Additional funding for IT device replacements: \$60,000
 - Number of devices has dramatically increased over the last 5 –
 10 years (used by staff and patrons) however the replacement budget has remained fairly static.
 - As a result replacement cycle is expected to be almost 9 years in 2020 if there's no additional funding.
 - For context ORL policy indicates the useful life of these devices to be 4 years (amortized at 25% per yr.)




- **11** Additional funding for IT device replacements: \$60,000 (continued...)
- The additional funding will reduce the replacement cycle to 4.5 years.
 - This assumes no growth in the number of devices (about 700 in the system) and that the average cost will remain close to \$770.00 CAD.

Table 1: Age					
Year	Age	Age Number of Devices			
2011 +	9 or more Years	17	3%		
2012	8 Years	8	1%		
2013	7 Years	9	1%		
2014	6 Years	69	10%		
2015	5 Years	124	18%		
2016	4 Years	134	19%		
2017	3 Years	134	19%		
2018	2 Years	127	18%		
2019	1 Year	75	11%		
		697	100%		

(TO THE BOARD OF DIRECTORS – SEPTEMBER 18, 2019)

- 2) Two new staff positions to address high priority service deficits: \$150,000
 - Accessibility Assistant; and
 - Curriculum and Assessment Coordinator



Equity:

To the best of our ability, we provide equity of access to the tools of discovery, learning, creation, and connection.

(TO THE BOARD OF DIRECTORS – SEPTEMBER 18, 2019)

See separate presentations/attachments

- 3. Curriculum and Assessment Coordinator presented by Christine McPhee
- 4. Accessibility Assistant presented by Monica Gaucher

(TO THE BOARD OF DIRECTORS – SEPTEMBER 18, 2019)

2) Two new staff positions to address high priority service deficits: \$150,000

Table 2: ORL / Provincial Average for Libraries Per Capita Expenditure on Salaries and Wages

		Provincial	Okana	gan Regional	
		Average	Library		
2017					
Total expenditures on salaries and benefits per capita	,	35.41	\$	23.75	
2020					
Total expenditures on salaries and benefits per capita	\$	Not yet known	\$	25.34 **	

^{*} Assumes the same population growth in 2020 as was experienced in 2019 of 2.72%

^{**} The Okanagan Regional Library per capita figure for 2020 includes the two newly proposed positions.

OKANAGAN REGIONAL LIBRARY 2020 BUDGET PRESENTATION (TO THE BOARD OF DIRECTORS – SEPTEMBER 18, 2019)

Brain Break! *

* Could also be used as a 5 minute bathroom or refreshment break if anyone needs it.


(TO THE BOARD OF DIRECTORS – SEPTEMBER 18, 2019)





things easier, but how do we know which one is ours?"

(TO THE BOARD OF DIRECTORS – SEPTEMBER 18, 2019)





(TO THE BOARD OF DIRECTORS – SEPTEMBER 18, 2019)

- 3) Increased technology resources (STEAM kits and tech programming supplies): \$15,000;
 - An additional \$10,000 per annum for the purchase of new and replacement STEAM kits (Science, Technology, Engineering and Math) for the branches. The current number of kits are insufficient given the demand, as well as the items do get worn out and/or broken from all the use they get.
 - An additional \$5,000 per annum for tech programming supplies for Vernon, Rutland and surrounding branches. As
 tech is being added to the area, maker spaces, technical assistant roles, etc. it will be necessary to support the
 programming with adequate supplies to keep the success. This additional funding will help ensure that happens.

(TO THE BOARD OF DIRECTORS - SEPTEMBER 18, 2019)

A "placeholder budget" (of 1.5% of budget) to action the strategic plan updates: \$300,000





(TO THE BOARD OF DIRECTORS – SEPTEMBER 18, 2019)

- 4) A "placeholder budget" (of 1.5% of budget) to action the strategic plan updates: \$300,000 (continued..)
 - Library budget for 2020 is completed well before the start of the year
 - The ORL Strategic Plan is expected to be updated in late-2019 or 2020
 - Intention is to have funding available once the Plan has been update by the Board
 - Funds not spent can be transferred into the Strategic Initiatives Reserve for use in a future year

(TO THE BOARD OF DIRECTORS – SEPTEMBER 18, 2019)

Summary

Budget Impacts:

- 2.2% required changes (inflation, contractual obligations, other i.e. CAD/USD exchange)
- 2.8% proposed additions (discussed in some detail above and in the CFO's report dated August 2, 2019)

Effect on Local Taxpayers:

- If new growth (non-market change) pays for an estimated 1.25% the existing Levy payers (all else being equal) will be asked for a 3.95% increase to their Levy payment.
- This translates into an increase of about \$2.76 for the average valued home in the Library system.

(TO THE BOARD OF DIRECTORS – SEPTEMBER 18, 2019)

Okanagan Regional Library

Appendix 1

Draft 2020 Budget

As Recommended by the Finance Committee

January 1, 2020 to December 31, 2020

OKANAGAN REGIONAL LIBRARY 2020 BUDGET PRESENTATION (TO THE BOARD OF DIRECTORS – SEPTEMBER 18, 2019)

Okanagan Regional Library 2020 Draft Budget as Recommended by the Finance Committee

INCOME (RECEIPTS)		
OTHER INCOME		
PROVINCIAL GRANT	-\$	1,008,000
GRANTS - FEDERAL	-\$	49,000
GRANTS - OTHER	-\$	6,500
FINES, DAMAGE & REPLACEMENT	-\$	225,000
OTHER	-\$	97,600
DONATIONS REVENUE	\$	-
MFA ACTUARIAL, DEBT REDUCTION	<u>-\$</u> -\$	135,488
	-\$	1,521,588
INTERNAL RENTS	-\$	634,682
SUBTOTAL BEFORE TRANSFERS FROM RESERVES	-\$	2,156,270
TRANSFERS FROM RESERVES (APPENDIX 3)	<u>-\$</u>	1,018,000
TOTAL RECEIPTS AND RESERVE TRANSFERS	-\$	3,174,270
EXPENDITURES (DISBURSEMENTS)		
REMUNERATION AND FRINGE BENEFITS		
REMUNERATION	S	8,222,997
FRINGE BENEFITS	S	1,760,572
WCB	\$	30,112
	\$	10,013,681
RENT AND PROPERTY EXPENSES		
RENT	S	2,771,003
LTD PRINCIPAL AND INTEREST	s	1,113,017
PROPERTY EXPENSES	S	1,452,514
	\$	5,336,534
LIBRARY ELECTRONIC MATERIALS	\$	829,500

OKANAGAN REGIONAL LIBRARY 2020 BUDGET PRESENTATION (TO THE BOARD OF DIRECTORS – SEPTEMBER 18, 2019)

EXPENDITURES (DISBURSEMENTS) continued		
OTHER EXPENSES		
BOARD EXPENSES	\$	20,141
BOOK DEPOSIT GRANTS	\$	3,200
COLLECTION AGENCIES	\$	14,566
EQUIPMENT REPAIRS	\$	13,260
INSURANCE	\$	55,363
INTEREST & BANK CHARGES	\$	11,500
MARKETING & COMMUNICATIONS	\$	47,475
MEMBERSHIPS	\$	19,380
PENTICTON LIBRARY FEE	\$	46,000
POSTAGE & FREIGHT	S	62,260
PROFESSIONAL FEES	s	97,489
PROGRAMS - CHILDRENS	s	20.114
PROGRAMS - OTHER	S	95,517
RECRUITMENT, TRAVEL & SUNDRY	Š	15,374
STAFF DEVELOPMENT, & MEETINGS	Š	150,380
SUNDRY (FAMA REALLOCATIONS)	Š	162,181
SUPPLIES	S	155,629
STRATEGIC INITIATIVES	\$	300.000
TECHNOLOGY EXPENSES	S	
		498,000
TELEPHONE, INTERNET AND DATA LINES	\$	25,000
TRANSPORTATION VIRTUAL BRANCH	S	136,668
VIRTUAL BRANCH	<u>s</u>	15,000 1,964,496
	•	1,001,100
DISBURSEMENTS BEFORE CAPITAL EXPENDITURES		
AND TRANSFERS TO RESERVES	<u> </u>	18,144,211
CAPITAL EXPENDITURES	_	
BOOKS	\$	1,770,500
IT EQUIPMENT	\$	323,000
ALL OTHER CAPITAL	<u>s</u>	315,000
	\$	2,408,500
SUBTOTAL	\$	20,552,711
TRANSFERS TO RESERVE (APPENDIX 3)	\$	953,000
TOTAL DISBURSEMENTS & RESERVE TRANSFERS	\$	21,505,711
FUNDING REQUIREMENT	\$	18,331,441

(TO THE BOARD OF DIRECTORS – SEPTEMBER 18, 2019)

Okanagan Regional Library Reserve Schedule

		ACTUAL		EXPECTED			EXPECTED		CHANGE			
	<u> </u>	31-Dec-18		31-Dec-19	USED)	С	ONTRIBUTIONS		2020	_	FROM 2019
IT Replacement Reserve	\$	223,252	\$	175,102	(\$	323,000)	\$	293,000	\$	145,102	-\$	30,000
ILS Computer Systems	\$	170,221	\$	170,221					\$	170,221	\$	-
Donations	\$	273,454	\$	273,454					\$	273,454	\$	
Branch Furnishings	\$	546,626	\$	441,626	(\$	250,000)	\$	145,000	\$	336,626	-\$	105,000
Vehicle Replacement	\$	75,510	\$	53,010	(\$35,000)	\$	12,500	\$	30,510	-\$	22,500
Non Owned Building Maintenance	\$	472,232	\$	447,232	(\$50,000)	\$	25,000	\$	422,232	-\$	25,000
ORL Owned Bld Maintenance	\$	359,197	\$	389,197	((\$30,000)	\$	60,000	\$	419,197	\$	30,000
Rent Stabilization	\$	82,729	\$	82,729					\$	82,729	\$	-
Staff Development	\$	126,320	\$	36,320					\$	36,320	\$	
Staff Appreciation	\$	9,882	\$	11,382			\$	1,500	\$	12,882	\$	1,500
Strategic Initiatives	\$	199,934	\$	176,934	(\$	330,000)	\$	302,000	\$	148,934	-\$	28,000
Capital Building Projects	\$	903,464	\$	1,017,464			\$	114,000	\$	1,131,464	\$	114,000
TOTAL	\$	3,442,821	\$	3,274,671	(\$1,	018,000)	\$	953,000	\$	3,209,671	-\$	65,000
Change			-	168,150							-	65,000

(TO THE BOARD OF DIRECTORS – SEPTEMBER 18, 2019)

End of Presentation

Opportunity for questions, comments and discussion

Recommendation: THAT the Board approve the Okanagan Regional Library Draft 2020 budget as recommended by the Finance Committee

Curriculum and Assessment Coordinator



- In 2018 ORL Branches ran **8832** programs with a system-wide attendance of over **150,000**
- A little over ¼ of these are adult programs this
 is a relatively new area for ORL, which used to
 provide children's programming exclusively
- We have added Technology based programming for all ages in the last 5 years, which delivers great community value, but is staff intensive





Growth in programming continues year over year

- System wide growth in programming has been substantial in last 5 years:
 - Number of Adult programs up 430%
 - Adult Attendance up 275%
 - Number of Childrens programs up 125%
 - Childrens Attendance up 115%
 - Total Number of Programs up 195%
 - Total Attendance up 135%
- The number of programs is increasing faster than total attendance, because many adult and tech programs serve smaller groups at a time



Curriculum Development - how will this help?

- Program planning takes significant staff time
- Currently that planning is almost exclusively handled at the individual branch level, meaning this planning work is repeated at each branch throughout the system
- Growth in the amount and variety in programs has been faster in the larger branches with more staff, limited by staff time and expertise in the smaller communities
 - A Curriculum Developer could:
 - Identify needs that are duplicated in the system
 - Plan once and allow the branches to deliver the same program multiple times
 - Identify training gaps in program delivery and create program outlines and coordinate training for staff to deliver this across the system



Assessment - how will this help?

- We know the numbers, but they only tell part of the story.
- What is the impact of the programs we offer? How do they improve individual lives and our communities?
- Growth in programming has been rapid and steady, but as we reach the limit on how much we can offer, how do we prioritize and make decisions about what to focus on?
- An assessment coordinator with expertise in qualitative assessment will allow us to get beyond the numbers to measure:
 - Engagement how much did people enjoy and respond to the program
 - Learning outcomes what do people know now, that they didn't before?
 - Impacts on peoples lives how has attending this program improved their quality of life?
- We need to move from our current analysis of programs as a transaction, to being able to evaluate the transformational impact of our work in our communities



Why a Curriculum and Assessment Coordinator?

- Assessment is an important part of curriculum development allowing us to measure success and adjust programs based on that data
- Curriculum developed with assessment in mind thinking during the design phase about how we will measure success and impacts - makes for stronger programs, and clearer learning goals are better for both instructors and students
- Professionals with training and experience in delivering educational programs in libraries or other settings will have understanding and some skill in assessment - so the position makes sense from a recruiting standpoint
- This position would support our front-line staff by reducing duplication of effort, allowing newer kinds of programs to be offered throughout the system, support staff everywhere to deliver technology programming, and raise the bar for program design and delivery in the ORL, improving our patrons experiences in the library.



THE ASK: ACCESSIBILITY ASSISTANT

- 60K for a full-time position.
- Assistant works under direction of Community Engagement Librarian to assist in coordination, selection and delivery of library materials for print disabled and homebound customers throughout the ORL.



THE GOAL:

- Improve upon, centralize, standardize, and build out a more robust service to our print disabled population.
- Increase the number of print disabled customers we provide service to from existing 0.025% (102 customers) to a minimal target of 0.1% (370 customers).



WHAT WOULD ASSISTANT DO?

- Assist with standardizing procedures
- Assist with staff education regarding resources
- Assist with creation of templates such as for recording keeping
- Assist with promotion of service to public
- Take on new clients (target of 260 people) that branch staff cannot accommodate.



WHAT IS PRINT DISABILITY?

- Learning disability: An impairment relating to comprehension (e.g. dyslexia)
- Physical disability: The inability to hold or manipulate a book (loss of limbs, arthritis)
- Visual disability: Severe or total impairment of sight, inability to focus or move eyes



WHO ARE THESE CUSTOMERS?

- 10% of our population (roughly 37,000 in our service area)
- Mostly seniors
- Some have limited or no transportation to library
- Some are completely home bound due to disability
- Many cannot navigate our online system of ordering material
- Some have no family that can assist



WHAT DO WE CURRENTLY DO:

We provide a selection service which involves:

- Regular phone conversation with customer
- Completing and maintaining a user profile (what they like/don't like, what they are interested in)
- Researching/finding material to match
- Placing holds or downloading to devices
- Gathering all material in a bundle, phoning customer to pick up (or in the case of shut-in, a mail out service).
- Repeat every 3,4,5 or 6 weeks (depending on customers need)
- Keep track of all reading material to avoid duplication



WHY THE NEED IF WE ALREADY DO?

- Staff cannot take on many more customers
- Only 13 of our 30 branches are providing service
- Demand for this services continues
- We are significantly behind other libraries across the province in print disability service targets
- There are international, national, and provincial acts and documents that dictate accessibility requirements



LEGAL LANDSCAPE:

- C-81 Accessible Canada Act ensures a barrier-free (think beyond physical barriers) Canada requiring organizations under federal jurisdiction to be accessibility compliant. This may translate down to provincial acts?
- Charter of Rights and the Canadian Human Rights Act guarantee equality and equal protections for disabilities.
- BC Human Rights Code includes disability as one of its protected states and is directly applicable to the ORL.
- Report by BC GOV called Accessibility 2024 emphasizes the importance of public libraries creating inclusive and accessible library service for people with disabilities. Does this signal a future area of priority for gov't?

COMPARISONS:

- ORL: print disability service to 0.025% of population
- Fraser Valley Regional: 0.057%
- Surrey Public: 0.1%
- Thompson-Nicola: 0.1%
- Vancouver Island Regional: 0.39%

Why are others servicing greater population? Each system has dedicated full time and part time staff to this specialized service.





2019 Community Resiliency Investment Program FireSmart Community Funding & Supports Application Form

Please complete and return the application form by <u>December 7, 2018</u>. All questions are required to be answered by typing directly in this form. If you have any questions, contact <u>cri-swpi@ubcm.ca</u> or (250) 356-2947.

SECTION 1: Applicant Information	CRI- (administrative use only)
Local Government or First Nation: Neskonlith Indian Band / City of Salmon Arm	Complete Mailing Address: 743 Chief Neskonlith Drive, PO Box 318 Chase BC V0E 1M0
Contact Person: Shane Vincenzi	Position: Band Corporation Manager
Phone: (250) 679-3296	E-mail: shanevincenzi@skatsin.com

^{*} Contact person must be an authorized representative of the applicant.

SECTION 2: For Regional Projects Only

 Identification of Partnering Communities. For all regional projects, please list all of the partnering eligible applicants included in this application. Refer to Section 3 in the Program & Application Guide for eligibility.

This project is a partneship between Neskonlith Indian Band and the City of Salmon Arm, BC. The Neskonlith Indian Band is the lead partner in this application.

SEC	SECTION 3: Project Summary					
2.	Name of the Project:					
	Neskonlith / Salmon Arm CRI Wildfire Risk Mitigation					
3.	Fire Centre (use check boxes). Indicate whi in (check all that apply)	ch Fire Centre the proposed activities are located				
	Cariboo Fire Centre	□ Northwest Fire Centre				
	☐ Coastal Fire Centre	☐ Prince George Fire Centre				
		Southeast Fire Centre				
4.	Project Cost & Grant Request:					
	Total Project Cost: \$207,817.00 Total G	rant Request: \$200,000.00				
	Have you applied for or received funding for th	his project from other sources? If ves. please				

Additional Information I tem 18.1 provide details below.

No, however we have applied for funding under FESBC to compliment this project in the vicinity of this treatment area.

We will be generating revenues through biomass utilization of residues left from removal of Douglas Fir Beetle (DFB) attacked trees in the L1 layer and removal of ladder and gournd fuels in the East Canoe Creek area. We will also be utilizing biomass produced from the thinning of dense Py on IR2.

The shortfall of \$7,817 will be covered by revenues generated from biomass utilization sales in the form of hog fuel to local bio-energy plants.

5. Project Summary. Please provide a summary of your project in 150 words or less.

This project will serve to develop a Community Wildfire Protection Plan for Salmon Arm and update the CWPP for Neskonlith. It will also be used to inform and educate band and city residents on FireSmart principles through FireSmart education days. It will be used to treat reserve (8ha.) and municipal forested lands (5ha.) within reserve and city boundaries to reduce the liklihood of wildfire next to key infrastructure developments. The project will compliment FES project work happening outside of the reserve and city boundaries.

SECTION 4: Requirements for Funding

6. Community Wildfire Protection Plan (or other plan). As outlined in Section 3 of Program & Application Guide, in order to be eligible for funding, applicants must have a current and acceptable CWPP or other acceptable plan that includes assessment and identification of FireSmart priorities.

Please outline how your community meets this requirement. Note: applicants that do not have a current and acceptable plan may apply to develop or update a plan.

This project has been explained and discussed with Mike Aldred, BCWS Fuel Management Specialist of the Kamloops Fire Centre and Pam Shumka, Resource Manager, Okanagan Shuswap Forest District. This project has received consultation from Mike Aldred. It is our plan to develop a CWPP for the city of Salmon Arm with funds from this project and to update the CWPP for the Neskonlith Indian Band Reserves #1,2&3.

If not funded under the Strategic Wildfire Prevention Initiative, attach completed plans, and/or assessments, or excerpts from higher-level plans, with the application form.

- 7. Consultation in Advance of Submitting an Application. In order to qualify for funding, applicants must consult with a BCWS Wildfire Prevention Officer and/or a FNESS Fuel Management Liaison/Specialist regarding the proposed project <u>prior to submitting an application.</u>
 - BC Wildfire Service.
 Contact person: Mike Aldred, RPF

\boxtimes	First Nations' Emergency Services Society
	Contact person: Frank Joe, RFT

SECTION 5: Wildfire Risk & Rationale

8. Wildfire Risk. What is the wildfire risk in your community? This may be evidenced by a wildfire risk class of 1, 2 or 3 for the general area of interest (refer to Appendix 1 of the Program & Application Guide) or local level plan or other information with ground data that shows wildfire threat in proximity to values at risk within and around the community.
Provide specific evidence of wildfire risk (e.g. WUI polygon name from risk class map, reference to appropriate section of a CWPP or other plan, etc.) in your response.
The area around Salmon Arm and IR#3 is WUI P:Salmon Arm RC2 with moderate to extreme Threat Classes. The area around IR#2 is WUIP: Chase RC1 with moderate to extreme Threat Classes.
For the purpose of CRI FireSmart Community Funding & Supports grants, identify the risk category that you are applying under:
Lower risk of wildfire (may apply for grant up of to \$25,000)
Higher risk of wildfire (may apply for grant of up to/exceeding \$100,000)

9. Other Rationale. What other rationale or evidence is there for undertaking the proposed project? This may include local hazards identified in the Emergency Plan; threat levels identified in Hazard Risk & Vulnerability Analysis and/or other risk assessments; demonstrated history of repeated and/or significant interface wildfires and evacuations; or other rationale.

The rationale for undertaking the proposed project is that in each of the communities considered in this proposal (IR#1,2,3, and the City of Salmon Arm) there is a history of catastropic fires (Silver Creek Fire 1998, Eden Fire ~1978, other fires (McGilvary) in the Chase, Neskonlith Lake area). Both the Silver Creek and Eden fires forced evacuation of citizens and resulted in structures being lost on the outskirts of the community. Also, the forests in and around Salmon Arm and IR#3 are dense with a heavy cedar understory and cover the land base from mountain tops to valley bottoms including intermixing within the communities. Salmon Arm and IR#3 are flanked by mountains on 3 sides which frequently are struck by lightning. This Shuswap area has one of the highest incidents of lightning in the Province of BC. IR#2 also has forested areas from mountain tops down into the community. It is a very dry area in the summer and has had a major forest fire next to the reserve in past history. It also had a grass fire in the summer of 2018 which was impeded by recent fuel management treatments.

Evidence of other rationale (e.g. Local Authority Emergency Plan extract, copies of assessments, etc.) is required to be submitted with the application form.

SECTION 6: Detailed Project Information

- **10. Proposed Activities.** Please refer to Section 4 of the Program & Application Guide for eligibility and complete Worksheet 1: Proposed Activities & Budget.
- 11. Partnerships & Collaboration. Please identify any other authorities you will collaborate with on the proposed project (e.g. community or resident organization, First Nation or Indigenous organization or other local government) and outline how you intend to work together.

This project is a regional partnership between the Neskonlith Indian Band and the City of Salmon Arm. Neskonlith will be the project lead and manage the project through it's majority owned corporation Sk'atsin Silvatech LLP. Silvatech will provide project management, technical/professional services and project supervision/QA. The project has support of the Neskonlith Band Council and the Salmon Arm City Council. (See Resolutions attached)

12. Additional Information. Please share any other information you think may help support your submission.

This project has several objectives: to mitigate wildfire risk within the communities of Neskonlith IR#2 and the City of Salmon Arm; to utilize residual biomass in local markets for bioenergy production; to reduce greenhouse gases by avoiding the burning of residual biomass; to provide local training and employment to First Nations and others. Furthermore, both of the Neskonlith Reserves and the City of Salmon Arm have a history of large catastrophic fires adjacent to these communities.

The City of Salmon Arm has a large portion of its land base in forested lands, including mature forests. With budgets of \$100,000 per year, it will take decades to treat the forests within the City of Salmon Arm. In order to expidite the treatment process, it is planned that the City of Salmon Arm will increase its potential to treat more area faster by undertaking commercial thinning of mature timber (L1 where available) in its treatment areas and create a community forestry management fund, and utilize the fund to cover the costs for the commercial thinning, improve and maintain access into forested areas for fire suppression, and provide other fuel maintenance treatments in the community forest lands. This will expand the amount of land that can be treated in a given year.

We also hope to be able to establish a similar leverage of commercial thinning for Neskonlith Reserves to be used in a similar fashion as Salmon Arm.

In addition to wildfire fuel management, this project will provide further benefit and serve as a community model by utilizing the residual biomass that comes from stand treatments. We plan to chip or grind the residual biomass and utilize it in local bio-energy plants in the southern interior of BC. We are in discussions with Fink Machine Bioenergy plant in Enderby, the District of Sicamous Bioenergy plant (in-progress), Tolko Pinnical Pellet Lavignton and Merritt Green Energy, and Domtar Kamloops as potential customers to sell the biomass chips to.

Futhermore, we will avoid burning of residual biomass in order to reduce greenhouse gas emissions in this project which may help qualify for carbon credits.

We will be complimenting this project with FES funded projects. The first area in Salmon Arm planned for treatment will be adjacent to the Salmon Arm Community Watershed of East Canoe Creek that is in a trail network area reguarily used by residents. This area is easy to access for a demonstration area before we undertake treatments in the more central part of the community. We will use this area to help with educating residents on the principles of wildfire fuel managemet. The fuel management treatments will compliment Fir Bark Beetle treatments necessary to reduce the spread of bark beetles and the associated fire hazard.

Additionally, we will use this project to develop a Community Wildfire Protection Plan for the City of Salmon Arm and to update the CWPP for Neskonlith Reserves. We will also use funds from this program to hold FireSmart Information/Preparedness and Activity Day(s) in each community to educate residents on fire-proofing their own properties.

The areas to be treated on NIB IR2 land will be TU3(a) (5.9ha) and TU4(c) (2.1ha) next to the main subdivision. The area to be treated in the Canoe Creek Watershed of Salmon Arm is about 5ha at the trail head next to the Citys water intake development. See attached maps.

SECTION 7: Application Check List			
Required Submissions	Related Attachments		
⊠ Application Form	Completed plans, and/or assessments, or excerpts from higher-level plans as required in Q. 6		
	Other rationale as required in Q. 9		
	FireSmart Assessments for structures proposed for demonstration projects as required in Q. 7		
Fuel Management Activities	☐ Wildfire threat assessment information for the proposed treatment unit(s)		
(1.4) MI 1442 (2) (2) (2)	For fuel management treatment only, a copy of the completed prescription and/or Burn Plan and project boundary spatial layer		
	For fuel management treatment on Provincial Crown land only: email from land manager indicating information sharing with First Nations has been completed		
Council, Board or Band Council resolution, indicating support for the current proposed activities and willingness to provide overall grant management			
For regional projects only: Council, Board or Band Council resolution, from each partnering community that clearly states approval for the applicant to apply for, receive and manage the grant funding on their behalf			
Submit the completed Application Form and all required attachments as an e-mail attachment to cri-swpi@ubcm.ca and note "2019 CRI" in the subject line. Submit your application as either a Word or PDF file(s). If you submit by e-mail, hardcopies and/or additional copies of the application are not required.			

SECTION 8: Signature. Applications are required to be signed by an authorized representative of the applicant. Please note all application materials will be shared with the Province of BC and the BC FireSmart Committee.

I certify that: (1) to the best of my knowledge, all information is accurate and (2) the area covered by the approved project is within the applicant's jurisdiction (or appropriate approvals are in place)

Name: Shane Vincenzi	Title: Band Corporation Manager
Signature:	Date: Sept 10, 2019 Version
An electronic or original signature is required.	



2020 Community Resiliency Investment Program FireSmart Community Funding & Supports Application Form

Please complete and return the application form and all required attachments by October 18, 2019.

All questions are required to be answered by typing directly in this form. If you have any questions, contact <u>cri-swpi@ubcm.ca</u> or (250) 356-2947.

SECTION 1: Applicant Information	CRI- (administrative use only)
Name of Local Government or First Nation: Neskonlith Indian Band / City of Salmon Arm	Complete Mailing Address: 743 Chief Neskonlith Drive, PO Box 318 Chase BC V0E 1M0
Contact Person: Shane Vincenzi	Position: Band Corporation Manager
Phone: (250) 679-3296	E-mail: shanevincenzi@skatsin.com

^{*} Contact person must be an authorized representative of the applicant.

SECTION 2: For Regional Projects Only

 Identification of Partnering Communities. For all regional projects, please list all of the partnering eligible applicants included in this application. Refer to Section 3 in the Program & Application Guide for eligibility.

This project is a partneship between Neskonlith Indian Band (NIB) and the City of Salmon Arm (CSA), BC. The Neskonlith Indian Band is the lead partner in this application.

Rationale for Regional Projects. Please provide a rationale for submitting a regional
application and describe how this approach will support cost-efficiencies in the total grant
request.

The NIB has a large reserve within the CSA as well as there being other areas within the CSA that are within the traditional territory of NIB. Both communities have a vested interest in reducing wildfire hazards over much of the same land base. NIB also has experienced fuel management crews that are active and avialable to carry out the required treatments for fuel management and CSA requires that these treatments be carried out by experienced crews. NIB also has professional and technical expertise in wildfire management.

SECTION 3: Project Summary

3. Name of the Project:

Neskonlith / Salmon Arm CRI 2020 Wildfire Risk Mitigation

Project Summary. Please provide a summary of your project in 150 words or less. This project will serve to implement treatments recommended within the Community Wildfire Protection Plans for Salmon Arm and the Neskonlith Indian Band Reserves. It will also be used to inform and educate band and city residents on FireSmart principles through FireSmart education days. It will be used to treat reserve lands (~10ha.veg plus ~19 ha. burn) and municipal forested lands (~11ha. veg mgt.) within reserve and city boundaries to reduce the liklihood of wildfire next to key infrastructure developments. The project will compliment FES project work applied for outside of the reserve and city boundaries on crown provincial lands. Both the reserve lands and the City lands have large parcels of forested lands in and surrounding the communities including parks and vacant lands. 5. Fire Centre (use check boxes). Indicate which Fire Centre the proposed activities are located in (check all that apply) Cariboo Fire Centre □ Northwest Fire Centre ☐ Prince George Fire Centre Coastal Fire Centre ☐ Southeast Fire Centre Project Cost & Grant Request: Total Project Cost: \$333,979 Total Grant Request (as identified in Worksheet 1): \$300,000.00 Have you applied for or received funding for this project from other sources? If yes, please provide details below. No Progress to Date. If you were approved for funding under the 2019 FireSmart Community Funding & Supports program, please describe the activities that have been completed to date and/or what activities your community will be undertaking to increase resiliency. Activities to date include the writing of a CWPP for the City of Salmon Arm (draft stage), and the updating of the CWPP for the Neskonlith Indian Band for 3 reserves. We have completed FireSmart education days for both communities, FireSmart activity days for both communitites, and we have held Community Champion training sessions for both communities. We have plans to implement fuel management activities in the fall of 2019 and winter of 2019-20 for both communities of 5 ha for Salmon Arm and 8 ha for IR2 for NIB.

SECTION 4: Requirements for Funding (refer Section 4 of Program & Application Guide)

8. Engagement Prior to Submitting an Application. In order to qualify for funding, applicants must demonstrate their level of engagement with a BCWS Wildfire Prevention Officer, FNESS Fuel Management Liaison/Specialist, and, if applicable, the FLNRORD district, region, or relevant Land Manager to ensure project alignment with Land Manager priorities.

Please indicate the name(s) and title(s) of the person(s) you engaged with and describe the extent of that engagement.

We have engaged with Mike Aldred of BCWS, Frank Joe from FNESS and Pam Shumka from FLNRORD regarding this project.

9. Acceptable Plan. In order to qualify for funding, applicants must have a current and acceptable plan that includes assessment and identification of FireSmart and/or fuel management priorities (i.e. CWPP, Community Wildfire Resiliency Plan, Integrated Investment Plan, etc.).

Please outline how your community meets this requirement. Note: applicants that do not have a current and acceptable plan may apply to develop or update a plan.

We have developed and delivered a Draft CWPP for the City of Salmon arm and are completing a Draft CWPP for the 3 NIB reserves. These plans will be completed during the fall winter of 2019-20, prior to implementation of the activities proposed under this application

Attach completed plans, assessments, and/or excerpts from higher-level plans, with the application form.

SECTION 5: Wildfire Risk & Rationale

10. A. WUI Wildfire Risk Class. What is the WUI Risk Class (1 – 5) for the general area of interest of your community or proposed activities, including the WUI polygon name from risk class map? Refer to Appendix 1 of the Program & Application Guide.

The area around Salmon Arm and IR#3 is WUI P:Salmon Arm RC2 with moderate to extreme Threat Classes. The area around IR#2 is WUIP: Chase RC1 with moderate to extreme Threat Classes.

B. If local assessments provide additional evidence of higher wildfire risk than the WUI Risk Class, provide specific evidence of wildfire risk (reference to appropriate section of a CWPP or other plan, etc.)

Most of the local assessments completed were within the range of moderate to high with one exception of extreme. However, all of the reserves and community lands within this application have been threatened by large catastrophic fires in the past (Silver Creek Fire 1989, Eden Fire 1973, McGillvary Fire

Additional evidence for higher wildfire risk (e.g. CWPP extract, copies of assessments, etc.) is required to be submitted with the application form.

C.	For the purpose of FireSmart Community Funding & Supports grants, identify the risk
cat	tegory that you are applying under:
	Lower risk of wildfire (may apply for a grant of up to \$25,000)

\boxtimes	Higher risk of wildfire	(may apply for	a grant of up	to/exceeding	\$150,000
$\angle \Delta$	Linguier Liak of Milatile	(Illay apply loi	a grant or up	torexeceding	Ψ100,000

11. Other Rationale. What other rationale or evidence is there for undertaking the proposed project? This may include local hazards identified in the Emergency Plan; threat levels identified in Hazard Risk & Vulnerability Analysis and/or other risk assessments; demonstrated history of repeated and/or significant interface wildfires and evacuations; or other rationale.

The rationale for undertaking the proposed project is that in each of the communities considered in this proposal (IR#1,2,3, and the City of Salmon Arm) there is a history of catastropic fires (Silver Creek Fire 1998, Eden Fire ~1978, other fires (McGilvary) in the Chase, Neskonlith Lake area). Both the Silver Creek and Eden fires forced evacuation of citizens and resulted in structures being lost on the outskirts of the community. Similar circumstances occurred with the McGilvary fire. Also, the forests in and around Salmon Arm and IR#3 are dense with a heavy cedar understory and cover the land base from mountain tops to valley bottoms including intermixing within the communities. Salmon Arm and IR#3 are flanked by mountains on 3 sides which frequently are struck by lightning. This Shuswap area has one of the highest incidents of

lightning in the Province of BC.

IR#2 also has forested areas from mountain tops down into the community. It is a very dry area in the summer and has had a major forest fire next to the reserve in past history. It also had a grass fire in the summer of 2018 which was impeded by recent fuel management treatments. It currently has a large fuel build up of Yellow Pine advanced regeneration surrounding the main subdivision.

Evidence of other rationale (e.g. Local Authority Emergency Plan extract, copies of assessments, etc.) is required to be submitted with the application form.

SECTION 6: Detailed Project Information

- **12. Proposed Activities.** Please refer to Section 6 of the Program & Application Guide for eligibility and complete Worksheet 1: Proposed Activities & Cost-Estimate. Worksheet 1 is required to be completed for all applications.
- **13. Increasing Resiliency.** Please indicate how the proposed project will increase community resiliency by undertaking community-based FireSmart planning and activities that reduce the community's risk from wildfire.

It is planned for both communities to increase resiliency by implementing neighbourhood boards led by community champions to get local residents working together in cleaning up and treating their properties to reduce risk of fires. On-going annual FireSmart training and activity days will ensure that the program is reinforced each year to build more resilient communities on neighbourhood at a time.

14. Partnerships & Collaboration. Please identify any other authorities you will collaborate with on the proposed project (e.g. community or resident organizations, First Nation or Indigenous organizations or other local governments) and outline how you intend to work together.

This project is a regional partnership between the Neskonlith Indian Band and the City of Salmon Arm. Neskonlith will be the project lead and manage the project through it's majority owned corporation Sk'atsin Silvatech LLP. Silvatech will provide project management, technical/professional services and project supervision/QA. The project has support of the Neskonlith Band Council and the Salmon Arm City Council. (See Resolutions attached)

15. Additional Information. Please share any other information you think may help support your submission.

This project has several objectives: to mitigate wildfire risk within the communities of Neskonlith IRs#1,2,3 and the City of Salmon Arm; to utilize residual biomass in local markets for bioenergy production; to reduce greenhouse gases by avoiding the burning of residual biomass; to provide local training and employment to First Nations and others. Furthermore, all of the Neskonlith Reserves and the City of Salmon Arm have a history of large catastrophic fires adjacent to these communities. Increasing resiliency will help prepare the communities for future fire events.

The City of Salmon Arm has a large portion of its land base in forested lands, including mature forests. With budgets of \$150,000 per year, it will take decades to treat the forests within the City of Salmon Arm. In order to expidite the treatment process, it is planned that the City of Salmon Arm will increase its potential to treat more area faster by undertaking commercial thinning of mature timber (L1 layer where applicable) in its City owned treatment areas and utilize the revenues to cover the costs of commercial thinning, improve and maintain access into forested areas for fire suppression, and provide other fuel maintenance treatments in the

community forest lands. On provincial crown lands within the city, it is anticiapated that the city will work in cooperation with forest licencees to plan harvesting that will compliment fuel treatments and reduce treatment costs.

We also hope to establish similar leveraging of commercial thinning for Neskonlith Reserve lands to reduce treatment costs and expedite treatment activities.

In addition to wildfire fuel management, this project will provide further benefit and serve as a community model by utilizing the residual biomass that comes from stand treatments. We plan to chip or grind the residual biomass and utilize it in local bio-energy plants in the southern interior of BC. We are in discussions with Fink Machine Bioenergy plant in Enderby, the District of Sicamous Bioenergy plant (in-progress), Tolko Pinnical Pellet Lavignton and Merritt Green Energy, and Domtar Kamloops as potential customers to sell the biomass chips to. Futhermore, by avoiding burning of residual biomass this project which may help qualify for carbon credits.

We will be targeting three high risk areas to treat in this project. Two will be in the Canoe Creek Watershed near the Metford Dam water intake and on the west side of Canoe Creek. Both of these areas are currently being affected by Douglas Fir Beetle which will lead to increase fire risk. We will also be targeting the Little Mtn Park which is surruounded by subdivisions and acerages and hosts communications towers, water storage infrastructure and heavily used recreational trails. We will also use this area to help with educating the residents on the principles of wildfire fuel management.

The areas to be treated on NIB IR2 land will be TU3(b,c) and TU2(a,b) next to the main subdivision. See attached maps.

SECTION 7: Application Check List					
Required Submissions	Related Attachments				
⊠ Application Form	○ Completed plans, and/or assessments, or excerpts from higher-level plans as required in Q. 9				
	Other rationale as required in Q. 10 and 11				
	FireSmart Assessments for structures proposed for demonstration projects as required in Q. 7				
	PDF map outlining the area of interest, proposed treatments units, land status and tenure overlaps				
Fuel Management Activities	 Wildfire threat assessment information for the proposed treatment unit(s) 				
	For fuel management treatment only, a copy of the completed prescription and/or Burn Plan and project boundary spatial layer				
	For fuel management treatment on Provincial Crown land only: email from land manager indicating information sharing with First Nations has been completed				
☐ Council, Board or Band Council					

resolution, indicating support for the current proposed activities and willingness to provide overall grant management							
For regional projects only: Council, Board or Band Council resolution, from each partnering community that clearly states approval for the applicant to apply for, receive and manage the grant funding on their behalf							
Submit the completed Application Form and all required attachments as e-mail attachments to cri-swpi@ubcm.ca and note "2020 CRI" in the subject line. Submit your application as either a Word or PDF file(s). If you submit by e-mail, hardcopies and/or additional copies of the application are not required.							
SECTION 8: Signature. Applications are required to be signed by an authorized representative of the applicant. Please note all application materials will be shared with the Province of BC and the BC FireSmart Committee.							
I certify that: (1) to the best of my knowledge, all information is accurate and (2) the area covered by the approved project is within the applicant's jurisdiction (or appropriate approvals are in place)							
Name:	Title:						
Signature:	Date:						
An electronic or original signature is required.							

From: Susan Chalmers

Sent: Wednesday, October 09, 2019 2:22 PM

To: Erin Jackson

Subject: Climate Leaders Institute on November 7-8 - Request to Forward Information to Municipal

Council

Dear Erin,

The BC Municipal Climate Leadership Council and Community Energy Association are hosting a conference related to municipal climate action for locally elected officials in Richmond from November 7-8. We would appreciate you forwarding the details of this valuable event (see below) to your Mayor and Councillors either in advance of your next council meeting or as an info item on the next meeting agenda.

The Climate Leaders Institute is one month away, November 7-8 in Richmond.

This two-day deep dive on climate action for locally elected officials will help you lead or support bold climate action in your community. The event is hosted by the BC Municipal Climate Leadership Council and facilitated by the Community Energy Association.

Join your peers, special guest speakers, representatives from the Province of BC, subject matter experts, NGOs, and youth climate activists for two days of presentations, panels and interactive dialogue. Topics include framing and storytelling for climate action, high impact climate initiatives, engaging with youth and communities, climate leadership, and more.

Featured speakers include:

- Tzeporah Berman International Program Director for Stand.earth, Environmental Activist, and Adjunct Professor at York University
- David Miller Former Mayor of Toronto and North America Director for C40 and Ambassador for Inclusive Climate Action
- Stephanie Allen Associate Vice-President, Strategic Business Operations and Performance at BC Housing and Founding Board Member for Hogan's Alley Society
- Andrea Reimer Former Vancouver City Councillor and Loeb Fellow

The conference will be the official launch of the Climate Leaders Playbook, a new online resource for locally elected officials.

For further information about CLI and to register, visit the <u>BCMCLC website</u>. Early bird registration rates are available until **October 15**.

If you have any questions, please contact Maya Chorobik at mchorobik@communityenergy.bc.ca.

This event is possible due to the support of the Province of BC, BC Hydro, FortisBC, and Real Estate Foundation of BC.

Kind Regards, Susan

Susan Chalmers, Community Energy Coordinator



Connecting Communities, Energy & Sustainability

Office: (604) 628-7076 | Mobile: (778) 871-2711

Late Item



AGENDA

City of Salmon Arm Regular Council Meeting

Tuesday, October 15, 2019 1:00 p.m. Room 100, City Hall

[Public Session Begins at 2:30 p.m.] Council Chamber of City Hall 500 – 2 Avenue NE

Page #	Item #		Description			
	1.		CALL TO ORDER			
1 - 2	2.		IN-CAMERA SESSION			
	3.		ADOPTION OF AGENDA			
	4.		DISCLOSURE OF INTEREST			
	5.		CONFIRMATION OF MINUTES			
3 - 16		1.	Regular Council Meeting Minutes of September 9, 2019			
	6.		COMMITTEE REPORTS			
17 – 22		1.	Development and Planning Services Committee Meeting Minutes of			
23 - 34		2.	October 7, 2019 Greenways Liaison Committee Meeting Minutes of September 12, 2019			
35 – 38		3.	Downtown Parking Commission Meeting Minutes of September 17, 2019			
39 - 42		4.	Shuswap Regional Airport Operations Committee Meeting Minutes of September 18, 2019			
43 - 46		5.	Shuswap Regional Airport (Salmon Arm) Commission Meeting Minutes of September 30, 2019			
47 - 50		6.	Social Impact Advisory Committee Meeting Minutes of September 20, 2019			
51 - 54		7.	Community Heritage Commission Meeting Minutes of September 20, 2019			
	7.		COLUMBIA SHUSWAP REGIONAL DISTRICT UPDATE			
55 - 62		1.	Board in Brief – September, 2019			

8.		STAFF REPORTS
63 - 68	1.	Director of Corporate Services - 2020 Council Meeting and Development and Planning Services Committee Meeting Schedule
69 – 72	2.	Director of Corporate Services - Shuswap Regional Airport Commission Appointments
73 - 74	3.	Director of Engineering and Public Works – Flusher Truck – Storage Building Addition – Budget Amendment Reallocation
75 – 78	4.	Director of Engineering and Public Works - Airport Appreciation Day - Sunday, June 28, 2020
79 - 84	5.	Chief Administrative Officer - Photovoltaic Project Proposal - Salmon Arm Arts Centre 70 Hudson Avenue NE
85 – 102	6.	Director of Development Services - Strata Conversion of a Previously Occupied Building - 19.19 [Jobeck Enterprises Ltd./Gillespie & Company LLP; 2018 11 Avenue NE]
103 - 132	7.	Director of Development Services - Telecommunications Facility Referral (Cellular Tower Installation) W4866 [Rogers Communications Inc.; 5790 Canoe Beach Drive NE]
133 - 136	8.	Chief Financial Officer – Fire Department Capital Budget Amendments – 2019
137 - 140	9.	Chief Financial Officer – Shaw Centre and SASCU Recreation Centre Budge Amendments – 2019
9.		INTRODUCTION OF BYLAWS
141 – 154	1.	City of Salmon Arm Permissive Tax Exemption Bylaw No. 4352 – First, Second and Third Readings
155 - 180	2.	City of Salmon Arm Official Community Plan Amendment Bylaw No. 4348 [OCP4000-40; Cornerstone Christian Reformed Church/Roodzant, E.; 1161 22 Street NE; HC to INS] – First Reading
181 - 184	3.	City of Salmon Arm Zoning Amendment Bylaw No. 4349 [ZON-1154; Cornerstone Christian Reformed Church/Roodzant, E.; 1161 22 Street NE; R-1 to P-3] – First Reading [See item 9.2 for Staff Report]
185 - 196	4.	City of Salmon Arm Zoning Amendment Bylaw No. 4351 [ZON-1156; Brown, C. & D. & McDiarmid, I.; 870 10 Street NE; R-1 to R-8] – First and Second Readings
197 - 208	5.	City of Salmon Arm Zoning Amendment Bylaw No. 4355 [ZON-1158; Larson, A. & F.; 531 5 Street SE; R-1 to R-8] – First and Second Readings
10.		RECONSIDERATION OF BYLAWS
209 – 228	1.	City of Salmon Arm Official Community Plan Amendment Bylaw No. 4345 [OCP4000-39; Muto Holdings Ltd.; 130 Shuswap Street SE; INS to HDR] – Second Reading
229 - 232	2.	City of Salmon Arm Zoning Amendment Bylaw No. 4347 [ZON-1153; Muto Holdings Ltd.; 130 Shuswap Street SE; P-3 to R-5] [See item 10.1 for Staff Report] – Second Reading

233 - 238		3.	City of Salmon Arm Taxiway Charlie Temporary Borrowing Bylaw No. 4344 - Final Reading
239 - 254		4.	City of Salmon Arm Zoning Amendment Bylaw No. 4327 [ZON-1144; Stevens, S. & Burns, Z.; 2810 – 25 Street NE; R-1 to R-8] – Final Reading
255 – 272		5.	City of Salmon Arm Zoning Amendment Bylaw No. 4326 [ZON-1143; Johnson, A.; 2130 1 Avenue NE; R-1 to R-8] – Final Reading
273 - 274	11.	1.	CORRESPONDENCE Informational Correspondence
	12.		NEW BUSINESS
	13.		PRESENTATIONS / DELEGATIONS
275 – 280		1.	Presentation 4:00 – 4:15 p.m. (approximately) Staff Sergeant West, Salmon Arm RCMP Detachment – Quarterly Policing Report – July – September 2019
281- 290		2.	Presentation 4:15 – 4:30 p.m. (approximately) Corryn Grayston, Executive Director, Salmon Arm & District Chamber of Commerce – Visitor Information Centre Contract
291 - 304		3.	Presentation 4:30 – 4:45 p.m. (approximately) Darcy Calkins, PAC and Chris Matheson, Vice Principal, Shuswap
305 - 330		4.	Middle School – Shuswap Middle School Tennis Courts Presentation 4:45 – 5:00 p.m. (approximately) Norma Harisch, R.J. Haney Heritage Village and Museum Budget Request
	14.		COUNCIL STATEMENTS
	15.		SALMON ARM SECONDARY YOUTH COUNCIL
	16.		NOTICE OF MOTION
	17.		UNFINISHED BUSINESS AND DEFERRED / TABLED ITEMS
331 - 338	18.	1.	OTHER BUSINESS 2019 Community Resiliency Investment Program - FireSmart Community Funding & Supports - Terry Smith, Sk'atsin Silvatech Ventures LLP, a Neskonlith Indian Band subsidiary
	19.		QUESTION AND ANSWER PERIOD

7:00 p.m.

Page #	Item #	Description			
	20.	DISCLOSURE OF INTEREST			
	21.	HEARINGS			
339 - 360	1.	Development Variance Permit Application No. VP-501 [Presch, A./Neudorf, W.; 5501 46 Avenue SE; Fire Hydrant Requirement]			
361 - 380	2.	Development Variance Permit Application No. VP-502 [Forsyth, K., Hartwig, T. & JJH Investment Corp.; 5161 60 Avenue NE; Servicing Requirements]			
	22.	STATUTORY PUBLIC HEARINGS			
	23.	RECONSIDERATION OF BYLAWS			
	24.	QUESTION AND ANSWER PERIOD			
381 - 382	25.	ADJOURNMENT			

Item 2.

CITY OF SALMON ARM

Date: October 15, 2019

Moved: Councillor Eliason

Seconded: Councillor Cannon

THAT: pursuant to Section 90(1) of the Community Charter, Council move In-Camera.

Vote Record

- □ Carried Unanimously
- Carried
- □ Defeated
- □ Defeated Unanimously Opposed:
 - □ Harrison
 - Cannon
 - □ Eliason
 - □ Flynn
 - □ Lavery
 - □ Lindgren
 - □ Wallace Richmond

THIS PAGE INTENTIONALLY LEFT BLANK

Item 5.1

CITY OF SALMON ARM

Date: October 15, 2019

Moved: Councillor Lavery

Seconded: Councillor Flynn

THAT: the Regular Council Meeting Minutes of September 9, 2019, be adopted as circulated.

Vote Record

- □ Carried Unanimously
- □ Carried
- Defeated
- Defeated UnanimouslyOpposed:
 - HarrisonCannon
 - CannonEliason
 - □ Flynn
 - □ Lavery
 - Lindgren
 - □ Wallace Richmond

REGULAR COUNCIL

Minutes of a Regular Meeting of Council of the City of Salmon Arm commenced in Room 100 at 1:30 p.m. and reconvened in the Council Chamber at 2:30 p.m. of the City Hall, 500 - 2 Avenue NE, Salmon Arm, British Columbia on Monday, September 9, 2019.

PRESENT:

Mayor A. Harrison Councillor D. Cannon Councillor C. Eliason Councillor K. Flynn Councillor T. Lavery

Councillor L. Wallace Richmond

Chief Administrative Officer C. Bannister Director of Corporate Services E. Jackson Director of Engineering & Public Works R. Niewenhuizen Director of Development Services K. Pearson Chief Financial Officer C. Van de Cappelle Recorder C. Simmons

ABSENT:

Councillor S. Lindgren

1. **CALL TO ORDER**

Mayor Harrison called the meeting to order at 1:30 p.m.

2. **IN-CAMERA SESSION**

0459-2019 Moved: Councillor Lavery

Seconded: Councillor Flynn

THAT: pursuant to Section 90(1) of the Community Charter, Council move In-

Camera.

CARRIED UNANIMOUSLY

Council moved In-Camera at 1:30 p.m. Council returned to Regular Session at 1:40 p.m. Council recessed until 2:30 p.m.

3. **REVIEW OF AGENDA**

Addition under item 11.25 H. Wiebe, Acting Mayor, Village of Burns Lake - letter dated September 4, 2019 - Limited Entry Hunt for Cow/Calf Moose

Addition under item 11.26 A. Morris - email dated September 6, 2019 - Letter to Mayor Harrison and Members of Council re Sept. 9th Agenda #18

3. REVIEW OF AGENDA - continued

Addition under item 11.27 G. Langolf, President, Council of Senior Citizens' Organizations of B.C. – letter dated September 5, 2019 – Observation of the UN International Day of Older Persons – October 1st

Addition under item 11.28 C. McLaren – email dated September 9, 2019 – Climate Change – articles to consider before signing and Community Climate Action plan

Addition under item 11.29 S. Ladner - email dated September 9, 2019 - Climate Action

4. <u>DISCLOSURE OF INTEREST</u>

Councillor Wallace Richmond declared a conflict of interest with item 10.2, 10.3 and 10.4 as the Columbia Shuswap Regional District is a client of her firm.

5. <u>CONFIRMATION OF MINUTES</u>

1. Regular Council Meeting Minutes of August 26, 2019

0460-2019 Moved: Councillor Flynn

Seconded: Councillor Wallace Richmond

THAT: the Regular Council Meeting Minutes of August 26, 2019, be adopted as

circulated.

CARRIED UNANIMOUSLY

6. <u>COMMITTEE REPORTS</u>

1. Development and Planning Services Committee Meeting Minutes of September 3, 2019

0461-2019 Moved: Councillor Eliason

Seconded: Councillor Cannon

THAT: the Development and Planning Services Committee Meeting Minutes of

September 3, 2019, be received as information.

CARRIED UNANIMOUSLY

2. Agricultural Advisory Committee Meeting Minutes of July 17, 2019

0462-2019 Moved: Councillor Lavery

Seconded: Councillor Flynn

THAT: the Agricultural Advisory Committee Meeting Minutes of July 17, 2019,

be received as information.

CARRIED UNANIMOUSLY

7. COLUMBIA SHUSWAP REGIONAL DISTRICT UPDATE

8. STAFF REPORTS

1. <u>Director of Engineering & Public Works - Contract Extension - 2019/2020 Winter Operations Airport, Downtown & Parking Lots</u>

0463-2019

Moved: Councillor Eliason

Seconded: Councillor Wallace Richmond

THAT: Council award a one (1) year contract extension to D Webb Contracting Ltd. for the Winter Operations of Downtown, Airport & Parking Lots as per the extension clause in the 2018/2019 contract subject to the 2018/2019 rates being

held.

CARRIED UNANIMOUSLY

2. <u>Chief Administrative Officer - Rodent Management - For Information</u>

Received for information.

3. <u>Deputy Fire Chief - Junior Firefighter Program - For Information</u>

Fire Chief Brad Shirley outlined the Junior Firefighter Program and was available to answer questions from Council.

4. Director of Development Services - Climate Action Planning

0464-2019

Moved: Councillor Flynn

Seconded: Councillor Cannon

THAT: The City's Purchasing Policy No. 7.13 be waived in procurement of a Base Community Energy Plan and authorize the sole sourcing of same to the Community Energy Association;

AND THAT: The contract to develop a Base Community Energy Plan be awarded to the Community Energy Association in the amount of \$15,000.00;

AND THAT: An annual membership with the Community Energy Association in the amount of \$2,500.00 and a Energy Step Code Builder's Workshop in the amount of \$500.00 be considered in the 2020 Budget;

AND THAT: The Federation of Canadian Municipalities (FCM) and ICLEI-Local Governments for Sustainability have established the Partners for Climate Protection (PCP) program to provide a forum for municipal governments to share their knowledge and experience with other municipal governments on how to reduce GHG emissions;

AND THAT: over 350 municipal governments across Canada representing more than 65 percent of the population have already committed to reducing corporate and community GHG emissions through the PCP program since its inception in 1994;

AND THAT: the PCP program is based on a five-milestone framework that involves completing a GHG inventory and forecast, setting a GHG reduction target, developing a local action plan, implementing the plan, and monitoring progress and reporting results;

8. <u>STAFF REPORTS - continued</u>

4. <u>Director of Development Services - Climate Action Planning - continued</u>

AND THAT: the City of Salmon Arm endorse the Government of Canada's commitment to the Paris Agreement to limit global temperature increase to below two degrees Celsius and to pursue efforts to limit the global temperature increase to 1.5 degrees Celsius;

AND THAT: the City of Salmon Arm participate in the Partners for Climate Protection program and communicate to FCM its commitment to achieving the milestones set out in the five-milstone framework;

AND THAT: the City of Salmon Arm appoint Kevin Pearson, Director of Development Services and Councillor _______ to oversee implementation of the PCP milestones.

Amendment:

Moved: Councillor Flynn

Seconded: Councillor Wallace Richmond

THAT: An annual membership in 2020 with the Community Energy Association in the amount of \$2,500.00 and a Energy Step Code Builder's Workshop in the amount of \$500.00 be funded from the Climate Action Reserve.

CARRIED UNANIMOUSLY

Amendment:

Moved: Councillor Lavery

Seconded: Councillor Wallace Richmond

THAT: Councillor Lindgren be appointed to oversee implementation of the PCP

milestones.

CARRIED UNANIMOUSLY

Motion as Amended:

CARRIED UNANIMOUSLY

5. <u>Director of Engineering & Public Works - West Bay Connector Trail - Memorandum of Understanding</u>

0465-2019

Moved: Councillor Wallace Richmond

Seconded: Councillor Cannon

THAT: Council authorize the Mayor and Corporate Officer to sign the Memorandum of Understanding for the purpose of working together with Adams Lake Indian Band and Neskonlith Indian Band in developing the West

Bay Connector Trail.

CARRIED UNANIMOUSLY

9. <u>INTRODUCTION OF BYLAWS</u>

 City of Salmon Arm Official Community Plan Amendment Bylaw No. 4345 [OCP-4000-39; Muto Holdings Ltd.; 130 Shuswap Street SE; INS to HDR] - First Reading

0466-2019 Moved: Councillor Flynn

Seconded: Councillor Eliason

THAT: the bylaw entitled City of Salmon Arm Official Community Plan

Amendment Bylaw No. 4345 be read a first time;

AND THAT: Pursuant to Section 477 (3)(a) of the Local Government Act, Second Reading of the Official Community Plan bylaw be withheld pending Council's consideration of the amendment in conjuncture with:

1) The Financial Plans of the City of Salmon Arm; and

2) The Liquid Waste Management Plan of the City of Salmon Arm.

CARRIED UNANIMOUSLY

2. <u>City of Salmon Arm Zoning Amendment Bylaw No. 4347 [ZON-1153; Muto Holdings Ltd.; 130 Shuswap Street SE; P-3 to R-5] - First Reading</u>

0467-2019 Mov

Moved: Councillor Lavery

Seconded: Councillor Wallace Richmond

THAT: the bylaw entitled City of Salmon Arm Zoning Amendment Bylaw No.

4347 be read a first time;

AND THAT: final reading of the bylaw be withheld subject to:

1) Ministry of Transportation and Infrastructure approval; and

2) Adoption of the associated Official Community Plan Amendment Bylaw.

CARRIED UNANIMOUSLY

3. <u>City of Salmon Arm Taxiway Charlie Temporary Borrowing Bylaw No. 4344 – First,</u> Second and Third Readings

0468-2019

Moved: Councillor Eliason Seconded: Councillor Cannon

THAT: The Certificate of Sufficiency regarding the City of Salmon Arm Taxiway

Charlie Loan Authorization Bylaw No. 4289 be received;

AND THAT: Bylaw No. 4289 cited as the "City of Salmon Arm Taxiway Charlie

Loan Authorization Bylaw No. 4289" be reconsidered and adopted;

AND THAT: Council approve borrowing from the Municipal Finance Authority of BC, as part of the 2020 Spring Borrowing Session, \$845,000.00 as authorized through "City of Salmon Arm Taxiway Charlie Loan Authorization Bylaw No. 4289" and that the Columbia Shuswap Regional District be requested to consent to this borrowing over a twenty (20) year term and include the borrowing in a Security Issuing Bylaw;

THAT: the bylaw entitled City of Salmon Arm Taxiway Charlie Temporary Borrowing Bylaw No. 4344 be read a first, second and third time.

10. RECONSIDERATION OF BYLAWS

1. <u>City of Salmon Arm Taxiway Charlie Loan Authorization Bylaw No. 4289 - Final Reading</u>

0469-2019

Moved: Councillor Flynn

Seconded: Councillor Wallace Richmond

THAT: the bylaw entitled City of Salmon Arm Taxiway Charlie Loan

Authorization Bylaw No. 4289 be read a final time.

CARRIED UNANIMOUSLY

Councillor Wallace Richmond declared a conflict of interest and left the meeting at 3:07 p.m.

2. <u>City of Salmon Arm Zoning Amendment Bylaw No. 4264 [ZON-1107; Columbia Shuswap Regional District / Lawson Engineering & Development Services Ltd.; 4290 - 20 Avenue SE; Text Amendment and P-2 to P-4] - Final Reading</u>

0470-2019

Moved: Councillor Cannon Seconded: Councillor Lavery

THAT: the bylaw entitled City of Salmon Arm Zoning Amendment Bylaw No.

4264 be read a final time.

CARRIED UNANIMOUSLY

3. <u>City of Salmon Arm Official Community Plan Amendment Bylaw No. 4263 [OCP4000-33; Columbia Shuswap Regional District / Lawson Engineering & Development Services Ltd.; 2750 - 40 Street SE; IND - INS] - Final Reading</u>

0471-2019

Moved: Councillor Eliason Seconded: Councillor Cannon

THAT: the bylaw entitled City of Salmon Arm Official Community Plan

Amendment Bylaw No. 4263 be read a final time.

CARRIED UNANIMOUSLY

4. City of Salmon Arm Zoning Amendment Bylaw No. 4265 [ZON-1107; Columbia Shuswap Regional District / Lawson Engineering & Development Services Ltd.; 2750 – 40 Street SE; A-2 to P-4] – Final Reading

0472-2019

Moved: Councillor Eliason Seconded: Councillor Flynn

THAT: the bylaw entitled City of Salmon Arm Zoning Amendment Bylaw No.

4265 be read a final time.

CARRIED UNANIMOUSLY

Councillor Wallace Richmond returned to the meeting at 3:09 p.m.

11. CORRESPONDENCE

1. <u>Informational Correspondence</u>

18. S. Brown, President & CEO, Interior Health Authority - email dated August 29, 2019 - Invitation to meet with IH CEO during UBCM

0473-2019

Moved: Councillor Cannon

Seconded: Councillor Wallace Richmond

THAT: Staff be directed to schedule a meeting with Interior Health at the UBCM Convention to discuss the need for a health service employee in Salmon Arm.

CARRIED UNANIMOUSLY

17. <u>L. Wong, Manager, Downtown Salmon Arm - letter dated August 28, 2019 - Downtown Farmer's Market Extension</u>

0474-2019

Moved: Councillor Cannon Seconded: Councillor Flynn

THAT: Council authorize the extension of the Farmer's Market at the Ross Street

Plaza to December 14, 2019.

CARRIED UNANIMOUSLY

- 25. <u>H. Wiebe, Acting Mayor, Village of Burns Lake letter dated September 4, 2019 Limited Entry Hunt for Cow/Calf Moose</u>
- 26. A. Morris email dated September 6, 2019 Letter to Mayor Harrison and Members of Council re Sept. 9th Agenda #18
- 27. G. Langolf, President, Council of Senior Citizens' Organizations of B.C. letter dated September 5, 2019 Observation of the UN International Day of Older Persons October 1st
- 28 <u>C. McLaren email dated September 9, 2019 Climate Change articles to consider before signing and Community Climate Action plan</u>
- 29. S. Ladner email dated September 9, 2019 Climate Action

0475-2019

Moved: Councillor Eliason Seconded: Councillor Cannon

THAT: late items 11.25, 11.26, 11.27, 11.28 and 11.29 be received as information.

CARRIED UNANIMOUSLY

14. COUNCIL STATEMENTS

The Meeting recessed at 3:27 p.m. The Meeting reconvened at 3:55 p.m.

12. NEW BUSINESS

14. COUNCIL STATEMENTS - continued

0476-2019 Moved: Councillor Eliason

Seconded: Councillor Cannon

THAT: Council support a member of the Salmon Arm Economic Development Society to attend the UBCM Convention to a maximum of \$250.00, funded from

2019 Council Initiatives.

CARRIED UNANIMOUSLY

13. PRESENTATIONS

1. Serena Caner, Shuswap Food Action Society

Serena Caner, President, Shuswap Food Action Society and Leslie Gurney, previous property owner, provided an overview of the Community Teaching Garden and the challenges the garden is facing, including a request for funding support. They were available to answer questions from Council.

15. SALMON ARM SECONDARY YOUTH COUNCIL

16. NOTICE OF MOTION

17. UNFINISHED BUSINESS AND DEFERRED / TABLED ITEMS

18. OTHER BUSINESS

1. <u>Notice of Motion from August 26, 2019 - Councillor Lavery - Climate Action Emergency</u>

0477-2019

Moved: Councillor Lavery Seconded: Councillor Eliason

THAT: the City of Salmon Arm work towards achieving carbon neutrality consistent with the research of the Inter Governmental Panel on Climate Change

(IPCC) as well as the BC Climate Leadership Plan.

CARRIED UNANIMOUSLY

0478-2019

Moved: Councillor Lavery Seconded: Councillor Eliason

THAT: the City of Salmon Arm declare a climate emergency.

CARRIED

Councillor Flynn Opposed

Councillor Eliason left the meeting at 4:51 p.m.

19. QUESTION AND ANSWER PERIOD

Council held a Question and Answer session with the members of the public present.

The Meeting recessed at 4:52 p.m. The Meeting reconvened at 7:00 p.m.

PRESENT:

Mayor A. Harrison Councillor D. Cannon Councillor K. Flynn Councillor T. Lavery Councillor L. Wallace Richmond

Chief Administrative Officer C. Bannister
Director of Corporate Services E. Jackson
Director of Engineering & Public Works R. Niewenhuizen
Director of Development Services K. Pearson
Chief Financial Officer C. Van de Cappelle
Manager of Financial Services T. Tulak
Recorder C. Simmons

ABSENT:

Councillor C. Eliason Councillor S. Lindgren

20. <u>DISCLOSURE OF INTEREST</u>

21. PUBLIC INPUT - 2020 BUDGET

1. <u>Karen Bubola, Chair and Kari Wilkinson, Vice Chair, Salmon Arm Children's Festival</u> <u>Society - Canada Day Children's Festival</u>

K. Bubola, Chair, Salmon Arm Children's Festival Society outlined the funding request for the Canada Day Children's Festival.

- 2. Phil McIntrye-Paul, Shuswap Trail Alliance Foreshore Trail Monitoring
 - P. McIntyre-Paul, Shuswap Trail Alliance, spoke regarding the request for funding to maintain foreshore trail monitoring in 2020.
- 3. <u>David Gonella, Salmon Arm Folk Music Society BC Hydro Upgrade to South Fairground Site</u>

D. Gonella, Salmon Arm Folk Music Society, spoke regarding the request for funding for BC Hydro upgrades at the South Fair Ground Site.

Mayor Harrison called for further submissions on the 2020 Budget.

22. <u>HEARINGS</u>

1. <u>Development Variance Permit Application No. VP-486 [Bartusek, D. & M.; 1070 Okanagan Avenue SE; Setbacks]</u>

0479-2019

Moved: Councillor Cannon

Seconded: Councillor Wallace Richmond

THAT: Development Variance Permit No. VP-486 be authorized for issuance for Lot 3, Block 1, Section 13, Township 30, Range 10, W6M, KDYD, Plan 1255 to vary

Zoning Bylaw No. 2303 as follows:

22. HEARINGS - continued

- 1. <u>Development Variance Permit Application No. VP-486 [Bartusek, D. & M.; 1070 Okanagan Avenue SE; Setbacks] continued</u>
 - 1. Section 6.11.1 Reduce the minimum setback for an accessory building from the front parcel line from 6.0 metres to 0.8 metres;
 - 2. Section 6.11.3 Reduce the minimum setback for an accessory building from the East interior side parcel line from 1.0 metres to 0.5 metres; and
 - 3. Section 4.9.2 Reduce the minimum setback for an accessory building from a Collector Street (Okanagan Avenue) from 16 metres to 10.32 metres.

The Director of Development Services explained the proposed Development Variance Permit Application.

Submissions were called for at this time.

D. Bartusek, the applicant, outlined the application and were available to answer questions from Council.

Following three calls for submissions and questions from Council, the Hearing was closed at 7:56 p.m. and the motion was:

Amendment:

Moved: Councillor Flynn Seconded: Councillor Cannon

THAT: the following item be deleted and the balance be renumbered accordingly:

2. Section 6.11.3 - Reduce the minimum setback for an accessory building from the East interior side parcel line from 1.0 metres to 0.5 metres;

CARRIED UNANIMOUSLY

Motion as Amended:

CARRIED

Councillor Lavery Opposed

2. <u>Development Variance Permit Application No. VP-503 [Chahal, K., Gill, S. & Kandola, J.; 1170 15 Street SE; Setback]</u>

0480-2019

Moved: Councillor Lavery

Seconded: Councillor Cannon

THAT: Development Variance Permit No. VP-503 be authorized for issuance for Lot 2, Section 12, Township 20, Range 9, W6M, KDYD, Plan 19112 to vary Zoning Bylaw No. 2303 as follows:

1. Section 7.11.3:

i) Reduce the minimum setback for a duplex from the interior side parcel line from 2.0 metres to 1.75 metres.

22. <u>HEARINGS - continued</u>

2. <u>Development Variance Permit Application No. VP-503 [Chahal, K., Gill, S. & Kandola, J.; 1170 15 Street SE; Setback] - continued</u>

The Director of Development Services explained the proposed Development Variance Permit Application.

Submissions were called for at this time.

N. Bird, Browne Johnson Land Surveyors, the agent, was available to answer questions from Council.

Following three calls for submissions and questions from Council, the Hearing was closed at 8:06 p.m. and the motion was:

CARRIED UNANIMOUSLY

23. STATUTORY PUBLIC HEARINGS

1. Zoning Amendment Application No. ZON-1155 [McKibbon, L & R.; 1411 9 Avenue SE; R-1 to R-8]

The Director of Development Services explained the proposed Zoning Amendment Application.

Submissions were called for at this time.

R. McKibbon, the applicant, was available to answer questions from Council.

Following three calls for submissions and questions from Council, the Public Hearing was closed at 8:10 p.m.

24. RECONSIDERATION OF BYLAWS

1. <u>City of Salmon Arm Zoning Amendment Bylaw No. 4350 [ZON-1155; McKibbon, L. & R.; 1411 9 Avenue SE; R-1 to R-8] - Third and Final Readings</u>

0481-2019 Moved: Councillor Lavery

Seconded: Councillor Wallace Richmond

THAT: the bylaw entitled City of Salmon Arm Zoning Amendment Bylaw No.

4350 be read a third and final time.

CARRIED UNANIMOUSLY

25. QUESTION AND ANSWER PERIOD

Council held a Question and Answer session with the members of the public present.

26.	AD^{1}	OI	URI	ΝM	IEN	IT

0482-2019

Moved: Councillor Flynn Seconded: Councillor Lavery

THAT: the Regular Council Meeting of September 9, 2019, be adjourned.

CARRIED UNANIMOUSLY

The meeting adjourned at 8:11 p.m.

CERTIFIED CORRECT:

CORPORATE OFFICER

Adopted by Council the day of , 2019.

THIS PAGE INTENTIONALLY LEFT BLANK

Item 6.1

CITY OF SALMON ARM

Date: October 15, 2019

Moved: Councillor Wallace Richmond

Seconded: Councillor Lavery

THAT: the Development and Planning Services Committee Meeting Minutes of October 7, 2019, be received as information.

Vote Record

- □ Carried Unanimously
- □ Carried
- □ Defeated
- Defeated Unanimously Opposed:
 - Harrison
 - □ Cannon
 - □ Eliason
 - □ Flynn
 - □ Lavery
 - □ Lindgren
 - Wallace Richmond

DEVELOPMENT AND PLANNING SERVICES COMMITTEE

Minutes of a Meeting of the Development and Planning Services Committee of the City of Salmon Arm held in Council Chambers at City Hall, 500 - 2 Avenue NE, Salmon Arm, British Columbia, on **Monday**, **October 7**, 2019.

PRESENT:

Mayor A. Harrison

Councillor K. Flynn

Councillor T. Lavery

Councillor D. Cannon

Councillor C. Eliason (entered the meeting at 8:03 a.m.)

Councillor L. Wallace Richmond

Councillor S. Lindgren (left the meeting at 9:11 a.m.)

Chief Administrative Officer C. Bannister
Director of Corporate Services E. Jackson
Director of Development Services K. Pearson
Director of Engineering & Public Works R. Niewenhuizen
Recorder B. Puddifant

ABSENT:

1. CALL TO ORDER

Mayor Harrison called the meeting to order at 8:00 a.m.

2. REVIEW OF THE AGENDA

3. <u>DISCLOSURE OF INTEREST</u>

4. REPORTS

1. <u>Development Variance Permit Application No. VP-501 [Presch, A./Neudorf, W.; 5501 46 Avenue SE; Fire Hydrant Requirement]</u>

Moved: Councillor Cannon

Seconded: Councillor Wallace Richmond

THAT: the Development and Planning Services Committee recommends to Council that Development Variance Permit No. VP-501 be authorized for issuance for Lots 1 & 3, Section 5, Township 20, Range 9, W6M, KDYD, Plan 31652, which will vary Subdivision and Development Servicing Bylaw No. 4163 as follows:

1. <u>Development Variance Permit Application No. VP-501 [Presch, A./Neudorf, W.; 5501 46 Avenue SE; Fire Hydrant Requirement] - continued</u>

1. Waive the requirement to install a fire hydrant to the minimum 90 metre spacing along Auto Road SE.

Councillor Eliason entered the meeting at 8:03 a.m.

H. Neudorf, on behalf of W. Neudorf, agent for the applicant, outlined the application and was available to answer questions from the Committee.

DEFEATED

Councillors Lavery, Flynn, Cannon and Eliason Opposed

2. <u>Development Variance Permit Application No. VP-502 [Forsyth, K., Hartwig, T. & JJH Investment Corp.; 5161 60 Avenue NE; Servicing Requirements]</u>

Moved: Councillor Lindgren

Seconded: Councillor Wallace Richmond

THAT: the Development and Planning Services Committee recommends to Council that Development Variance Permit No. VP-502 be authorized for issuance for Lot 2, Section 32, Township 20, Range 9, W6M, KDYD, Plan 9322 which will vary the provisions of Subdivision and Development Servicing Bylaw No. 4163 for the residential development of a *single family dwelling* and *secondary suite* (or *detached suite*) as permitted under the current A-2 – Rural Holding Zoning regulations as follows:

- 1. Waive the requirement to upgrade the frontages of the subject property;
- 2. Waive the requirement to extend and connect to the sanitary sewer system; and
- Waive the requirement to upgrade the water system.

T. Hartwig, the applicant, outlined the application and was available to answer questions from the Committee.

CARRIED UNANIMOUSLY

3. Official Community Plan Amendment Application No. OCP-4000-40 [Cornerstone Christian Reformed Church/Roodzant, E.; 1161 22 Street NE; HC to INS]

Moved: Councillor Eliason Seconded: Councillor Cannon

THAT: the Development and Planning Services Committee recommends to Council that a bylaw be prepared for Council's consideration, adoption of which would amend the Official Community Plan Bylaw No. 4000 Land Use Designation of Lot 1, Section 24, Township 20, Range 10, W6M, KDYD, Plan KAP81982 from HC (Commercial – Highway Service/Tourist) to INS (Institutional).

3. Official Community Plan Amendment Application No. OCP-4000-40 [Cornerstone Christian Reformed Church/Roodzant, E.; 1161 22 Street NE; HC to INS] - continued

E. Roodzant, the applicant, outlined the application and was available to answer questions from the Committee.

CARRIED UNANIMOUSLY

4. Zoning Amendment Application No. ZON-1154 [Cornerstone Christian Reformed Church/Roodzant, E.; 1161 22 Street NE; R-1 to P-3]

Moved: Councillor Eliason Seconded: Councillor Cannon

THAT: the Development and Planning Services Committee recommends to Council that a bylaw be prepared for Council's consideration, adoption of which would amend Zoning Bylaw No. 2303 by rezoning Lot 1, Section 24, Township 20, Range 10, W6M, KDYD, Plan KAP81982 from R-1 (Single Family Residential) to P-3 (Institutional);

AND THAT: final reading of the Zoning Amendment Bylaw be withheld subject to:

- 1. Ministry of Transportation and Infrastructure approval; and
- 2. Adoption of the associated Official Community Plan Amendment Bylaw.

E. Roodzant, the applicant, was available to answer questions from the Committee.

CARRIED UNANIMOUSLY

5. Zoning Amendment Application No. ZON-1156 [Nova Capital Ltd. & McDiarmid, I.; 870 10 Street NE; R-1 to R-8]

Moved: Councillor Wallace Richmond

Seconded: Councillor Lindgren

THAT: the Development and Planning Services Committee recommends to Council that a bylaw be prepared for Council's consideration, adoption of which would amend Zoning Bylaw No. 2303 by rezoning Lot A, Section 13, Township 20, Range 10, W6M, KDYD, Plan 10397 from R-1 (Single Family Residential) to R-8 (Residential Suite Zone);

AND THAT: final reading of the Zoning Amendment Bylaw be withheld subject to Ministry of Transportation and Infrastructure approval.

CARRIED UNANIMOUSLY

6. Zoning Amendment Application No. ZON-1158 [Larson, A. & F.; 531 5 Street SE; R-1 to R-8]

Moved: Councillor Eliason Seconded: Councillor Flynn

THAT: the Development and Planning Services Committee recommends to Council that a bylaw be prepared for Council's consideration, adoption of which would amend Zoning Bylaw No. 2303 by rezoning Lot 1, Section 14, Township 20, Range 10, W6M, KDYD, Plan EPP86105 from R-1 (Single Family Residential Zone) to R-8 (Residential Suite Zone);

AND THAT: final reading of the Zoning Amendment Bylaw be withheld subject to Ministry of Transportation and Infrastructure approval.

A. Larson, the applicant, outlined the application and was available to answer questions from the Committee.

CARRIED UNANIMOUSLY

7. <u>Strata Conversion of a Previously Occupied Building - 19.19 [Jobeck Enterprises Ltd./Gillespie & Company LLP; 2018 11 Avenue NE]</u>

Moved: Councillor Wallace Richmond Seconded: Councillor Lindgren

THAT: the Development and Planning Services Committee recommends to Council that pursuant to Section 242 of the Strata Property Act, Council approve the strata conversion of the buildings located on Lot 2, Section 24, Township 20, Range 10, W6M, KDYD, Plan KAP75980.

G. Richardson, on behalf of the applicant, outlined the application and was available to answer questions from the Committee. He indicated that he is not opposed to a Restrictive Covenant to ensure that the units remain as rental, but will need to consult with the investor.

CARRIED UNANIMOUSLY

8. <u>Telecommunications Facility Referral (Cellular Tower Installation) W4866 [Rogers Communications Inc.; 5790 Canoe Beach Drive NE]</u>

Moved: Councillor Eliason Seconded: Councillor Cannon

THAT: the Development and Planning Services Committee recommends to Council that the City of Salmon Arm has been consulted regarding the proposed installation of a telecommunications facility on Lot 1, Section 5, Township 21, Range 9, W6M, KDYD, Plan 6297 as described in the information package dated September 3, 2019, attached as Appendix 4 to the staff report dated October 1, 2019;

AND THAT: the City of Salmon Arm concurs that the proposal satisfactorily addresses the City Policy requirements.

8. <u>Telecommunications Facility Referral (Cellular Tower Installation) W4866 [Rogers Communications Inc.; 5790 Canoe Beach Drive NE] - continued</u>

G. Jones, on behalf of the applicant, outlined the application and was available to answer questions from the Committee.

CARRIED UNANIMOUSLY

5. PRESENTATIONS

1. <u>D. Dunlop and P. Thurston, Social Impact Advisory Committee - Role of Local Government in Social Development</u>

Councillor Eliason left the meeting at 9:10 a.m. Councillor Lindgren left the meeting at 9:11 a.m. Councillor Eliason returned to the meeting at 9:12 a.m.

Dawn Dunlop and Patricia Thurston, representatives of the Social Impact Advisory Committee spoke regarding the importance of local government in community social development and were available to answer questions from the Committee.

This will be considered during the 2020 budget deliberations.

Mayor Harrison left the meeting at 9:27 a.m. and returned at 9:28 a.m.

- 6. FOR INFORMATION
- 7. IN CAMERA
- 8. <u>LATE ITEM</u>
- 9. <u>ADJOURNMENT</u>

Moved: Councillor Eliason Seconded: Councillor Cannon

THAT: the Development and Planning Services Committee meeting of October 7,

2019, be adjourned.

CARRIED UNANIMOUSLY

The meeting adjourned at 9:44 a.m.

Minutes received as information by Council at their Regular Meeting of , 2019.

Mayor Alan Harrison Chair Item 6.2

CITY OF SALMON ARM

Date: October 15, 2019

Moved: Councillor Lavery

Seconded: Councillor Cannon

THAT: the Greenways Liaison Committee Meeting Minutes of September 12, 2019, be received as information.

Vote Record

- □ Carried Unanimously
- Carried
- □ Defeated
- Defeated Unanimously Opposed:
 - HarrisonCannon
 - □ Eliason
 - □ Flynn
 - LaveryLindgren
 - □ Wallace Richmond

CITY OF SALMON ARM

Minutes of the Greenways Liaison Committee (GLC) Meeting held in Room 100 of City Hall, 500 - 2 Avenue NE, Salmon Arm, BC, on Thursday, September 12, 2019 at 3:00 p.m.

PRESENT:

Tim Lavery, Chair Joe Johnson, Citizen at Large Brian Browning, Shuswap Trail Alliance Joan Mitchell, Shuswap Trail Alliance Rob Bickford, Citizen at Large Steve Fabro, Citizen at Large

Adrian Bostock, Shuswap Trail Alliance (non-voting)
Phil McIntyre-Paul, Shuswap Trail Alliance (non-voting)
Darin Gerow, City of Salmon Arm, Manager of Roads & Parks
Rob Niewenhuizen, City of Salmon Arm, Director of Engineering & Public Works
Chris Larson, City of Salmon Arm, Planning & Development Officer, Recorder

Regrets: Anita Ely, Interior Health

The meeting was called to order at 3:00 p.m.

- 1. Introductions
- 2. Presentations
- 3. Approval of Agenda and Additional Items

A late item was added regarding the West Bay MOU.

Moved: Joan Mitchell Seconded: Brian Browning

THAT: the agenda for the Greenways Liaison Committee Meeting of

May 9, 2019 be so approved.

CARRIED UNANIMOUSLY

4. Approval of Minutes of May 9, 2019 Greenways Liaison Committee Meeting

Moved: Joe Johnson Seconded: Rob Bickford

THAT: the minutes of the Greenways Liaison Committee Meeting of

May 9, 2019 be approved as circulated.

CARRIED UNANIMOUSLY

5. Old Business / Arising from minutes

6. New Business

1) STA Update - Planning and Projects

The STA presented a project summery (attached), with many projects nearing completion. Of note, the 9 Avenue connector is recently complete. Regional trail planning efforts are also ongoing. Funding was reported on, with the "in kind" value being highlighted (attached). It was noted that the 4-year contribution agreement between the STA and City is soon expiring.

Moved: Joe Johnson Seconded: Rob Bickford

THAT: the Greenways Liaison Committee supports Council's renewal of the 4-

year contribution agreement between the STA and City.

CARRIED UNANIMOUSLY

2) West Bay Connector MOU

Related to regional trail planning, the recently signed MOU for the West Bay Connector illustrates ongoing effort alongside our neighbours.

3) MRDT

The MRDT is supporting several notable initiatives including local trails, landmarks, and the rail trail. Mapping and available information is being supported and enhanced.

4) 2020 Budget

A draft 2020 capital budget was discussed. Carry forward items were mentioned. The largest project proposed for 2020 is continuation of the South Canoe parking area, which has been well discussed. A bike wash station was included as an additional project. The volume of project plans in place was noted and inflation was discussed.

Some GLC members noted a slight move away from trail projects for the second year in a row and wish to highlight the need to keep up developing actual trails, as well as enhancing the access points and parking areas. As such, an amended budget was proposed, reducing the budget proposed for the bike wash station and adding the Shuswap Memorial Cemetery trail project (attached).

Moved: Joe Johnson Seconded: Steve Fabro

THAT: the Greenways Liaison Committee supports the budget as amended.

Opposed: Rob Bickford

CARRIED

Page 3

5) Notice of Motion

A Notice of Motion was discussed regarding planning towards the development of an Active Transportation Plan.

Moved: Brian Browning Seconded: Joe Johnson

THAT: the Greenways Liaison Committee supports the proposed Notice of

Motion.

CARRIED UNANIMOUSLY

7. Other Business &/or Roundtable Updates

1) Heritage Trail

Ongoing efforts to create the connected "Heritage Trail" to Hainey Heritage Village were discussed (attached). GLC members are aware of the sensitivities around this corridor, and suggested that all neighbors be consulted.

Moved: Joe Johnson Seconded: Steve Fabro

THAT: the Greenways Liaison Committee supports the Heritage Trail concept connecting to Hainey Heritage Village subject to consultation with neighbours.

CARRIED UNANIMOUSLY

2) Gate at 65/37/Park Hill Road

For information, a letter from a community member was discussed. Staff have addressed the concern, created a bypass, and followed up.

3) UBCM Resolutions

Related resolutions from the upcoming UBCM Convention were noted for information.

4) Provincial AT Policy

The new provincial Active Transportation policy was noted for information.

5) BC Healthy Built Environment Teleconference

The BC Healthy Built Environment Alliance AT teleconference of September 18, 1-3 was noted for information.

8. Next meeting - Thursday, October 17, 2019, 3 pm

Moved: Steve Fabro Seconded: Rob Bickford

THAT: the Greenways Liaison Committee Meeting of Sept. 12, 2019 be

adjourned.

CARRIED UNANIMOUSLY

9. The meeting adjourned at 4:50 p.m.

Endorsed by Meeting Chair

Received for information by Council on the day of , 2019

Attachment 1 – STA Project Summary Attachment 2 – STA summary

Salmon Arm Greenways: 2019/2020 Project Update

Updated: September 11, 2019

Prepared by: Phil McIntyre-Paul (The Shuswap Trail Alliance)

2019 Projects Update

- · Greenway Maintenance basic spring clearing and minimal on-call response
- 9th Ave NE Connector (Podollan Bypass) completed
- South Canoe Trails:
 - o Trailhead Parking in progress
 - Kiddie run loops and pump track Round 1 complete, Round 2 in process
 - o South Climb Trails completed
 - o South EQ Trail in progress
 - o Novice Mountain Bike Climb Trail to start following timber harvest this fall
 - Outdoor Learning Shelter planning underway
- Greenway Sign Install Blitz near completion, gap review and final install to finish
- · Foreshore Trail Dog Monitor completed, report pending
- Hillcrest Greenway developer and BC Hydro alignment and authorizations underway
- Shuswap Mountain Bike Mini-Guide (Shuswap Tourism, SBC, CSRD GIS, MRDT, STA) completed
- End-of-season projects to finish:
 - o Townie Loop Route Signs option for consideration
 - Additional existing greenway connector signs gap check to complete/finish (Little Mtn)
 - o Bike Connectors (Active Transportation) Report assemble this fall
 - Shuswap Blueways Paddle Trail Supplement (Shuswap Tourism, MRDT) underway
 - o Review/renew Shuswap Trail Alliance 4-Year Contribution Agreement STA/City to do
 - Shuswap Regional Trails Roundtable Working Group Oct. 18th, Roundtable Nov. 20th

2020 Priorities for Discussion

- · Finish South Canoe Trailhead enhancements
- Hillcrest Greenway finish 2020?
- · Greenway trail maintenance proposal
- Shuswap Lake Memorial Cemetery Upper Mountain Bike Trail Loop
- · Rapattack Connector in conjunction with new Frisbee Golf proposal
- Ida View/East Canoe Creek Crossing
- Foreshore Trail northern section repairs?
- Add to signed loop route additions
- Active Transportation Strategy
- · Bike Connector route design pilot
- Kela7scen (Mt Ida) North Slopes Secwepemc comprehensive management plan
- Also:
 - o West Bay Connector Trail Phase 1 Planning (BCRDP Grant)
 - o Rubberhead Trail planning additions
 - o Secwepemc Landmarks and Trailhead Sign project Salmon Arm Bay Pilot
 - Shuswap Tourism Trail Experience Marketing website, app, guide content updates, including Google Earth map additions, City mapping update

Additio	nal Projects of Note for Salmon Arm: 2019	Partner Funding	STA Funded	In-Kind	Status	Partners	New m	Fix m	Maintain m	Plan m	Signs #
	MRDT (Salmon Arm Hotel Tax) Funding - marketing, signs, planning	\$10,000.00	in other tracking	in other tracking .	in progress	City SA/Hotels/SAEDS/MRDT Cmt			<u>. </u>		
1944	Canada Summer Jobs 2019	\$16,541.32	\$8,106.78		confirmed	Gov of Canada	L				
1950	CSISS Weed Pull 2019	\$1,434.69	\$0,00	\$8,18	Invoiced (F)	CSISS					
1905	Experience Development: Tourism (General)		\$615.44	\$346.03	ongoing	ST/EDS/Operators/TOTA/DestinationBC/STS					
1741	Kela7scen (Mt Ida) Planning		\$320.31	\$172.35	in progress	ALIB/LSLIB/NIB/Splatsin/STS/SORE/MFLNRO/0	SRD/SA				
1939	LHT - General		\$805.25	\$854.03	in progress	STA/Rec Sites Trails/CitySA/CanoeFP					
1946a	LHT - Southern Approach (Ida View)	\$16,017,60		\$7,439.89	completed	STA/Rec Sites Trails/CitySA/CanoeFP/BCRDP	12250				i
1846	Secweperno Landmarks Concept	\$29,945,11			in reserve	STS Lakes Division/CSA/SArtsC/ST					i
1846	Secwepemc Landmarks Concept	\$1,554.89	\$2,449.84	\$1,709.73	completed	STS Lakes Division/CSA/SArtsC/ST					i
1920	Shuswap Regional Trail Strategy Roundtable 2019	\$3,984.40		\$1,339,32	in progress	Various/Rec Sites/CSRD/ST/Lks Div/Fraser Basin/IHA, WO-18-230-079					1
	Trail Guide Update 2019 - MTB (mini guide)	\$7,800.18	\$2,851.61	\$684.97	completed	SA-MROT/ST/STA/CSRO GIS/SBClub					
1948	Trail Guide Update - Paddle Mini-Guide (Blueways)	MRDT			in progress						
	Trail Guide & Website update 2019 (MRDT)	MRDT			in progress	SA-MRDT					
1910	Volunteer (Stewards/Crew) Training 2019	\$3,500.00	\$4.974.87	\$1,664.74	Report (F)	SCF/STA/BCRDP					
745 B		Market States	l Normanian						CACCA CACA		
	2019 Additional Projects of Note Tot	al \$90,778.19	\$20,124.10	\$14,219.23			12250	D	0	П	U
	Combined Value	ie	\$125,121.53		1				<u> </u>		

2019 Total Salmon Arm Greenway Value	\$173,254.98	\$28,590,99	\$42,535.42
Combined Value		\$244,381.39	
City Salmon Arm Funded	\$77 356 86	32%	

Proposed 2020 Greenways Projects					
revised: August 2020					
Construction Projects	Budget	PO	Comment	Status	Account #
South Canoe Trail -Parking Area Development PH2	\$40,000		Expand parking lot area, trail head development		
South Canoe Trail - Water Service Shuswap Memorial Cemetery - Upper Mtn Bike Loop	\$6,000 \$15,000		for proposed Bike Wash		
Greenways Signage	\$8,000		SA Town Loop		
TOTAL	960 000	ter in			

Note: On August 15 of this year the City in partnership with NIB & ALIB have submitted an application under the BC Rural Dividend Program for funding up to \$100,000 for phase 1 of the Westbay Trail (Site Survey, Technical Engineering Desgin and costing)



City of Salmon Arm

Development Services Department Memorandum

Date:

January 3, 2019

Subject:

Greenways - Heritage Trail

BACKGROUND

As supported by the Official Community Plan, the City of Salmon Arm's Greenways Strategy was approved in 2011. Approximately 63 km of new trails are proposed for development in the Greenways Strategy. Haney Heritage Village is noted as a key attraction in the Greenways Strategy, as are other heritage resources.

Council's Greenways Liaison Committee has a mandate to:

"coordinate new and improved greenway projects, provide recommendations regarding outdoor recreation and alternative transportation opportunities, and promote the implementation of the Greenways Strategy within the City of Salmon Arm."

It was recommended in the City's 2013 Strategic Plan that future Greenways funding for the planning, development and land acquisition for trails be focused on the "Waterfront and Heritage Trails" between now and 2020 (a medium-term priority), however, it is important to note that this does not mean or imply that all land acquisition and trail construction is to be completed by 2020.

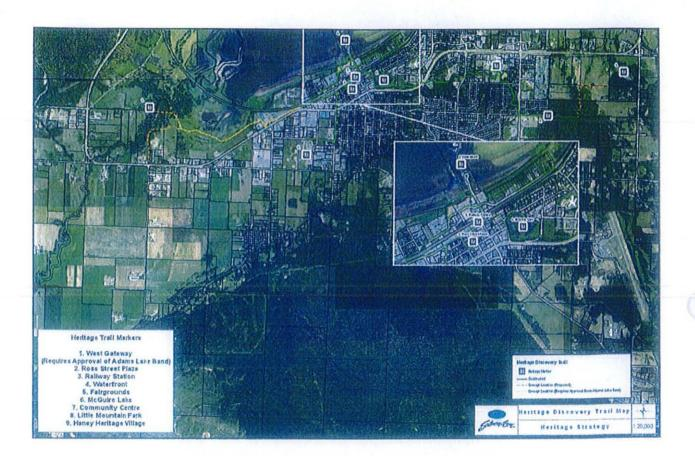
The Heritage Trail envisions a network of trails identified in the Greenways Strategy (and Official Community Plan) that extends from the downtown area (McGuire Lake), to Haney Heritage Village. The Heritage Trail is detailed in the Heritage Strategy for the City of Salmon Arm (see Heritage Discovery Trail Map attached). The Heritage Trail would ultimately include the Turner Creek Trail and portions of Little Mountain Park.

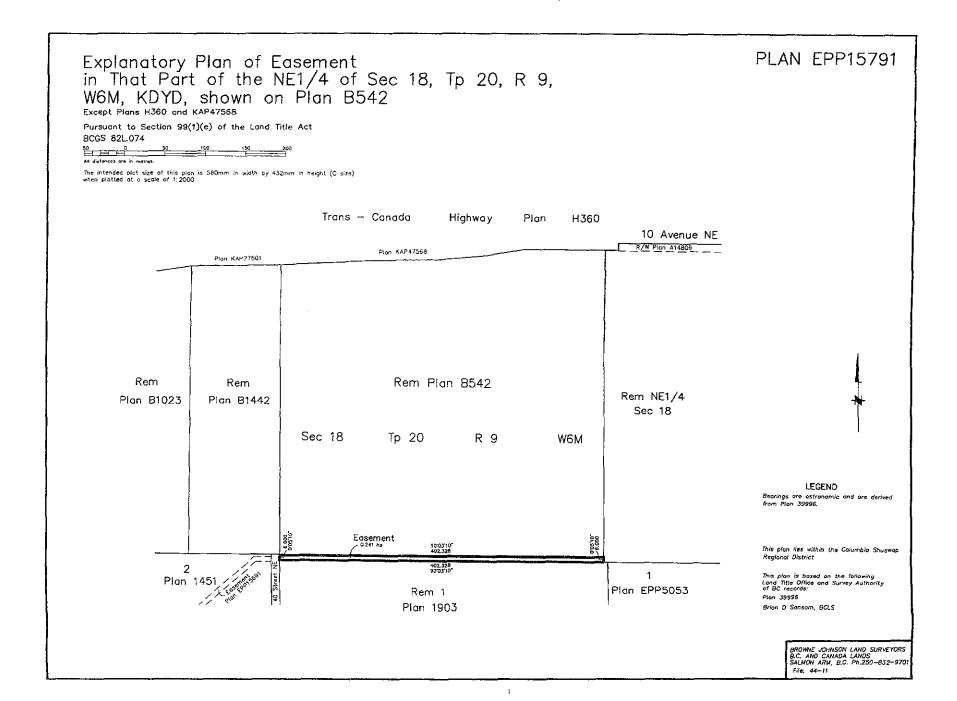
In order to create and establish such a legal trail corridor, this route would involve the acquisition of portions of private property. While portions of this trail currently exist, there are key gaps (including between Little Mountain and Haney Park). Additionally, other portions of the constructed trail are legally "informal" as they exist on private property without any legal right-of-way protecting the trail. Perhaps the most significant length of trespass is the trail over land owned by the Hilltop (previously the Podollan) Inn. The City has been engaged in efforts to acquire such lands where private property owners are interested and have established tools through which lands may be acquired through development.

The City has recently completed preliminary conceptual design work related to extending the Waterfront Trail to the west of the Prestige over City-owned lands (between the Prestige Inn and Peter Jannick Park). This portion of the overall greenway network has been discussed as a priority of today's Council.

Chris Larson, MCP Planning and Development Officer

Appendix G: Salmon Arm Heritage Discovery Trail Map





THIS PAGE INTENTIONALLY LEFT BLANK

Item 6.3

CITY OF SALMON ARM

Date: October 15, 2019

Moved: Councillor Eliason

Seconded: Councillor Wallace Richmond

THAT: the Downtown Parking Commission Meeting Minutes of September 17, 2019, be received as information.

Vote Record

- Carried Unanimously
- Carried
- □ Defeated
- Defeated Unanimously Opposed:
 - □ Harrison
 - □ Cannon
 - Eliason
 - □ Flynn
 - □ Lavery
 - Lindgren
 - □ Wallace Richmond

CITY OF SALMON ARM

Minutes of the **Downtown Parking Commission** Meeting held in Room 100 at City Hall, 500 - 2 Avenue NE, Salmon Arm, British Columbia, on **Tuesday**, **September 17**, **2019**.

PRESENT:

Chad Eliason Councillor, City of Salmon Arm, Chair

Regan Ready Member at Large
Bill Laird Member at Large
Vic Hamilton Member at Large

Jacquie Gaudreau Downtown Salmon Arm Representative
Gerald Foreman Downtown Salmon Arm Representative
Rob Niewenhuizen Resource Personnel, Director of Engineering

& Public Works

Marcel Bedard Resource Personnel, Bylaw Officer

ABSENT:

Cathy Ingebrigston Member at Large

Linda Thompson Downtown Salmon Arm Representative
June Stewart Downtown Salmon Arm Representative

GUEST:

The meeting was called to order at 8:00 a.m. by Chairperson Chad Eliason.

1. INTRODUCTIONS AND WELCOME

2. <u>PRESENTATIONS</u>

3. <u>APPROVAL / CHANGES / ADDITIONS TO AGENDA</u>

Moved: Vic Hamilton Seconded: Bill Laird

THAT: the Downtown Parking Commission Meeting Agenda of September 17,

2019 be approved as circulated.

CARRIED UNANIMOUSLY

Page 2

4. APPROVAL OF MINUTES FROM JULY 16, 2019

Moved: Vic Hamilton Seconded: Bill Laird

THAT: the Downtown Parking Commission Meeting Minutes of July 16, 2019 be

adopted as circulated.

CARRIED UNANIMOUSLY

5. OLD BUSINESS ARISING FROM MINUTES

6. NEW BUSINESS

1) Email from James Young - Update on Kelowna Parking

The article from the Kelowna Now publication was reviewed and discussed by the Committee. – Received as information

2) RFP Downtown Parking Plan - Information

The Commission discussed the request for proposals for a Downtown Parking Plan as presented by Rob Niewenhuizen.

3) Proposed 2020 Budget Review - Motion Required

Moved: Vic Hamilton

Seconded: Gerald Foreman

THAT: the Commission support the proposed 2020 Parking Budget as presented.

CARRIED UNANIMOUSLY

7. OTHER BUSINESS

8. NEXT MEETING - Tuesday, October 15, 2019

The next meeting of the Downtown Parking Commission will be Tuesday, October 15, 2019. Chairperson will be Chad Eliason.

9. <u>ADJOURNMENT</u>

Moved: Gerald Foreman Seconded: Vic Hamilton

THAT: the Downtown Parking Commission Meeting of September 17, 2019 be

adjourned.

CARRIED UNANIMOUSLY

The meeting adjourned at 8:45 a.m.

Marcel A. Bedard Bylaw Officer

Minutes received as information by Council at their Regular Meeting of

, 2019.

Item 6.4

CITY OF SALMON ARM

Date: October 15, 2019

Moved: Mayor Harrison

Seconded: Councillor Cannon

THAT: the Shuswap Regional Airport Operations Committee Meeting Minutes of September 18, 2019, be received as information.

Vote Record

- Carried Unanimously
- □ Carried
- Defeated
- ☐ Defeated Unanimously Opposed:
 - □ Harrison□ Cannon□ Eliason□ Flynn□ Lavery
 - □ Lavery
 □ Lindgren
 - □ Wallace Richmond

CITY OF SALMON ARM

Minutes of the Shuswap Regional Airport Operations Committee Meeting held at City Hall, 500 – 2 Avenue NE, Room 100 on Wednesday, September 18, 2019 at 3:00 p.m.

PRESENT:

Alan Harrison Mayor, City of Salmon Arm, CHAIR
Terry Rysz Mayor, District of Sicamous

Jeremy Neufeld Rap Attack
Keith Watson Airport Manager
John McDermott Lakeland Ultralights
Doug Newnes Hangar Owner

Darin Gerow City staff, Manager of Roads and Parks
Robert Niewenhuizen City staff, Director of Engineering & Public Works

ABSENT:

Doug Pearce Salmon Arm Flying Club Mark Olson Hangar Owner

GUESTS:

The meeting was called to order at 3:00 p.m.

1. Introductions and Welcome

Mayor Harrison advised the members that Steve Raffel passed away on August 30th, Steve had been a member of the Airport Operations Committee for many years.

2. Approval of Agenda and Additional Items

Moved: T. Rysz Seconded: K. Watson

THAT: the Shuswap Regional Airport Operations Committee Meeting Agenda of

September 18, 2019, be approved as circulated.

CARRIED UNANIMOUSLY

3. Approval of Minutes of June 19, 2019 Shuswap Regional Airport Operations Committee Meeting

Moved: G. Newnes Seconded: K. Watson

THAT: the minutes of the Shuswap Regional Airport Operations Committee

Meeting of June 19, 2019 be approved as circulated.

CARRIED UNANIMOUSLY

Minutes of the Shuswap Regional Airport Operations Committee of September 18, 2019 Page 2

4. Approval of Minutes of June 18, 2019 Shuswap Regional Airport Safety Committee Meeting

Moved: G. Newnes Seconded: K. Watson

THAT: the minutes of the Shuswap Regional Airport Safety Committee Meeting

of June 18, 2019 be approved as circulated.

CARRIED UNANIMOUSLY

5. Old Business/Arising from minutes

None

6. New Business

1) Airport Manager Update

- Fuel sales down, very slow fire season
- Airport catch basin repairs completed by City staff
- AWOS repairs complete, issue with water getting into control box
- Line painting was completed in August
- Fixed wing aircraft crashed at north end of RWY 14 on August 27, 2019
- New fuel system operational, replaced hose on Jet A but still having fuel flow rate issues, currently 109 L/min spec'd @ 135 L/min, Supplier is looking into a solution.

2) 2020 Budget Review

Moved: T. Rysz

Seconded: J. Neufeld

THAT: the Committee support the proposed 2020 Shuswap Regional Airport

Budget as presented.

CARRIED UNANIMOUSLY

3) Airport Appreciation Day 2020

Moved: K. Watson Seconded: T. Rysz

THAT: the Committee support the Airport Appreciation Day on June 28, 2020

and the budget as presented.

CARRIED UNANIMOUSLY

4) Update Airport Emergency Response Plan - Information

- City staff are updating the ERP
- Planning a debrief session on the recent aircraft crash. In discussions with Transport Canada the debrief exercise will satisfy the need for doing a table top and full scale exercise.

Minutes of the Shuswap Regional Airport Operations Committee of September 18, 2019 Page 3

> City Staff and SEP will be contacting the agencies involved and setting a date for the debrief.

NAV Canada - RNAV (GNSS) RWY 32 - Information 5)

- Once the ATC Stamp of approval happens the Airport will have a RNAV designed approach. Tentative date to be implemented is December 5th, 2019.
- 6) Taxiway Charlie - Update
 - The PCO is in the final stages of approval from Transport Canada.
 - City is still in the borrowing process for another 3/4 weeks. Airport will be closed during the construction of the road for runway Taxiway Charlie. This project will be completed by City's Workers with an on-site project Manager; Risk Assessment to be completed prior to project.
- Airport SMS program
 - Discussion on how to proceed with the review of the SMS
 - A budget for this activity has been approved in the 2019 budget and Staff will be in contact with a consultant.
- 7. Other Business &/or Roundtable Updates
 - Transport Canada Safety Board Letter, (received August 16, 2019) -(contaminated critical surfaces)
 - Transport Canada sent out a letter regarding deicing of planes. Keith Watson will prepare a letter informing Transport Canada that the Airport is not equipped with deicing operations as it is a Local Airport and so no action is necessary.
- 8. Next meeting - Wednesday, November 20, 2019
- 9. Adjournment

Moved: G. Newnes

Seconded: T. Rysz

THAT: the Shuswap Regional Airport Operations Committee Meeting of

September 18, 2019 be adjourned.

CARRIED UNANIMOUSLY

The meeting adjourned at

4:10

p.m.

Robert Niewenhuizen, AScT Director of Engineering & Public Works Item 6.5

CITY OF SALMON ARM

Date: October 15, 2019

Moved: Mayor Harrison

Seconded: Councillor Flynn

THAT: the Shuswap Regional Airport (Salmon Arm) Commission Meeting Minutes of September 30, 2019, be received as information.

Vote Record

- □ Carried Unanimously
- Carried
- □ Defeated
- Defeated Unanimously Opposed:
 - □ Harrison
 □ Cannon
 □ Eliason
 □ Flynn
 - □ Lavery
 - □ Lindgren
 □ Wallace Richmond

Shuswap Regional Airport (Salmon Arm) Commission

Minutes of a Meeting of the Shuswap Regional Airport (Salmon Arm) Commission held in Meeting Room 100 of City Hall on September 30, 2019

PRESENT:

Alan Harrison, City of Salmon Arm
Terry Rysz, District of Sicamous
Rhona Martin, CSRD (Area "E")
Tim Auger, Salmon Arm Flying Club
Robert Niewenhuizen, Director of Engineering & Public Works, City of Salmon Arm
Chelsea Van de Cappelle, Chief Financial Officer, City of Salmon Arm

Tracy Tulak, Manager of Financial Services, City of Salmon Arm - Not yet appointed as a Commission Member by the City of Salmon Arm

ABSENT:

Rene Talbot, CSRD (Area "D")
Paul Demenok, CSRD (Area "C")

The meeting was called to order at 3:05 p.m.

1. Selection of Chairperson

Moved: Rhona Martin Seconded: Tim Auger

THAT: Alan Harrison act as Chairperson for the Shuswap Regional

Airport (Salmon Arm) Commission.

CARRIED UNANIMOUSLY

2. Minutes of Meeting - January 22, 2019

Moved: Terry Rysz Seconded: Tim Auger

THAT: The minutes of Shuswap Regional Airport (Salmon Arm)

Commission Meeting of January 22, 2019, be approved.

CARRIED UNANIMOUSLY

3. 2020 Budget

Robert Niewenhuizen, Director of Engineering & Public Works and Chelsea Van de Cappelle, Chief Financial Officer explained the proposed 2020 Operating Budget. Robert Niewenhuizen, Director of Engineering & Public Works reviewed the air appreciation day projected expenditures and funding mechanism, major maintenance plans, assessments and studies, etc.

Moved: Terry Rysz Seconded: Rhona Martin

THAT: The 2020 Budget be accepted as presented.

CARRIED UNANIMOUSLY

4. Financial Reserves

The status of the financial reserve accounts were reviewed and discussed.

5. Any Other Business

Robert Niewenhuizen, Director of Engineering & Public Works briefly reviewed the City's unsuccessful 2019 BC Air Access Grant Application for the Runway Paving Project and provided an update on the Taxiway Way Charlie Project.

6. Adjournment

Moved: Terry Rysz Seconded: Tim Auger

THAT: The meeting of the Shuswap Regional Airport (Salmon Arm)

Commission of September 30, 2019 be adjourned.

The meeting adjourned at 3.27 p.m.

Received as information by Council on the 15th day of October, 2019

CARRIED UNANIMOUSLY

Alan Harrison Chairperson THIS PAGE INTENTIONALLY LEFT BLANK

Item 6.6

CITY OF SALMON ARM

Date: October 15, 2019

Moved: Councillor Wallace Richmond

Seconded: Councillor Cannon

THAT: the Social Impact Advisory Committee Meeting Minutes of September 20, 2019, be received as information.

Vote Record □ Carried Unanimously Carried Defeated □ Defeated Unanimously Opposed: Harrison Cannon Eliason Flynn Lavery Lindgren

Wallace Richmond

CITY OF SALMON ARM

Minutes of the Social Impact Advisory Committee meeting held in Room 101 of City Hall, 500 – 2 Avenue NE, Salmon Arm, BC, on Friday, September 20, 2019, at 8:00 a.m.

PRESENT:

Councillor Louise Wallace Richmond City of Salmon Arm, Chair

Dawn Dunlop Canadian Mental Health Association

Patricia Thurston Shuswap Family Centre

Colleen Making Shuswap Area Family Emergency (SAFE) Society

Kim Sinclair Aspiral Youth Partners
Erin Jackson City of Salmon Arm, Recorder

ABSENT:

Okanagan College

Jo-Anne Crawford Shuswap Association for Community Living (SACL)

Neal Green Interior Health Association- Mental Health

June StewartShuswap Children's AssociationAdrienne MunroShuswap Immigrant Services Society

Kristy Woodcock Okanagan Regional Library

GUEST:

Gudrun Malmqvist Shuswap Family Centre

The meeting was called to order at 8:00 a.m.

- 1. Introductions
- 2. Presentations
- 3. Approval of Agenda and Additional Items

Moved: Kim Sinclair

Seconded: Patricia Thurston

THAT: the Social Impact Advisory Committee Meeting Agenda of September 20,

2019, be approved as circulated.

CARRIED UNANIMOUSLY

4. Approval of Minutes of July 12, 2019 Social Impact Advisory Committee Meeting

Moved: Patricia Thurston Seconded: Colleen Making

THAT: the minutes of the Social Impact Advisory Committee Meeting of July 12, 2019

be approved as circulated.

CARRIED UNANIMOUSLY

5. Old Business/Arising from minutes

Social Development Services - Potential Role of the City - Presentation discussion Councillor Wallace Richmond discussed the budget referral timing. There will be a presentation by members of SIAC at the Development and Planning Services Committee Meeting on October 7, 2019. The presentation will focus on the importance of the role local government can take in social planning and social development in the community.

Moved: Kim Sinclair

Seconded: Patricia Thurston

THAT: the Social Impact Advisory Committee present to Council at a Development and Planning Services Committee Meeting with a request to establish a reserve to study social development and planning needs in Salmon Arm.

CARRIED UNANIMOUSLY

Councillor Wallace Richmond provided the Committee with an overview of discussions at UBCM regarding the possibility of a pilot project.

6. New Business

1) Medical Garbage – Requests for free second bag for medical garbage
The Committee discussed providing members of the community with garbage tags
for additional garbage related to medical conditions and the privacy impact of
collecting information from applicants. Interior Health will be consulted regarding
privacy issues and public health concerns.

Dawn Dunlop left the meeting at 8:53 a.m.

BC Provincial Bus Passes - Update
 Councillor Wallace Richmond reviewed the information received from BC Transit to apply for the provincial pass program.

- 7. Other Business &/or Roundtable Updates
- 8. Next meeting ~ October 18, 2019
- 9. Adjournment

Moved: Patricia Thurston Seconded: Colleen Making

THAT: the Social Impact Advisory Committee Meeting of September 20, 2019 be

adjourned.

CARRIED UNANIMOUSLY

The meeting adjourned at 8:56 a.m.

Councillor Louise Wallace Richmond, Chair

Minutes received as information by Council at their Regular Meeting of

, 2019.

Item 6.7

CITY OF SALMON ARM

Date: October 15, 2019

Moved: Councillor Cannon

Seconded: Councillor Flynn

THAT: the Community Heritage Commission Meeting Minutes of September 20, 2019, be received as information.

Vote Record

- Carried Unanimously
- □ Carried
- □ Defeated
- Defeated Unanimously Opposed:
 - □ Harrison
 □ Cannon
 - Carrion
 - □ Eliason
 - □ Flynn
 - □ Lavery
 - □ Lindgren
 □ Wallace Richmond

CITY OF SALMON ARM

Minutes of the Community Heritage Commission Meeting held in Room 100 of City Hall, 500 – 2 Avenue NE, Salmon Arm, BC, on Friday, September 20, 2019 at 2:00 p.m.

PRESENT:

Councillor Debbie Cannon, Chair
Pat Kassa, R.J. Haney Heritage & Museum
Deborah Chapman, R.J. Haney Heritage & Museum - Arrived at 2:08 p.m.
Mary Landers
Linda Painchaud
Denise Ackerman, City of Salmon Arm Planner, Recorder

ABSENT:

Cindy Malinowski, R.J. Haney Heritage & Museum Maureen Schaffer

GUESTS:

The meeting was called to order at 2:00 p.m.

- 1. Introductions
- 2. Presentations
- 3. Approval / changes / additions to Agenda

Moved: Mary Landers Seconded: Linda Painchaud

THAT: the Community Heritage Commission Meeting Agenda of September 20,

2019, be approved as circulated.

CARRIED UNANIMOUSLY

4. Approval of Minutes of June 21, 2019, Community Heritage Commission Meeting

Moved: Pat Kassa

Seconded: Linda Painchaud

THAT: the minutes of the Community Heritage Commission Meeting of June 21,

2019 be approved.

CARRIED UNANIMOUSLY

5. Old Business / Arising from minutes

a) Heritage Meeting Schedule

Meeting on Fridays do not work for some members and it was discussed if meeting on another day would be possible. Members will consider this and the date of the October meeting is to be determined.

b) Heritage Inventory

Pat & Linda met a few times over the summer and made progress on the inventory.

c) Residential Plaques

Mary Landers submitted some pictures of plaques in other communities. Members discussed that due to the cost of installation and maintenance of plaques, an App would be the better option. Councillor Cannon will follow-up with the Economic Development Society and the Innovation Centre regarding creating an App for this.

d) Heritage Week

Councillor Cannon has discussed with Lana Fitt, from the Economic Development Society (EDS) about creating an interactive map for Heritage Week. Lana Fitt is going to coordinate this project with the Innovation Centre. Councillor Cannon will follow-up with EDS.

Mary Landers, Deborah Chapman and Cindy Malinowski (Heritage Conservation Committee) decided that Heritage Conservation Awards will be presented at Heritage Week. Recipients are to be provided a framed certificate with the Salmon Arm Word Mark. The number of recipients will be 3 - 5. Denise Ackerman will inquire with the Administration Department about the materials and cost for similar framed certificates.

6. New Business

a) Community Heritage Commission 2020 Budget

The 2019 budget was reviewed. Denise Ackerman will request a copy of expenses. Pat Kassa brought up that funds generated from a previous Heritage Tea & Tour were to be held in an account; Denise Ackerman will inquire with the finance department and Pat Kassa will look for correspondence of this.

7. Other Business &/or Roundtable Updates

- a) Action Log Update
- 8. Next meeting To Be Determined (scheduled date: October 18, 2019)

Minutes of the Community Her	itage Commission	of Friday,	September 20, 2019
------------------------------	------------------	------------	--------------------

9. Adjournment Moved: Pat Kassa Seconded: Deborah Cha	ın
THAT: The meeting be a	ırned at 3:19 p.m.
	Debbie Cannon, Chai
Received for information by Cou	l on the day of , 2019

Item 7.1

CITY OF SALMON ARM

Date: October 15, 2019

Board in Brief - September, 2019

Vote Record

- □ Carried Unanimously
- Carried
- Defeated
- Defeated Unanimously Opposed:
 - □ Harrison
 □ Cannon
 □ Fliason
 - □ Eliason
 □ Flynn
 - □ Lavery
 - □ Lavery
 □ Lindgren
 - □ Wallace Richmond

From: Sent:

To:


Columbia Shuswap Regional District < communications@csrd.bc.ca>

Thursday, September 26, 2019 1:15 PM

Caylee Simmons

Subject:

#YourCSRD - September 2019



#YourCSRD - September 2019

September 2019

Web version

Highlights from the Regular Board Meeting

Delegations

Caribou Recovery Program

Tami Kendall, Ministry of Forests, Lands, Natural Resource Operations and Rural Development spoke to the Board about the Caribou Recovery Program and the Provincial Consultation Process. Plans in the Revelstoke and Sicamous Area are being fast-tracked and will include consultation with affected communities. An engagement meeting on this issue will be scheduled with the CSRD Board at a later date.



Correspondence

Correspondence from Ministry of Municipal Affairs and Housing

The Board was congratulated on behalf of UBCM Green Communities Committee for achieving the goal of corporate carbon neutrality for the 2018 reporting year. **View letter**. **View press release**.

<u>Correspondence from Letter from Ministry of Forests, Lands, and Natural Resource Operations re Francophone Historic Places</u>

The Board was informed of the results of the Francophone Historic Places Project, which includes the Salmon Valley. **View Letter**.

Correspondence from District of Sicamous - Sicamous Recycling Depot Location

The Board received a letter from Terry Rysz, Mayor, District of Sicamous, regarding the CSRD Sicamous Recycling Depot relocation. **View letter**.

Correspondence from BC Association of Abattoirs and BC Meats

The Board received a letter Nova Woodbury, Executive Director requesting Board support for licensed and inspected Class B abattoirs. **View letter.**

Reports

Shuswap Tourism Advisory Committee Meeting Minutes

After some discussion regarding the creation of a sub-committee and other recommendations, the Board received the minutes for information. **View Minutes**.

Business General

CSRD Policy F-34 Reserve Fund Policy

The Board endorsed Policy No. F-34 "Reserve Fund Policy" and approve its inclusion into the CSRD Policy manual. **View Report.**

Annual Financial Statement Audit Services - Contract Extension

The Board approved a five-year agreement with BDO Canada LLP for the provision of annual financial statement audit services for fiscal year ends 2020 to 2024 at a cost of \$106,053. **View Report.**

Municipal Directors' Committee

Community Works Fund Supplement Allocation

After the Board defeated two different motions regarding how to manage \$926,691 allocated in 2019 by the federal government as a one-time, top-up to the Community Works Funds, the matter will be referred back for further discussion at the Electoral Area Directors meeting and the newly formed Municipal Directors' Committee. **View Report**.

Grant-in-Aid Requests

The Board approved allocations from the 2019 electoral grants-in-aid. View Report.

Electoral Area A: Commercial Bottled Water Policy

The Board support the creation of a policy for Area A that does not support the extraction fresh water resources for the purposes of commercial bottled water sales. **View Press Release.**

Electoral Area A: Feasibility Fund - Nicholson Community Water

The Board approved \$25,000 to conduct a feasibility study to determine if sufficient community support exists to establish a new service to implement a community water system in the community of Nicholson. **View Report.**

<u>Electoral Area C: Foreshore Tenure Application – Shannon Beach</u>

The Board authorized staff to proceed with acquiring a Crown Land Tenure from the Province of BC at Shannon Beach for a public swim area and swim platform. **View Report**.

<u>Electoral Area C: Sole Source Contract Award, Sorrento-Blind Bay Incorporation Study</u>

The Board agreed to enter into an agreement with Neilson Strategies Inc. for the provision of contract services for the Sorrento-Blind Bay Incorporation Study at a cost of \$118,500. **View Report. View Press Release.**

Area D Community Works Funds - Falkland Curling Club

The Board approved up to \$12,478 plus applicable taxes from the Area D Community Works Fund for floor replacement and hot water tank replacement at the Falkland Curling Club. **View Report.**

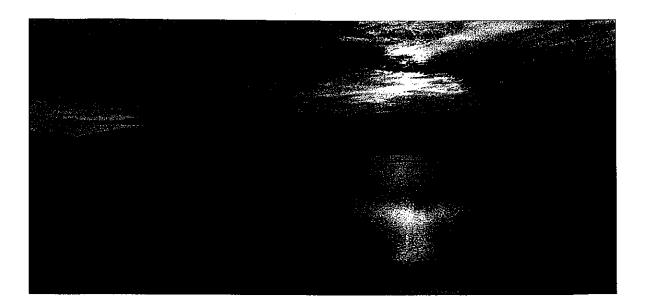
Blind Bay Street Lighting Local Service Area Amendment Bylaw No. 5804, 2019 Following approval from the Inspector of Municipalities, the Board agreed to adopt the Blind Bay Street Lighting Local Service Area Amendment Bylaw No. 5804, which enlarges the area served by street lighting. View Bylaw.

Electoral Area C & F: North & South Shuswap Community Arts Recreation and Culture Programs Financial Contribution Service Bylaw No. 5798, 2019 Alternative Approval Process Results

The Board received the results of the Alternative Approval Process, noting that elector approval had not be obtained and made a motion to take no further action at this time. **View Report. View Press Release**.

Newsome Creek - Request for letter

letter to Minister of Public Safety and Solicitor General Mike Farnsworth thanking him for meeting with CSRD officials and advocating for federal funding for mitigation works at Newsome Creek. The letter also requested a progress update on the situation which could then be shared with residents.



LAND USE MATTERS

Development Permits (DP's) & Development Variance Permits (DVP's)

Electoral Area C: Development Variance Permit No. 641-37 (688490 BC Ltd.)

The owners of the property located at 3453 Ford Road in Tappen applied to subdivide a 2 ha parcel from the 18.27 ha parent parcel. The owners want to waive the requirement to provide an independent on-site water system on the remainder parcel, as it is currently operated as a gravel pit and there are no immediate plans for any residential uses. The Board approved the issuance of the permit pending the registration of a Section 219 covenant on title that will not permit further subdivision unless the requirements of Subdivision Servicing Bylaw No. 641 are met. **View Report.**

Electoral Area D: Development Variance Permit No. 2500-19 (Parton-Simpson)

The subject property is located at 2908 Wetaskiwin Road in Falkland. The property owners are in the process of completing a Section 514 subdivision application to provide a residence for a family member. One of the conditions of subdivision approval is issuance of a development variance permit to address the setbacks of the existing farm buildings with respect to the proposed new lot boundaries. The Board approved issuance of the DVP. **View Report**.

Electoral Area F: Development Variance Permit No. 825-29 (Lyder)

The property is located at 4207 Ashe Road in Scotch Creek and currently contains a single-family dwelling. The property owners want to construct a new garage and the

Zoning, OCP and Land Use Amendments

Electoral Area B: Electoral Area B Official Community Plan Amendment (Illecillewaet Development Inc.) Bylaw No. 850-12 and Electoral Area B Zoning Bylaw Amendment (Illecillewaet Development Inc.) 851-15

Illecillewaet Development Inc. is applying for an amendment to the Electoral Area B Official Community Plan Bylaw and Zoning Bylaw to incorporate proposed expansions of the Revelstoke Adventure Park, located east of Revelstoke at Greely, south of the Trans-Canada Highway. The Board gave third reading to the application and are sending the amendments to the Ministry of Transportation and Infrastructure for statutory approval prior to adoption. **View Report.**

<u>Electoral Area D: Salmon Valley Land Use Amendment (Tereposky-MacDonald)</u> <u>Bylaw No. 2561</u>

The applicant wants to amend the zone and designation for the property located at 2950 Wetaskiwin Road in Falkland from R – Rural to RH – Rural Holdings. The applicant wants to be able to apply to subdivide the property into two parcels and build a new home for themselves on the proposed remainder lot. The Board approved third reading. The amendments will be sent to the Ministry of Transportation and Infrastructure for statutory approval prior to adoption. **View Report.**

<u>Electoral Area D: Salmon Valley Land Use Amendment (674816 BC Ltd.) Bylaw</u> No. 2558

The applicant would like to redesignate and rezone a portion of the property located on Highway 97 in Falkland from C -Commercial to RS - Residential and subdivide it into four lots. Two lots would be designated residential and two commercial. The Board approved third reading. The amendments will be sent to the Ministry of Transportation and Infrastructure for statutory approval prior to adoption. **View Report.**

Electoral Area F: Parcel Coverage Bylaw Amendments

Development Services staff is proposing amendments to all three zoning bylaws in Electoral Area F to increase the parcel coverage regulation from 25% to 30% in specific residential zones that affect waterfront properties along Shuswap Lake and the upland parcels with the same zoning. The Board gave first reading and directed staff to refer the bylaw to applicable agencies and First Nations. **View Report.**

In Camera Releases

Appointments to Electoral Area Parks Advisory Committees

The Board approved the appointment of the following people to the Electoral Area C Parks Advisory Committee:

Patrick Frank

Nicholas Naida.


Golden/Area A - Aquatic Feasibility Study - Consultant Contract Award.

The Board approved adding \$40,000 to the Regional Feasibility Study Fund, bringing the fund's total balance to \$120,000. This fund is for the provision of consulting services and expenses in the development of a feasibility study for a new aquatic

to enter into an agreement with HCMA Architecture + Design for \$65,820, plus a \$35,000 contingency to provide consulting services in the development of a feasibility study for the proposed aquatic centre.

NEXT BOARD MEETING

The Regular CSRD Board Meeting will be held Thursday, October 17, 2019 at 9:30 AM at the CSRD Boardroom, 555 Harbourfront Drive NE, Salmon Arm.



THIS PAGE INTENTIONALLY LEFT BLANK

Item 8.1

CITY OF SALMON ARM

Date: October 15, 2019

Moved: Councillor

Seconded: Councillor

THAT: Council approve the 2020 Council Meeting Schedule and the 2020 Development and Planning Services Committee Meeting Schedule, as attached to the staff report dated October 10, 2019

Vote Record

- □ Carried Unanimously
- □ Carried
- □ Defeated
- □ Defeated Unanimously Opposed:
 - □ Harrison
 - Cannon
 - Eliason
 - □ Flynn
 - □ Lavery
 - □ Lindgren
 - Wallace Richmond

CITY OF SALMONARM

TO:

Mayor Harrison & Members of Council

DATE:

October 10, 2019

FROM:

Erin Jackson, Director of Corporate Services

PERPARED BY:

Caylee Simmons, Executive Assistant

SUBJECT:

2020 Council Meeting and Development and Planning Services Committee

Meeting Schedule

Recommendation:

THAT: Council approve the 2020 Council Meeting Schedule and the 2020 Development and Planning Services Committee Meeting Schedule, as attached to the staff report dated October 10, 2019.

Background:

Attached, for Council's endorsement, is the proposed Council Meeting Schedule and the Development and Planning Services Committee Meeting Schedule for 2020.

Some dates worthy of note are:

- > 2020 SILGA Convention April 28 May 1, 2020, Vernon, BC
- 2020 FCM Convention June 2 7, 2020, Toronto, ON
- ➤ 2020 UBCM Convention September 21 25, 2020 Victoria, BC
- City Hall will be closed from Friday, December 25, 2020, to Friday, January 1, 2021, inclusive. City Hall will re-open Monday, January 4, 2021.

Erin ackson

Director of Corporate Services



S	M	T	W	T	F	S
			t	2	3	4
5	6	7	8	9	10	11
12	13	14	15	16	17	18
19	200	21	22	23	24	25
26	27	28	29	30	31	

	April								
S	M	Т	W	T	F	S			
			1	2	3	4			
5	6	7	8	9	10	11			
12	13	14	15	16	17	18			
19	20	21	22	23	24	25			
26	27	28	29	30					

			July			
S	s M	T	W	Т	F	S
			1	2	3	4
5	6	7	8	9	10	11
12	13	14	15	16	17	18
19	20	21	22	23	24	25
26	27	28	29	30	31	

October								
S	M	T	W	T	F	S		
				1	2	3		
4	5	6	7	8	9	10		
11	12	13	14	15	16	17		
18	19	20	21	22	23	24		
25	26	27	28	29	30	31		

February							
S	F	T	W	T	M	S	
1							
8	7	6	5	4	3	2	
15	14	13	12	11	10	9	
22	21	20	19	18	17	16	
29	28	27	26	25	24	23	

	May								
S	М	Т	W	T	F	S			
					1	2			
3	4	5	6	7	8	9			
10	11	12	13	14	15	16			
17	18	19	20	21	22	23			
24	25	26	27	28	29	30			
31									

112		A	ugust			
S	M	Т	W	Т	F	S
						1
2	3	4	5	6	7	8
9	10	11	12	13	14	15
16	17	18	19	20	21	22
23	24	25	26	27	28	29
30	31	10				

November								
S	M	Т	W	Т	F	S		
1	2	3	4	5	6	7		
8	9	10	11	12	13	14		
15	16	17	18	19	20	21		
22	23	24	25	26	27	28		
29	30							

March							
S	M	Т	W	Т	F	S	
1	2	3	4	5	6	7	
8	9	10	11	12	13	14	
15	115	17	18	19	20	21	
22	23	24	25	26	27	28	
29	30	31					

June							
S	M	Т	W	T	F	S	
	. 1	2	3	4	5	6	
7	8	9	10	11	12	13	
14	W15	16	17	18	19	20	
21	22	23	24	25	26	27	
28	29	30					

		Sep	temb	er		
S	M	Т	W	Т	F	S
		1	2	3	4	5
6	7	8	9	10	11	12
13	14	15	16	17	18	19
20	21	22	23	24	25	26
27	28	29	30			

S	M	Т	W	Т	F	S
		1	2	3	4	5
6	7	8	9	10	11	12
13	14	15	16	17	18	19
20	21	22	23	24	25	26
27	28	29	30	31	Lan 1	

Development and Planning Services Committee Meetings (8:00 a.m.)

SILGA Convention

Christmas Office Closure (inclusive)

Regular Council Meetings (2:30 p.m.)

FCM Convention

Statutory Holidays



2019 MEETINGS & STATUTORY HOLIDAYS

JANU	ARY	•
1		New Years Day Statutory Holiday - Office Closed
6	8:00 a.m.	Development & Planning Services Committee
13	2:30 p.m.	Regular Council Meeting
20	8:00 a.m.	Development & Planning Services Committee
27	2:30 p.m.	Regular Council Meeting
FEBRU	UARY	
3	8:00 a.m.	Development & Planning Services Committee
10	2:30 p.m.	Regular Council Meeting
17	-	Family Day - Office Closed
18	8:00 a.m.	Development & Planning Services Committee
24	2:30 p.m.	Regular Council Meeting
MAR	СН	
2	8:00 a.m.	Development & Planning Services Committee
9	2:30 p.m.	Regular Council Meeting
16	8:00 a.m.	Development & Planning Services Committee
23	2:30 p.m.	Regular Council Meeting
APRII	L	
6	8:00 a.m.	Development & Planning Services Committee
10		Good Friday - Office Closed
13		Easter Monday - Office Closed
14	2:30 p.m.	Regular Council Meeting
20	8:00 a.m.	Development & Planning Services Committee
27	2:30 p.m.	Regular Council Meeting
MAY		
4	8:00 a.m.	Development & Planning Services Committee
11	2:30 p.m.	Regular Council Meeting
18		Victoria Day - Office Closed
19	8:00 a.m.	Development & Planning Services Committee
25	2:30 p.m.	Regular Council Meeting
JUNE		
1	8:00 a.m.	Development & Planning Services Committee
8	2:30 p.m.	Regular Council Meeting
15	8:00 a.m.	Development & Planning Services Committee
22	2:30 p.m.	Regular Council Meeting

JULY		
1		Canada Day Statutory Holiday - Office closed
6	8:00 a.m.	Development & Planning Services Committee
13	2:30 p.m.	Regular Council Meeting
20	8:00 a.m.	Development & Planning Services Committee
27	2:30 p.m.	Regular Council Meeting
AUG	IIST	
3	001	BC Day - Office Closed
4	8:00 a.m.	Development & Planning Services Committee
10		Regular Council Meeting
17	-	Development & Planning Services Committee
24	2:30 p.m.	Regular Council Meeting
	EMBER	
7	0.00	Labour Day - Office Closed
8	8:00 a.m.	Development & Planning Services Committee
14	2:30 p.m.	Regular Council Meeting
OCTO	OBER	
5	8:00 a.m.	Development & Planning Services Committee
12		Thanksgiving Day - Office Closed
13	2:30 p.m.	Regular Council Meeting
19	8:00 a.m.	Development & Planning Services Committee
26	2:30 p.m.	Regular Council Meeting
NOV	EMBER	
2	8:00 a.m.	Development & Planning Services Committee
9	2:30 p.m.	Regular Council Meeting
11	1	Remembrance Day Statutory Holiday - Office Closed
16	8:00 a.m.	Development & Planning Services Committee
23	2:30 p.m.	Regular Council Meeting
DEC	EMBER	
7	8:00 a.m.	Development & Planning Services Committee
7 14	2:30 p.m.	Regular Council Meeting
1.7	2.00 P.III.	resum comen memis

2019 CONVENTIONS

SILGA Convention – April 28 – May 1, 2020, Vernon, BC FCM Convention – June 2 - 7, 2020, Toronto, ON UBCM Convention – September 21 – 25, 2020 – Victoria, BC

December 25, 2020, to January 1, 2021, inclusive - Christmas Office Closure City Hall will re-open Monday, January 4, 2020. THIS PAGE INTENTIONALLY LEFT BLANK

Item 8.2

CITY OF SALMON ARM

Date: October 15, 2019

Moved: Councillor

Seconded: Councillor

THAT: the following individuals be appointed as the City of Salmon Arm representatives to the Shuswap Regional Airport Commission for a two (2) year term expiring December 31, 2021:

- Mayor Alan Harrison, City of Salmon Arm;
- Chelsea Van de Cappelle, Chief Financial Officer;
- Robert Niewenhuizen, Director of Engineering and Public Works; and
- Tim Auger, Salmon Arm Flying Club;

AND THAT: the following individuals be appointed as the Columbia Shuswap Regional District representatives to the Shuswap Regional Airport Commission for a term ending December 31, 2020:

- Terry Rysz, District of Sicamous;
- Paul Demenok, CSRD Area C;
- Rene Talbot, CSRD Area D; and
- Rhona Martin, CSRD Area E.

Vote Record

- Carried Unanimously
- Carried
- Defeated
- □ Defeated Unanimously

Opposed:

- Harrison
- Cannon
- Eliason
- Flynn
- Lavery
- Lindgren
- Wallace Richmond

SALMONARM

TO:

His Worship Mayor Harrison and Members of Council

DATE:

October 5, 2019

SUBJECT:

Shuswap Regional Airport Commission Appointments

Recommendation:

THAT: the following individuals be appointed as the City of Salmon Arm representatives to the Shuswap Regional Airport Commission for a two (2) year term expiring December 31, 2021:

- Mayor Alan Harrison, City of Salmon Arm;
- Chelsea Van de Cappelle, Chief Financial Officer;
- Robert Niewenhuizen, Director of Engineering and Public Works; and
- Tim Auger, Salmon Arm Flying Club.

AND THAT: the following individuals be appointed as the Columbia Shuswap Regional District representatives to the Shuswap Regional Airport Commission for a term ending December 31, 2020:

- · Terry Rysz, District of Sicamous;
- Paul Demenok, CSRD Area C;
- Rene Talbot, CSRD Area D; and
- Rhona Martin, CSRD Area E.

Background:

Pursuant to the City of Salmon Arm Shuswap Regional Airport Commission Establishment Bylaw No. 2152, Council must appoint all members to the Shuswap Regional Airport Commission (Airport Commission) by resolution. The bylaw specifies that all appointments, except those to fill interim vacancies, shall be for a two (2) year term based on the calendar year, however, the first term of Council appointees shall be one (1) year. As this will be the second term of Council appointees, the appointment shall be for a two (2) year period. The Salmon Arm Flying Club, which can be included in

either the City of Salmon Arm (City) or the Columbia Shuswap Regional District (CSRD) nominations, has designated their President Tim Auger, as representative.

The above noted individuals, who were appointed by the CSRD Board as representatives to the Shuswap Regional Airport Commission, will continue to serve until their two (2) year term expires on December 31, 2020, unless otherwise determined by Council or the Board.

Respectfully submitted,

Erin Jackson

Director of Corporate Services

THIS PAGE INTENTIONALLY LEFT BLANK

Item 8.3

CITY OF SALMON ARM

Date: October 15, 2019

Moved: Councillor

Seconded: Councillor

THAT: the 2019 Budget contained in the 2019 to 2023 Financial Plan be amended to reflect funding required to construct a Flusher Truck Building Addition in the amount of \$25,000.00, funded from the Public Works Machinery and Equipment Storage Building Reserve.

Vote Record

- □ Carried Unanimously
- □ Carried
- □ Defeated
- Defeated Unanimously Opposed:
 - □ Harrison
 □ Cannon
 □ Eliason
 - □ Flynn
 - □ Lavery
 - □ Lindgren
 - □ Wallace Richmond



File: 2019-58

TO:

His Worship Mayor Harrison and Members of Council

FROM:

Robert Niewenhuizen, Director of Engineering and Public Works

PREPARED BY:

Tim Perepolkin, Capital Works Supervisor

DATE:

Sept 18, 2019

SUBJECT:

FLUSHER TRUCK - STORAGE BUILDING ADDITION

BUDGET AMENDMET - REALLOCATION

STAFF RECOMMENDATION

THAT:

The 2019 Budget contained in the 2019 to 2023 Financial Plan be amended to reflect funding required to construct a Flusher Truck Building Addition in the amount of \$25,000.00, funded from the Public Works Machinery and Equipment Storage Building Reserve.

BACKGROUND

As part of the City's Equipment Replacement Program, a new flusher truck was purchased this year to replace the existing aging unit that was due for replacement. The flusher truck is a very important piece of equipment primarily used for sanitary/storm main flushing, catch basin cleaning and excavations. Because the truck is used all year round it has a designated heated building at the Public Works Yard where it is stored in the cold months of the year. Unfortunately, the new truck is slightly larger (longer) than the old and the existing building will require and extension to facilitate the extra length. The reserve fund was established for the future construction of a large indoor storage facilities for our public works equipment. The estimated balance of this reserve fund will be \$116,611.50 by year's end.

STAFF COMMENTS

Staff reviewed all possible options for storing the new flusher truck through the cold months of the year and the most feasible, least expensive option would be to construct an extension on the existing building. Staff have prepared construction estimate, utilizing own sources and have determined a budget of \$25,000 would be required.

Respectfully submitted,

Robert Niewenhuizen, AScT

Director of Engineering and Public Works

Item 8.4

CITY OF SALMON ARM

Date: October 15, 2019

Moved: Councillor

Seconded: Councillor

THAT: the 2020 Airport Appreciation Day be scheduled for June 28, 2020;

AND THAT: a budget of \$19,575.00 be allocated from the Airport Marketing and Promotion Reserve; with 75% of the gate revenue going to the Salmon Arm Flying Club and 25% to the City to mitigate the expense, subject to the City procuring adequate liability insurance.

Vote Record

- Carried Unanimously
- Carried
- Defeated
- Defeated Unanimously Opposed:
 - Harrison
 - Cannon
 - □ Eliason
 - □ Flynn
 - Lavery
 - Lindgren
 - □ Wallace Richmond



File: 8400-Airport

TO:

Her Worship the Mayor Harrison and Members of Council

FROM:

Robert Niewenhuizen, Director of Engineering and Public Works

DATE:

September 10, 2019

SUBJECT:

Airport Appreciation Day - Sunday June 28, 2020

RECOMMENDATION:

That:

The 2020 Airport Appreciation Day be scheduled for June 28, 2020

And That: A budget of \$19,575.00 be allocated from the Airport Marketing and Promotion Reserve; with 75% of the gate revenue going to the Salmon Arm Flying Club and 25% to the City to mitigate the expense, subject to the provision of adequate liability insurance.

BACKGROUND:

The Salmon Arm Flying Clubs holds a biannual Airport Appreciation Day at Shuswap Regional Airport to showcase the Airport facilities and services in addition to putting on an air show and static display of various aircraft. This event is held in conjunction with the Shuswap Emergency program with representation from Salmon Arm Fire Department, BC Ambulance Service, RCMP, and various other emergency responders.

The Airport Operations Committee reviewed the budget request from the Shuswap Flying Club on September 18 2019 and unanimously supported the request as part of the 2020 Operation and Capital budget review. A budget request of \$19,575.00 was put forward by the Flying Club to organize and host the event. The Salmon Arm Flying Club would retain 75% of the gate receipts and the remaining 25% would be payable to the City of Salmon Arm.

Respectfully submitted,

Robert Niewenhuizen

Director of Engineering and Public Works

Encl.

Salmon Arm Flying Club letter dated August 29, 2019



Salmon Arm Flying Club 4300B – 20th Ave. S.E. Salmon Arm, BC V1E 1X9

29 August 2019

Mr. Rob Niewenhuizen
Director of Engineering and Public Works
City of Salmon Arm, Box 40
500-2nd Ave NE
Salmon Arm BC V1E 4N2

Dear Mr. Niewenhuizen

AIRPORT APPRECIATION DAY 2020

The Salmon Arm Flying Club is in the early stages of planning for an Airport Appreciation Day (AAD) to be held on Sunday, 28 June 2020.

We are hereby submitting a request for approval and support to host the event by allocating funding to cover anticipated expenses from the Airport Promotional reserve. As well, it is expected that the City of Salmon Arm will cover the additional liability insurance costs. As in the past, the city will receive 25% of the gate receipts and the return of any unused funding.

Although not yet confirmed, the AAD is expected to be held in partnership with the Salmon Arm Fire Department and Shuswap Emergency Preparedness. Their displays and participation in 2018 were responsible in making the event a huge success. Our budget estimate is larger for 2020 as it is expected that costs for air show performers as well as all other costs will go up considerably.

It is hoped that our attached budget proposal, in the amount of \$19,575 be given favourable consideration. Should you require additional information, do not hesitate to contact the undersigned at any time.

Sincerely,

T.P. (Tim) Auger President

250**-**833-5880

Email: tpauger@shaw.ca

AIRPORT APPRECIATION DAY 2020 Budget

AIR EVENT		<u>Budget</u>	
Airshow Performers	\$	8,900.00	
Fuel for all aircraft	\$	3,000.00	
Smoke Oil for all aircraft	\$	500.00	
Accommodation	\$	600.00	
Rental Car Used Club Courtesy Car	\$	300.00	
ADVERTISING - PR			
Radio	\$	500.00	
Posters & Programs	\$	1,200.00	
Transportation of Bleachers	\$	200.00	
Newspaper	\$	200.00	
Videographer	\$	500.00	
SECURITY AND CONTINGENCY			
T-Shirts, Hats, Security Ident, etc.	\$	1,050.00	
MISCELLANEOUS			
Portable Toilets	\$	850.00	
PA System	\$	175.00	
Transport Canada Fee - Special Flight Operations	\$	50.00	
Garbage Bags, Cleaning Supplies, Flagging Tape, etc	\$	150.00	
Tent Rental (Included an extension to the main tent)	\$	1,400.00	
Totals	\$	19,575.00	

Item 8.5

CITY OF SALMON ARM

Date: October 15, 2019

Moved: Councillor

Seconded: Councillor

THAT: Council award Riverside Energy Systems the Photovoltaic Project at the Salmon Arm Arts Centre located at 70 Hudson Avenue NE in the amount of \$32,789.00 plus applicable taxes;

AND THAT: the 2019 Budget contained in the 2019 - 2023 Financial Plan Bylaw be amended to reflect additional funding for the Photovoltaic Project in the amount of \$2,800.00 funded from the Climate Action Reserve;

AND THAT: Council approve the installation of the proposed solar array, as shown in the quotation from Riverside Energy Solutions dated September 13, 2019, on the designated heritage building located at 70 Hudson Avenue NE, subject to the Community Heritage Commission approval and completion of a Structural Review.

Vote Record

- Carried Unanimously
- Carried
- Defeated
- □ Defeated Unanimously Opposed:
 - HarrisonCannonEliason
 - □ Eliason
 □ Flynn
 - Lavery
 - Lindgren
 - Wallace Richmond

SALMONARM SALMONARM

TO:

His Worship Mayor Harrison and Council

DATE:

October 4, 2019

FROM:

Carl Bannister, Chief Administrative Officer

PERPARED BY:

Caylee Simmons, Executive Assistant

SUBJECT:

Photovoltaic Project Proposal - Salmon Arm Arts Centre 70 Hudson

Avenue NE

Motion for Consideration:

THAT: Council award Riverside Energy Systems the Photovoltaic Project at the Salmon Arm Arts Centre located at 70 Hudson Avenue NE in the amount of \$32,789.00 plus applicable taxes;

AND THAT: the 2019 Budget contained in the 2019 – 2023 Financial Plan Bylaw be amended to reflect additional funding for the Photovoltaic Project in the amount of \$2,800.00 funded from the Climate Action Reserve;

AND THAT: Council approve the installation of the proposed solar array, as shown in the quotation from Riverside Energy Solutions dated September 13, 2019, on the designated heritage building located at 70 Hudson Avenue NE, subject to the Community Heritage Commission approval and completion of a Structural Review.

Background:

In January 2019, Council approved \$5,000.00 from the Climate Action Reserve to fund a Solar Feasibility Study on three municipally owned buildings: Salmon Arm Arts Centre (70 Hudson Avenue NE), City Hall (500 2 Avenue NE), and Fire Hall #3 (141 Ross Street NE).

Seven proposals were received with Riverside Energy Solutions being awarded the project. The feasibility study was presented to Council in July 2019. In August 2019, Council directed staff to proceed with Request for Quotation for a Solar Photovoltaic System at the Salmon Arm Arts Centre to a maximum of \$30,000.00 based on the results of the feasibility study.

Staff Comments:

The Request for Quotation closed September 13, 2019 for a photovoltaic system at the Salmon Arm Arts Centre located at 70 Hudson Avenue NE. Two (2) quotations were received:

Company	Price (excluding taxes)
A+ Solar Solutions	\$32,299.00
Riverside Energy Systems	\$32,789.00

The quotations were reviewed by staff and upon a full evaluation staff are recommending, should Council choose to exceed the \$30,000.00 budget, the project be awarded to Riverside Energy Systems. Although the systems proposed by the two companies were similar in performance Riverside Energy Systems outweighed the other proponent with their experience with local government organizations and references which included staff qualifications for a total of 97 points out of a possible 100.

The system proposed by both companies includes a design with bases that are weighted down with concrete blocks to avoid roof penetration (Appendix B) and all indications are that it would not negate the City's roof warranty (the roof on this building was replaced in 2017 at a cost of \$43,100.00).

The subject building is on the City of Salmon Arm Community Heritage Registry. Due to the flat roof and proposed racking system the visual impact would be minimal however, approval of the Community Heritage Commission is required prior to proceeding.

The request for quotations included the option to have a kiosk within the Art Galley where visitors may view statistics of energy harvested and production of the array; additionally, a live link could be accessed externally.

It should also be noted that the Solar Feasibility Study took into account the weather conditions in our area, including limited energy harvesting during the winter months due to low sunlight and snow coverage. During snow coverage no energy will be harvested; however, it is not recommended to clear the panels of snow as the costs would outweigh the savings (any necessary cleaning of snow from the panels, while not likely required, would need to fall to the Art Gallery and not City Staff). In addition, the system recommended by Riverside is a world leader in providing shade tolerant PV system solutions which allows for partial harvesting during shade coverage.

It should be noted that a structural review was a condition of the RFQ and is included in both of the quotations however; it is unknown if the results of that review will require structural upgrades. It is recommended that the structural review be completed and should any improvements be required the associated costs be reviewed prior to proceeding with the project. In addition, an electrical permit will be required to complete the installation. Minor upgrades to the existing electrical system may be required due to current regulations. These costs are unknown and have not been budgeted for. **Depending on the outcome of these investigations, more funding may be required to complete the project as envisioned.** The contract with the successful proponent will need to address those upfront costs. If there are resulting operational (i.e. hydro) savings (which may or may not be the case) Council will need to assess the impact to the Annual Operational Grant.

Carl Bannister, MCIP, RPP Chief Administrative Officer

Appendix A: Proposed Array Appendix B: Proposed Racking System

Appendix A

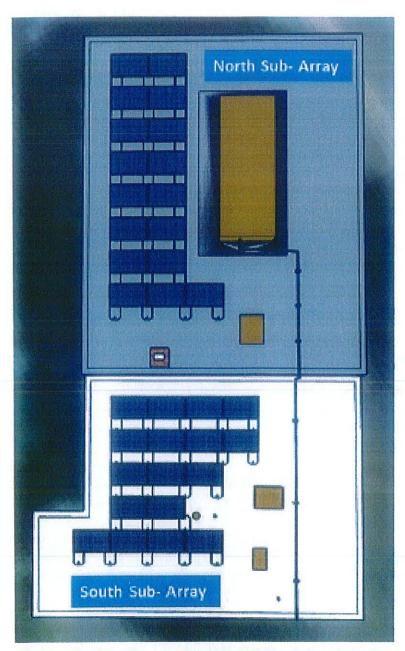


Figure 6: North and South 17 Module Sub-Arrays - 34 Modules Total

Appendix B



THIS PAGE INTENTIONALLY LEFT BLANK

Item 8.6

CITY OF SALMON ARM

Date: October 15, 2019

Moved: Councillor

Seconded: Councillor

THAT: pursuant to Section 242 of the Strata Property Act, Council approve the strata conversion of the buildings located on Lot 2, Section 24, Township 20, Range 10, W6M, KDYD, Plan KAP75980.

Vote Record

- □ Carried Unanimously
- Carried
- Defeated
- Defeated Unanimously Opposed:
 - □ Harrison
 □ Cannon
 - □ Eliason
 - □ Flynn
 - □ Lavery
 - □ Lindgren
 - □ Wallace Richmond

SALMONARM

TO:

His Worship Mayor Harrison and Members of Council

DATE:

September 25, 2019

SUBJECT:

Proposed Strata Conversion of a Previously Occupied Building - 19.19 (Jobeck) Legal: Lot 2, Section 24, Township 20, Range 10, W6M, KDYD, Plan KAP75980

Civic Address: 2018 - 11 Avenue NE

Owner/Applicant: Jobeck Enterprises Ltd. / Gillespie & Company LLP

MOTION FOR CONSIDERATION

THAT:

Pursuant to Section 242 of the Strata Property Act, Council approve the strata conversion of the buildings located on Lot 2, Section 24, Township 20, Range 10,

W6M, KDYD, Plan KAP75980.

STAFF RECOMMENDATION

THAT:

The motion for consideration be adopted.

PROPOSAL

The subject property is located at 2018 – 11 Avenue NE (Appendix 1 and 2). The applicant is requesting to convert the existing residential buildings to strata title ownership as described in the attached letter (Appendix 3). The development is to remain under current management entirely as rental units. A sketch plan of the proposed strata conversion is attached as Appendix 4.

COMMENTS

Planning Department

Any proposal involving the conversion of a previously occupied building to strata title ownership must receive Council approval in accordance with Section 242 of the Strata Property Act. This allows the City to assess the impact of the conversion on the supply of rental accommodation in the area, to consider the impact on residential tenants who may be unable to stay in the residence by purchasing a strata lot and to ensure that the building is in substantial compliance with the BC Building Code and City Bylaws. Section 242 of the Strata Property Act is attached (Appendix 5).

A 16-unit residential development is under construction on the subject property, with 11 completed units presently being used as intended for residential use and currently being rented: no changes to this use is proposed. The development is proceeding under a Development Permit approved by Council in the summer of 2017 (DP-414) and is advancing accordingly through the Building Permit process.

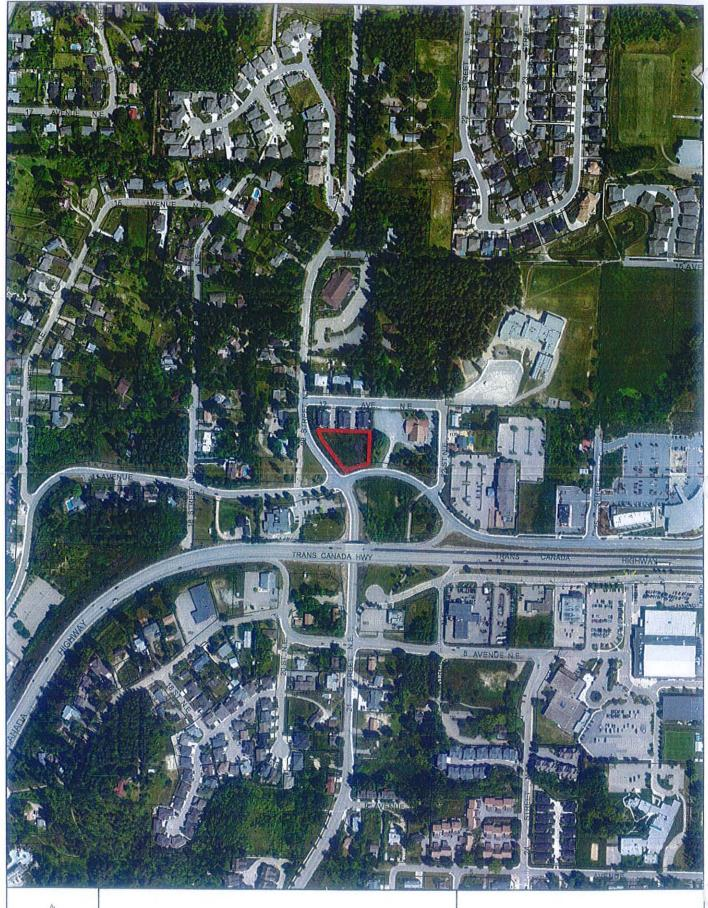
Also related, this development under R-5 zoning did not require a Density Bonus to achieve 16 units and therefore none of the units were required to be secured as "rental only" by way of a covenant.

Given the approved DP, that the buildings involved meet (and are expected to meet) BCBC requirements through the Building Permit process, and that the units are all to remain as rentals under current management, staff have no concerns with the proposed strata conversion. Should Council approve this proposal, the Approving Officer will be able to execute approval of the Strata plan.

Prepared by: Chris Larson, MCP Planning and Development Officer

Reviewed by: Kevin Pearson, MCIP, RPP Director of Development Services /

Approving Officer





0 45 90 180 270 360 Meters



Subject Parcel





0 5 10 20 30 40 Meters



Subject Parcel



To whom it may concern,

Jobeck Enterprises is in the process of constructing a 16 unit rental townhouse development, Copperview Corner at 2081 11th Ave. NE in Salmon Arm. As part of the process of securing this project we took on a partner (numbered company-0884267 B.C. Ltd.) as an investor with the understanding that on completion of the project, Jobeck Enterprises would sell two units to the investor (numbered company-0884267 B.C. Ltd.). It was arranged between our investor and ourselves, Jobeck Enterprises, to proceed with the project in this way, to allow Jobeck to borrow the necessary funds to finish the project on Copperview Corner with the least amount of complications.

As part of our agreement with our partner (numbered company- 0884267 B.C. Ltd), Jobeck Enterprises will undertake management of all sixteen units at Copperview Corner- 2081 11th Ave. NE, once completed. Neither Jobeck Enterprises nor the investor have plans to sell any of the units, as it has always been the plan to retain these rentals as investments for the long term.

Sincerely,

Graham Richardson

2079 Hugh Allan Dr./ Kamloops B.C. /V1S 2B6

info@jobeck.ca

Strata Plan EPS6144

Strata Plan of Lot 1, Sec 24, Tp 20, R 10, W6M, KDYD, Plan EPP95254

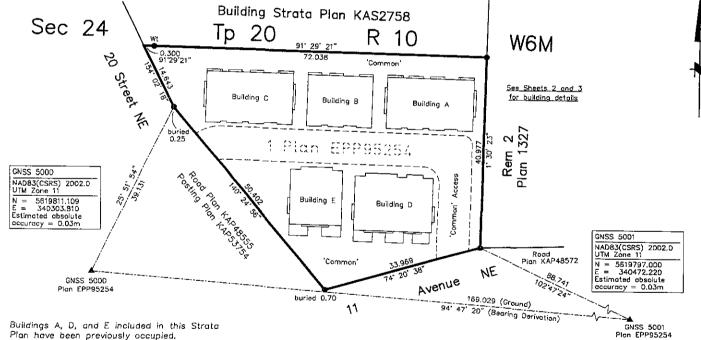


All distances are in metres

The intended plot size of this plan is 432mm in width by 280mm in height (B size) when plotted at a scale of 1:500

This plan lies within the City of Salmon Arm, the Vernon Assessment Area and the Columbia Shuswap Regional District

Civic Address: 2081 11th Ave NE, Salmon Arm, BC



LEGEND

Grid bearings are derived from differential dual frequency GNSS observations and are referred to the central meridian of UTM Zone 11.

This plan shows horizontal ground level distances, unless otherwise specified. To compute grid distances, multiply ground level distances by the average combined factor of 0.9998472. The average combined factor has been determined based on an ellipsoidal elevation of 418.9 metres.

The UTM coordinates and estimated absolute accuracy achieved are derived from differential dual frequency GNSS observations post processed using the Natural Resources Canada Precise Point Positioning Service.

- Standard Iron Post Found (OIP)
- ▲ Traverse Hub Found
- LF Denotes Line of Floor Below
- SL Denotes Strata Lot

Common' Denotes Common Property as defined in the Strata Property Act

- CP Denotes Limited Common Property for the use of the Strata Lots indicated only
- Cant Denotes Cantilever

Note: This plan shows one or more witness posts which are not set on the true corner(s)

The field survey represented by this plan was completed on the 14th day of August, 2019 Mark R. Mason, BCLS (929)

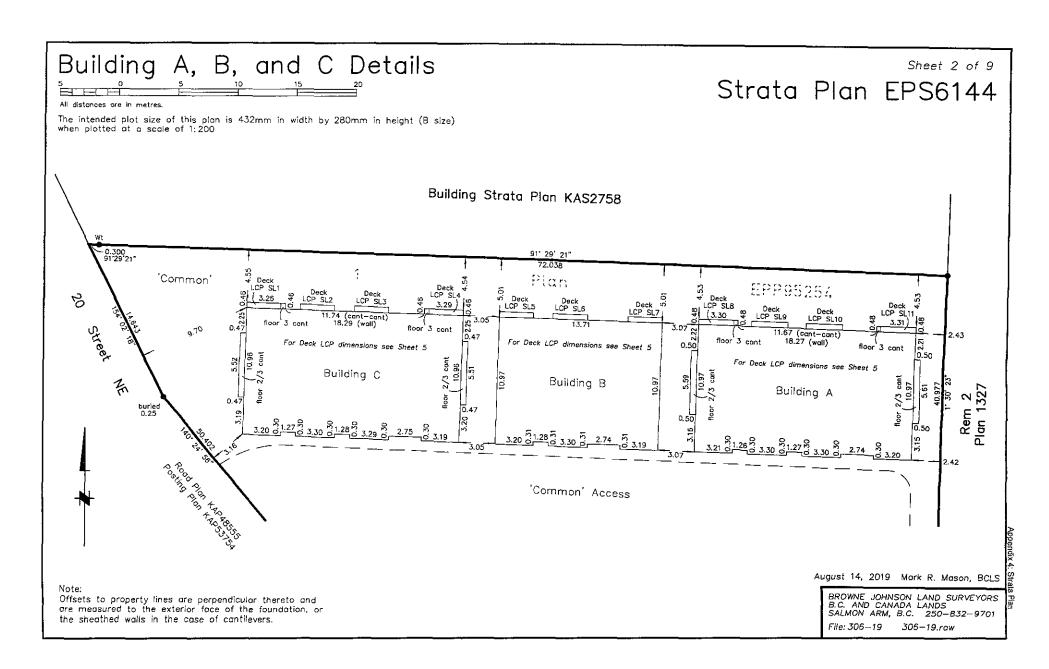
> BROWNE JOHNSON LAND SURVEYORS B.C. AND CANADA LANDS SALMON ARM, B.C. 250-B32-9701

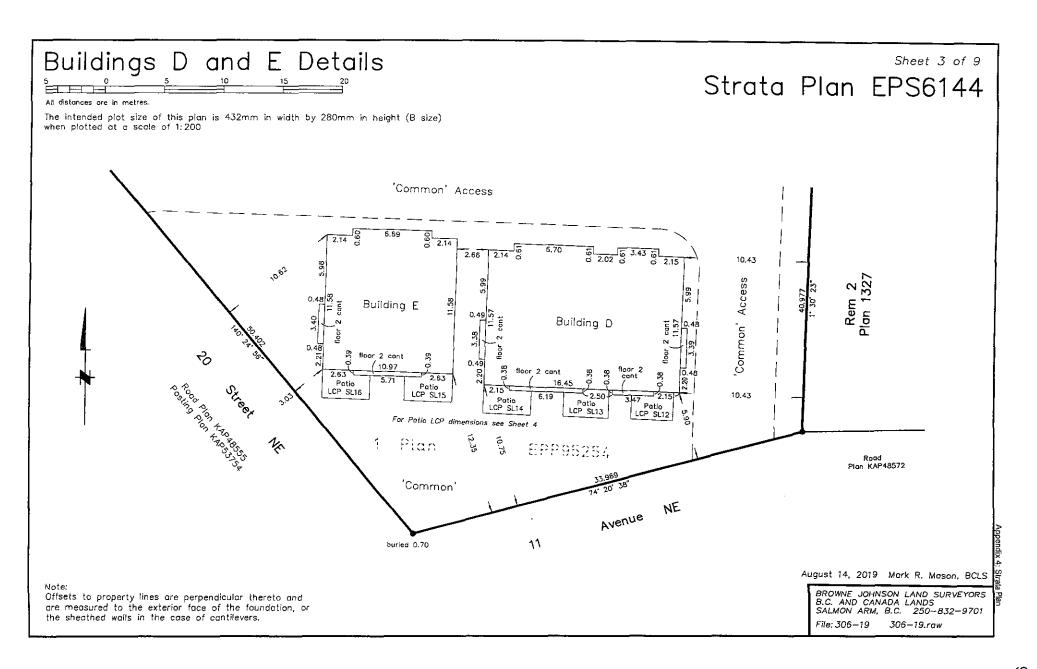
File: 306-19 306-19.raw

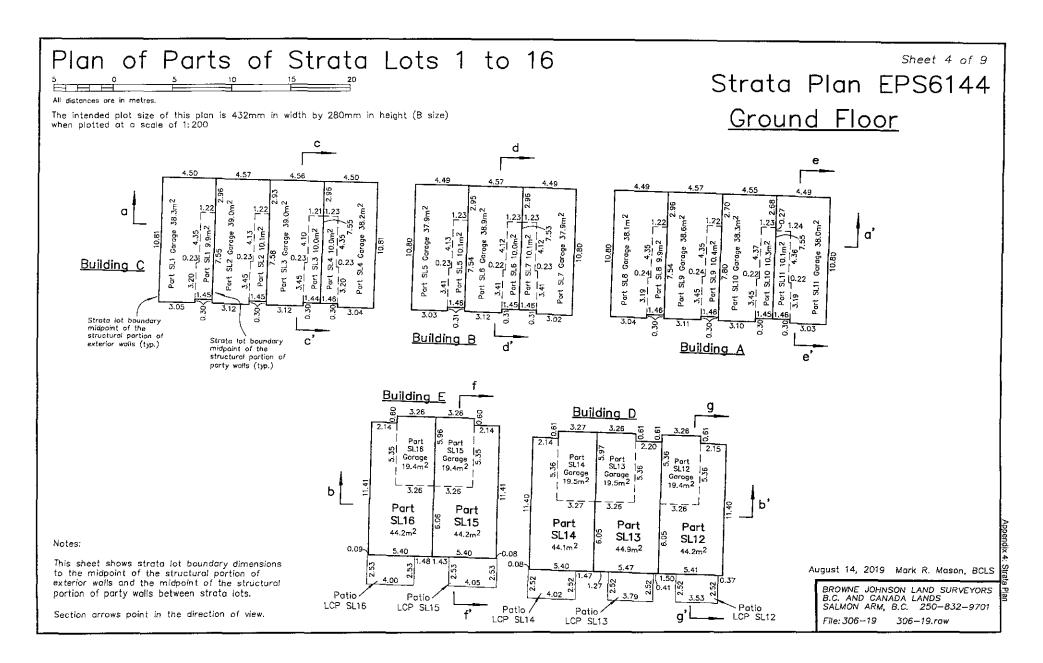
Plan have been previously occupied. Buildings B and C included in this Strato Plan have not been previously occupied.

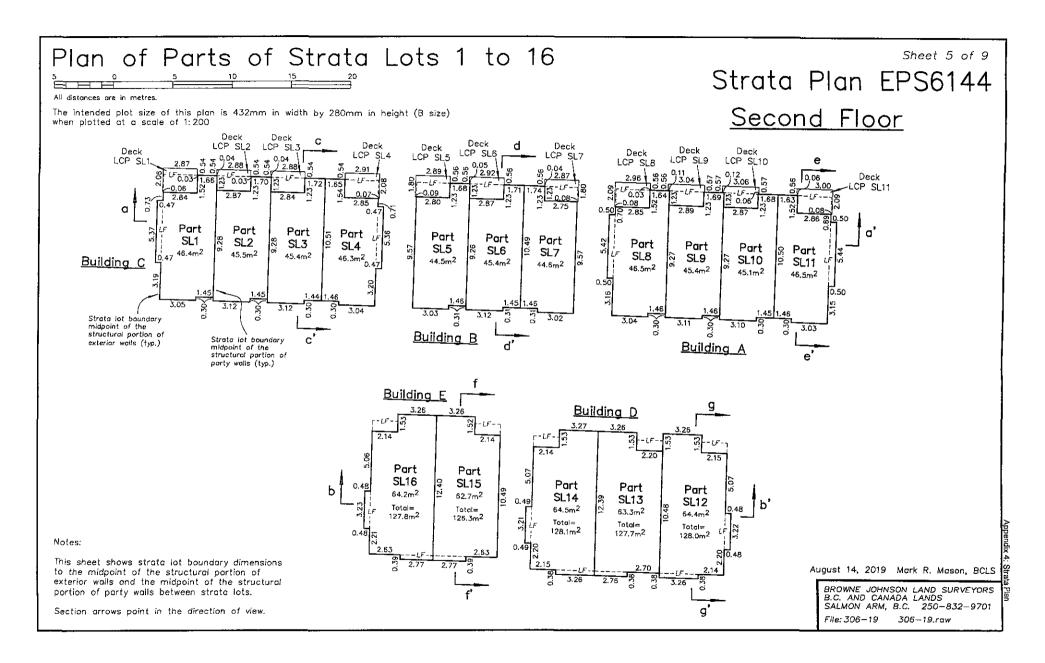
The buildings shown on this Strata Plan are within the external boundaries of the land that is the subject of the Strata Plan.

All angles deflect by multiples of 90 degrees unless otherwise indicated.









Plan of Parts of Strata Lots 1 to 11

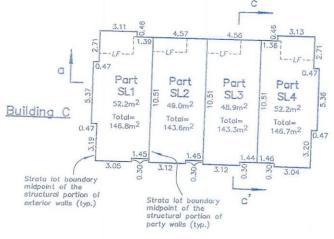
Sheet 6 of 9

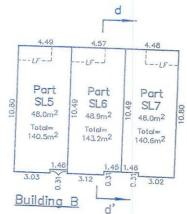


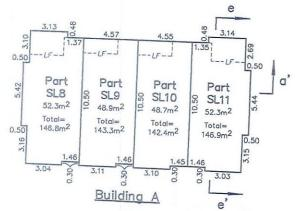
Strata Plan EPS6144 <u>Third Floor</u>

All distances are in metres.

The intended plot size of this plan is 432mm in width by 280mm in height (B size) when plotted at a scale of 1:200







Notes:

This sheet shows strata lot boundary dimensions to the midpoint of the structural portion of exterior walls and the midpoint of the structural portion of party walls between strata lots.

Section arrows point in the direction of view.

August 14, 2019 Mark R. Mason, BCLS

BROWNE JOHNSON LAND SURVEYORS B.C. AND CANADA LANDS SALMON ARM, B.C. 250-832-9701 File: 306-19 306-19,raw

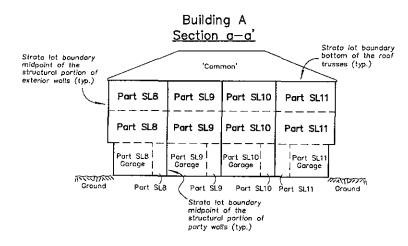
Sheet 7 of 9

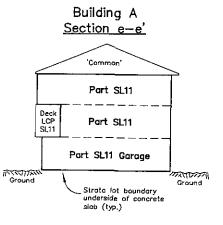
Strata Plan EPS6144

Sections, Building A

All distances are in metres.

The intended plot size of this plan is 432mm in width by 280mm in height (B size) when plotted at a scale of 1:200





Notes:

This sheet shows strate lot boundary dimensions to the midpoint of the structural portion of exterior walls and the midpoint of the structural portion of party walls between strate lots.

All LCP patio and deck areas are defined as to height by the centreline of the floor/ceiling above or its extensions.

August 14, 2019 Mark R. Mason, BCLS

BROWNE JOHNSON LAND SURVEYORS B.C. AND CANADA LANDS SALMON ARM, B.C. 250-832-9701 File: 306-19 306-19.row Sections, Buildings B and C Sheet 8 of 9 Strata Plan EPS6144 All distances are in metres. The intended plot size of this plan is 432mm in width by 280mm in height (B size) when plotted at a scale of 1:200 Building B Building B Section a-a' Section d-d' Strata lot boundary bottom of the roof trusses (typ.) 'Common' 'Common' Port SL5 Part SL6 Part SL6 Port SL7 Strate lot boundary midpoint of the Deck LCP SL6 structural portion of Part SL5 Part SL6 Part SL7 exterior walls (typ.) Part SL6 Part SL5 Part SL6 I Part SL7 Garage Part SL6 Garage Garage Gorage Ground Ground 17711117711 Part SL6 Part SL7 Ground Ground Building C Building C Section a-a' Section c-c' 'Common' 'Common' Part SL1 Part SL3 Part SL4 Part SL3 Part SL1 Part SL2 Part SL3 Part SL4 LCP SL3 Part SL3 Part St1 Part SL2 Part SL3 Part SL4 Garage Part SL3 Garage Garage Garage Garage MINITAN MATTONIA Ground 1772 (1777) Ground Part SL1 Part SL2 Port SL3 Part SL4 Ground Ground Notes: Strata lot boundary Strata lot boundary midpoint of the underside of concrete slab (typ.) This sheet shows strata lot boundary dimensions structural portion of to the midpoint of the structural portion of party walls (typ.) exterior walls and the midpoint of the structural August 14, 2019 Mark R. Mason, BCLS portion of party walls between strata lots. BROWNE JOHNSON LAND SURVEYORS B.C. AND CANADA LANDS SALMON ARM, B.C. 250-832-9701 All LCP patio and deck areas are defined as to height by the centreline of the floor/ceiling above or its extensions. File: 306-19 306-19.raw

Sections, Buildings D and E

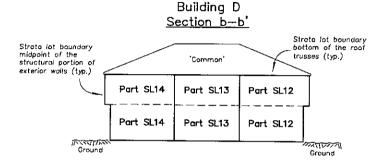
5 0 5 10 15 20

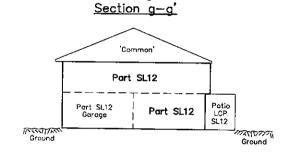
All distances are in metres.

The intended plot size of this plan is 432mm in width by 280mm in height (8 size) when plotted at a scale of 1:200

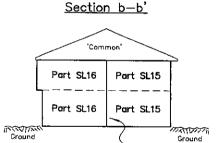
Sheet 9 of 9

Strata Plan EPS6144





Building D



Strata lot boundary

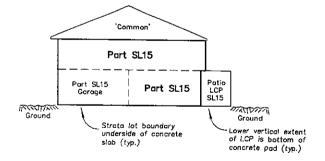
structural portion of

midpoint of the

party walls (typ.)

Building E

Building E Section f-f'



Notes:

This sheet shows strata lot boundary dimensions to the midpoint of the structural portion of exterior walls and the midpoint of the structural portion of party walls between strata lots.

All LCP patio and deck areas are defined as to height by the centreline of the floor/ceiling above or its extensions.

August 14, 2019 Mark R. Mason, BCLS

BROWNE JOHNSON LAND SURVEYORS B.C. AND CANADA LANDS SALMON ARM, B.C. 250-832-9701 File: 306-19 306-19.raw

STRATA PROPERTY ACT

[SBC 1998] CHAPTER 43

Part 14 - Land Titles

Approval for conversion of previously occupied buildings

- 242 (1) For the purposes of this section, "approving authority" means
- (a) the municipal council of the municipality if the land is located in a municipality,
- (b) the regional board of the regional district if the land is located in a regional district but not in a municipality and is neither Nisga'a Lands nor treaty lands of a treaty first nation,
- (c) the Nisga'a Village Government if the land is located within Nisga'a Village Lands,
- (d) the Nisga'a Lisims Government if the land is Nisga'a Lands other than Nisga'a Village Lands, or
- (e) the governing body of the treaty first nation if the land is located within the treaty lands of that treaty first nation.
- (2) If a person applying to deposit a strata plan wishes to include in the strata plan a previously occupied building, the person must submit the proposed strata plan to the approving authority.
- (3) The approving authority may
- (a) approve the strata plan, or approve the strata plan subject to terms and conditions, or
- (b) refuse to approve the strata plan, or refuse to approve the strata plan until terms and conditions imposed by the approving authority are met.
- (4) The decision of the approving authority under subsection (3) is final and may not be appealed.
- (5) The approving authority must not approve the strata plan unless the building substantially complies with the following:
- (a) the applicable bylaws of the municipality or regional district;
- (b) applicable Nisga'a Government laws;
- (b.1) the applicable laws of the treaty first nation;
- (c) the building regulations within the meaning of the *Building Act*, except, in relation to a treaty first nation that has entered into an agreement described in section 6 of that Act, to

the extent that the agreement enables the treaty first nation to establish standards that are different from those established by the building regulations.

- (6) In making its decision, the approving authority must consider
- (a) the priority of rental accommodation over privately owned housing in the area,
- (b) any proposals for the relocation of persons occupying a residential building,
- (c) the life expectancy of the building,
- (d) projected major increases in maintenance costs due to the condition of the building, and
- (e) any other matters that, in its opinion, are relevant.
- (7) If the approving authority approves the strata plan without terms and conditions, an authorized signatory of the approving authority must endorse the plan in accordance with the regulations.
- (8) If the approving authority approves the strata plan subject to terms and conditions, an authorized signatory of the approving authority must endorse the plan in accordance with the regulations once the terms and conditions have been met.
- (9) The endorsement must be dated not more than 180 days before the date the strata plan is tendered for deposit.
- (10) The approving authority may, by resolution, with respect to a specified type of previously occupied building,
- (a) delegate to an approving officer or other person designated in the resolution the exercise of the powers and performance of the duties of the approving authority under this section, and
- (b) impose limits or conditions on the exercise of the powers and performance of the duties delegated by the resolution.
- (11) This section does not apply to a strata plan that includes a previously occupied building if the person applying to deposit the strata plan is the government or the Crown in right of Canada.

THIS PAGE INTENTIONALLY LEFT BLANK

Item 8.7

CITY OF SALMON ARM

Date: October 15, 2019

Moved: Councillor

Seconded: Councillor

THAT: the City of Salmon Arm has been consulted regarding the proposed installation of a telecommunications facility on Lot 1, Section 5, Township 21, Range 9, W6M, KDYD, Plan 6297, as described in the information package dated September 3, 2019;

AND FURTHER THAT: the City of Salmon Arm concurs that the proposal satisfactorily addresses City Policy requirements.

Vote Record

- Carried Unanimously
- Carried
- Defeated
- Defeated Unanimously Opposed:
 - Harrison
 - Cannon
 - □ Eliason
 - □ Flynn
 - □ Lavery
 - Lindgren
 - Wallace Richmond

CITY OF SALMONARM

To:

His Worship Mayor Harrison and Members of Council

Date:

October 1, 2019

Subject:

Proposed Telecommunications Facility Referral (Cellular Tower Installation) W4866

Legal:

Lot 1, Section 5, Township 21, Range 9, W6M, KDYD, Plan 6297

Civic:

5790 Canoe Beach Drive NE Proponent: Rogers Communications Inc.

MOTION FOR CONSIDERATION

THAT:

the City of Salmon Arm has been consulted regarding the proposed installation of a telecommunications facility on Lot 1, Section 5, Township 21, Range 9, W6M, KDYD, Plan 6297, as described in the information package dated September 3, 2019;

AND FURTHER THAT:

the City of Salmon Arm concurs that the proposal satisfactorily

addresses City Policy requirements.

STAFF RECOMMENDATION

THAT:

The motion for consideration be adopted.

BACKGROUND

Rogers Communications Inc. (the proponent) has proposed the installation of a 20.0 metre (m) cellular tower and associated facilities (i.e. fencing and electrical equipment) replacing a light pole on the parcel at 5790 Canoe Beach Drive NE (Appendix 1). The subject parcel is designated Light Industrial in the Official Community Plan (OCP) and zoned A-2 Acreage Reserve (Appendix 2 & 3). The parcel is occupied by a parking area serving the adjacent mill on the northern portion of the property, while the southern portion is undeveloped. The CP rail line runs just north of the parcel while the Trans Canada Highway runs along the south portion of the parcel. Surrounding land uses include:

North:

Canoe Beach Drive, with M-1 Industrial parcels beyond;

South:

Trans Canada Highway, with A-2 parcels beyond;

East:

M-1 Industrial parcel; and

West:

Parcel zoned A-2.

Rogers has submitted a consultation and information package to the City (Appendix 4) as well as a Request for Concurrence (Appendix 5). In accordance with Industry Canada's Client Procedures and City Policy No.3.18, the proponent is required to consult with the City prior to installation of the tower. Rogers is seeking concurrence from the City in the form of a Resolution from Council.

The proposed cellular tower does not fall within the City Policy's exemption criteria, thus the policy requires that the proponent complete a community consultation process prior to installation including preliminary consultation, proposal submission, and public consultation. In its preliminary consultation, alternative sites have been discussed with City staff.

Staff note that presently there are two Telus installations on the adjacent rail line right-of-way (reviewed by Council in 2013 with no concerns), while a site on the crown parcels some distance east of this location would have been exempt from the City Policy and consultation process. In adherence with City Policy, a resolution from Council is expected to complete the consultation process.

Consultation and Public Notification

The City's public consultation requirements are generally aligned with Industry Canada's Default Public Consultation Process (CPC) as follows (additional details are contained in the CPC):

- 1. Posting of a notification sign on site, publication of a notice in the local newspaper, and submission of a notification package to all owners, occupiers and authorities within a radius of three times the tower height, measured from the base of the tower or perimeter of the supporting structure. The notification package is provided within Appendix 4;
- 2. Following the public comment period, the proponent must respond to all reasonable and relevant concerns and provide for an additional 21 days for a reply to the proponent's response; and
- 3. Once the proponent has made adequate efforts to address or resolve all reasonable and relevant concerns, the public notification and consultation process is considered complete.

The proponent has met the consultation requirements detailed in the City's Policy, with the closing date for comments set at July 13, 2019. The proponent has provided a summary of the consultation process and responses received (Appendix 5). The two letters received indicated no concerns.

COMMENTS

Building Department

The BC Building Code does not apply to the construction of cellular towers, except where the tower is affixed to a building. A Building Permit is not required for the proposed equipment shelter (under 10 m²).

Planning Department

The regulation of the installation of cellular towers is under the exclusive jurisdiction of the federal government and its agencies (e.g. Industry Canada and Health Canada), meaning that the City's bylaws do not apply to the proposed cellular tower. However, in accordance with Industry Canada's requirements, the proponent is required to consult with the City and notify the public prior to installation. The proponent has adhered to the City's Policy and has provided the City with details of the proposed installation and the completed consultation process.

From a land use perspective, the current and anticipated or future land use patterns in and around the proposed site appear compatible and reasonably aligned with the direction of the City Policy for such structures to be sited in industrial areas, an option substantially less conflicted than siting the towers within urbanized, residential areas of the City. As detailed in their submission, the applicant has explored colocation options. While taller than a standard light pole, the proposed structure is not significantly different in terms of aesthetics from the existing light pole that it is proposed to replace and is very similar to the two Telus installations on the adjacent rail line right-of-way reviewed by Council in 2013. In the opinion of staff, the visual impact of the structure is mitigated by its position relative to the surrounding topography, location relative to industrial lands, and height relative to the existing industrial buildings and trees.

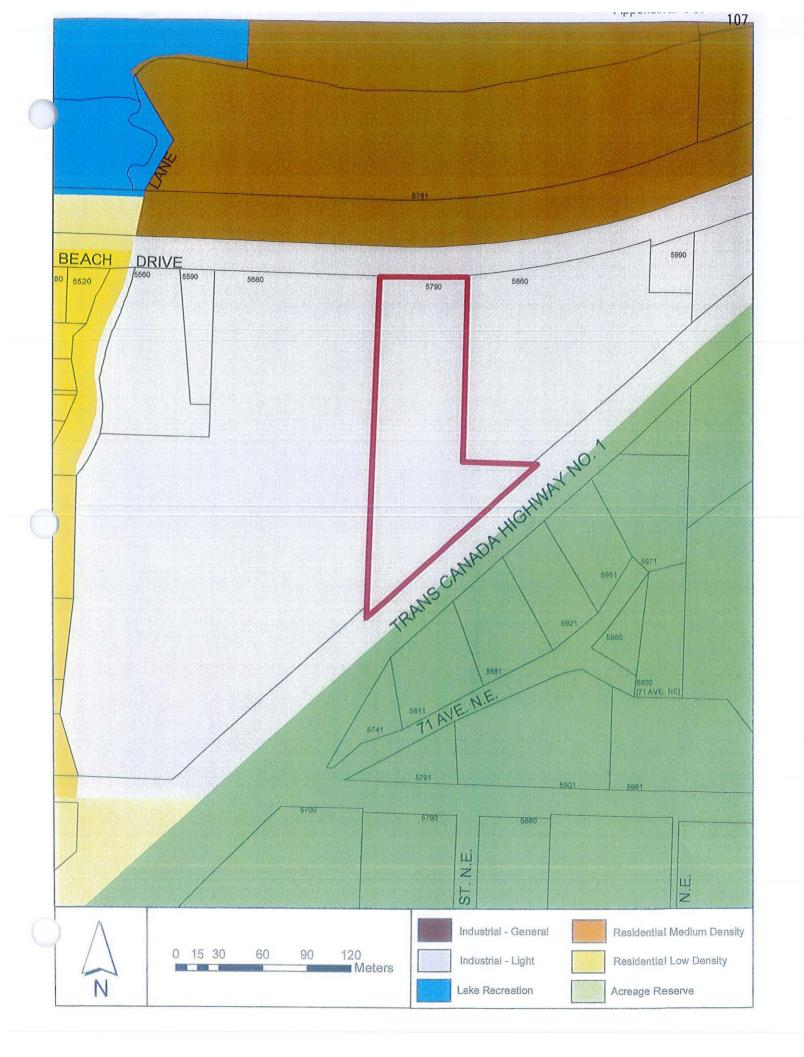
CONCLUSION

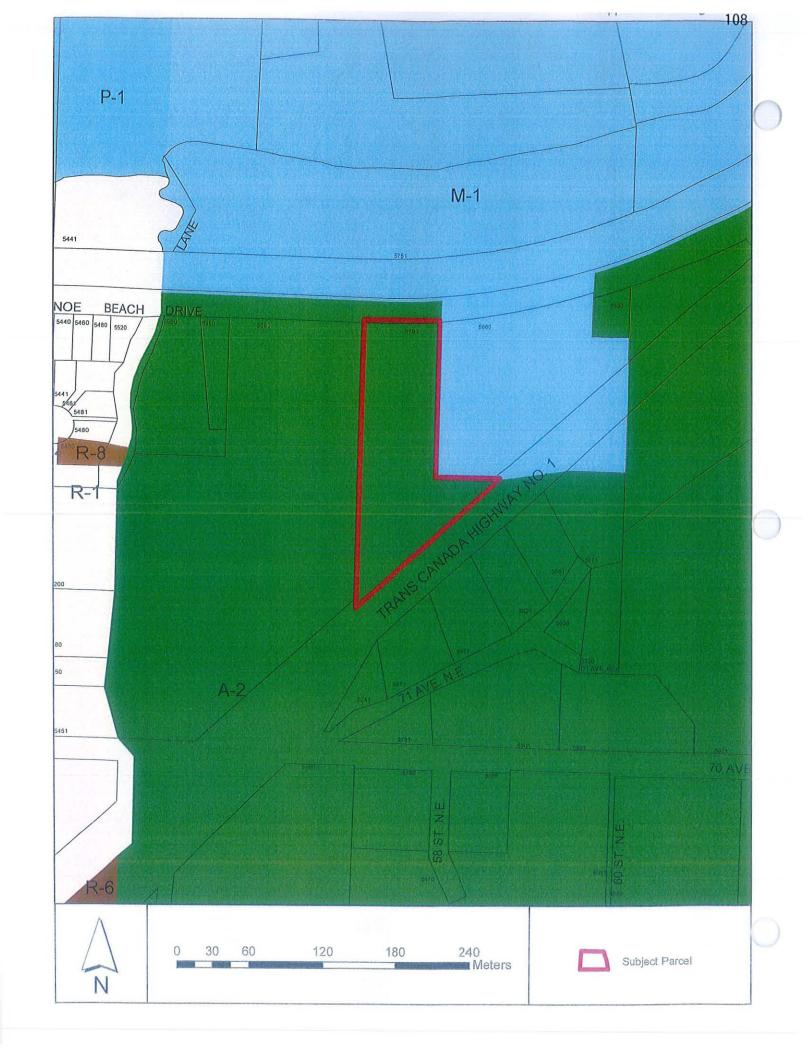
Staff recommends that Council advise the proponent that consultation has occurred and that the City concurs with the proposed site as requested.

Prepared by: Chris Larson, MCP Planning and Development Officer

Reviewed by Kevin Pearson, MCIP Director of Development Services







Public Consultation Package – Wireless Communications Site

Rogers Site: W4866

Location: 5790 Canoe Beach Dr NE, Canoe, BC

Lat: 50.7537385, -119.2184254

Contact

Rogers c/o Medallion Wireless, Consultant for Rogers #150 - 2417 Main Street West Kelowna, BC, V4T 2H8 Telephone: 1-250-878-8831

Fax: 604-469-6838

Email: Feedback@medallionwireless.com

June 7, 2019

Please note that this Public Consultation Package has been amended from the Package dated May 28, 2019 and contains updated information.

You Are Receiving This Notice As You Have An Interest In A Property Within 60m Of A Proposed Telecommunications Tower





Purpose of the Notice

This notification package is an invitation to the public to provide comments regarding a proposed wireless communication site to be located on private land in Salmon Arm at 5790 Canoe Beach Dr NE, Canoe, BC. The coordinates are: 50.7537385, -119.2184254.

Introduction

Rogers Communications Canada Inc. ("Rogers") strives to improve coverage and network quality to remain the leading wireless provider in Canada. Rogers is proposing a wireless installation which consists of replacing a light pole with a monopole tower and equipment cabinets. Once completed the antenna system will measure 20 meters in height. Innovation, Science and Economic Development Canada (ISED), formerly Industry Canada, is responsible for the approval of this antenna system and requires Rogers to consult with the nearby public and local municipality. The City of Salmon Arm has a telecommunications policy which Rogers is required to follow. After reviewing this proposal, the City of Salmon Arm will make its recommendation to ISED and Rogers.

The antenna system will be located here:



Antennas in the Vicinity

There is an existing Telus tower approximately 100m North West of the proposed Rogers tower, however, this tower is not suitable for Rogers to co-locate on.





Network Requirements and Site Selection

The proposed site location is a result of many considerations. Existing structures, including towers, were initially reviewed during the site selection process. After careful examination, it has been determined there are no viable existing structures in the area that would be suitable for the operations of Rogers' network equipment.

The proposed location is considered to be appropriate given the surrounding areas and network requirements. The proposed location is well suited to provide coverage to the residential neighborhoods in the area. Rogers has invited Freedom Mobile, Bell Mobility, and TELUS to collocate on the proposed tower. Their responses are pending.

Details of the Proposed Tower

Rogers has completed preliminary design plans and a photo-simulation. These preliminary design plans are subject to final engineering requirements, land survey and approval of Transport Canada. The Photo-Simulation is an approximate representation and is for conceptual purposes only. Applications to both Nav Canada and Transport Canada have been submitted.





PHOTO-SIMULATION




Photo Simulation is an approximate representation and is for conceptual purposes only — not to scale.

Proposed design is subject to change based on final engineering requirements.

The tower will be marked in accordance with Transport Canada Obstruction Marking and NAV Canada requirements.





PHOTO-SIMULATION




Photo Simulation is an approximate representation and is for conceptual purposes only – not to scale.

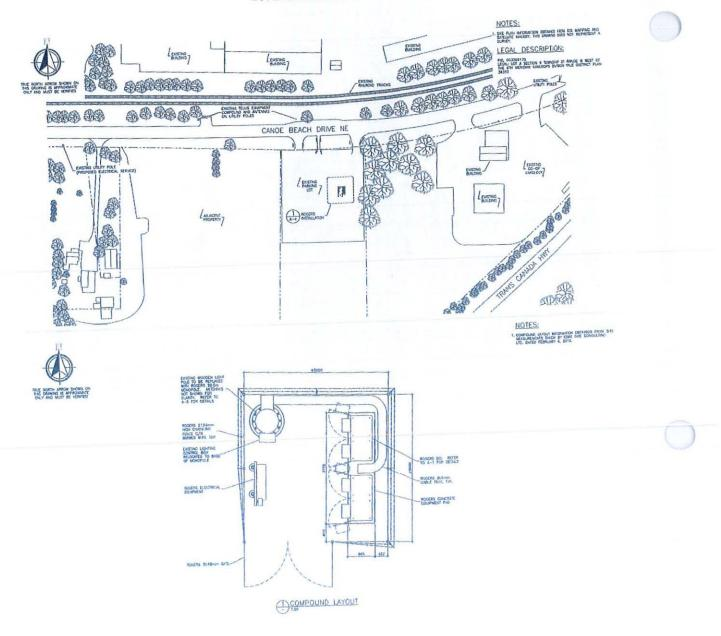
Proposed design is subject to change based on final engineering requirements.

The tower will be marked in accordance with Transport Canada Obstruction Marking and NAV Canada requirements.



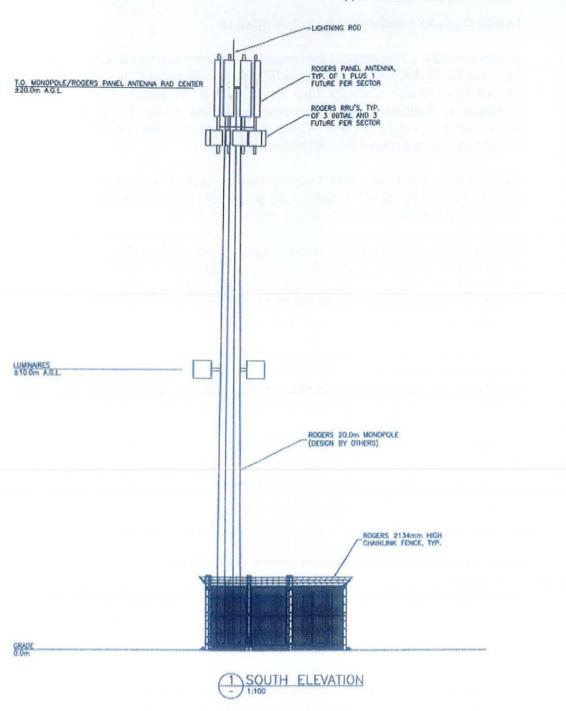


SITE DRAWINGS













Health Canada's Safety Code 6 Compliance

Health Canada is responsible for research and investigation to determine and promulgate the health protection <code>guidelines/limits</code> for exposure to electromagnetic energy. Accordingly, Health Canada has developed a guideline entitled "Limits of Human Exposure to Radiofrequency Electromagnetic Field in the Frequency Range from 3kHz to 300 GHz – Safety Code 6". Canada's exposure limits are among the most stringent guidelines that are based on established effects.

ISED, under its authority, has adopted Safety Code 6 for the protection of the general public. As such, ISED requires all proponents and operators to ensure that their installations comply with the Safety Code 6 at all times.

Rogers attests that the radio antenna system described in this notification package will at all times comply with Health Canada's Safety Code 6 limits, as may be amended from time to time, for the protection of the general public including any combined effects of additional carrier co-locations and nearby installations within the local radio environment.

More information in the area of radiofrequency exposure and health is available at the following web site:

http://www.hc-sc.gc.ca/ewh-semt/pubs/radiation/radio guide-lignes direct-eng.php

Transport Canada's Aeronautical Obstruction Marking Requirements

Rogers attests that the radio antenna system described in this notification package will comply with Transport Canada / NAV Canada aeronautical safety requirements. Rogers will make all necessary applications to Transport Canada and NAV Canada. Transport Canada will confirm if marking or lighting of the tower is required.

For additional detailed information, please consult Transport Canada at:

http://www.tc.gc.ca/eng/civilaviation/regserv/cars/part6-standards-standard621-512.htm

Canadian Environmental Assessment Act

ISED requires that the installation and modification of antenna systems be done in a manner that complies with appropriate environmental legislation, including the Canadian Environmental Assessment Act. Rogers attests the installation proposed will comply with the Environmental Assessment Act requirements.

Engineering Practices

Rogers attests that the radio antenna system described in this notification package will be constructed in compliance with the National Building Code of Canada and comply with good engineering practices including structural adequacy.





ISED's Spectrum Management

Please be advised that the approval of this site and its design is under the exclusive jurisdiction of the Government of Canada through ISED. For more information on ISED's public consultation guidelines including CPC-2-0-03 contact (http://www.ic.gc.ca/eic/site/smt-gst.nsf/eng/sf08777.html) or the local ISED office at:

ISED - Okanagan-Kootenay Office

1726 Dolphin Avenue, Room 603

Kelowna BC V1Y 9R9

Telephone: 250-470-5026 or 1-800-667-3780

Fax: 250-470-5045

Email: ic.spectrumkelowna-kelownaspectre.ic@canada.ca

(By appointment only)

Contact Information - Rogers and Public Comment Submission

Rogers is committed to effective public consultation. As per the City of Salmon Arm's Telecommunications Policy, the public is invited to provide comments to Rogers about this proposal by mail, electronic mail, phone or fax. Please send your comments to the address below by the close of business day on **July 13, 2019**.

Rogers will respond to all reasonable and relevant concerns. The City will be taking into account comments from the public and the proponent's response to each when providing its position to the proponent and ISED.

Closing Date for Submission of Written Public Comments

The City of Salmon Arm's Telecommunications Policy contains requirements for timely response to your questions, comments or concerns. As such, we will acknowledge receipt of your communication within 14 days and will provide a formal response to the Municipality and those members of the public who communicated to Rogers, within 60 days. The members of the public who communicated with Rogers will then have 21 days to review and reply to Rogers a final response.

Proponent's Contact Information

Rogers c/o Medallion Wireless, Consultant for Rogers #150 - 2417 Main Street
West Kelowna, BC, V4T 2H8

Telephone: 1-250-878-8831 | Fax: 604-469-6838

Email: Feedback@medallionwireless.com

Contact Information - Local Government

Chris Larson CLarson@SalmonArm.ca 250-803-4051





Public Comment Record Rogers Proposed Wireless Communications Installation W4866 - Canoe

Name:		
Address:		
Геlephone:	E-mail:	
	Comments f this consultation, comments must be received by n July 13, 2019. Please forward your comments to:	
	Rogers Communications Inc.	
	c/o Medallion Wireless	
	#150 - 2417 Main Street	
	West Kelowna, BC V4T 2H8	
Er	nail: Feedback@medallionwireless.com	
	Fax: 604-469-6838	
The state of the s		
The state of the s		
	ISED's Public Consultation Process under the Spectrum Management and Teleco	/ are impain





Client Procedures Circular CPC-2-0-03, Issue 5, and will be made public as part of a report issued to the City of Salmon Arm and ISED.



Sept 3, 2019

Via Email

Chris Larson, BSc., MCP.
Planning & Development Officer
City of Salmon Arm
Department of Development Services
500 2 Avenue NE
Salmon Arm, BC V1E 4N2

Dear Mr. Larson:

Subject: Request for Concurrence for Rogers Wireless Communications Facility Proposal

Rogers Site: W4866 - Canoe

Proposed Location: 5790 Canoe Beach, Salmon Arm

Coordinates: 50.7537385, -119.2184254

Description: 20m Monopole Wireless Communications Facility

Please be advised that Rogers Communications Inc. ("Rogers") has completed the public consultation process as it relates the proposed wireless antenna installation in the above noted subject line. Rogers conducting its consultation following the City of Salmon Arm's Policy 3.18 entitled "Communication Antenna System Location and Consultation". Rogers is respectfully requesting, from the City of Salmon Arm's council, concurrence for the proposal to build a 20 metre monopole telecommunication tower in an effort to provide Rogers wireless communications services in the City of Salmon Arm. Enclosed please find evidence of the following efforts regarding this public consultation process.

Rogers initiated consultation with the Development Services Department of the City of Salmon Arm regarding our proposed location on November 26th, 2018. After addressing all design concerns with the City, Notification Packages were mailed to all households and encumbrances on title on a list 27 addresses located within 100m of the tower on May 29th, 2019 (Appendix 1: Notification List). Out of an abundance of caution, a second mail out was sent to the same list on June 10th, 2019 with specific reference to the Salmon Arm policy as opposed to the default ISED policy. On May 31st, 2019, a notice ran in the Salmon Arm Observer advising (Appendix 2: Tear Sheet) and a sign was erected on site (Appendix 3: On-Site Notice).

On July 13th, 2019 conclusion of the extended 30-day consultation period ended. During the full consultation period, two stakeholders provided comments indicating that they had no concerns (Appendix 4: Comments and Responses). Based on the feedback Rogers has received from the public, Rogers would like to proceed in requesting concurrence for a wireless communication facility. If the Board



concurs with the proposal, please find in **Appendix 5: Sample Resolution**, a sample resolution which may be used.

Rogers is committed to providing wireless service to the City of Salmon Arm and looks forward to working with staff and the community. Should you require any additional information, please do not hesitate to contact me at 604-600-4200 or by e-mail at garth.jones@rci.rogers.com.

Garth Jones

Municipal Project Manager Rogers Communications Inc.



cc: Samuel Sugita, Manager, Rogers Communications Inc.



Appendix 1: Notification List

STREET_NUM1 STREET_	NUM2 STREET DIR	STREET_NAME	NAME1	NAMEZ	STREET1	STREET2	CITY	PROV_STATE_CODE	
		ROAD - (10 AVENUE	PROVINCIAL LAND COMMISSION		C/O MIN AGRI/FISHERIES, PROP MNGT PROGRM	203 - 33780 LAUREL STREET	ABBOTSFORD	BC :	V251X4
5860	NE	CANDE BEACH DRIVE	ARMSTRONG REGIONAL COOPERATIVE		BOX 250		ARMSTRONG	ВС	V0E1B0
			ROGERS COMMUNICATIONS INC.						
		FIBRE OPTIC CABLE	ATTENTION: SUPPORT SERVICES		8200 DIXIE ROAD	OASIS 1. B	BRAMPTON	ON	1,67001
		SUN COUNTRY - CABL	SHAW CABLESYSTEMS LIMITED INC.		1100-630 3 AVENUESW	ATTENTION: REAL ESTATE	CALGARY	AB	T2P4L4
		CPR - LEASE G8MK D	CANGE FOREST PRODUCTS LTD		PO BOX 70	8160 TRANS CANADA HIGHWAY	CANOE	BC	V0E1K0
5741	NE	71 AVENUE	HARRINGTON, JOHN P	HARRINGTON, JANIC	I PO BOX 295		CANOE	BC	VDE1KO
5811	NE	71 AVENUE	ELLIS, ERNEST J	ELLIS, ELIZABETH G	PO BOX 523		CANDE	BC	VOE1KO
5881	NE	71 AVENUE	8A8AKAIFF, HAILI R	LAWSON, BRYCE A	BOX 135NE		CANDE	BC	VDE1KD
5921	NE	71 AVENUE	STEWART, JACK K		BOX 649		CANDE	BC	VOEIKO
5951	NE	71 AVENUE	PETERSON, TREVOR J	PETERSON, TARALY	NIPO BOX 657		CANDE	BC	VDE1KO
			8C TELEPHONE CO		C/O TELUS TAXATION (02)	PO BOX 1552	EDMONTON	AB	T5J2N7
		FIBRE OPTIC CABLE	TELUS COMMUNICATIONS INC		PO BOX 1552		EDMONTON	AB .	TSJ2N7
	NE	CANOE BEACH DRIVE	TM MOBILE INC		PO BOX 1552		EDMONTON	AB	T5J2N7
	SE	6 AVENUE	CROWN PROVINCIAL		441 COLUMBIA STREET	C/O THOMPSON-OKANAGAN FLNR SERVICE	KAMLOOPS	BC	V2C2T3
· · · · · · · · · · · · · · · · · · ·	·	BEATTY AVE NW (ROAD)	CROWN PROVINCIAL		C/O MINISTRY OF TRANSPORATION & HWYS	447 COLUMBIA STREET	KAMLOOPS	BC	V2C2T3
		•	BC TRANSPORTATION FINANCING						
	S	ROAD - (5 AVENUE	AUTHORITY		342 - 447 COLUMBIA STREET		KAMLOOPS	BC	V2C2T3
			BELL CANADA C/O SNC-LAVLIN						
		FIBRE OPTIC CABLE	NEXACOR		ATTN: TAXATION DEPARTMENT	PO BOX 86, STATION ST-JACQUES	MONTREAL	qc	H3C1C5
		ROAD - (40 ST & 15	CROWN PROVINCIAL		C/O MIN TRANSPORTATION & HWYS	6475 METRAL DRIVE	NANAIMO	BC	V9T2L9
		CPR LEASE	CANADIAN PACIFIC RAILW AY CO		BUILDING 9-1670 LOUGHEED HIGHWAY	REAL ESTATE TAXATION	PORT COQUITIAM	BC	V3B5CB
		C OF C - COM SITE	MYBC DATACOM LTD.		20A-5270 AUTO RDSE		SALMON ARM	BC	VIEIX3
		FOREST HILLS PARK	CITY OF SALMON ARM		BOX 40		SALMONARM	BC	V1E4N2
		GAS - DISTRIBUTION	BC GAS UTILITY LTD		C/O TERASEN GAS INC	LAND SERVICES, 16705 FRASER HWY	SURREY	BC	V352X7
		FIBRE OPTIC CABLE	MTS ALLSTREAM INC		200 WELLINGTON STREETW		TORONTO	ON	M5V3G2
-			GT FIBER SERVICES INC C/O SNC-		7 P T T T T T T T T T T T T T T T T T T			V.,	
		PLAN FIBRE OPTIC CABLE	LAVALIN (NEXACOR)		ATT: TAXATION DEPARTMENT	BOX 610, STATION K	TORONTO	ON	M4P2H1
		HYDRO - DISTRIBUTION LIN	IJ BC HYDRO & POWER AUTHORITY		800-333 DUNSMUIR STREET - 13th FLOOR	PROPERTY TAX DEPARTMENT	VANCDUVER	ВС	V6B5R3
		R/W - POWERLINE	CROWN FEDERAL	*** ** *	641-800 BURRARD STREET	C/O PWGSC, PILT M&C, ATTN D. JEFFERSON		BC	V6Z2V8
5971	NE	71 AVENUE	WATSON, COLIN J		BOX 51		CANDE	BC	VDE1KO

Appendix 2: Tear Sheets

www.saobservecnet

Career Opportunities

Career **Opportunities**



YOUR NEW CAREER WITH BLACK PRESS STARTS HERE

Block Price Media is the leading Morth American focal news changing with questions are areas 80000 following. After 10, 1960 to 10, 1960 t

PUBLISHER (VERNON)

COLLATORS AND INSERTERS (VERNON)

t (belies helder hand critisting, stong renting paper, and poster to believ Meditine. Pios has general labour provious that replies frequent thing up hans the handlag of several access and abentisting acquisitions.

Age of Investment was a support of the Promise account of the Control of the Cont

MULTI-MEDIA EDITOR IVERNONI

s Media is bushing the an exception man, train to a theory issed award or gody inquisiting to instruments pl

MULTI-MEDIA COORDINATOR (PENTICTON)

SASSISTANT BUREAU CHIEF (OKANAGAN)

MULTI-MEDIA SALES CONSULTANT (KELOWNA)

APPLY TENTED WITH TOUR RESUME AND LOVER LETTER TO CAREERS OF BLACKPRESS. CA, BE SURE TO REFERENCE THE JOB AND LOCATION YOU'RE APPLYING FOR PLEASE NOTE ONLY SHORTLISTED APPLICANTS WILL BE CONTACTED

Black Press Media

e information on these vocancles and other regions roughout BC visits www.blackpress.ea/careers

Help Wanted

WANTED CLEANING CREW

for two rental cations at Totem Pole Resort, 7429 Sunnybrae-Canoe Pt. Rd. Tappen, BC

Required Saturdays for July and August 2019 between 11:00 AM (check-out) and 4:00 PM (check-in)

Competitive wages including travel time, cleaning materials supplied

Respond to: 780-940-3135 any time 9am - 11pm or to laurelcowan114 @gmall.com

Services

Financial Services

GET BACK ON TRACKI

TRACKI

redit? Bills? Unem
? Need Money'

ndi if you own you

ms - you qualify
neer Acceptance

Pioneer Acceptance Corp. Member BBB 1-877-987-1420

Medical Health

GET UP TO \$50,000 from the Government of Canada. Do you or someone you know Have any of these Conditions? ADHO, Ancely, Arthritis, Asthma, Cancer, COPD, Depression, Disbelon, D GET UP TO \$50,000

Mailing Address to (604) 739-5600 For Your FREE benefits package

Cleaning Services

Detailed House Cleaning Specialized in move-in & move-out. Weekly bi-weekly & monthly.

monthly. Janitorial & spartment cleaning 250-804-8794

Garden & Lawn

Yard Cleaning, Grass cutting, Garbage Removal 250-804-8784

Handy Persons

Moss Removal From Shingles

· Gutter Cleaning Dump Runs
Pressure Washing

Deck & Fence

Staining · Siding

250-804-5858

Misc Services

House Sitting & Caretaking Services 250-804-8794

Tree Services



LOOKING TO PURCHASE:

Post and Rail Raw Logs Pine - Spruce - Fir

Mobile 250-319-0400

Pets

Livestock

1.5 year old Brown Hens, still laying well, \$4.00 each 250-832-8918

Merchandise for Sale

Farm Equipment

1209 John Deere Movi conditioner in good con llon \$4,500, 250-835-8533

Garage Sales

Blind Bay Multi Fam Garage Sale 2680 Golf Course Dr.

Saturday, June 1st 8:00 a.m. - 3:00 p.m. Aany tamily's participal ing, many treasures!

Zona's Collectibles Estate Sale

Sunday, June 2rd 9:00 a.m. - 3:00 p.m. Many Treasures to be found! Follow the red arrows! No early birds.

Notch Hill Notch Hill
Huge Garage Sale
1421 Greenwood Drivs
(Notch Hill Estates)
Satunday, June 1"
Sunday, June 2"
9:00 a.m. - 5:00 p.m.
Something for
everyona!

Salmon Arm Garage Sale Our Biggest sale Everl 631 Harbour Front Orive NE Lakeside Manor Saturday, June 1* 9.00 a.m. - 2.00 p.m

Salmon Arm Observer! Shuswap Market News

Garden & Lawn Garden & Lawn



 Shavings, Sawdust, Bark Mulch, Wood Chips (bulk/mini bags)

Pets

Able buyer of all your old colns, con collections, Collector COINS, all silver, gold, rare, common, old

money, button. + Todd the Coin Guy (250)-864-3521

Coin Collector Buying Coins, Collections, Olympic Gold & Silver Coins, Rare coins & common silver Coins, paper currency sto. Also, buying ALL, kinds of Gold and Silver, Estato Call Ched 1-259-863-3082

Rentals

Apt/Condo for Rent

Lakeview Manor Apts

Delices 2 bd/m viewing Shuswap Lake in quiet adult, rys, ny, building Close to all amenities

Available July 1st §1300/mo + Hydro 250-833-9148 Refs req-lakevisamanor & lokus net

PICH-UP OR DELIVERY

· Soils • Extra Clean Wheat Straw

Stanley Bland 832-6615 or 833-2449

Pets

PET GROOMING with Michelle Friday All Breeds including Cats Crifters & Large Dogs

nds nocessery 250-832-0604 271A Trans-Can. Hwy. N.E. (across from KFC)

WE ARE BUILT TO HEAL

Misc. Wanted **Garage Sales**

Salmon Arm Garage Sale Unit 30 2751 15th Ave North East Saturday, June 1st 8:30 a.m. - 2:00 p.m Tools, tent, suitcases, household and more!

Salmon Arm **Multi-Family**

Garage Sale 5371 Mayfair Road Saturday, June 1st 9.00 a.m. to 3:00 p.m. Rain or shine

Salmon Arm Multi Family **Garage Sale**

741 16th Street SE Saturday, June 1st 9:00 a.m. - 2:00 p.m

Tappen Garage Sale 1143 Tappen Notch Hill Road Saturday, June 1st

Sunday, June 2nd 9.00 a.m. - 3.00 p.m. Household items No early birds.

Misc. for Sale

Salmon Arm

Salmon Arm Power Tools, steel nd wood extension ladders , 18 ft urninum cance, and 12' surf board with sail. 250-833-4665 Fri-Sunday

Royal Inn of Enderby South East Selmon Arm Bay View Place Townhouses Strata Garage Sale 171 17th Street Salvatay, Lyng 1* 1 bodroom spartment 50/morsh adult building N°P 250-836-9700 Saturday, June 1* 9.00 a.m. - 12.00 p.m. All things you want and need!

Halls/Auditoriums

Gleneden Community Hall For Rent Barquets • Messings
 Weddings • Reumons
 or Just Because?
 250-832-9606
 stenedencommunity ca

Suites, Lower

Blind Bay bedroom all included, king person pref 250-517-0484

Blind Bay Waterfront 2-3 Bedroom ement suite for ren \$1,500 month 250-833-6616

Transportation

Cars - Domestic

1994 Mustang Convertible GT Speed manual, 0,600 Kilometers 40,500 Kilometers Nice condition sking \$6800 OBO Please call: 250-546-0026

Well Rotted Manure 2002 Forester

AWD DX Standard, good care, no accidents, 2 sets tires, roof rack, solid,

great in snow and ico \$2800, 804-9553

Cars - Sports & Imports Vernon

New battery. New brakes, Extra sel of rin Asking \$1500 250-545-1577

Trucks & Vans

2005 Toyota Matrix, 2 sets of tres on rims, FWD \$6,000 cbo 250-608-0094 Legal Notices

Friday, May 31, 2019 A23

12 foot Lung Boat and Trailer No leaks, electric motor & many extras too man

Boats

list. Asking \$1,600 250-832-4490 MS lives here. It's here in our community. Please make a difference by

Legal Notices

1997 Mercedes E420 Automatic 264,000kms

2005 Chev Trail Blazer LT 4x4 Asking \$6,000 OBO 250-608-0094

Transportation Legal

Legal Notices

CRIMINAL RECORD? CRIMINAL HECOHD:
Why suffer Employment
Licensing loss? Iteratif
Business opportunities?
Be embartasted? Think
Criminal Pardon. US
Entry Wave. Record
Purge
File Destruction.
Tree Consultation
1-800-347-2540
accessionalini com



clunteering MS Multiple Sciences

CONTRACTORS

contact Vern: 250-679-2488

Legal Notices

PUBLIC NOTICE PROPOSED ROGERS COMMUNICATIONS RADIOCOMMUNICATIONS FACILITY **TELECOMMUNICATION TOWER**

Rogers is committed to providing Canadian communities high speed wireless voice and data service. To improve service, Rogers is proposing to construct a 20m monopole tower with ancillary radio equipment including two equipment cabinets approximately 2m x 1m at the base of the tower with a perimeter fence of 5m x 5m restricting public access. of the tower with a perimeter renee to aim 3 in tertaining possess.

As part of the public consultation process as required by ISEO (formerly Industry Canada), Rogers's regulator under the Radiocommunications Act. Rogers is inviting the public to comment on the proposed tower location by July 2, 2019. This tower will be fully compliant with ISEO guidelines, as found under the Client Procedure Circulars

TOWER LOCATION: 5790 Canoe Beach Dr NE, Salmon Arm, BC COORDINATES: 50.7537385, -119.2184254

LEGAL: LEGAL: LOT 1 SECTION 5 TOWNSHIP 21 RANGE 9 WEST OF THE

6TH MERIDIAN KAMLOOPS DIVISION YALE DISTRICT PLAN 6297 EXCEPT PLAN


ANY PERSON MAY comment by close of business day on July 2, 2019 with respect to

Rogers Site Reference Number: W4866

ROGERS CONTACT: Medallion Wireless

#150 - 2417 Main Street West Kelowna, BC, V4T 2H8 Tel: 250-878-8831

Fax: 604-469-6838 Email: Feedback@ medallionwireless.com



NC Classifieds. Legal Notices

Chase Creekside Seniors Organization requires contractors to bid on renovations that need to be made to the front of the building at 542 Shuswap Ave, Chase, BC.

For information and plans for the project,

or Ivan: 250-679-2758

Legal Notices

OROGERS

Appendix 3: On-Site Notice



Appendix 4: Comments and Responses



FW: REFERRAL - Rogers Wireless (5790 Canoe Beach Dr NE, Salmon Arm)



MI

Macleod, Ian < Ian.Macleod@fortisbc.com> Wed 6/5, 11:38 AM



Inbox

Rogers Referral.pdf 402 KB

Show all 1 attachments (402 KB) Download

No concerns.

lan

Ian Macleod, AScT | Planning & Design Technologist | FortisBC

1402 McGill Road | Kamloops, BC V2C 1L3 O: 250-371-5003 |

From: OGorman, Krystina < Krystina. OGorman@fortisbc.com>

Sent: Tuesday, June 04, 2019 1:08 PM

To: Macleod, Ian < Ian. Macleod@fortisbc.com>

Subject: REFERRAL - Rogers Wireless (5790 Canoe Beach Dr NE, Salmon Arm)

Property Referral: 2019-719

Hi lan,

Please review the attached / below and provide your comments directly to feedback@medallionwireless.com by July 2, 2019.

If FortisBC Energy Inc. is affected, please copy <u>referrals@fortisbc.com</u> in on your response so that we may update our records.

Thank you,

Krystina O'Gorman
Property Services Clerk
Property Services, FortisBC Energy Inc.
16705 Fraser Hwy, Surrey, BC V4N 0E8
Direct Phone 604-592-8205
Toll Free 1-800-773-7001



This email was sent to you by FortisBC*. The contact information to reach an authorized representative of FortisBC is 16705 Fraser Highway, Surrey, British Columbia, V4N 0E8, Attention: Communications Department. You can unsubscribe from receiving further emails from FortisBC by emailing unsubscribe@fortisbc.com.

*"FortisBC" refers to the FortisBC group of companies which includes FortisBC Holdings. Inc., FortisBC Energy Inc., FortisBC Inc., FortisBC Alternative Energy Services Inc. and Fortis Generation Inc.

This e-mail is the property of FortisBC and may contain confidential material for the sole use of the intended recipient(s). Any review, use, distribution or disclosure by others is strictly prohibited. FortisBC does not accept liability for any errors or omissions which arise as a result of e-mail transmission. If you are not the intended recipient, please contact the sender immediately and delete all copies of the message including removal from your hard drive. Thank you.

Public Consultation Package, Canoe, BC

Tamrakar, Rojina < Rojina. Tamrakar @bchydro.com>

Wed 6/19/2019 3:28 PM

To: Public Notification < feedback@medallionwireless.com >;

Cc:Wong, Allan <Allan.Wong@bchydro.com>;

Hi there,

We've received your Public Consultation Package- Wireless Communications Site at Canoe, BC and have no comment on it.

Thanks & Regards,

Rojina Tamrakar | Property Leasing Services

BC Hydro

333 Dunsmuir St, 13th floor Vancouver, BC V6B 5R3

- P 604 699 9088
- E rojina.tamrakar@bchydro.com

bchydro.com

Smart about power in all we do.

This email and its attachments are intended solely for the personal use of the individual or entity named above. Any use of this communication by an unintended recipient is strictly prohibited. If you have received this email in error, any publication, use, reproduction, disclosure or dissemination of its contents is strictly prohibited. Please immediately delete this message and its attachments from your computer and servers. We would also appreciate if you would contact us by a collect call or return email to notify us of this error. Thank you for your cooperation.

BCHyoroDischimertD5 2 8 15d

Appendix 5: Request for Concurrence

Appendix 5: Sample Resolution

Resolution

Rogers Site: W4866 - Canoe

Proposed Location: 5790 Canoe Beach, Salmon Arm

Coordinates: 50.7537385, -119.2184254

Description: 20m Monopole Wireless Communications Facility

WHEREAS ROGERS Mobile Inc. ("Rogers") proposes to erect a wireless telecommunication tower and accessory structure on certain private lands more particularly described as: 5790 Canoe Beach, Salmon Arm, BC, Coordinates: 50.7537385° N, -119.2184254° W.

AND WHEREAS proponents of telecommunication towers are regulated by Innovation, Science and Economic Development Canada's (ISED), formerly Industry Canada, on behalf of the Government of Canada and as part of their approval, ISED requires proponents to consult with land use authorities as provided for in CPC-2-0-03;

AND WHEREAS Rogers has consulted with the City of Salmon Arm planning staff have no objection to the proposed telecommunications tower;

AND WHEREAS Rogers has consulted with the public by notifying all property owners and occupants in accordance with the City of Salmon Arm's policy "Communication Antenna System Location and Consultation" by notifying residents within 100 metres of the proposed location and provided thirty (30) days for written public comment in addition to posting a notice board on site;

AND WHEREAS there are no significant land use issues identified by the consultation;

NOW THEREFORE BE IT RESOLVED THAT:

- 1. The Clerk be instructed to advise Rogers that:
 - a) Rogers has satisfactorily completed its consultation with the City of Salmon Arm;
 - b) The City of Salmon Arm is satisfied with Rogers' public consultation process and does not require any further consultation with the public; and
 - c) The City of Salmon Arm concurs with Rogers' proposal to construct a wireless telecommunications facility provided it is constructed substantially in accordance with the plans submitted to the City of Salmon Arm.

Item 8.8

CITY OF SALMON ARM

Date: October 15, 2019

Moved: Councillor

Seconded: Councillor

THAT: the 2019 Budget contained in the 2019 – 2023 Financial Plan Bylaw be amended to include an allocation for Fire Hall No. 4 Roof Repairs in the amount of \$11,000.00 funded from the Hydraulic Ladder Rack;

AND THAT: the 2019 Budget contained in the 2019 – 2023 Financial Plan Bylaw be amended to reflect additional funding for the Fire Hall No. 3 Truck Exhaust System in the amount of \$5,000.00 funded from the following:

•	Hydraulic Ladder Rack	\$1,000.00
•	Fire Hose	2,000.00
•	Turnout Gear	2,000.00
		\$5,000.00

AND THAT: the City's Purchasing Policy No. 7.13 be waived in procurement of the supply and installation of the Fire Truck Exhaust system at Fire Hall No. and to authorize the sole sourcing of same to Nederman Canada;

AND THAT: Council award the supply and installation of a new Fire Truck Exhaust System at Fire Hall No. 3 to Nederman Canada in accordance with their quote in the amount of \$16,603.40 plus freight and applicable taxes.

Vote Record

- Carried Unanimously
- □ Carried
- Defeated
- Defeated Unanimously Opposed:
 - □ Harrison
 □ Cannon
 □ Eliason
 □ Flynn
 □ Lavery
 □ Lindgren
 - Wallace Richmond



Date:

October 3, 2019

To:

Mayor Harrison and Members of Council

From:

Chelsea Van de Cappelle, Chief Financial Officer Subject: Fire Department Capital Budget Amendments - 2019

Recommendation

THAT:

The 2019 Budget contained in the 2019 - 2023 Financial Plan Bylaw be amended to include an allocation for Fire Hall No. 4 Roof Repairs in the

amount of \$11,000.00 funded from the Hydraulic Ladder Rack;

AND THAT: The 2019 Budget contained in the 2019 - 2023 Financial Plan Bylaw be amended to reflect additional funding for the Fire Hall No. 3 Truck Exhaust System in the amount of \$5,000.00 funded from the following:

6	Hydraulic Ladder Rack	\$1,000.00
6	Fire Hose	2,000.00
•	Turnout Gear	2,000.00
		\$5,000.00

AND THAT: The City's Purchasing Policy No. 7.13 be waived in procurement of the supply and installation of the Fire Truck Exhaust System at Fire Hall No. 3 and to authorize the sole sourcing of same to Nederman Canada;

AND THAT: Council award the supply and installation of a new Fire Truck Exhaust System at Fire Hall No. 3 to Nederman Canada in accordance with their quote in the amount of \$16,603.40 plus freight and applicable taxes.

Background

It has come to our attention that the roof at Fire Hall No. 4 is experiencing drainage issues and pooling water as a result of a low area on the roof. The lower roof area has been identified as requiring immediate repair (before winter). The remaining roof sections are less critical and are proposed to be repaired within the 2020 budget.

Given the necessity of this project, it has been determined that the Hydraulic Ladder Rack, current 2019 budget of \$12,000.00, could be postponed and the funding redirected to the required roof repairs.

Following the receipt of an updated quote for the Fire Truck Exhaust System at Fire Hall No. 3, it has been determined that there are not sufficient funds available to complete this project. The existing 2019 budget for the Fire Truck Exhaust System is \$15,000.00, requiring an additional \$5,000.00 to complete the project. It is proposed to reallocate funding from the following sources:

•	Hydraulic Ladder Rack	\$1,000.00	(remaining budget after above)
0	Fire Hose	2,000.00	(existing budget \$6,000.00)
•	Turnout Gear	2,000.00 \$5,000.00	(existing budget \$12,500.00)

Fire Hall No. 3 currently utilizes a Nederman System for two (2) of its existing Fire Trucks. The exhaust system is tied with both the Fire Hall and the Fire Trucks to prevent exhaust fumes from entering back into the Fire Hall. The Rescue Truck (Unit. No. 231) purchased in 2018 requires the installation of this exhaust system. As the system is existing and the City is simply adding an additional unit, it is preferred to use Nederman Canada for the required equipment.

Chelsea Van de Cappelle, CPA

City of Salmon Arm Fire Department 141 – Ross Street NE Box 40 Salmon Arm, BC V1E 4N2



Chelsea Van de Cappelle

Director of Finance

Re: 2019 Capital Budget Amendments

It is critical that one section of the roof at Hall 4 be repaired this fall at an estimated cost of \$11,000.00.

(Remaining roof sections, are proposed in 2020 budget)

In addition, we are short funds to complete the Hall 3 exhaust by \$5000.00.

As the required funds are \$16,000.00, I therefore recommend the capital budget amendments funded from the following:

Hydraulic ladder rack - \$12,000.00

Turn out gear - \$2000.00

Hose - \$2000.00

Respectively submitted

Brad Shirley, Fire Chief

Item 8.9

CITY OF SALMON ARM

Date: October 15, 2019

Moved: Councillor

Seconded: Councillor

THAT: the 2019 Budget contained in the 2019 – 2023 Financial Plan Bylaw be amended to include an allocation for the Shaw Centre Chiller Replacement Design in the amount of \$20,000.00 funded from the Shaw Centre Major Maintenance Reserve;

AND THAT: the 2019 Budget contained in the 2019 – 2023 Financial Plan Bylaw be amended to reflect additional Operating funding for the Shaw Centre in the amount of \$38,000.00 funded by a reduction in the SASCU Recreation Centre Operating budget.

Vote Record

- Carried Unanimously
- □ Carried
- Defeated
- □ Defeated Unanimously Opposed:
 - HarrisonCannon
 - □ Eliason
 □ Flynn
 - Lavery
 - □ Lindgren
 - □ Wallace Richmond

SALMONARM

Date: October 3, 2019

To: Mayor Harrison and Members of Council

From: Chelsea Van de Cappelle, Chief Financial Officer

Subject: Shaw Centre and SASCU Recreation Centre Budget Amendments - 2019

Recommendation

THAT: The 2019 Budget contained in the 2019 - 2023 Financial Plan Bylaw be

amended to include an allocation for the Shaw Centre Chiller Replacement Design in the amount of \$20,000.00 funded from the Shaw

Centre Major Maintenance Reserve;

AND THAT: The 2019 Budget contained in the 2019 - 2023 Financial Plan Bylaw be

amended to reflect additional Operating funding for the Shaw Centre in the amount of \$38,000.00 funded by a reduction in the SASCU Recreation

Centre Operating budget.

Background

As per the attached letter from Darby Boyd, General Manager of the Shuswap Recreation Society, he is requesting two (2) 2019 budget amendments. The first is in anticipation of replacing the chillers and the second due to unforeseen operational overages at the Shaw Centre.

The chiller replacement will be proposed with the 2020 budget and prior to undertaking any replacement work, an engineer's design is required. Due to potential time constraints, it is recommended that the design work start in 2019. It is proposed to fund the design from the Shaw Centre Major Maintenance Reserve, which has an approximate balance of \$410,800.00.

In addition, due to a number of unexpected operational costs and lost revenues, the Shaw Centre is operating in a budget deficit of \$42,000.00. As indicated in the attached, the SASCU Recreation Centre is currently operating with an estimated \$38,000.00 budget surplus; which is anticipated to carry through until year-end. As a result, it is recommended that the SASCU Recreation Centre Operating budget of \$647,145.00 be reduced by \$38,000.00 and reallocated to the Shaw Centre Operating budget, currently \$675,630.00.

Chelsea Van de Cappelle, CPA



September 17, 2019

Re: Budget addition request

City of Salmon Arm Box 40 500 2nd Avenue NE Salmon Arm BC V1E 4N2

Attention: City of Salmon Arm Council

Dear Councillors:

We are writing to request a change in our current 2019 budget.

Arena chiller replacement:

During our ice plant shut down this season we were required by Technical Safety BC (TSBC) to test our ammonia chillers after their 20th year of use in the facility. During that testing and the subsequent remediation for the chillers we were informed by TSBC that we would have to close the facility unless we could get an engineer to approve the remediation work. Fortunately, our refrigeration contractors were able to secure an independent approval as required.

As part of our planning for the replacement of the chillers we will require and engineer's recommendation for this replacement. We have received a quote for \$16,400 plus disbursements for the ice plant redesign for new chillers. We have also received a quote for \$2,200 for a plant assessment and energy efficiency recommendation for the plant. Our ice plant represents approximately 70% of the energy use in our facility so this report will provide us with a plan for improving the energy efficiency of our facility.

We would like to request \$20,000 in additional funding in order to initiate the necessary planning for chiller replacement at the Shaw Centre beginning in May of 2020.

Operating budget overages:

In 2019 we have faced a number of challenges and as a result we are \$43,000 over budget at the end of July 2019.

2600 - 10TH AVENUE NE SALMON ARM, BC VIE 254 TEL: 250-832-4044 FAX: 250-833-4656

your link to recreation

The major areas of concern in 2019 are as follows:

- 1. Special Events: BC Hockey had planned to host a Provincial Female hockey camp at the Shaw Centre in April 2019. This event was intended to include housing and food services for the camp. Lost revenues (\$48,000) and the related costs (\$32,000) have resulted in a \$16,000 shortfall in our budget for 2019;
- 2. Administration wages: When we established our budget in 2018, we did not have a candidate for the replacement of our Operations Manager planned for May of 2019. A combination of factors including market value wage rates, recruitment costs and unpaid vacation payables have resulted in costs being \$26,000 over budget. As part of the subsequent planning and cost mitigation for this transition we delayed the hiring of the new Aquatics Manager in the SASCU Recreation Centre resulting in a corresponding budget savings of \$21,000 in that facility. At the time I failed to recognize the cross-facility budget sharing constraints for these accounts:
- 3. Ice equipment maintenance: When we formulated the 2019 budget in the fall of 2018, we were still sourcing out contractors that could perform the required work. The full testing of chillers was identified in ammonia related regulations, but the actual practice was rare. With no industry experience to draw on and contractor uncertainty over the scope of the work required we allowed \$25,000 in our budget for 2019. The completion of this work has put us \$37,000 over budget;

We would like to request \$42,000 in additional funding to cover our unexpected budget shortages for 2019 at the Shaw Centre.

The Shuswap Recreation Society from our Board of Directors through to all our staff and the CSA staff we manage have developed and continue to foster a culture of operating efficiency which usually translates into budget savings. Our budget performance over the past 12 years has been exceptional resulting in a total budgeted savings over that period of \$682,000. In 2018 our annual operations came in \$98,000 under budget including \$60,000 in the Shaw Centre. In the SASCU Recreation Centre for the 2019 budget year we are currently \$38,000 under budget so when considering both operations we are currently only \$3,000 over budget to the end of July. The issues that have arisen in the Shaw Centre have been one time emerging, non-discretionary and unexpected during the original budget planning for 2019. Feel free to contact me should you have any questions or concerns regarding this matter.

Yours truly,

Darby Boyd General Manager

Item 9.1

CITY OF SALMON ARM

Date: October 15, 2019

Moved: Councillor

Seconded: Councillor

THAT: the bylaw entitled City of Salmon Arm Permissive Tax Exemption Bylaw No. 4352 be read a first, second and third time.

Vote Record

- □ Carried Unanimously
- □ Carried
- Defeated
- □ Defeated Unanimously Opposed:

- Harrison Cannon
- Eliason
- Flynn Lavery
- Lindgren
- Wallace Richmond

SALMONARM

To: Mayor Harrison and Members of Council

Date: October 3, 2019

From: Chelsea Van de Cappelle, Chief Financial Officer Subject: Permissive Tax Exemptions - 2020, 2021 and 2022

Recommendation

That Bylaw No. 4352 cited as "City of Salmon Arm Tax Exemption Bylaw No. 4352," be given three readings.

Background

As approved by Council at their Regular Council Meeting held on February 25, 2019, applications for permissive tax exemptions are only required once every three (3) years unless there are significant changes in the Organization (i.e. financial, dissolution, transfer of assets to another body, etc.).

In accordance with the above Resolution, new permissive tax exemption applications were received this year for the taxation years 2020, 2021, and 2022. Pursuant to Section 224 of the Community Charter, adoption of this bylaw will exempt the subject properties from not only the general municipal tax in the amount of \$762,366.50, but also, specified area and parcel taxes in the amount of \$26,252.00 and taxes levied by other governments in the amount of \$428,988.00 (i.e. School, Regional District, Regional Hospital, Library, MFA and BCAA). The City is still responsible for payment of the exempted taxes levied by other governments and the remaining tax base must make up this difference.

It is important to note that statutory exemptions (legislated pursuant to the Community Charter) allow churches and the property they sit on, an automatic, or statutory exemption. Council has historically granted a permissive tax exemption to churches for the remaining property of up to 2 acres. For Societies, Senior Facilities and Sports Clubs, Council has historically permissively exempted all land and improvements, provided they are owned by a charitable, philanthropic or other not-for-profit organization.

Pursuant to Section 227 of the Community Charter, the City of Salmon Arm is required to advertise all properties being considered for a permissive tax exemption and the value of said exemptions. As such, advertisements have/will appear in the Salmon Arm Observer on August 28, September 4, October 2, and October 9, 2019.

The general municipal tax exemption amount of \$762,366.50 represents 4.18% of the City's general municipal tax levy as follows:

Group	Exemption
Churches (see note)	\$ 46,063.50
Non-Profit Societies	392,803.00
Seniors Centres	19,338.00
Other	13,754.00
Sports Clubs	290,408.00
Total	\$ 762,366.50

(Note: Estimate that 50% is a permissive exemption, the remainder is statutorily exempt)

Legislation

Pursuant to Section 224 of the Community Charter, Council has the authority to set the criteria to which tax exemptions are granted and the associated amount. Note: These permissive tax exemptions vary vastly throughout the Province depending on each Community's philosophies and economic conditions.

This bylaw must be adopted by October 31, 2019 to be in effect for the 2020 tax year.

Summary of Applications Received

Please be advised that in reviewing the applications submitted various information was omitted (e.g. budget forecasts, portions of Financial Statements such as the Balance Sheet/Income Statement (or in some cases both), the Organizations were contacted but the information was not provided in all cases. All applications received have been provided to Council. Discussed below are applications that require further review.

Royal Canadian Legion Branch 62

The Royal Canadian Legion Branch 62 (Legion), located at 150 Lakeshore Drive NW, has applied for a Permissive Tax Exemption. The land and improvements are owned by the Salmar Community Association, a registered society in good standing, in accordance with Section 224(2)(a) of the Community Charter. The property is leased to the Legion.

As per the City's policy, exemptions are based on the use of the property. The building is used as a place for seniors to gather for friendship and companionship, including such things as, monthly lunches, cribbage, shuffleboard, memorial services, Christmas parties, reunions, etc. The building also contains a lounge that provides the majority of the revenue for the Legion. As per their application, liquor rate's charged are below market. Over the past two (2) years the Legion has been going through a staffing transition, resulting in a lack of detailed financial records showing donations and bursaries made. The Legion is currently not registered as a Charity, or Society, however has provided more detailed information regarding their services to support a non-profit status.

Bylaw No. 4352 has been prepared to include the Legion for a permissive tax exemption for a three (3) year period. However, it is recommended that it be granted on a one (1) year basis, with the intent that they can reapply in 2020 for 2021 when their financial records are in order.

Should the above recommendation for a one (1) year exemption be granted, the following amendment Motion to Bylaw No. 4352 is required:

That the following property is hereby exempted from taxation for all purposes for the year 2020 the whole of the taxable assessed value of the land and improvements unless otherwise noted:

Lot 1, Plan EPP7412, Section 14, Township 20, Range 10 (150 Lakeshore Drive NW)

Salmon Arm and Shuswap Lake Agricultural Association

The Salmon Arm and Shuswap Lake Agricultural Association (SASLAA), located at 471 10 Avenue SW, 511 5 Avenue SW, 481 5 Avenue SW and 421 5 Avenue SW, has applied for a Permissive Tax Exemption. The property at 471 10 Avenue SW is owned by the City of Salmon Arm and leased to SASLA. The remaining three properties are owned by SASLAA, a registered society in good standing.

In order to qualify under Section 224(2)(a), the Society must establish that it is using the properties for the stated purposes of the Society. The Society's purpose is to operate facilities for promotion, development and education regarding agriculture, industry, sports, recreation and the arts in the community. Note however, there is a portion of the property at 481 5 Avenue SW that is being rented to for-profit business and thus would not qualify under this section.

As per the City's policy, exemptions are based on the use of the property. Majority of the property at 481 5 Avenue SW is being used in accordance with the principal purpose of the Society. However, a portion (6,786 square feet) of the property is being leased/rented to for-profit business and is considered taxable. The estimated annual taxes attributed to the leased space is \$1,900.00. Bylaw No. 4352 has been prepared to exclude this leased area.

Salmon Arm Golf Club Society

The Salmon Arm Golf Club Society (Society), located at 3641 Hwy 97B and 3400 Hwy 97B SE, has applied for a Permissive Tax Exemption. The properties are owned by Salmon Arm Golf Club Holdings Ltd., a wholly owned subsidiary of the Society, and are leased to the Society.

In order to qualify under Section 224(2)(a), the Society must establish that is using the properties for the stated purposes of the Society. The Society's constitution provides that one of its purposes is to operate a public golf course for the benefit of its members and the public at large. Note however, that the restaurant facilities are not included in the Society's purposes and thus would not qualify under this section.

In order to qualify under Section 224(2)(i), the Society must establish that is using all or some of the property (land or improvements) as a "public park" or a "public recreation ground" or for "public athletic or recreational purposes". Open to the public is generally considered to be free or at a nominal cost. Charging market rate fees or membership fees for use of the golf course doesn't qualify in this regard.

The property at 3641 Hwy 97B (18 Hole Championship Golf Course) has historically only been granted an exemption on the 18 Hole Course. The Old Residence, Restaurant, Pro Shop and Club House were considered in competition with other for-profit businesses and were therefore taxable.

Historically, the property at 3400 Hwy 97B SE (9 Hole Heritage Course) was not granted a permissive tax exemption as it was considered in competition with other for-profit businesses.

The City's policy states that non-profit organizations conducting retail and/or commercial activity and charging market rates will be considered in competition with for-profit business and will not be eligible. Based on a review of the fees charged at the Championship Course and the Heritage Course compared to other local golf courses, it appears that they are charging market rates. It is therefore not recommended that a permissive tax exemption be granted for either of the properties.

Bylaw No. 4352 has been prepared to include the Salmon Arm Golf Club Society for a permissive tax exemption on both properties for a three (3) year period.

Should Council wish to remove Salmon Arm Golf Club Society from the permissive tax exemption, the following amendment Motion to Bylaw No. 4352 is required:

That the following properties be removed from Bylaw No. 4352 cited as "City of Salmon Arm Permissive Tax Exemption Bylaw No. 4352":

Lot 1, Plan KAP53805, Section 5, Township 20, Range 9; Lot 1, Plan KAP63581, Section 5,7,8, Township 20, Range 9 except portions attributable to old residence, restaurant, pro shop, lounge, driving range (3641 Hwy 97B SE)

Lot 1, Plan KAP32606, Section 5, Township 20, Range 9 (3400 Hwy 97B SE)

Respectfully submitted,

Van de Cappelle, CPA

Chief Financial Officer

CITY OF SALMON ARM

BYLAW NO. 4352

Being a bylaw to exempt from taxation certain lands and improvements for the years 2020, 2021 and 2022

WHEREAS it is provided by Section 224 of the Community Charter, that the Council may by bylaw exempt from taxation any lands and improvements as therein specified;

AND WHEREAS the Council of the City of Salmon Arm deems it necessary and expedient to exempt from taxation for all purposes, the whole of the taxable assessed value of the land and improvements on certain properties situate within the City of Salmon Arm;

AND WHEREAS Section 224 of the Community Charter provides that every building set apart and in use for public worship and any church hall which Council considers necessary thereto, and the land upon which the building or hall actually stands, shall be exempt from taxation;

AND WHEREAS such area of lands surrounding the church building or hall as may be determined by Council shall be exempt from taxation, such area so exempted to be determined by bylaw in accordance with Subsection 2 (f) of Section 224 of the Community Charter;

NOW THEREFORE the Council of the City of Salmon Arm by affirmative vote of at least two-thirds of all the members thereof enacts as follows:

1. CHURCHES

- a) In addition to the statutory exemption for every building set apart and in use for public worship and the land upon which the building actually stands, all church halls located on the same property or adjacent property owned by the Church or its Trustees shall also be exempted, including the land upon which the halls stand, for the years 2020, 2021, and 2022.
- b) Where the property on which a church is located does not exceed two (2) acres, all such land shall be exempt from taxation for the years 2020, 2021, and 2022.
- c) Where there is a residence located on the same property as a church, the residence and any ancillary buildings and the land upon which the residence and ancillary buildings actually stand, as well as any area of land deemed to be associated with the use and enjoyment of the residential and ancillary buildings, shall be assessed and taxed as residential property for the years 2020, 2021, and 2022.
- d) Where the property on which a church is located exceeds two (2) acres, the area of land exempt from taxation, including the statutory exemption, shall be two (2) acres.

- Lot 2, Plan KAP43284, Section 7, Township 20, Range 9 (3160 10 Avenue SE) Registered Owner and Occupier: The Pentecostal Assemblies of Canada (01049.020)
- Lot 4, KAP51209, Section 18, Township 20, Range 9 (3481 10 Avenue SE)
 Registered Owner and Occupier: Little Mountain Bible Chapel (01181.055)
- Lot A, KAP51918, Section 18, Township 20, Range 9 (3151 6 Avenue NE)
 Registered Owner and Occupier: Shuswap Community Church (01197.020)
- Lot 1, Plan KAP59726, Section 18, Township 20, Range 9 (350 30 Street NE)
 Registered Owner and Occupier: Broadview Evangelical Free Church (01211.001)
- 5. Lot 1, Plan KAP27386, Section 13, Township 20, Range 10 (1981 9 Avenue NE) Registered Owner and Occupier: St. Andrew's Presbyterian Church (01456.001)
- Lot A, Plan KAP32114, Section 9-10, Township 20, Range 10, MHR #86433 (4590 10 Avenue SW) Registered Owner and Occupier: Salmon Arm Mennonite Church (02134.000)
- 7. Lot A, Plan 26295, Section 31, Township 20, Range 9 (3270 60 Avenue NE) Registered Owner and Occupier: Seventh Day Adventist Church (04160.002)
- 8. Plan KAP1794B, Part NE ¼, Section 31, Township 20, Range 9 (6861 50 Street NE) Registered Owner and Occupier: Congregation of the Canoe United Church (04178.000)
- 9. Lot A, Plan KAP27915, Section 24, Township 20, Range 10 (1400 20 Street NE) Registered Owner and Occupier: Church of Jesus Christ of Latter Day Saints in Canada (04436.000)
- Lot 2, Plan KAP1327, Section 24, Township 20, Range 10 (1191 22 Street NE)
 Registered Owner and Occupier: Cornerstone Christian Reformed Church (04437.002)
- Lot A, Plan KAP30544, Section 24, Township 20, Range 10 (1801 30 Street NE)
 Registered Owner and Occupier: Deo Lutheran Church of Salmon Arm (04466.010)
- Lot A, Plan EPP13531, Section 14, Township 20, Range 10 (721 2 Street SE)
 Registered Owner and Occupier: Mt. Ida Jehovah's Witnesses Church
 Congregation (06108.051)
- 13. Lot 1, Plan EPP81986, Section 14, Township 20, Range 10 (170 Shuswap Street SE) Registered Owner and Occupier: The Synod of the Diocese of Kootenay/Anglican Church (St. John the Evangelist Church) (06140.010)

- Lot A, Plan KAP45048, Section 14, Township 20, Range 10 (60 1 Street SE)
 Registered Owner and Occupier: The Roman Catholic Bishop of Kamloops (St. Joseph's Catholic Church) (06163.000)
- 15. Lot A, Plan KAP18580, Section 14, Township 20, Range 10 (450 Okanagan Avenue SE) Registered Owner and Occupier: First United Church Trustees (06244.000)
- Parcel A, Plan KAP4845, Section 14, Township 20, Range 10 (121 Shuswap Street SW) Registered Owner and Occupier: Congregation of Crossroads Free Methodist Church (06444.005)
- 17. Lot 45 46, Plan KAP304, Section 14, Township 20, Range 10 (191 2 Avenue NE) Registered Owner and Occupier: Governing Council Salvation Army (New Hope Church) (06657.001)
- Lot 2, Plan KAP63919, Section 14, Township 20, Range 10 (180 Lakeshore Drive NW) Registered Owner: Lakeshore Village Ltd. (06806.014)
 Occupier: Living Waters Community Church

2. SOCIETIES

- a) The following properties are hereby exempted from taxation for all purposes for the years 2020, 2021 and 2022, the whole of the taxable assessed value of the land and improvements unless otherwise noted:
 - Lot 1, Plan KAP34857, Section 5, Township 20, Range 9 (5850 Auto Road SE)
 Registered Owner and Occupier: BC Society for the Prevention of Cruelty to
 Animals (SPCA) (01008.006)
 - Lot 4, Plan KAP1451, Section 18, Township 20, Range 9 (3110 2 Avenue NE)
 Registered Owner: Provincial Rental Housing (01191.000)
 Occupier: Shuswap Independent Living Association.
 - 3. Part NE ¼, Section 18, Township 20, Range 9, except portion of land on which residence is located (751 Highway 97B NE Haney House)
 Registered Owner: City of Salmon Arm (01226.000)
 Occupier: Salmon Arm Museum and Heritage Association
 - 4. Block 2, Plan KAP1507, Section 13, Township 20, Range 10 (2460 Auto Road SE) Registered Owner and Occupier: Scout Properties (BC/Yukon) (01360.000)
 - Lot 1, KAP44211, Section 13, Township 20, Range 10 (580 14 Street NE)
 Registered Owner and Occupier: Salmon Arm Rescue Unit Society (01455.002)
 - 6. Lot 1, KAP79157, Section 13, Township 20, Range 10 (1051 6 Avenue NE)
 Registered Owner: Interior Health Authority (01455.008)
 Occupier: Good Samaritan Canada (Lutheran Social Services Organization Inc.)

- 7. Lot B, Plan KAP62641, Section 13, Township 20, Range 10 (2660 10 Avenue NE) Registered Owner and Occupier: Shuswap Recreation Society (01493.130)
- Lot 10, Plan KAP3992, Section 15, Township 20, Range 10, Quonset Hut and footprint only (921 17 Street SW)
 Registered Owner: City of Salmon Arm (02256.010)
 Occupier: Salmon Arm Folk Music Society
- 9. Lot 1, Plan KAP36084, Section 33, Township 20, Range 10 (5151 49 Street NW) Registered Owner and Occupier: Gleneden Community Association (03087.000)
- Lot 3, Plan KAP4469, Section 30, Township 20, Range 9 (3690 30 Street NE)
 Registered Owner and Occupier: Salmon Arm Elks Recreation Society (04120.000)
- Lot 1 & 2, Plan KAP2517, Section 6, Township 21, Range 9 (4290 Canoe Beach Dr. NE) Registered Owner: City of Salmon Arm (04425.000)
 Occupier: The Elks Recreation Children's Camp Society of BC
- Lot 1, Plan KAP4310, Section 6, Township 21, Range 9 (7721 36 Street NE)
 Registered Owner: City of Salmon Arm (04426.000)
 Occupier: Shuswap Association for Rowing and Paddling
- 13. Lot 1, Plan KAP74716, Section 24, Township 20, Range 10 (2891 15 Avenue NE) Registered Owner and Occupier: Good Samaritan Canada (Lutheran Social Service Organization) Inc. (04464.015)
- 14. Lot 9, Plan KAP659, Section 24, Township 20, Range 10 (2353 Lakeshore Road NE) Registered Owner and Occupier: The Nature Trust of British Columbia (04512.000)
- 15. Lot 1, Plan KAP42003, Sections 24 and 25, Township 20, Range 10 (3351 Lakeshore Road NE) Registered Owner and Occupier: The Nature Trust of British Columbia (04577.010)
- 16. Lot 1, Plan KAP82540, Section 14, Township 20, Range 10 (520 5 Street SE)
 Registered Owner and Occupier: Shuswap Association for Community Living (06042.000)
- 17. Lot 1, Plan KAP63380, Section 14, Township 20, Range 10 (680 Shuswap Street SE)
 Registered Owner: Provincial Rental Housing Corp. (06100.105)
 Occupier: Shuswap Independent Living Association
- 18. Lot 1, Plan KAP85552, Section 14, Township 20, Range 10 (90 5 Avenue SE) Registered Owner and Occupier: Shuswap Day Care Society (06100.111)
- Lot 1, Plan KAP49181, Section 14, Township 20, Range 10 (51 9 Avenue SE)
 Registered Owner: Provincial Rental Housing Corp. (06110.010)
 Occupier: Shuswap Independent Living Association

- Lot 2, Plan KAP12968, Section 14, Township 20, Range 10 (461 4 Avenue SE)
 Registered Owner and Occupier: Canadian Mental Health Association (06226.001)
- Lot A, Plan KAP13521, Section 14, Township 20, Range 10 (800 Okanagan Avenue SE)
 Registered Owner and Occupier: Shuswap Housing Society (06376.002)
- Lot 1, Plan KAP15603, Section 14, Township 20, Range 10 (981 1 Avenue SE)
 Registered Owner and Occupier: Shuswap Association for Community Living (06376.007)
- Lot 1, Plan KAP52625, Section 14, Township 20, Range 10 (471 10 Avenue SW)
 Registered Owner: City of Salmon Arm (06399.000)
 Occupier: Salmon Arm and Shuswap Lake Agricultural Association
- 24. Lot 1, Plan KAP35473, Section 14, Township 20, Range 10 (541 3 Street SW) Registered Owner: City of Salmon Arm (06400.005) Occupier: Salmon Arm Folk Music Society
- 25. Lot 2, Plan KAP10789, Section 14, Township 20, Range 10 (511 5 Avenue SW) Registered Owner and Occupier: Salmon Arm and Shuswap Lake Agricultural Association (06437.003)
- 26. Lot 3, Plan KAP10789, Section 14, Township 20, Range 10 except portion leased/rented to others (6,786 square feet) (481 5 Avenue SW) Registered Owner and Occupier: Salmon Arm and Shuswap Lake Agricultural Association (06437.004)
- 27. Lot A, Plan KAP45450, Section 14, Township 20, Range 10 (441 3 Street SW)
 Registered Owner and Occupier: The Governing Council of The Salvation Army
 in Canada (06451.000)
- 28. Lot A, Plan KAP16126, Section 14, Township 20, Range 10 (421 5 Avenue SW) Registered Owner and Occupier: Salmon Arm and Shuswap Lake Agricultural Association (06451.001)
- 29. Lot 4, Plan KAS388, Section 14, Township 20, Range 10 (431 Hudson Avenue NE) Registered Owner and Occupier: Canadian Mental Health Association (06536.006)
- 30. Lot 2, Plan KAS388, Section 14, Township 20, Range 10 (433 Hudson Avenue NE) Registered Owner and Occupier: Canadian Mental Health Association (06536.010)
- 31. Lot 3, Plan KAS388, Section 14, Township 20, Range 10 (435 Hudson Avenue NE) Registered Owner and Occupier: Canadian Mental Health Association (06536.015)

- 32. Parcel A, Plan B4232, Section 14, Township 20, Range 10 (70 Hudson Avenue NE)
 Registered Owner: City of Salmon Arm (06665.000)
 Occupier: Shuswap District Arts Council
- Lot 1, Plan KAP25157, Section 14, Township 20, Range 10 except portion leased/rented to others (667 square feet) (360 Alexander Street NE)
 Registered Owner and Occupier: Salmar Community Association (06673.000)
- 34. Lot 2&3, Block 2, Plan KAP393, Section 14, Township 20, Range 10 except portion leased/rented to others (3,564 square feet) (270 Alexander Street NE) Registered Owner and Occupier: Salmon Arm Masonic Holding Society (06693.000)
- 35. Lot 2, Plan KAP13330, Section 14, Township 20, Range 10 (20 Alexander Street NE) Registered Owner and Occupier: Canadian Mental Health Association (06724.001)
- 36. Lot 1, Plan KAP42866 Section 14, Township 20, Range 10 (681 Marine Park Drive NE) Registered Owner and Occupier: Shuswap Family Resource & Referral Society (06757.010)
- 37. Lot A, Plan KAP26245, Section 14, Township 20, Range 10 (461 Beatty Avenue NW) Registered Owner and Occupier: Churches of Salmon Arm Used Goods Society (06762.001)
- Lot 1, Plan KAP39965, Sections 14, 23 and 24, Township 20, Range 10 (1501
 Harbourfront Drive NE)
 Registered Owner and Occupier: The Nature Trust of British Columbia (06800.500)
- 39. Lot 2, Plan KAP39965, Section 14, Township 20, Range 10 (3 Harbourfront Drive NE) Registered Owner and Occupier: The Nature Trust of British Columbia (06800.510)
- 40. Lot 1, Plan KAP85966, Section 14, Township 20, Range 10 (100 Hudson Avenue NW) Registered Owner and Occupier: Salmar Community Association (06812.005)
- 41. Lot 1, Plan EPP7412, Section 14, Township 20, Range 10 (150 Lakeshore Dr. NW) Registered Owner: Salmar Community Association (06836.006) Occupier: Royal Canadian Legion
- 42. Lot 1, Plan KAP34554, Section 14, Township 20, Range 10 (141 Hudson Avenue NW) Registered Owner and Occupier: Salmar Community Association (Parking Lot) (06836.005)
- 43. Parcel A, Plan KAP6924B, Section 14, Township 20 Range 10 (41 Hudson Avenue NW) Registered Owner and Occupier: Shuswap Theatre Society (06839.000)

- 44. Lot 13, Block C, Plan KAP1523, Section 14, Township 20, Range 10 (350 Fraser Avenue NW) Registered Owner and Occupier: Churches of Salmon Arm Used Goods Society (06780.000)
- 45. Lot 14, Block C, Plan KAP1523, Section 14, Township 20, Range 10 (360 Fraser Avenue NW) Registered Owner and Occupier: Churches of Salmon Arm Used Goods Society (06780.001)
- Lot 15, Block C, Plan KAP1523, Section 14, Township 20, Range 10 (380 Fraser Avenue NW) Registered Owner and Occupier: Churches of Salmon Arm Used Goods Society (06780.002)
- 47. Lot 16, Block C, Plan KAP1523, Section 14, Township 20, Range 10 (390 Fraser Avenue NW) Registered Owner and Occupier: Churches of Salmon Arm Used Goods Society (06780.003)
- Lot 2, Plan 34598, Section 14, Township 20, Range 10
 Registered Owner and Occupier: Shuswap Area Family Emergency Society

3. SENIORS

- a) The following properties are hereby exempted from taxation for all purposes for the years 2020, 2021 and 2022, the whole of the taxable assessed value of the land and improvements:
 - Lot 1, Plan 25659, Section 6, Township 21, Range 9 (7330 49 Street NE)
 Registered Owner and Occupier: Canoe Branch Senior Citizens Association (04405.000)
 - Lot 2, Plan KAP85552, Section 14, Township 20, Range 10 (170 5 Avenue SE)
 Registered Owner: City of Salmon Arm (06100.112)
 Occupier: Seniors Fifth Avenue Activity Centre Association
 - 3. Lots 1 & 2, Plan KAP304, Section 14, Township 20, Range 10 (31 Hudson Avenue NE) Registered Owner: City of Salmon Arm (06600.000)
 Occupier: Shuswap Lake Senior Citizens Society

4. OTHER

- a) The following property is exempted from taxation for all purposes for the years 2020, 2021 and 2022, to the extent specifically indicated:
 - Lot 1, Plan KAP53805, Section 5, Township 20, Range 9; Lot 1, Plan KAP63581, Section 5,7,8, Township 20, Range 9 except portions attributable to old residence, restaurant, pro shop, lounge, driving range (3641 Highway 97B SE)
 Registered Owner: Salmon Arm Golf Club Holdings Ltd. (01017.005)

 Occupier: Salmon Arm Golf Club Society
 - Lot 1, Plan KAP32606, Section 5, Township 20, Range 9 (3400 Highway 97B SE)
 Registered Owner: Salmon Arm Golf Club Holdings Ltd. (01017.050)
 Occupier: Salmon Arm Golf Club Society
 - 3. Lot 8, Plan KAP57618, Section 14, Township 20, Range 10 (641 Ross Street NE) Registered Owner: WH Laird Holdings Ltd. (06757.216)
 Occupier: City of Salmon Arm
 - Lot 9, Plan KAP57618, Section 14, Township 20, Range 10 (621 Ross Street NE)
 Registered Owner: WH Laird Holdings Ltd. (06757.218)
 Occupier: City of Salmon Arm

5. ATHLETIC FACILITIES

- a) The following properties are hereby exempted from taxation for all purposes for the years 2020, 2021 and 2022, the whole of the taxable assessed value of the land and improvements:
 - 1. Part NW ¼ Section 4, Township 20, Range 9, MHR#8013 (3200 70 Street SE) Registered Owner: City of Salmon Arm (01004.000) Occupier: Salmon Arm Fish and Game Club
 - Lot A, Plan KAP13513E, Section 18, Township 20, Range 9 (3440 Okanagan Avenue SE) Registered Owner: City of Salmon Arm (01176.010)
 Occupier: Salmon Arm Tennis Club
 - 3. Lot 1, Plan KAP68875, Section 18, Township 20, Range 9 (100 30 Street SE) Registered Owner: City of Salmon Arm (01179.106) Occupier: Shuswap Recreation Society
 - Lot A, Plan KAP62641, Section 13, Township 20, Range 10, (2600 10 Avenue (TCH) NE) Registered Owner: City of Salmon Arm (01493.120)
 Occupiers: Shuswap Recreation Society, Salmon Arm Curling Club, Salmon Arm Lawn Bowling Club and Salmon Arm Horseshoe Club

Tax Exemption Bylaw No. 4352 Page 9

5. Lot 1, Plan KAP45452, Section 14, Township 20, Range 10 (351 - 3 Street SW) Registered Owner: City of Salmon Arm (06452.000)
Occupier: Shuswap Recreation Society

6. SEVERABILITY

If any part, section, sub-section, clause of this bylaw for any reason is held to be invalid by the decisions of a Court of competent jurisdiction, the invalid portion shall be severed and the decisions that it is invalid shall not affect the validity of the remaining portions of this bylaw.

7. ENACTMENT

Any enactment referred to herein is a reference to an enactment of British Columbia and regulations thereto as amended, revised, consolidated or replaced from time to time.

8. EFFECTIVE DATE

This bylaw shall come into full force and effect upon adoption of same.

9. CITATION

This bylaw may be cited as "City of Salmon Arm Tax Exemption Bylaw No. 4352"

READ A FIRST TIME THIS	DAYOF	2019
READ A SECOND TIME THIS	DAYOF	2019
READ A THIRD TIME THIS	DAYOF	2019
ADOPTED BY COUNCIL THIS	DAYOF	2019

 MAYOR
CORPORATE OFFICER

Item 9.2

CITY OF SALMON ARM

Date: October 15, 2019

Moved: Councillor

Seconded: Councillor

THAT: the bylaw entitled City of Salmon Arm Official Community Plan Amendment Bylaw No. 4348 be read a first time.

[OCP4000-40; Cornerstone Christian Reformed Church/Roodzant, E.; 1161 22 Street NE; HC to INS]

Vote Record

- □ Carried Unanimously
- Carried
- Defeated
- Defeated Unanimously

Opposed:

- HarrisonCannon
- Eliason
- □ Flynn
- Lavery
- Lindgren
- □ Wallace Richmond

SALMONARM

TO:

His Worship Mayor Harrison and Members of Council

DATE:

September 30, 2019

SUBJECT:

Official Community Plan Amendment Application No. OCP4000-40

Zoning Amendment Application No. 1154

Legal: Lot 1, Section 24, Township 20, Range 10, W6M, KDYD, Plan KAP81982

Civic: 1161 - 22 Street NE

Owner: Cornerstone Christian Reformed Church

Applicant: Roodzant, E.

MOTION FOR CONSIDERATION

THAT:

A bylaw be prepared for Council's consideration, adoption of which would amend the Official Community Plan Bylaw No. 4000 Land Use Designation of Lot 1, Section 24, Township 20, Range 10, W6M, KDYD, Plan KAP81982 from HC (Commercial – Highway Service / Tourist) to INS (Institutional);

AND THAT:

Pursuant to Section 475 of the Local Government Act, Council has considered this Official Community Plan amendment after appropriate consultation with affected organizations and authorities;

AND THAT:

Pursuant to Section 476 of the Local Government Act, Council has considered this Official Community Plan amendment after required consultation with School District No. 83;

AND THAT:

Pursuant to Section 477 (3) (a) of the Local Government Act, Second Reading of the Official Community Plan bylaw be withheld pending Council's consideration of the amendment in conjunction with:

- 1) The Financial Plans of the City of Salmon Arm; and
- 2) The Liquid Waste Management Plan of the City of Salmon Arm.

AND THAT:

A bylaw be prepared for Council's consideration, adoption of which would amend Zoning Bylaw No. 2303 by rezoning Lot 1, Section 24, Township 20, Range 10, W6M, KDYD, Plan KAP81982 from R-1 (Single Family Residential) to P-3 (Institutional);

AND FURTHER THAT: Final Reading of the Zoning Amendment Bylaw be withheld subject to:

1) Ministry of Transportation and Infrastructure approval; and

2) Adoption of the associated Official Community Plan Amendment Bylaw.

STAFF RECOMMENDATION

THAT:

The motion for consideration be adopted.

PROPOSAL

The 0.113 ha subject parcel is on the corner of 11 Avenue NE and 22 Street NE, directly adjacent to the existing Cornerstone Church development (see Appendix 1). It is designated Commercial – Highway Service / Tourist (HC) in the City's Official Community Plan (OCP) and zoned R-1 (Single Family Residential) in the Zoning Bylaw (Appendix 2 and 3). The purpose of this application is to redesignate and rezone the subject parcel to allow for the consolidation of property and potential future expansion of institutional use. P-3 zone regulations are attached (Appendix 4) for reference.

BACKGROUND

The subject property is located on 22 Street NE, an area close to the Uptown commercial node characterized by residential, commercial and institutional uses. The Zoning Map attached shows the mix of zones in the immediate area, predominantly Residential (R-4 with R-1 and R-5), with Commercial zones further to the east. Adjacent zoning and land uses include the following:

North:

P-3 & R-1

church & residential

East:

C-6

commercial

West: P-3, R-4 & R-5

church & residential

South:

R-1 & P-3

vacant

The residential zoning of the subject property dates back to the 1970's, prior to the construction of the 11 Avenue NE frontage road of the TCH. The subject property is currently vacant, as shown in site photos attached as Appendix 5.

OCP POLICY

The proposed OCP amendment is from HC (Highway Service / Tourist Commercial) to Institutional (INS). The proposed amendment would align with the OCP's Community Services Objectives listed in Section 15.3, including providing institutional uses such as churches within the urban containment boundary, supporting compact communities through convenient access to transportation routes.

Section 475 & 476 - Local Government Act

Pursuant to Sections 475 and 476 of the Local Government Act (optional and mandatory consultation requirements during OCP amendments), the proposed OCP amendments were referred to the following organizations on July 25, 2019:

Adams Lake Indian Band:

No response to date

Neskonlith Indian Band:

Response attached (Appendix 6)

Economic Development Society:

No objections - response attached (Appendix 7)

School District No. 83:

No response to date

(pursuant to Section 476)

Section 477 - Local Government Act

Pursuant to Section 477 of the Local Government Act (adoption procedures for an OCP amendment), prior to Second Reading of the bylaw, Council must consider the proposed OCP amendment in relation to the City's financial and waste management plans. In the opinion of staff, this proposed OCP amendment is largely consistent with both the City's financial and waste management plans.

COMMENTS

Ministry of Transportation and Infrastructure

Preliminary approval has been granted (Appendix 8).

Engineering Department

No concerns with rezoning. Comments attached (Appendix 9).

Fire Department

No Fire Department concerns.

Building Department

No concerns with rezoning.

Planning Department

The surrounding neighbourhood has been undergoing slow development with a mix of older, single family housing and newer condominium, institutional and commercial development, most significantly the uptown SASCU / Askew's location and the 21 Street NE underpass. At present, the subject parcel may be considered less ideal for Highway Service / Tourist Commercial development as presently designated, considering the size of the parcel, the vacant commercial lands within the commercial node established to the east, and the proximity of other institutional uses (including schools) as well as recent residential development.

It should be noted that there have been five OCP amendments in this general area since 2015 involving an amendment to commercial designated land. Including this proposal, if supported, approximately 1.25 hectares of land will have been redesignated from commercial to other (generally residential) land use designations, representing a minor erosion of commercial inventory in this uptown area. Overall however, considering all areas of the City, there has been a net increase of approximately 6 hectares of commercial land over a similar timeframe.

The intended use of subject parcel under application is for future institutional use, likely related to the current *church* use. The ultimate intent is to consolidate the properties to create a single lot for future development options under P-3 zoning. The applicant also anticipates that changing the land use designation as proposed could have some taxation benefits.

Official Community Plan

The OCP's Community Services policies detailed in Chapter 15 is supportive of institutional use, with the General Policies under section 15.3 supporting churches as proposed within the Urban Containment Boundary.


CONCLUSION

The proposed Institutional OCP designation and P-3 zoning of the subject property is consistent with the OCP and is therefore supported by staff.

Chris Larson, MCP

Planning and Development Officer

Keyin Pearson, MCIP, RPP Director of Development Services

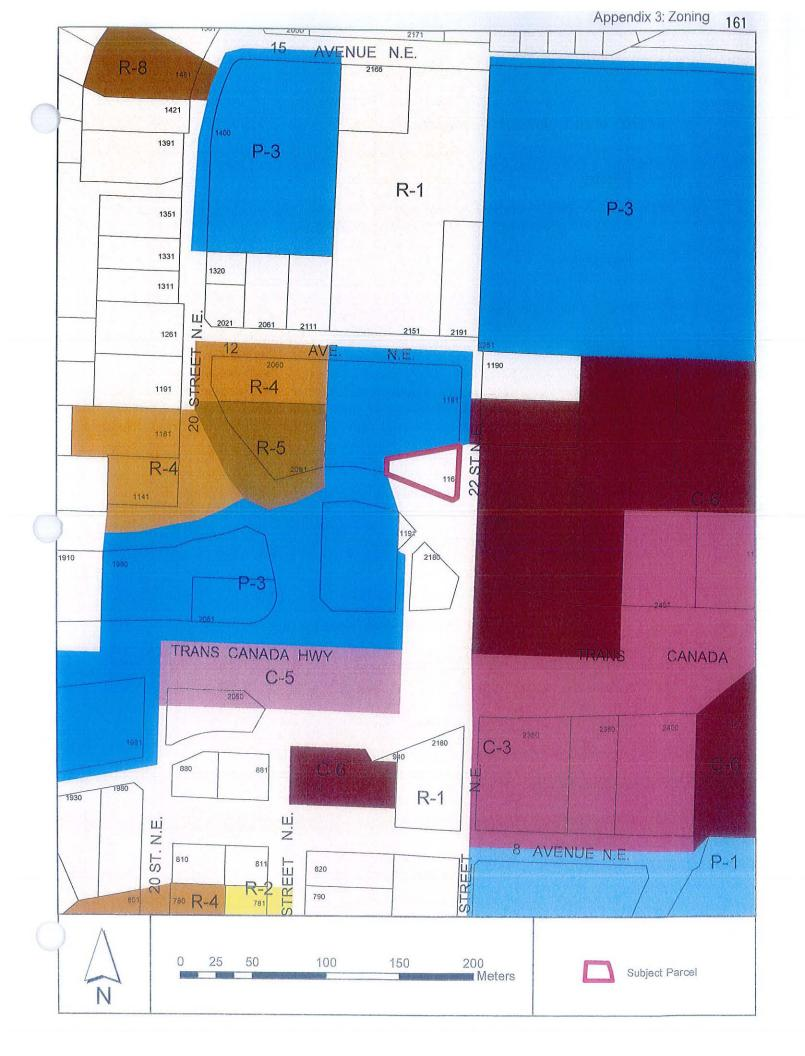


Commercial - H/T

N

ż

STREET



SECTION 26 - P-3 - INSTITUTIONAL ZONE

Purpose

26.1 The P-3 Zone is intended to accommodate uses which are charitable, correctional, educational, governmental, philanthropic or religious in nature.

Regulations

26.2 On a parcel zoned P-3, no building or structure shall be constructed, located or altered and no plan of subdivision approved which contravenes the regulations set out in the P-3 Zone or those regulations contained elsewhere in this Bylaw.

Permitted Uses

- 26.3 The following uses and no others are permitted in the P-3 Zone:
 - .1 assembly hall;
 - .2 churches;
 - .3 commercial daycare facility;
 - .4 cultural facilities;
 - .5 educational facilities, public and private;
 - .6 government offices;
 - .7 home occupation;
 - .8 hospitals and clinics, public and private;
 - .9 public use;
 - .10 public utility;
 - .11 recycling collection site;
 - .12 rest home;
 - .13 accessory use, including church manse and detached portable class rooms.

Maximum Height of Principal Buildings

26.4 The maximum height of the principal buildings shall be 12.0 metres (39.4 feet).

Maximum Height of Accessory Buildings

26.5 The maximum *height* of accessory *buildings* shall be 6.0 metres (19.7 feet).

Maximum Parcel or Site Coverage

26.6 The maximum parcel or site coverage for all buildings and structures shall be 40% of parcel or site area.

#3836

#2735

SECTION 26 - P-3 - INSTITUTIONAL ZONE - CONTINUED

Minimum Parcel Size or Site Area

26.7 The minimum parcel size or site area shall be 465.0 square metres (5,005 square feet).

Minimum Parcel or Site Width

26.8 The minimum parcel or site width shall be 15.0 metres (49.0 feet).

Minimum Setback of Principal and Accessory Buildings

26.9 The minimum setback of the principal and accessory buildings from the:

.1	Front parcel line shall be	6.0 metres (19.7 feet)
.2	Rear parcel line	
	- adjacent to a lane shall be	6.0 metres (19.7 feet)
	- all other cases shall be	1.0 metre (3.3 feet)
.3	Interior side parcel line shall be	3.0 metres (9.8 feet)
.4	Exterior parcel line shall be	6.0 metres (19.7 feet)

Outside Storage

26.10 Outside storage shall not be permitted.

Parking and Loading

26.11 Parking and loading shall be required as per Appendix I.



View of subject parcel east from the corner of 11 Avenue NE and 22 Street NE.



View of subject parcel southeast from 22 Street NE.



Neskonlith Indian Band

743 Chief Neskonlith Drive Box 318, Chase, BC V0E 1M0 T: 250.679.3295 F: 250.679.5306 www.neskonlith.net



NESKONLITH INDIAN BAND PERMIT APPLICATION SUBMISSION REQUIREMENTS

Mail:

The signed and completed Neskonlith Indian Band processing application form with cheque payable to "Neskonlith Indian Band"

Mailing address:

Attn: Referrals Coordinator Neskonlith Indian Band 743 Chief Neskonlith Drive Box 318, Chase, BC VOE 1MO

Email complete application package:

To <u>referrals@neskonilth.net</u> in zipped format, USB device and/or use of a secure FTP site for the following:

Signed and completed Neskonlith Indian Band processing application
Copy of any permit/application relating to the Provincial Heritage Conservation Act
Project description/Referral details (include any previous consultation for this project)
Maps i.e. spatial data must be in ESRI format and include four file types: .shp, .shx, .dbf and .prj for all applicable maps; permit, general location, detailed development and site maps.
Google .kml and .kmz formats will be accepted, with an additional conversion fee of \$65.00
Mailing date of signed and completed Neskonlith Indian Band processing application form with cheque payable to "Neskonlith Indian Band"

^{*}To avoid delays in processing: Please ensure complete information package, along with confirmation of cheque in order to process application.

NESKONLITH INDIAN BAND PERMIT APPLICATION

Applic	ration Date:		W
Applic	ants Name:		
Compa	any Name:		
Conta	ct Information:		NELECTION WOLLD
Projec	t Title:		
Projec	t Location:		
Previo	us consultation? Yes No		
Amen	dment for an existing NIB Permit? Tyes	No	
Sk'atsi	in Resource Service agreement? Tyes (No	permit fee).	No
applic	ocessing Fee \$500.00 to "Neskonlith India ation. de a Conversion Fee of \$65.00 for Spatial		
vpe of	Cultural/Heritage Project:		
	Heritage Inspection		Heritage Related Research Project
	Heritage Investigation		Specify other:
roiect	Type:		
	Commercial/Industrial Development		Agriculture
	Crown Land transfer/sale		Fisheries
	Mining		Forestry
	Oil and Gas		Recreation
	Transportation		Residential Development
	Energy (Hydro, electric, solar or		Riparian
	geothermal)		
	Specify other		
stimat	ted Project Time frame		
Start E	Date:	End Date	:
armits	s obtained for this Project		
	lations:		
Provin	ocial:		
Federa	al:		4
Specif	y other:		
	t State of Land:	Freeze	D'
400	Archaeological site		Riparian
	Previously disturbed-bare		Undisturbed
	Previously disturbed-vegetated		Waterways (seasonal or permanent)
	Privately owned Riparian		

NESKONLITH INDIAN BAND PERMIT APPLICATION

Neskonlith Project Evaluation Guiding Principles

- Secwepemc law, values and principles provide the primary context under which referrals will be evaluated.
- 2. Referrals will be evaluated using a consent-based approach as indicated by the Supreme Court of Canada in the Tsilhqot'in decision.
- Assessments will consider impacts on ecosystem, landscape and watershed levels and will promote proactive management of Secwepemc land and resources from a Secwepemc perspective.
- 4. Decisions will be based on recognition, acceptance and preservation of the following:
 - United Nations Declaration on the Rights of Indigenous Peoples
 - Aboriginal Title and Rights as affirmed in the Supreme Court of Canada's Tsilhqot'in decision
 - Biodiversity Conservation
 - Connectivity and conservation of habitat
 - Cumulative impacts
 - Prevention of adverse impacts to Secwepemcúlecw Lands and Resources
 - Protection of cultural heritage
 - Protection of sensitive or endangered species and their habitat
 - Sustainable prosperity

NESKONLITH INDIAN BAND PERMIT APPLICATION

Permit Terms and Conditions

- The Permit Holder is responsible for ensuring that all persons working on this project are familiar with "Neskonlith Project Evaluation Guiding Principles" see page 3 of application.
- 2. The Permit Holder is required at the outset of the project to develop a communication plan with the NIB Tmicw (Lands) department and band owned "Sk'atsin Resources".
- The Permit Holder will make best efforts to work with Sk'atsin Resources to utilize a qualified NIB representative(s) to assist in conducting this project.
- A representative appointed by the NIB Tmicw (Lands) Department may at any time, inspect and/or review any project being conducted under this Permit.
- In the event, human remains are identified during this project, the Permit Holder must immediately stop work and stabilize disturbance of the remains. Inform the NIB Tmicw (Lands) Department.
- The Permit Holder shall provide the NIB Tmicw (Lands) Department with updated or newly recorded British Columbia Archaeological Site Inventory Form(s) resulting from this project.
- Prior to the Final Report, the Permit Holder will provide the NIB Tmicw (Lands) Department an
 opportunity to review and comment on proposed management recommendations relating to
 any cultural heritage sites and/or environmental concerns identified during this project.
- Implementation and inclusion of editorial comments made by the NIB representatives regarding
 management recommendations and/or any other portion of the project report will be
 negotiated between the Permit Holder and the NIB representative, prior to report finalization.
- 9. All Final Reports are expected to meet or exceed the reporting standards developed by the Provincial Archaeology Branch. If Provincial reporting standards and/or guidelines are not applicable to this project, the Permit Holder is responsible for developing such standards/guidelines in consultation with the NIB's Tmicw (Lands) department.
- 10. The Permit Holder shall provide the NIB Tmicw (Lands) Department, with a copy of any Interim reports and Final Report (include NIB Permit number) for this project, prior to the permit expiration.
- 11. The Permit Holder is required to submit all project documentation such as; field notes, site forms, pictures, interim, and final reports in hardcopy and electronic .pdf format.

Appendix 6

NESKONLITH INDIAN BAND PERMIT APPLICATION

Permit Terms and Conditions cont.

- 12. The need for confidentiality will vary from project to project. Access and use of information contained in the Interim or Final Report may require a separate Confidentiality or Information-Sharing agreement. Therefore, all prospective Project Proponents/Permit Holders are to disclose the nature of proposed investigations and to outline the intended and potential uses of any information gathered.
- Any project related disturbances of archaeological sites/project area must be mitigated (i.e. returned to their pre-existing state) upon completion of the project.
- 14. Permit amendments may be requested in writing on an 'as needed' basis.
- 15. Permit extension applications must be made 30 days prior to the expiry date.
- 16. Failure to comply with any of the above permit conditions, may affect future permit eligibility.

Initial /

Appendix 6

NESKONLITH INDIAN BAND PERMIT APPLICATION

Neskonlith Indian Band Permit Agreement

This Permit will not be considered as consultation or accommodation of our Aboriginal Rights, including Aboriginal Title.

Acceptance of Permit Terms and Conditions:	
As outlined herein, I understand that by signing this document I am entering into a binding agreement.	
Project Proponent/Permit holder:	
Chief Archaeologist:	
Title:	
Company:	
Date:	
Signature:	
Neskonlith Indian Band Approval:	
Name:	
Title:	
Date:	
Signature:	



Sept 13, 2019

City of Salmon Arm PO Box 40 Salmon Arm BC V1E 4N2

Attention:

Kevin Pearson

Director of Development Services

Dear Sir:

Re: OCP Amendment Application No OCP4000-40

The Salmon Arm Economic Development Society (SAEDS) Board of Directors has reviewed the information for the above-noted OCP Amendment Referral to amend the OCP designation of the property located at 1161 22 Street NE, Salmon Arm from Highway Commercial to Institutional and the zoning of the same property from R1 to P3. The Board has no objections to the application, based on the information provided.

We thank you for the opportunity to comment on this OCP Amendment Referral.

Sincerely,

Lana Fitt, Economic Development Manager Salmon Arm Economic Development Society



DEVELOPMENT SERVICES PRELIMINARY BYLAW COMMUNICATION

Your File #: ZON-1154

eDAS File #: 2019-04684

Date: Aug/27/2019

Development Services City of Salmon Arm 500 2nd Avenue NE PO Box 40 Salmon Arm, BC V1E 4N2 Canada

Attention: City of Salmon Arm, Development Services

Re: Proposed Bylaw 4349 for:

Lot 1 Section 24 Township 20 Range 10 W6M KDYD Plan KAP81982

Preliminary Approval is granted for the rezoning for one year pursuant to section 52(3)(a) of the *Transportation Act*.

It is recommended that the City of Salmon Arm consider imposing development cost charges towards intersection improvements (ie. Trans-Canada Highway and 30th Street SE), as warranted.

If you have any questions please feel free to call Tara Knight at (250) 833-3374.

Yours truly,

Tara Knight

Development Officer

SALMONARM

Memorandum from the Engineering and Public Works Department

TO:

Kevin Pearson, Director of Development Services

DATE:

August 16 2019

PREPARED BY:

Matt Gienger, Engineering Assistant

APPLICANT:

Ed Roodzant

SUBJECT:

OFFICIAL COMMUNITY PLAN AMENDMENT APPLICATION NO.

OCP4000-40

ZONING AMENDMENT APPLICATION FILE NO. ZON-1154

LEGAL: CIVIC: Lot 1, Section 24, Township 20, Range 10, W6M KDYD, Plan KAP81982

1161 - 22 Street NE

Further to your referral dated July 25, 2019, we provide the following servicing information. The following comments and servicing requirements are not conditions for OCP or Zoning Applications; however, these comments are provided as a courtesy in advance of any development proceeding to the next stages.

General:

- Full municipal services are required as noted herein. Owner / Developer to comply fully with the requirements of the Subdivision and Development Services Bylaw No 4163. Notwithstanding the comments contained in this referral, it is the applicant's responsibility to ensure these standards are met.
- Comments provided below reflect the best available information. Detailed engineering data, or other information not available at this time, may change the contents of these comments.
- 3. Properties shall have all necessary public infrastructure installed to ensure properties can be serviced with underground electrical and telecommunication wiring upon development.
- 4. Property under the control and jurisdiction of the municipality shall be reinstated to City satisfaction.
- Owner / Developer will be responsible for all costs incurred by the City of Salmon Arm during construction and inspections. This amount may be required prior to construction. Contact City Engineering Department for further clarification.
- Erosion and Sediment Control measures will be required at time of construction. ESC plans to be approved by the City of Salmon Arm.
- 7. At the time of building permit the applicant will be required to submit for City review and approval a detailed site servicing / lot grading plan for all on-site (private) work. This plan will show such items as parking lot design, underground utility locations, pipe sizes, pipe elevations, pipe grades, catchbasin(s), control/containment of surface water, contours (as required), lot/corner elevations, impact on adjacent properties, etc.
- 8. For the off-site improvements at the time of building permit the applicant will be required to submit for City review and approval detailed engineered plans for all off-site construction work. These plans must be prepared by a qualified engineer. As a condition of subdivision /

OFFICIAL COMMUNITY PLAN AMENDMENT APPLICATION NO. OCP4000-40 ZONING AMENDMENT APPLICATION FILE NO. ZON-1154 August 16 2019 Page 2

building permit approval, the applicant will be required to deposit with the City funds equaling 125% of the estimated cost for all off-site construction work.

Roads / Access:

- 22 Street NE, on the subject properties eastern boundary, is designated as Urban Local Road standard, with an ultimate 20.0m road dedication (10.0m on either side of road centerline). Available records indicate that no additional road dedication is required (to be confirmed by BCLS).
- 22 Street NE is currently constructed to an Interim Local Paved Road standard. Upgrading
 to an Urban Local Road standard is required, in accordance with Specification Drawing No.
 RD-2. Upgrading may include, but is not limited to, street lighting. Owner / Developer is
 responsible for all associated costs.
- 11 Avenue NE, on the subject properties southern boundary, is designated as Urban Local Road standard, with an ultimate 20.0m road dedication (10.0m on either side of road centerline). Available records indicate that no additional road dedication is required (to be confirmed by BCLS).
- 4. 11 Avenue NE is currently constructed to an Interim Urban Local Road standard. Upgrading to an Urban Local Road standard is required, in accordance with Specification Drawing No. RD-2. Upgrading may include, but is not limited to, street lighting. Owner / Developer is responsible for all associated costs.
- Owner / Developer is responsible for ensuring all boulevards and driveways are graded at 2.0% towards the existing roadway.
- 6. No driveway access will be permitted onto 11 Avenue NE. Only 1 (one) driveway access will be permitted onto 22 Street NE. Relocation of existing letdown on 22 Street NE is permitted, no closer than 12.0m from intersection of 22 Street NE and 11 Ave NE. All unused driveways shall be removed. Owner / Developer responsible for all associated costs.

Water:

- The subject property fronts a 400mm diameter Zone 2 watermain on 22 Street NE and 250mm diameter Zone 2 watermain on 11 Avenue NE. No upgrades will be required at this time.
- The subject property is to be serviced by a single metered water service (minimum 25mm)
 connection (as per Specification Drawing No. W-10), adequately sized to satisfy the
 proposed use. Water meter will be supplied by the City at the time of building permit. Owner
 / Developer is responsible for all associated costs.

OFFICIAL COMMUNITY PLAN AMENDMENT APPLICATION NO. OCP4000-40 ZONING AMENDMENT APPLICATION FILE NO. ZON-1154 August 16 2019 Page 3

- 3. The subject property is in an area with sufficient fire flows and pressures according to the 2011 Water Study (OD&K 2012).
- 4. Fire protection requirements to be confirmed with the Building Department and Fire Department.

Sanitary:

- The subject property fronts a 150mm diameter sanitary sewer on 22 Street NE. Since this
 section of sanitary sewer is the first run of pipe, has sufficient capacity and no further
 development is anticipated, no upgrades will be required at this time.
- 2. Records indicate that the existing property is not serviced by the City Sanitary System. Subject property is to be serviced by a single sanitary service connection adequately sized (minimum 100mm diameter) to satisfy the servicing requirements of the development. Owner / Developer's engineer may be required to prove that there is sufficient downstream capacity within the existing City Sanitary System to receive the proposed discharge from the development. Owner / Developer is responsible for all associated costs.
- 3. 2180 11 Avenue NE (located directly south of subject property) is not currently able to be serviced by City Sanitary System. Since this parcel is property of the City and no development is anticipated, no extension of the sanitary is required at this time.

Drainage:

- The subject property fronts a 450/525mm diameter storm sewer on 11 Avenue NE. A 600mm diameter storm sewer on 22 Street NE terminates approximately at the subject property's northern boundary. No upgrades or extension will be required at this time.
- Records indicate that the existing property is not serviced by City Storm System.
- An Integrated Stormwater Management Plan (ISMP) conforming to the requirements of the Subdivision and Development Servicing Bylaw No. 4163, Schedule B, Part 1, Section 7 shall be provided.
- 4. Where onsite disposal of stormwater is recommended by the ISMP, an "Alternative Stormwater System" shall be provided in accordance with Section 7.2.
- 5. Where discharge into the Municipal Stormwater Collection System is recommended by the ISMP, this shall be in accordance with Section 7.3. The subject property shall be serviced by a single storm service connection adequately sized (minimum 150mm) to satisfy the servicing requirements of the development. Owner / Developer's engineer may be required to prove that there is sufficient downstream capacity within the existing City Storm System to receive the proposed discharge from the development. All existing inadequate / unused

OFFICIAL COMMUNITY PLAN AMENDMENT APPLICATION NO. OCP4000-40 ZONING AMENDMENT APPLICATION FILE NO. ZON-1154

August 16 2019

Page 4

services must be abandoned at the main. Owner / Developer is responsible for all associated costs.

Geotechnical:

1. A geotechnical report in accordance with the Engineering Departments Geotechnical Study Terms of Reference for: Category A (Building Foundation Design) is required.

Matt Gienger

Engineering Assistant

Jenn Wilson P.Eng., LEED ® AP

City Engineer

CITY OF SALMON ARM

BYLAW NO. 4348

A bylaw to amend "City of Salmon Arm Official Community Plan Bylaw No. 4000"

WHEREAS notice of a Public Hearing to be held by the Council of the City of Salmon Arm in the Council Chambers at City Hall, 500 - 2 Avenue NE, Salmon Arm, British Columbia, on , at the hour of 7:00 p.m. was published in the and , 2019 issue of the Salmon Arm Observer;

AND WHEREAS the said Public Hearing was duly held at the time and place above mentioned;

NOW THEREFORE the Council of the City of Salmon Arm in open meeting assembled enacts as follows:

- 1. "City of Salmon Arm Official Community Plan Bylaw No. 4000" is hereby amended as follows:
 - 1. Re-designate Lot 1, Section 24, Township 20, Range 10, W6M, KDYD, Plan KAP81982 from HC (Commercial Highway Service/Tourist) to INS (Institutional Zone), as shown on Schedule "A" attached hereto and forming part of this bylaw;

2. SEVERABILITY

If any part, section, sub-section, clause of this bylaw for any reason is held to be invalid by the decisions of a Court of competent jurisdiction, the invalid portion shall be severed and the decisions that it is invalid shall not affect the validity of the remaining portions of this bylaw.

3. ENACTMENT

Any enactment referred to herein is a reference to an enactment of British Columbia and regulations thereto as amended, revised, consolidated or replaced from time to time.

4. EFFECTIVE DATE

This bylaw shall come into full force and effect upon adoption of same.

Page 2

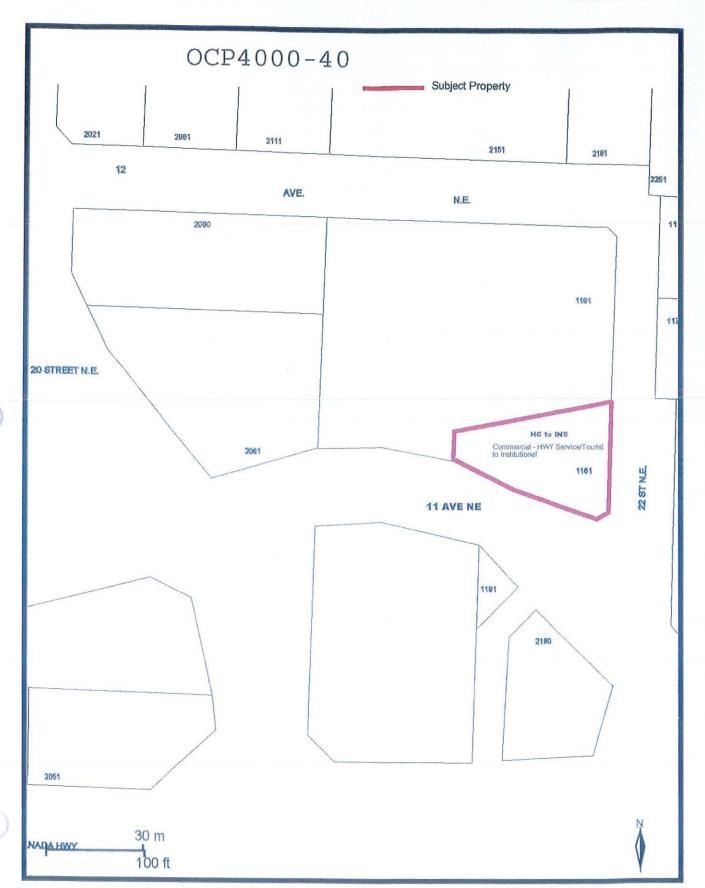
5. CITATION

This bylaw may be cited as "City of Salmon Arm Official Community Plan Amendment	
Bylaw No. 4348".	

Dylaw 140. 4546 .		
READ A FIRST TIME THIS	DAYOF	2019
READ A SECOND TIME THIS	DAYOF	2019
READ A THIRD TIME THIS	DAYOF	2019
ADOPTED BY COUNCIL THIS	DAYOF	2019
		MAYOR
		CORPORATE OFFICER

Page 3

Schedule "A"



THIS PAGE INTENTIONALLY LEFT BLANK

Item 9.3

CITY OF SALMON ARM

Date: October 15, 2019

Moved: Councillor

Seconded: Councillor

THAT: the bylaw entitled City of Salmon Arm Zoning Amendment Bylaw No. 4349 be read a first time;

AND THAT: final reading be withheld subject to:

- 1. Ministry of Transportation and Infrastructure approval; and
- 2. Adoption of the associated Official Community Plan Amendment Bylaw.

[ZON-1154; Cornerstone Christian Reformed Church/Roodzant, E.; 1161 22 Street NE; R-1 to P-3]

Vote Record

- □ Carried Unanimously
- □ Carried
- Defeated
- Defeated Unanimously Opposed:
 - □ Cannon
 □ Eliason
 □ Flynn
 □ Lavery
 □ Lindgren
 - Wallace Richmond

Harrison

CITY OF SALMON ARM

BYLAW NO. 4349

A bylaw to amend "District of Salmon Arm Zoning Bylaw No. 2303"

WHEREAS notice of a Public Hearing to be held by the Council of the City of Salmon Arm in the Council Chambers at City Hall, 500 – 2 Avenue NE, Salmon Arm, British Columbia, on , 2019 at the hour of 7:00 p.m. was published in the and , 2019 issues of the Salmon Arm Observer;

AND WHEREAS the said Public Hearing was duly held at the time and place above mentioned;

NOW THEREFORE the Council of the City of Salmon Arm in open meeting assembled enacts as follows:

1. "District of Salmon Arm Zoning Bylaw No. 2303" is hereby amended as follows:

Rezone Lot 1, Section 24, Township 20, Range 10, W6M, KDYD, Plan KAP81982 from R-1 (Single Family Residential Zone) to P-3 (Institutional Zone), attached as Schedule "A".

2. SEVERABILITY

If any part, section, sub-section, clause of this bylaw for any reason is held to be invalid by the decisions of a Court of competent jurisdiction, the invalid portion shall be severed and the decisions that it is invalid shall not affect the validity of the remaining portions of this bylaw.

3. ENACTMENT

Any enactment referred to herein is a reference to an enactment of British Columbia and regulations thereto as amended, revised, consolidated or replaced from time to time.

4. EFFECTIVE DATE

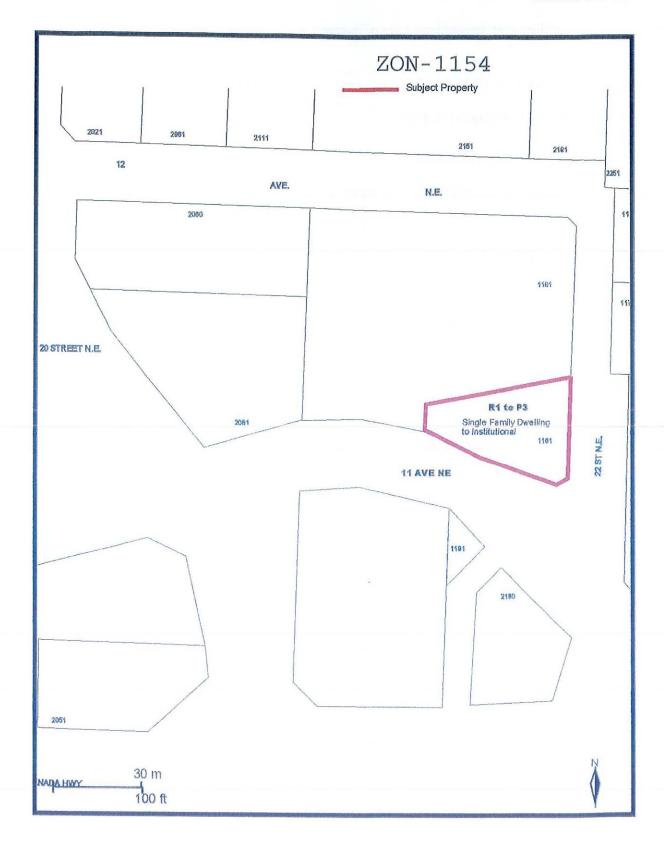
This bylaw shall come into full force and effect upon adoption of same.

City of Salmon Arm Zoning Amendment Bylaw No. 4349

5. CITATION

This bylaw may be cited as "City of	Salmon Arm Zoning Amendment By	law No. 4349"
READ A FIRST TIME THIS	DAYOF	2019
READ A SECOND TIME THIS	DAYOF	2019
READ A THIRD TIME THIS	DAY OF	2019
APPROVED PURSUANT TO SECT. ON THE	ION 52 (3) (a) OF THE TRANSPORTAT DAY OF For Minister of Transportation of	2019
ADOPTED BY COUNCIL THIS	DAYOF	2019
		MAYOR
	CORPO	RATE OFFICER

SCHEDULE "A"



Item 9.4

CITY OF SALMON ARM

Date: October 15, 2019

Moved: Councillor

Seconded: Councillor

THAT: the bylaw entitled City of Salmon Arm Zoning Amendment Bylaw No. 4351 be read a first and second time;

AND THAT: final reading be withheld subject to:

1. Ministry of Transportation and Infrastructure approval.

[ZON-1156; Brown, C. & D. & McDiarmid, I.; 870 10 Street NE; R-1 to R-8]

Vote Record

- Carried Unanimously
- Carried
- Defeated
- □ Defeated Unanimously Opposed:

□ Harrison
□ Cannon
□ Eliason

□ Flynn

□ Lavery

Lindgren

Wallace Richmond

SALMONARM

To: His Worship Mayor Harrison and Members of Council

Date: October 8, 2019

Subject: Zoning Bylaw Amendment Application No. 1156

Legal: Lot A, Section 13, Township 20, Range 10, W6M KDYD, Plan 10397

Civic Address: 870 – 10 Street NE

Owner/Applicant: Nova Capital LTD. / McDiarmid, I.

MOTION FOR CONSIDERATION

THAT: a bylaw be prepared for Council's consideration, adoption of which would amend Zoning

Bylaw No. 2303 by rezoning Lot A, Section 13, Township 20, Range 10, W6M, KDYD, Plan

10397 from R-1 (Single Family Residential Zone) to R-8 (Residential Suite Zone);

AND THAT: Final reading of the zoning amendment bylaw be withheld subject to Ministry of

Transportation & Infrastructure approval.

STAFF RECOMMENDATION

THAT: The motion for consideration be adopted.

PROPOSAL

The subject parcel is located at 870 – 10 Street NE (Appendix 1 and 2) and is under subdivision application (SUB-19.18) to create one new lot and a remainder. A proposed sketch plan of the subdivision (Appendix 3) has been provided. The proposal is to rezone the parcel from R-1 (Single Family Residential) to R-8 (Residential Suite) to permit the development a secondary suite on each of the proposed parcels.

BACKGROUND - SECONDARY SUITES

The parcel is designated High Density Residential in the City's Official Community Plan (OCP), and zoned Single Family Residential (R-1) in the Zoning Bylaw (Appendix 4 & 5). The subject parcel is located in the downtown residential neighbourhood close to McGuire Lake Park and the hospital, largely comprised of R-1 zoned parcels (as well as some R-4 and R-7 parcels) containing single family dwellings. There are currently five R-8 zoned parcels within the proximity of the subject parcel. If a high density residential development and zoning were proposed, the maximum number of dwelling units permitted with R-5 Zoning would be 15 units on the existing 1,555 m² parcel, assuming gross parcel area.

With subdivision, the existing single family dwelling would be retained on the proposed Remainder Lot, while a new parcel would be created as shown in the attached sketch plan (Appendix 3). Site photos are attached as Appendix 6.

Also with subdivision, a 455 square metre new parcel would have potential to meet the conditions for the development of a secondary suite within a new single family dwelling (but not a detached suite), while the 1,100 square metre Remainder may have potential to meet the conditions for the development of a detached suite. These parcel areas referred to are conceptual at this stage and do not factor in required road and lane dedications.

COMMENTS

MOTI

Preliminary approval has been granted.

Engineering Department

No concerns with rezoning. Full comments to be provided with application SUB-19.18.

Building Department

Building Permit required and BC Building Code requirements must be met to construct a secondary suite.

Fire Department

No concerns.

Ì

Planning Department

Policy 8.3.25 of the OCP provides for the consideration of secondary suites in all Residential (High, Medium, and Low) designated areas via a rezoning application, subject to compliance with the Zoning Bylaw and the BC Building Code. Based on parcel area, the subject property has potential to meet the conditions for the development of a secondary suite including a detached suite, with sufficient space for additional off-street parking stalls.

While the parcel is well suited to a higher density residential development ideally with R-4 or R-5 zoning, the proposed R-8 zoning of the subject parcel is consistent with the OCP and is therefore supported by staff. Any new development will require a building permit and will be subject to the Subdivision and Development Servicing Bylaw, applicable Development Cost Charges, as well as meeting Zoning Bylaw and BC Building Code requirements.

Prepared by: Chris Larson, MCP Planning and Development Officer

Reviewed by: Kevin Pearson, MCIP, RPP Director of Development Services

birector of Bevelopment dervices





0 5 10 20 30 40 Meters

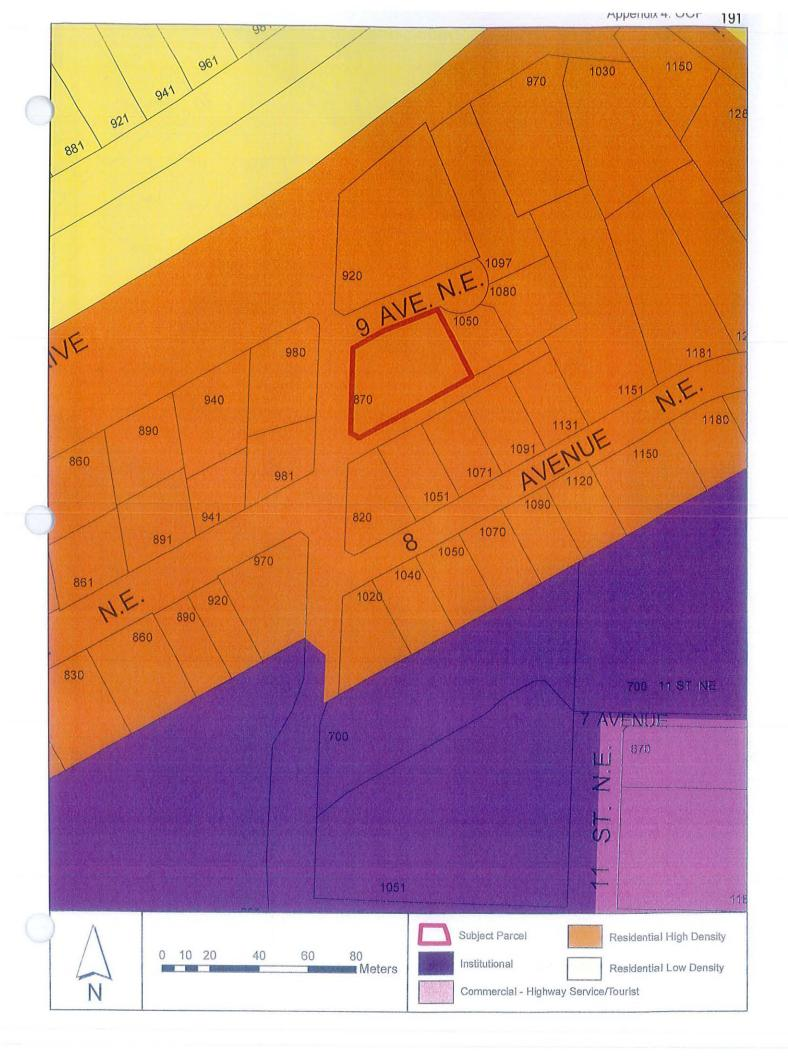


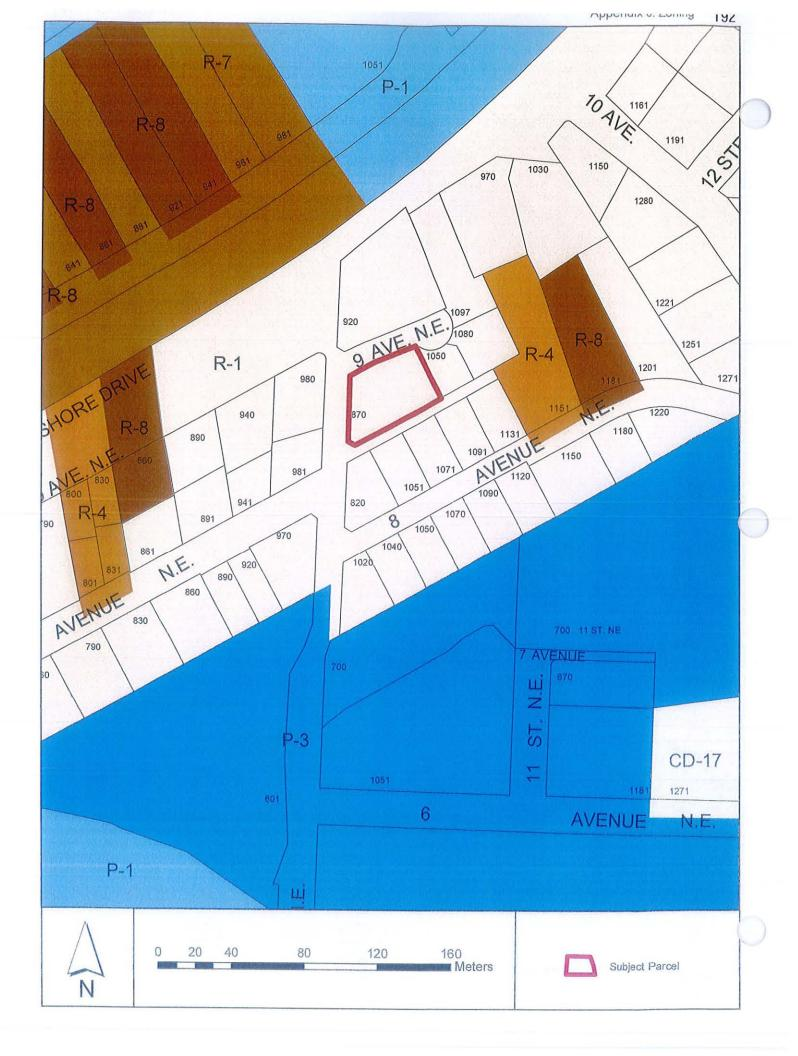
Subject Parcel

BCLS

Our File: 362-19

Fb: raw







View of subject parcel looking southeast from 10 Street NE and 9 Avenue NE.



View northeast from 10 Street NE and 8 Avenue NE.

CITY OF SALMON ARM

BYLAW NO. 4351

A bylaw to amend "District of Salmon Arm Zoning Bylaw No. 2303"

WHEREAS notice of a Public Hearing to be held by the Council of the City of Salmon Arm in the Council Chambers at City Hall, 500-2 Avenue NE, Salmon Arm, British Columbia, on , 2019 at the hour of 7:00 p.m. was published in the and , 2019 issues of the Salmon Arm Observer;

AND WHEREAS the said Public Hearing was duly held at the time and place above mentioned;

NOW THEREFORE the Council of the City of Salmon Arm in open meeting assembled enacts as follows:

1. "District of Salmon Arm Zoning Bylaw No. 2303" is hereby amended as follows:

Rezone Lot A, Section 13, Township 20, Range 10, W6M, KDYD, Plan 10397 from R-1 (Single Family Residential Zone) to R-8 (Residential Suite Zone), attached as Schedule "A".

2. SEVERABILITY

If any part, section, sub-section, clause of this bylaw for any reason is held to be invalid by the decisions of a Court of competent jurisdiction, the invalid portion shall be severed and the decisions that it is invalid shall not affect the validity of the remaining portions of this bylaw.

3. ENACTMENT

Any enactment referred to herein is a reference to an enactment of British Columbia and regulations thereto as amended, revised, consolidated or replaced from time to time.

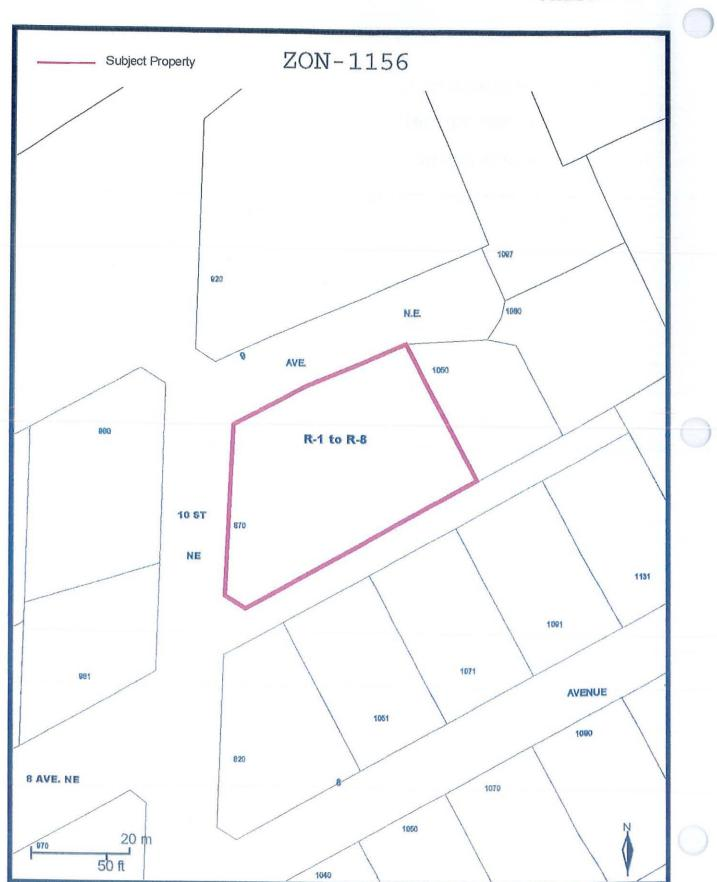
4. EFFECTIVE DATE

This bylaw shall come into full force and effect upon adoption of same.

5. CITATION

This bylaw may be cited as "City of Saln	non Arm Zoning Amendment	Bylaw No. 4351"
READ A FIRST TIME THIS	DAYOF	2019
READ A SECOND TIME THIS	DAYOF	2019
READ A THIRD TIME THIS	DAYOF	2019
APPROVED PURSUANT TO SECTION 5 ON THE	52 (3) (a) OF THE TRANSPORT DAY OF	'ATION ACT 2019
	For Minister of Transportation	on & Infrastructure
ADOPTED BY COUNCIL THIS	DAYOF	2019
		MAYOR
	CORI	PORATE OFFICER

SCHEDULE "A"



Item 9.5

CITY OF SALMON ARM

Date: October 15, 2019

Moved: Councillor

Seconded: Councillor

THAT: the bylaw entitled City of Salmon Arm Zoning Amendment Bylaw No. 4355 be read a first and second time;

AND THAT: final reading be withheld subject to:

1. Ministry of Transportation and Infrastructure approval.

[ZON-1158; Larson, A. & F.; 531 5 Street SE; R-1 to R-8]

Vote Record

- □ Carried Unanimously
- □ Carried
- □ Defeated
- □ Defeated Unanimously

Opposed:

- HarrisonCannon
- □ Eliason
- □ Flynn
- □ Lavery
- Lindgren
- □ Wallace Richmond

CITY OF SALMONARM

To:

His Worship Mayor Harrison and Members of Council

Date:

September 29, 2019

Subject:

Zoning Bylaw Amendment Application No. 1158

Legal:

Lot 1, Section 14, Township 20, Range 10, W6M, KDYD, Plan

EPP86105

Civic:

531 5 Street SE

Owner/Applicant: Larson, A. & F.

MOTION FOR CONSIDERATION

THAT:

a bylaw be prepared for Council's consideration, adoption of which would amend Zoning Bylaw No. 2303 by rezoning Lot 1, Section 14, Township 20, Range 10, W6M, KDYD, Plan EPP86105 from R-1 (Single Family Residential Zone) to R-8

(Residential Suite Zone):

AND THAT:

Final reading of the zoning amendment bylaw be withheld subject to Ministry of

Transportation & Infrastructure approval.

STAFF RECOMMENDATION

THAT:

The motion for consideration be adopted.

PROPOSAL

The subject parcel is located at 531 5 Street SE (Appendix 1 and 2) and is currently vacant. The proposal is to rezone the parcel from R-1 (Single Family Residential) to R-8 (Residential Suite) to permit the construction and use of a secondary suite in a new single family dwelling (Appendix 3).

BACKGROUND

The subject parcel is designated High Density Residential in the City's Official Community Plan (OCP) and zoned R-1 (Single Family Residential) in the Zoning Bylaw (Appendix 4 & 5). The subject parcel is located in the downtown residential area of the City (within Residential Development Area A, the highest priority area for development), south of City Hall and Fletcher Park, largely comprised of parcels containing single family dwellings and associated accessory buildings, as well as R-5 zoned parcels with larger multi-dwelling buildings. There are no R-8 zoned parcels within the vicinity of the subject parcel.

The subject parcel meets the conditions as specified to permit a secondary suite within the proposed R-8 zone, and at just under 700 square metres in area and 15 m in parcel width, it does not meet the requirements (minimum 700 square metres and 20 m wide) to permit a detached suite. Site photos are attached (Appendix 6). The intent of the applicant is to develop a conforming secondary suite within a new single family dwelling (Appendix 3).

Secondary Suites

Policy 8.3.25 of the OCP provides for the consideration of secondary suites in all Residential designated areas via a rezoning application, subject to compliance with the Zoning Bylaw and the BC Building Code. Based on parcel area and width, the subject property has potential to meet the conditions for the development of a secondary suite, including sufficient space for an additional off-street parking stall.

COMMENTS

Ministry of Transportation and Infrastructure

Preliminary approval has been granted.

Engineering Department

No engineering concerns.

Building Department

Building Permit required and BC Building Code will apply. No concerns with proposed zoning.

Fire Department

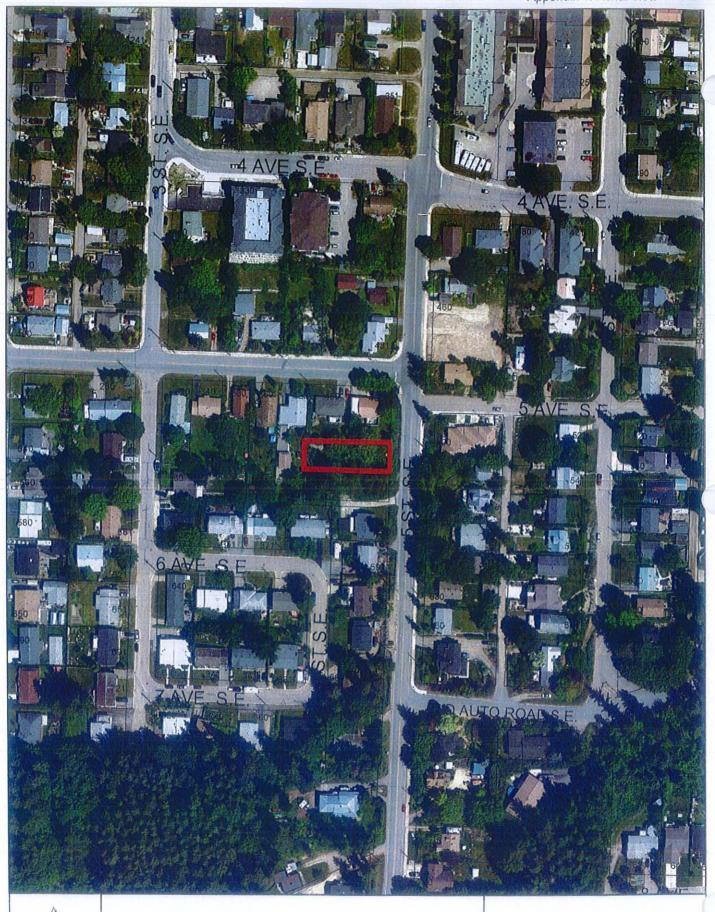
No concerns.

Planning Department

The proposed R-8 zoning of the subject parcel is consistent with the OCP and is therefore supported by staff. The plans submitted indicate that all R-8 Zone requirements can be met, including the provision of onsite parking, and that the building currently under construction substantially aligns with development patterns in the area. Development of a secondary suite would require a building permit and will be subject to meeting Zoning Bylaw and BC Building Code requirements.

Prepared by: Chris Larson, MCP Planner, Development Services

Reviewed by: Kevin Pearson, MCIP, RPP Director of Development Services





0 20 40 80 120 160 Meters



Subject Parcel

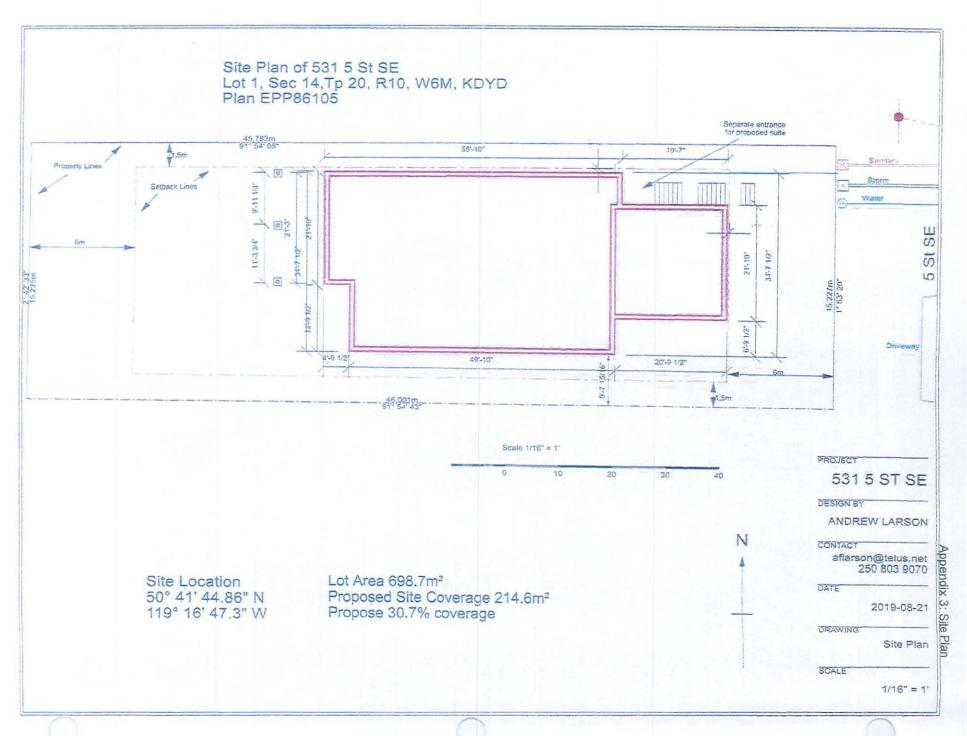


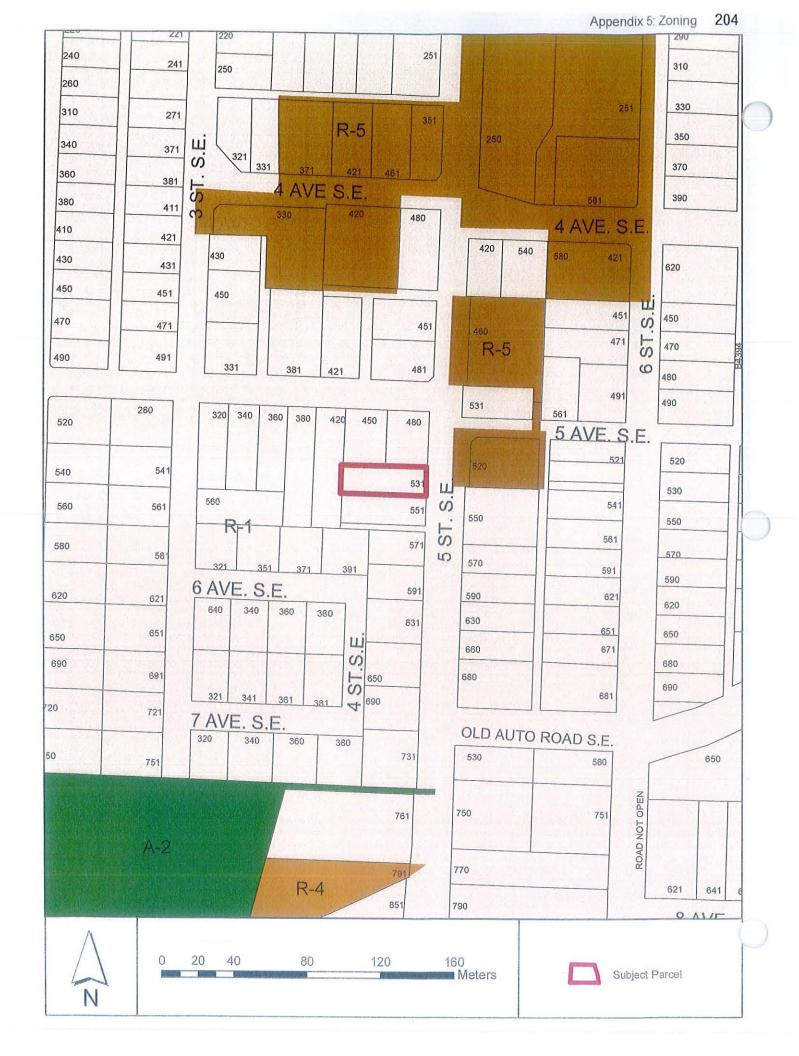



0 5 10 20 30 40 Meters



Subject Parcel







View of subject parcel looking southwest from 5 Street SE.



View of subject parcel looking northwest from 5 Street SE.

CITY OF SALMON ARM

BYLAW NO. 4355

A bylaw to amend "District of Salmon Arm Zoning Bylaw No. 2303"

WHEREAS notice of a Public Hearing to be held by the Council of the City of Salmon Arm in the Council Chambers at City Hall, 500 – 2 Avenue NE, Salmon Arm, British Columbia, on , 2019 at the hour of 7:00 p.m. was published in the and , 2019 issues of the Salmon Arm Observer;

AND WHEREAS the said Public Hearing was duly held at the time and place above mentioned;

NOW THEREFORE the Council of the City of Salmon Arm in open meeting assembled enacts as follows:

1. "District of Salmon Arm Zoning Bylaw No. 2303" is hereby amended as follows:

Rezone Lot 1, Section 14, Township 20, Range 10, W6M, KDYD, Plan EPP86105 from R-1 (Single Family Residential Zone) to R-8 (Residential Suite Zone), attached as Schedule "A".

2. SEVERABILITY

If any part, section, sub-section, clause of this bylaw for any reason is held to be invalid by the decisions of a Court of competent jurisdiction, the invalid portion shall be severed and the decisions that it is invalid shall not affect the validity of the remaining portions of this bylaw.

3. ENACTMENT

Any enactment referred to herein is a reference to an enactment of British Columbia and regulations thereto as amended, revised, consolidated or replaced from time to time.

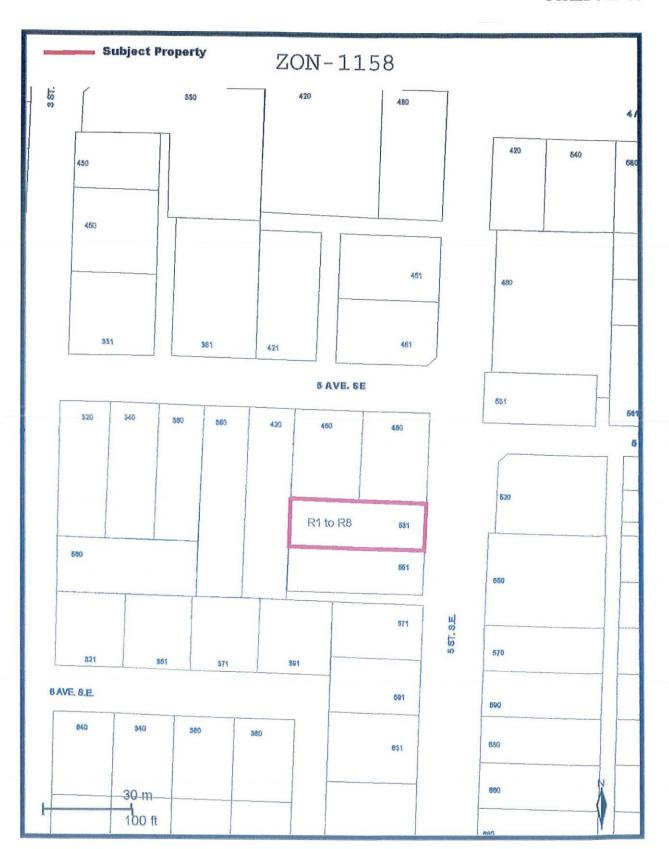
4. EFFECTIVE DATE

This bylaw shall come into full force and effect upon adoption of same.

5. CITATION

This bylaw may be cited as "City of Salmon Arm Z	Zoning Amendment Bylaw N	o. 4355"
READ A FIRST TIME THIS	DAYOF	2019
READ A SECOND TIME THIS	DAYOF	2019
READ A THIRD TIME THIS	DAYOF	2019
APPROVED PURSUANT TO SECTION 52 (3) (a) O ON THE	F THE TRANSPORTATION A DAY OF	АСТ 2019
For Minister of Transportation & Infrastructure		
ADOPTED BY COUNCIL THIS	DAYOF	2019
	CORPORATE	MAYOR OFFICER

SCHEDULE "A"



Item 10.1

CITY OF SALMON ARM

Date: October 15, 2019

Moved: Councillor

Seconded: Councillor

THAT: the bylaw entitled City of Salmon Arm Official Community Plan Amendment Bylaw No. 4345 be read a second time;

AND THAT: Pursuant to Section 475 of the Local Government Act, Council has considered this Official Community Plan amendment after appropriate consultation with affected organizations and authorities;

AND THAT: Pursuant to Section 476 of the Local Government Act, Council has considered this Official Community Plan amendment after required consultation with School District No. 83;

AND THAT: Pursuant to Section 477 (3) (a) of the Local Government Act, Final Reading of the Official Community Plan bylaw be withheld pending Council's consideration of the amendment in conjunction with:

- 1) The Financial Plans of the City of Salmon Arm; and
- 2) The Liquid Waste Management Plan of the City of Salmon Arm.

[OCP4000-39; Muto Holdings Ltd.; 130 Shuswap Street SE; INS to HDR]

Vote Record Carried Unanimously Carried Defeated Defeated Opposed:

- □ Cannon
 □ Eliason
 □ Flynn
 □ Lavery
 □ Lindgren
- □ Wallace Richmond

Harrison

CITY OF SALMONARM

TO:

His Worship Mayor Harrison and Members of Council

DATE:

August 27, 2019

SUBJECT:

Official Community Plan Amendment Application No. OCP4000-39

Zoning Amendment Application No. 1153

Legal:

Lot 2, Section 14, Township 20, Range 10, W6M, KDYD, Plan 28506

Civic:

130 Shuswap Street SE Owners/Applicant: Muto Holdings LTD.

MOTION FOR CONSIDERATION

THAT:

A bylaw be prepared for Council's consideration, adoption of which would amend the Official Community Plan Bylaw No. 4000 Land Use Designation of Lot 2, Section 14, Township 20, Range 10, W6M, KDYD, Plan 28506 from INS (Institutional) to HDR (High Density Residential);

AND THAT:

Pursuant to Section 475 of the Local Government Act, Council has considered this Official Community Plan amendment after appropriate consultation with affected organizations and authorities:

AND THAT:

Pursuant to Section 476 of the Local Government Act. Council has considered this Official Community Plan amendment after required consultation with School District No. 83;

AND THAT:

Pursuant to Section 477 (3) (a) of the Local Government Act, Second Reading of the Official Community Plan bylaw be withheld pending Council's consideration of the amendment in conjunction with:

- 1) The Financial Plans of the City of Salmon Arm; and
- 2) The Liquid Waste Management Plan of the City of Salmon Arm.

AND THAT:

A bylaw be prepared for Council's consideration, adoption of which would amend Zoning Bylaw No. 2303 by rezoning Lot 2, Section 14, Township 20, Range 10, W6M, KDYD, Plan 28506 from P-3 (Institutional) to R-5 (High Density Residential);

AND FURTHER THAT: Final Reading of the Zoning Amendment Bylaw be withheld subject to:

- 1) Ministry of Transportation and Infrastructure approval; and
- 2) Adoption of the associated Official Community Plan Amendment Bylaw.

STAFF RECOMMENDATION

THAT:

The motion for consideration be adopted;

PROPOSAL

The subject parcel is located at 130 Shuswap Street NE, just south of the Trans Canada Highway (Appendices 1 and 2). It is designated Institutional (INS) in the City's Official Community Plan (OCP) and zoned P-3 (Institutional) in the Zoning Bylaw (Appendix 3 and 4). The parcel is currently vacant (site photos are attached as Appendix 5).

The purpose of this application is to amend the OCP and rezone the subject parcel to accommodate a multi family residential use. As discussed in more detail, a high density land use designation is deemed to be the most appropriate designation of the OCP.

The Zoning Map attached shows the mix of zones in the immediate area, predominantly Residential and Institutional (R-1, R-4, and R-5, as well as P-3), with Commercial zones to the north and further west. Land uses adjacent to the subject parcel include the following:

North: Residential (R-1 Single Family and R-5 High Density Residential beyond) South: Institutional (P-3 Institutional with R-1 Single Family Residential beyond)

East: Residential (R-1 Single Family Residential)

West: Institutional (P-3 Institutional with C-2 Commercial beyond)

A conceptual site plan (Appendix 6) has been submitted to illustrate the development proposal featuring 10 residential units in the form of two 4-plex buildings and a duplex building. While the details of the attached plans are not final, they represent the intent of the applicant at this time and would be subject to detailed review at the Development Permit stage.

If rezoned to R-5, a form and character residential development permit application would be required prior to development to address building forms, site plan, lot grading, and landscaping designs. A Development Permit application would be reviewed by City staff, the Design Review Panel, and then by Council for consideration of approval.

Staff note that preliminary analysis indicates that site configuration may present challenges in achieving the development scenario as indicated by the applicant. Some form of underground or under-building parking may be required to meet parking requirements at the proposed density. Additionally, a screened refuse/recycling area would be required. Site plans submitted at the development permit stage would be required to address such requirements.

OCP POLICY

The proposed OCP amendment from Institutional (INS) to HR (High Density - Residential) would place the subject parcel in Residential Development Area A, considered the highest priority for development. The proposed amendment would align with the OCP's Urban Residential Objectives listed in Section 8.2 and the Urban Residential Policies listed in Section 8.3, including providing a variety of housing types, providing housing options, and supporting compact communities. In terms of siting, the proposal appears aligned with OCP Siting Policies under Section 8.3.19, including good access to transportation routes, recreation, community services, and utility servicing.

Section 475 & 476 - Local Government Act

Pursuant to Sections 475 and 476 of the Local Government Act (consultation during OCP amendments), the proposed OCP amendments were referred to the following organizations on July 8, 2019:

Adams Lake Indian Band: Neskonlith Indian Band: Economic Development Society: School District No. 83: (pursuant to Section 476) No response to date No response to date No response to date No response to date

Section 477 - Local Government Act

Pursuant to Section 477 of the Local Government Act (adoption procedures for an OCP amendment), prior to Second Reading of the bylaw, Council must consider the proposed OCP amendment in relation to the City's financial and waste management plans. In the opinion of staff, this proposed OCP amendment is largely consistent with both the City's financial and waste management plans.

COMMENTS

Ministry of Transportation & Infrastructure

MOTI has granted preliminary approval (Appendix 7).

Engineering Department

Servicing information provided to applicant in advance of any future development (Appendix 8).

Staff note that the parcel does not currently have a vehicular access to Shuswap Street, a designated Urban Arterial, and that future vehicular access will not be permitted by the City Engineer.

Building Department

Potential limiting distance concerns. BC Building Code applies.

Fire Department

No concerns.

Planning Department

The surrounding neighbourhood has been undergoing slow development with a mix of older, single family housing and newer condominium, institutional and commercial development. The subject parcel is located in an area well-suited for higher density residential development featuring sidewalks and transit routes, being within close walking distance of the commercial City Centre. As noted, the High Density - Residential (HD) designation in the City's Official Community Plan (OCP) supports the proposed development scenario, which in the opinion of staff aligns with broad OCP policies.

The maximum residential density permitted under R-5 zoning is 100 dwelling units per hectare of land. As the subject property is 0.105 hectares in area, the maximum permitted density would be 10 dwelling units. With a density bonus under R-5 zoning, the maximum density is 130 units per hectare, or 13 units, with a potential height increase to 15 m. The minimum residential density permitted under R-5 zoning is 3 units in the form of a triplex. The applicant is currently proposing a 10 unit development subject to a Development Permit application.

Table 1 - R-5 Zoning Analysis (0.105 hectare area)

	R-5 Permitted/Required	R-5 with Bonus	Proposed
Density	10 units	13 units	10 units
Height	12 m	15 m	tbd
Parcel Coverage	55 %	70 %	tbd
Setback – front	5 m	5 m	tbd
Setback - interior side	2.4 m	2.4 m	tbd
Setback - rear	5 m	5 m	tbd
Parking	12	16	tbd
Small Car Spaces	20 % (2)	20 % (3)	tbd

Considering the proposed development concept, a 10 unit development would be required to provide 12 parking stalls. The provision of on-site parking is practical and necessary, as the opportunity for on-street parking at this site is very limited. With Shuswap Street designated as an Urban Arterial road and expected to carry greater traffic flows into the future, access from development is expected to be kept at a minimum under the provisions of the Subdivision and Development Servicing Bylaw.

If rezoned as proposed, a form and character development permit application would be required prior to development. Detailed site plans, building renderings, a landscape plan provided by a landscape architect, and a lot grading plan submitted at the development permit stage are all required. Specific details regarding building design including heights, and site planning including the requisite screened refuse/recycling area, fencing and landscaping have not yet been determined.

Staff note that as vehicular access will not be permitted to Shuswap Street, the site configuration presented by the applicant's preliminary site plan would not be feasible. Parking and access details eliminating access to Shuswap Street would be required with a Development Permit application. Parking areas are required to meet the standards specified in the Zoning Bylaw, including hard surfacing, grading, drainage, and delineation (painted lines) of parking spaces.

CONCLUSION

The proposed High Density - Residential (HR) OCP land use designation and R-5 zoning of the subject properties is consistent with OCP residential policy, and is therefore supported by staff.

Prepared by: Chris Larson, MCP Planning and Development Officer

Reviewed by: Kevin Pearson, MCIP, RPP Director of Development Services



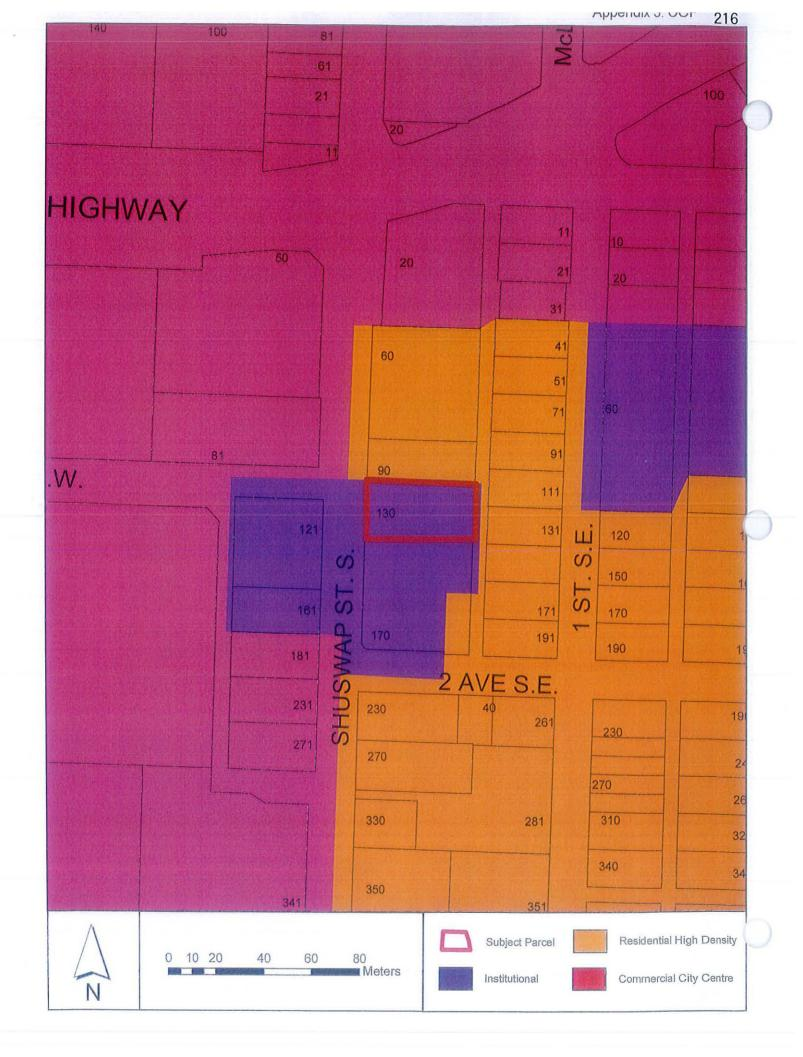
W

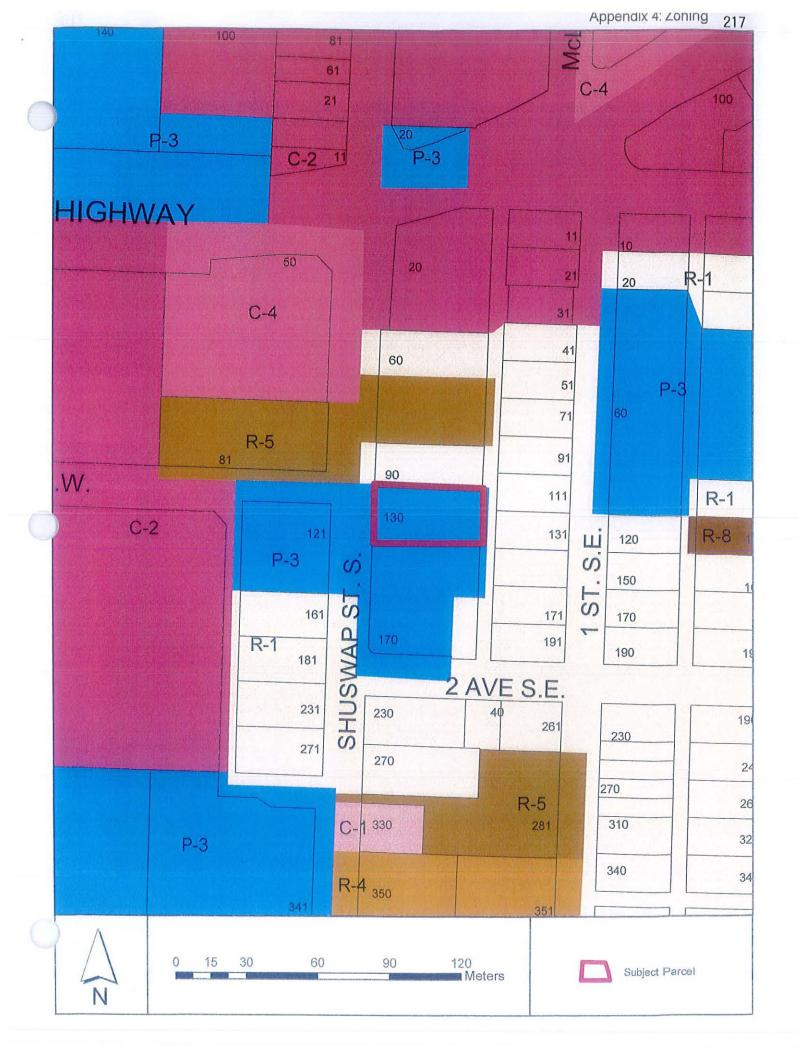
0 15 30 60 90 120 Meters



Subject Parcel






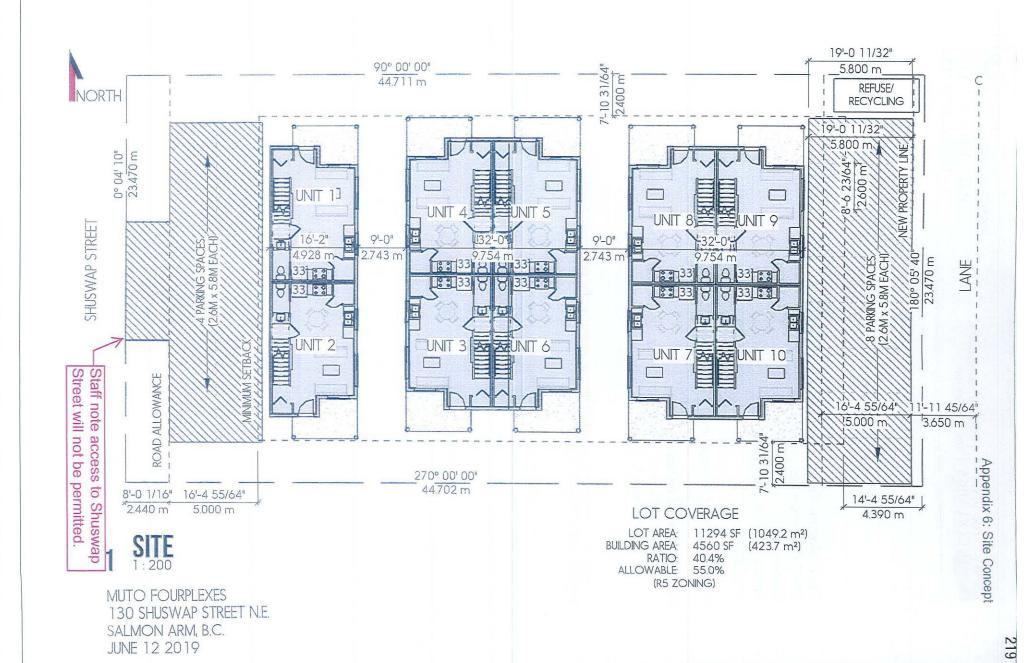




View of subject property looking south-west from lane.



View of subject property looking south-east from Shuswap Street.



Appendix 7: MOTI DEVELOPMENT SERVICES PRELIMINARY BYLAW COMMUNICATION

Your File #: ZON-1153

eDAS File #: 2019-03817

Date: Jul/16/2019

City of Salmon Arm, Development Services 500 2nd Avenue NE PO Box 40 Salmon Arm, BC V1E 4N2 Canada

Attention: City of Salmon Arm, Development Services

Re: Proposed Bylaw 4346 for:

Lot 2, Section 14, Township 20, Range 10 W6M, KDYD, Plan 28506

130 Shuswap Street SE, Salmon Arm

Preliminary Approval is granted for the rezoning for one year pursuant to section 52(3)(a) of the *Transportation Act*.

It is recommended that the City of Salmon Arm consider imposing development cost charges towards intersection improvements with the Trans-Canada Highway, as warranted.

If you have any questions please feel free to call Tara Knight at (250) 833-3374. Yours truly,

Tara Knight

Development Officer

Local District Address

Salmon Arm Area Office

Bag 100

850C 16th Street NE

Salmon Arm, BC V1E 4S4

Canada

Phone: (250) 712-3660 Fax: (250) 833-3380

Appendix 8: Engineering Comments

SALMONARM

Memorandum from the Engineering and Public Works Department

TO:

Kevin Pearson, Director of Development Services

DATE:

2 August 2019

PREPARED BY:

Chris Moore, Engineering Assistant

OWNER:

Muto Holdings Ltd. Inc. No. BC0235957, 381 HWY 97B NE.

Salmon Arm, BC V1E 1X5

SUBJECT:

OFFICIAL COMMUNITY PLAN AMENDMENT APPLICATION NO. OCP4000-39

ZONING AMENDMENT APPLICATION FILE NO. ZON-1153

LEGAL:

Lot 2, Section 14, Township 20, Range 10, W6M KDYD, Plan 28506

CIVIC:

130 Shuswap Street SE

Further to your referral dated July 5 2019, we provide the following servicing information. The following comments and servicing requirements are not conditions for OCP or Zoning Applications; however, these comments are provided as a courtesy in advance of any development proceeding to the next stages.

General:

- 1. Full municipal services are required as noted herein. Owner / Developer to comply fully with the requirements of the Subdivision and Development Services Bylaw No 4163. Notwithstanding the comments contained in this referral, it is the applicant's responsibility to ensure these standards are met.
- 2. Comments provided below reflect the best available information. Detailed engineering data, or other information not available at this time, may change the contents of these comments.
- 3. Properties shall have all necessary public infrastructure installed to ensure properties can be serviced with underground electrical and telecommunication wiring upon development.
- 4. Property under the control and jurisdiction of the municipality shall be reinstated to City satisfaction.
- 5. Owner / Developer will be responsible for all costs incurred by the City of Salmon Arm during construction and inspections. This amount may be required prior to construction. Contact City Engineering Department for further clarification.
- 6. Erosion and Sediment Control measures will be required at time of construction. ESC plans to be approved by the City of Salmon Arm.
- 7. At the time of building permit the applicant will be required to submit for City review and approval a detailed site servicing / lot grading plan for all on-site (private) work. This plan will show such items as parking lot design, underground utility locations, pipe sizes, pipe elevations, pipe grades, catchbasin(s), control/containment of surface water, contours (as required), lot/corner elevations, impact on adjacent properties, etc.
- 8. For the off-site improvements at the time of building permit the applicant will be required to submit for City review and approval detailed engineered plans for all off-site construction work. These plans must be prepared by a qualified engineer. As a condition of building permit approval, the applicant will be required to deposit with the City funds equaling 125% of the estimated cost for all off-site construction work.

OFFICIAL COMMUNITY PLAN AMENDMENT APPLICATION NO. OCP4000-39 ZONING AMENDMENT APPLICATION FILE NO. ZON-1153

2 August 2019 Page 2

Roads / Access:

- Shuswap Street, on the subject properties western boundary, is designated as an Urban Arterial Road standard, with an ultimate 25.0m road dedication (12.5m on either side of road centerline). Although the City only requires an Interim total of 20.0m of road dedication (10.0m on either side of road centerline) at this time, all building setbacks will be required to conform to the ultimate 25.0m cross section. Available records indicate that no additional road dedication is required (to be confirmed by BCLS).
- Shuswap Street is currently constructed to an Interim Urban Arterial Road standard.
 Upgrading to the current Urban Interim Arterial Road standard is required, in accordance
 with Specification Drawing No. RD-4. Upgrading may include, but is not limited to, street
 lighting and underground hydro and telecommunications. Owner / Developer is responsible
 for all associated costs.
- 3. The Lane on the subject properties eastern boundary, is designated as a Lane standard, requiring 7.3m road dedication (3.65m on either side of lane centerline). Available records indicate that 0.65m of additional road dedication is required (to be confirmed by a BCLS).
- 4. The Lane is currently constructed to a Lane standard. No upgrades are anticipated at this time.
- 5. As Shuswap Street is designated as an Arterial Road and is a significant connection between 10 Avenue and the TCH, no vehicular access onto Shuswap Street will be permitted.

Water:

- 1. The subject property fronts a 200mm diameter Zone 1 watermain on Shuswap Street. No upgrades will be required at this time.
- The subject property is to be serviced by a single metered water service connection, installed in a pit at property line (as per Specification Drawing No. W-11), adequately sized to satisfy the proposed use. Water meter will be supplied by the City at the time of building permit, at the Owner / Developer's cost.
- 3. Records indicate that the existing property is serviced by a 19mm service from the 200mm diameter watermain on Shuswap Street. All existing inadequate / unused services must be abandoned at the main. Owner / Developer is responsible for all associated costs.
- 4. Fire protection requirements to be confirmed with the Building Department and Fire Department.

Sanitary:

 The subject property fronts a 200mm diameter sanitary sewer on Shuswap Street and partially fronts a 150mm diameter sanitary sewer on the Lane on the east property line. Upgrading this sanitary 150mm diameter sewer to 200mm diameter is required.

OFFICIAL COMMUNITY PLAN AMENDMENT APPLICATION NO. OCP4000-39 ZONING AMENDMENT APPLICATION FILE NO. ZON-1153

2 August 2019

Page 3

- 2. The subject property is to be serviced by a single sanitary service connection adequately sized (minimum 100mm diameter) to satisfy the servicing requirements of the development. Owner / Developer is responsible for all associated costs.
- Records indicate that the existing property is serviced by a 100mm service from the sanitary sewer located in the Lane on the eastern property line. All existing inadequate/unused services must be abandoned at the main. Owner / Developer is responsible for all associated costs.

Drainage:

- 1. The site does not front on an enclosed storm sewer system.
- An Integrated Stormwater Management Plan (ISMP) conforming to the requirements of the Subdivision and Development Servicing Bylaw No. 4163, Schedule B, Part 1, Section 7 shall be provided.
- 3. Where onsite disposal of stormwater is recommended by the ISMP, an "Alternative Stormwater System" shall be provided in accordance with Section 7.2.
- 4. Where discharge into the Municipal Stormwater Collection System is recommended by the ISMP, this shall be in accordance with Section 7.3. The subject property shall be serviced by a single storm service connection adequately sized (minimum 150mm) to satisfy the servicing requirements of the development. Owner / Developer's engineer is to identify a suitable existing City storm sewer to receive the proposed discharge from the development and offsite extension of the City storm sewer will be required. Owner / Developer is responsible for all associated costs.

Geotechnical:

1. A geotechnical report in accordance with the Engineering Departments Geotechnical Study Terms of Reference for: Category A (Building Foundation Design) is required.

Chris Moore

Engineering Assistant

enn Wilson P.Eng., LEED ® AP

City Engineer



Sept 13, 2019

City of Salmon Arm PO Box 40 Salmon Arm BC V1E 4N2

Attention:

Kevin Pearson

Director of Development Services

Dear Sir:

Re: OCP Amendment Application No OCP4000-39

The Salmon Arm Economic Development Society (SAEDS) Board of Directors has reviewed the information for the above-noted OCP Amendment Referral to amend the OCP designation of the property located at 130 Shuswap Street SE, Salmon Arm, from Industrial to High Density Residential. The Board has no objections to the application, based on the information provided.

We thank you for the opportunity to comment on this OCP Amendment Referral.

Sincerely,

Lana Fitt, Economic Development Manager Salmon Arm Economic Development Society



CITY OF SALMON ARM

BYLAW NO. 4345

A bylaw to amend "City of Salmon Arm Official Community Plan Bylaw No. 4000"

WHEREAS notice of a Public Hearing to be held by the Council of the City of Salmon Arm in the Council Chambers at City Hall, 500 - 2 Avenue NE, Salmon Arm, British Columbia, on , at the hour of 7:00 p.m. was published in the and , 2019 issue of the Salmon Arm Observer;

AND WHEREAS the said Public Hearing was duly held at the time and place above mentioned;

NOW THEREFORE the Council of the City of Salmon Arm in open meeting assembled enacts as follows:

- 1. "City of Salmon Arm Official Community Plan Bylaw No. 4000" is hereby amended as follows:
 - 1. Re-designate Lot 2, Section 14, Township 20, Range 10, W6M, KDYD, Plan 28506 from INS (Institutional) to HDR (High Density Residential), as shown on Schedule "A" attached hereto and forming part of this bylaw;

2. SEVERABILITY

If any part, section, sub-section, clause of this bylaw for any reason is held to be invalid by the decisions of a Court of competent jurisdiction, the invalid portion shall be severed and the decisions that it is invalid shall not affect the validity of the remaining portions of this bylaw.

3. ENACTMENT

Any enactment referred to herein is a reference to an enactment of British Columbia and regulations thereto as amended, revised, consolidated or replaced from time to time.

4. EFFECTIVE DATE

This bylaw shall come into full force and effect upon adoption of same.

CORPORATE OFFICER

5. CITATION

This bylaw may be cited as "City of Salmon Arm Official Community Plan Amendment Bylaw No. 4345".

READ A FIRST TIME THIS	9th	DAY OF	September	2019
READ A SECOND TIME THIS		DAY OF		2019
READ A THIRD TIME THIS		DAY OF		2019
ADOPTED BY COUNCIL THIS		DAY OF		2019
				MAYOR

Page 3

Schedule "A"



THIS PAGE INTENTIONALLY LEFT BLANK

Item 10.2

CITY OF SALMON ARM

Date: October 15, 2019

Moved: Councillor

Seconded: Councillor

THAT: the bylaw entitled City of Salmon Arm Zoning Amendment Bylaw No. 4347 be read a second time.

[ZON-1153; Muto Holdings Ltd.; 130 Shuswap Street SE; P-3 to R-5]

Vote Record

- □ Carried Unanimously
- □ Carried
- □ Defeated
- □ Defeated Unanimously

Opposed:

- □ Harrison
 □ Cannon
 □ Eliason
 □ Flynn
- □ Lavery
 □ Lindgren
- Wallace Richmond

CITY OF SALMON ARM

<u>BYLAW NO. 4347</u>

A bylaw to amend "District of Salmon Arm Zoning Bylaw No. 2303"

WHEREAS notice of a Public Hearing to be held by the Council of the City of Salmon Arm in the Council Chambers at City Hall, 500 – 2 Avenue NE, Salmon Arm, British Columbia, on , 2019 at the hour of 7:00 p.m. was published in the and , 2019 issues of the Salmon Arm Observer;

AND WHEREAS the said Public Hearing was duly held at the time and place above mentioned;

NOW THEREFORE the Council of the City of Salmon Arm in open meeting assembled enacts as follows:

1. "District of Salmon Arm Zoning Bylaw No. 2303" is hereby amended as follows:

Rezone Lot 2, Section 14, Township 20, Range 10, W6M, KDYD, Plan 28506 from P-3 (Institutional) to R-5 (High Density Residential), as shown on Schedule "A" attached hereto and forming part of this bylaw;

2. SEVERABILITY

If any part, section, sub-section, clause of this bylaw for any reason is held to be invalid by the decisions of a Court of competent jurisdiction, the invalid portion shall be severed and the decisions that it is invalid shall not affect the validity of the remaining portions of this bylaw.

3. ENACTMENT

Any enactment referred to herein is a reference to an enactment of British Columbia and regulations thereto as amended, revised, consolidated or replaced from time to time.

4. EFFECTIVE DATE

This bylaw shall come into full force and effect upon adoption of same.

City of Salmon Arm Zoning Amendment Bylaw No. 4347

5. CITATION

This bylaw may	y be cited as "Ci	tv of Salmon	Arm Zoning	Amendment B	vlaw No. 4347"
, ,		-,			J

READ A FIRST TIME THIS	9th	DAY OF	September	2019
READ A SECOND TIME THIS		DAY OF		2019
READ A THIRD TIME THIS		DAY OF		2019
APPROVED PURSUANT TO SECTION THE	ON 52 (3) (a) O	F THE TRANSI DAY OF	PORTATION A	CT 2019
	For Min	uister of Transpo	ortation & Infra	structure
ADOPTED BY COUNCIL THIS		DAYOF		2019
				MAYOR
		ı	CORPORATE	OFFICER

SCHEDULE "A"



Item 10.3

CITY OF SALMON ARM

Date: October 15, 2019

Moved: Councillor

Seconded: Councillor

THAT: the bylaw entitled City of Salmon Arm Taxiway Charlie Temporary Borrowing Bylaw No. 4344 be read a final time.

Vote Record

- □ Carried Unanimously
- □ Carried
- Defeated
- □ Defeated Unanimously

Opposed:

- Harrison
- Cannon
- Eliason
- Flynn
- Lavery
- Lindgren
- Wallace Richmond

CITY OF SALMONARM

To:

Mayor Harrison and Members of Council

Date:

September 4, 2019

From:

Chelsea Van de Cappelle, Chief Financial Officer

Subject:

Shuswap Regional Airport Taxiway Charlie

Recommendation:

THAT:

The Certificate of Sufficiency regarding the City of Salmon Arm Taxiway Charlie

Loan Authorization Bylaw No. 4289 be received;

AND THAT: Bylaw No. 4289 cited as the "City of Salmon Arm Taxiway Charlie Loan

Authorization Bylaw No. 4289", be reconsidered and adopted;

AND THAT: Council approve borrowing from the Municipal Finance Authority of BC, as part of the 2020 Spring Borrowing Session, \$845,000.00 as authorized through the "City of Salmon Arm Taxiway Charlie Loan Authorization Bylaw No. 4289" and that the Columbia Shuswap Regional District be requested to consent to our borrowing over a twenty (20) year term and include the borrowing in a Security Issuing

Bylaw;

AND THAT: Bylaw No. 4344 cited as the "City of Salmon Arm Taxiway Charlie Temporary

Borrowing Bylaw No. 4344", be given three (3) readings.

Background:

As outlined in the attached Certificate of Sufficiency, the number of Elector Responses requesting Council not to proceed with the borrowing \$845,000.00 for the construction of Taxiway Charlie and related works does not meet the minimum requirements. As a result, Council may now adopt Loan Authorization Bylaw No. 4289.

And further Council may pass a Security Issuing Resolution pursuant to Section 182 of the Community Charter to allow the City to access the long term bond market in the Spring of 2020. Access to the long term bond market is undertaken by the Municipal Finance Authority (MFA) twice annually (Spring and Fall) and consequently the City will fund the project utilizing the temporary borrowing provisions (Section 181) of the Community Charter. Due to notification deadlines of both the MFABC and CSRD, the City will be unable to access the fall borrowing opportunity. In order to proceed with this project, it is recommended the City access the required funds through temporary borrowing. Once the long term bond market is accessed in the spring, interim financing will be paid in full.

Chelsea Van de Cappelle, CPA

CITY OF SALMON ARM

CERTIFICATE OF SUFFICIENCY

Taxiway Charlie Loan Authorization Bylaw No. 4289

For the purposes of determining the sufficiency of Elector Responses requesting Council not to approve Taxiway Charlie Loan Authorization Bylaw No. 4289, it has been determined that 10% or 1,503 Elector Responses would be required to legally preclude Council from approving Taxiway Charlie Loan Authorization Bylaw No. 4289, unless approved by the assent of the electors.

It is certified, pursuant to the provisions of Section 86 (8) of the *Community Charter*, that two (2) valid Elector Responses requesting Council not to approve **Taxiway Charlie Loan Authorization Bylaw No. 4289** were received from electors by the 4:00 p.m. Monday, June 24, 2019 deadline.

The Elector Responses received do not meet the minimum sufficiency requirements prescribed in Section 86 of the *Community Charter* to preclude Council from approving **Taxiway Charlie Loan Authorization Bylaw No. 4289** on the basis of the Alternative Approval Process; therefore Council is in a legal position to approve the bylaw.

Given under my hand this 4th day of July, 2019.

Erin/Jackson

Corporate Officer

CITY OF SALMON ARM

BYLAW NO. 4344

A bylaw to authorize temporary borrowings pending the sale of debentures

WHEREAS under the provisions of Section 181 of the Community Charter, Council may, where it has adopted a loan authorization bylaw, without further assent or approvals, borrow temporarily, by the issue of temporary securities or by pledging with the lender the issued and unsold debentures, money not exceeding the difference between the total amount authorized by the loan authorization bylaw and the amount already borrowed in relation to that bylaw;

AND WHEREAS the Council has adopted Bylaw No. 4289, cited as the "City of Salmon Arm Taxiway Charlie Loan Authorization Bylaw No. 4289", authorizing the construction of the Shuswap Regional Airport Taxiway Charlie and related works and subsequent borrowing in the amount of \$845,000.00.

AND WHEREAS the sale of the said debentures has been temporarily deferred;

NOW THEREFORE the Council of the City of Salmon Arm in open meeting assembled, enacts as follows:

- 1. The Council is hereby authorized and empowered to borrow from the Municipal Finance Authority an amount or amounts not exceeding the sum of \$845,000.00, as the same may be required.
- 2. The form of the obligation to be given as an acknowledgement of the liability shall be a promissory note or notes bearing the corporate seal and signed by the Mayor and the Chief Financial Officer.
- 3. The money so borrowed shall be used solely for the purpose set out in said Bylaw No. 4289.
- 4. The proceeds from the sale of the debentures or so much thereof as may be necessary shall be used to repay the money so borrowed.

SEVERABILITY

If any part, section, sub-section, clause, or sub-clause of this bylaw for any reason is held to be invalid by the decision of a Court of competent jurisdiction, the invalid portion shall be severed and the decision that it is invalid shall not affect the validity of the remaining portions of this bylaw.

Bylaw No. 4344 Temporary Borrowing (City of Salmon Arm Taxiway Charlie) Page 2

6. ENACTMENT

Any enactment referred to herein is a reference to an enactment of British Columbia and regulations thereto as amended, revised, consolidated or replaced from time to time.

7. EFFECTIVE DATE

This bylaw shall come into full force and effect upon adoption of same.

8. CITATION

This bylaw may be cited as "City of Salmon Arm Taxiway Charlie Temporary Borrowing Bylaw No. 4344."

READ A FIRST TIME THIS	9th	DAY OF	September	2019
READ A SECOND TIME THIS	9th	DAYOF	September	2019
READ A THIRD TIME THIS	9th	DAYOF	September	2019
ADOPTED BY COUNCIL THIS		DAY OF		2019

MAYOR

THIS PAGE INTENTIONALLY LEFT BLANK

Item 10.4

CITY OF SALMON ARM

Date: October 15, 2019

Moved: Councillor

Seconded: Councillor

THAT: the bylaw entitled City of Salmon Arm Zoning Amendment Bylaw No. 4327 be read a final time.

[ZON-1144; Stevens, S. & Burns, Z.; 2810 - 25 Street NE; R-1 to R-8]

Vote Record

- Carried Unanimously
- □ Carried
- □ Defeated
- ☐ Defeated Unanimously Opposed:
 - HarrisonCannonEliason
 - □ Flynn
 - □ Lavery
 - Lindgren
 - □ Wallace Richmond

CITY OF SALMONARM

To:

His Worship Mayor Harrison and Members of Council

Date:

March 14, 2019

Subject:

Zoning Bylaw Amendment Application No. 1144

Legal:

Lot 1, Section 24, Township 20, Range 10, W6M, KDYD, Plan

EPP69695

Civic:

2810 - 25 Street NE

Owner/Applicant: Stevens, S. & Burns, Z.

MOTION FOR CONSIDERATION

THAT:

a bylaw be prepared for Council's consideration, adoption of which would amend Zoning Bylaw No. 2303 by rezoning Lot 1, Section 24, Township 20, Range 10, W6M, KDYD, Plan EPP69695 from R-1 (Single Family Residential Zone) to R-8

(Residential Suite Zone).

AND THAT:

Final reading of the zoning amendment bylaw be withheld subject to confirmation that the secondary suite meets Zoning Bylaw and BC Building Code requirements.

STAFF RECOMMENDATION

THAT:

The motion for consideration be adopted.

PROPOSAL

The subject parcel is located at 2810 - 25 Street NE (Appendix 1 and 2) and contains a single family dwelling. This proposal is to rezone the parcel from R-1 (Single Family Residential Zone) to R-8 (Residential Suite Zone) to permit the use of a secondary suite within the existing single family dwelling.

BACKGROUND

The subject parcel is designated Low Density Residential in the City's Official Community Plan (OCP) and zoned R-1 (Single Family Residential) in the Zoning Bylaw (Appendix 3 & 4). The surrounding properties consist primarily of larger R-1 zoned parcels with some larger A-2 zoned parcels to the North. There are presently six R-8 zoned parcels within the vicinity of the subject parcel, including the neighbouring parcel to the south which contains a detached suite.

The subject parcel meets the specifications to permit a secondary suite within the proposed R-8 zone. The house includes a double car garage and there is sufficient space to accommodate additional offstreet parking for the suite. Site photos are attached as Appendix 5 and a plan of the basement suite is attached as Appendix 6.

In 2017 a building permit was issued to the previous owner for the construction of a new single family dwelling with an unfinished basement. The current owner/applicant purchased the home in April 25, 2018. A suite was, however, partially finished in the basement at some point. Notice of Building Permit completion was mailed to the previous owner on May 15, 2018 and copied to the current owner/applicant. The Notice confirmed the Building Permit was for a single family dwelling and unfinished basement only (i.e. not for a secondary suite). The previous and current owners were advised that rezoning and Building Permit applications are required in order for the suite to conform.

Secondary Suites

Policy 8.3.25 of the OCP provides for the consideration of secondary suites in Low Density Residential designated areas subject to compliance with the Zoning Bylaw and the BC Building Code.

COMMENTS

Engineering Department

No engineering concerns.

Building Department

Unit constructed without permit or review by building official. Building permit required. Fire separation upgrades may be required. BC Building Code applies.

Fire Department

No concerns.

Planning Department

The intent of this application is to have the secondary suite conform to zoning. A building permit for the secondary suite is required.

Prepared by: Denise Ackerman Planning and Development Officer

Beviewed by Kevin Pearson, MCIP, RPP

Director of Development Services





0 30 60 120 180 240 Meters



Subject Property





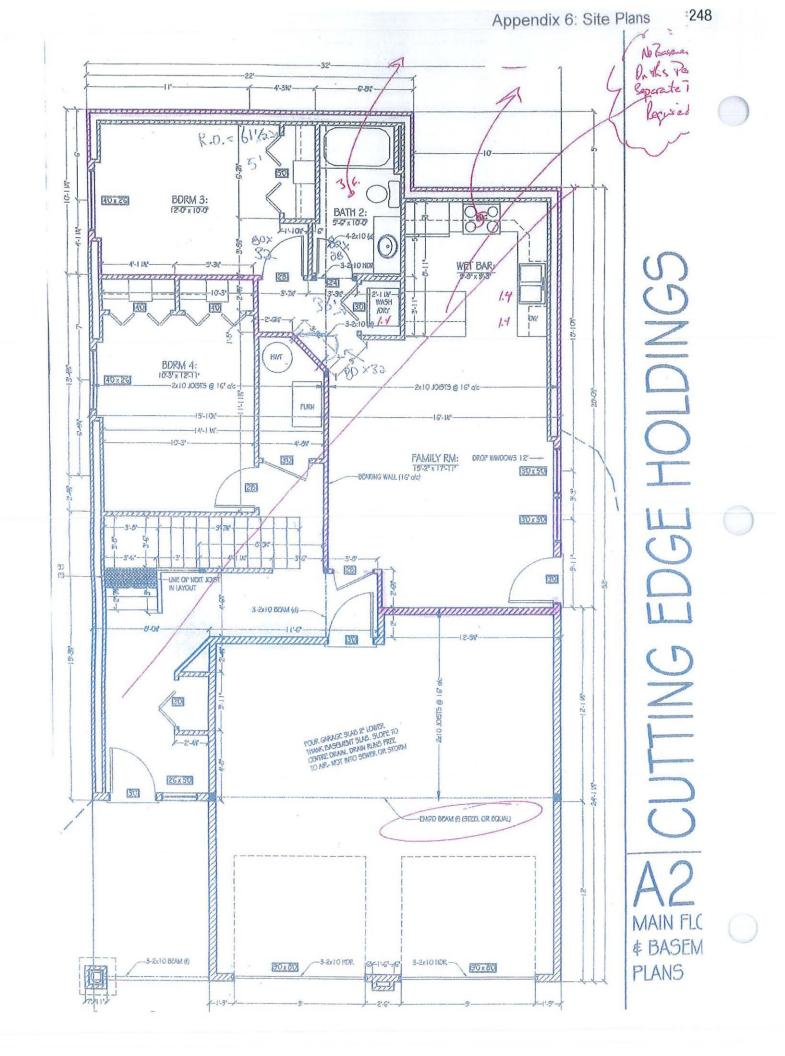


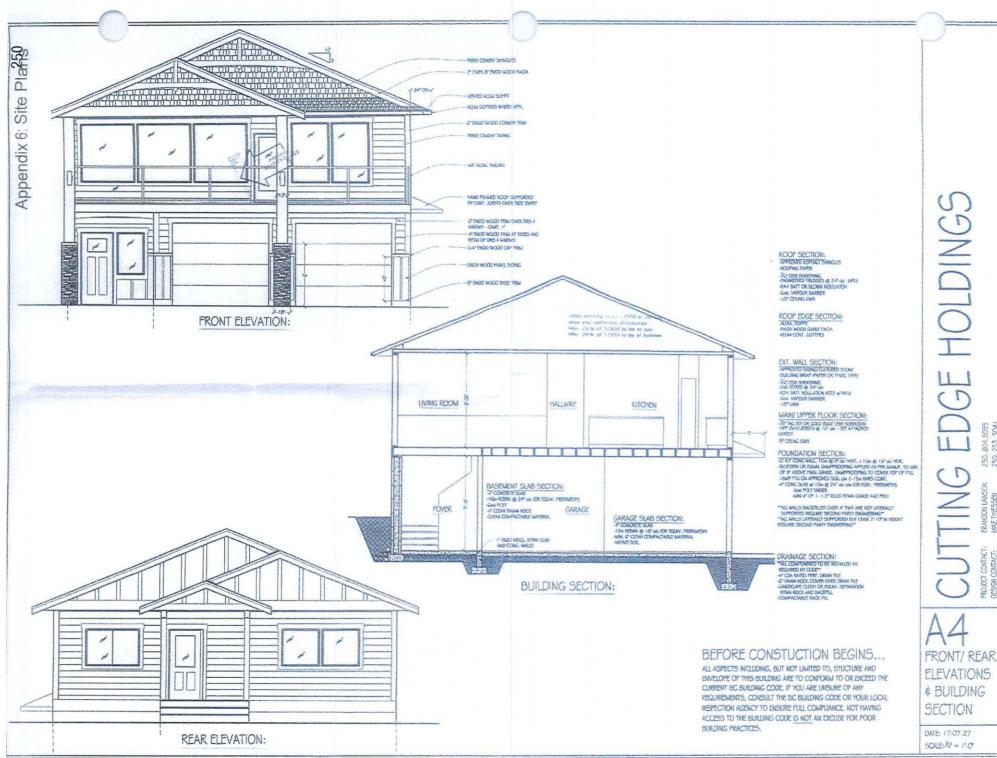


View East From 25 Street NE of Subject Property



View Southeast From 25 Street NE of Subject Property





ING EDGE HOLDINGS

PROJECT (DESIGN CO

22. STATUTORY PUBLIC HEARING

2. Zoning Amendment Application ZON-1144 [Stevens, S. & Burns, Z.; 2810 - 25 Street NE; R-1 to R-8]

The Director of Development Services explained the proposed Zoning Amendment Application.

Submissions were called for at this time.

S. Stevens, the applicant, outlined the application and was available to answer questions from Council.

Following three calls for submissions and questions from Council, the Public Hearing for Bylaw No. 4327 was declared closed at 7:09 p.m.

CITY OF SALMON ARM

<u>BYLAW NO. 4327</u>

A bylaw to amend "District of Salmon Arm Zoning Bylaw No. 2303"

WHEREAS notice of a Public Hearing to be held by the Council of the City of Salmon Arm in the Council Chambers at City Hall, 500 – 2 Avenue NE, Salmon Arm, British Columbia, on April 8, 2019 at the hour of 7:00 p.m. was published in the March 27 and April 3, 2019 issues of the Salmon Arm Observer;

AND WHEREAS the said Public Hearing was duly held at the time and place above mentioned;

NOW THEREFORE the Council of the City of Salmon Arm in open meeting assembled enacts as follows:

1. "District of Salmon Arm Zoning Bylaw No. 2303" is hereby amended as follows:

Rezone Lot 1, Section 24, Township 20, Range 10, W6M, KDYD, Plan EPP69695 from R-1 Single Family Residential Zone to R-8 Residential Suite Zone attached as Schedule "A".

2. SEVERABILITY

If any part, section, sub-section, clause of this bylaw for any reason is held to be invalid by the decisions of a Court of competent jurisdiction, the invalid portion shall be severed and the decisions that it is invalid shall not affect the validity of the remaining portions of this bylaw.

3. ENACTMENT

Any enactment referred to herein is a reference to an enactment of British Columbia and regulations thereto as amended, revised, consolidated or replaced from time to time.

4. EFFECTIVE DATE

This bylaw shall come into full force and effect upon adoption of same.

5. CITATION

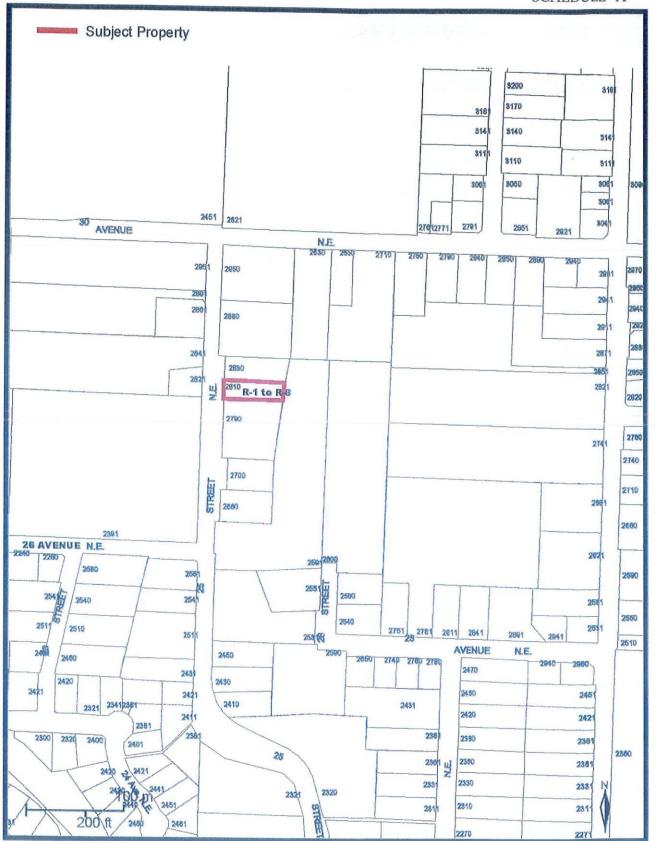
This bylaw may be cited as	"City of Salmon Arm Zoning	Amendment Bylaw No. 4327"
	er, or carriou in the bound	i zzaroziozio z janio a i z i z i z i

READ A FIRST TIME THIS	25th	DAY OF	March	2019
READ A SECOND TIME THIS	25th	DAY OF	March	2019
READ A THIRD TIME THIS	8th	DAY OF	April	2019
ADOPTED BY COUNCIL THIS		DAY OF		2019

MAYOR

CORPORATE OFFICER





Item 10.5

CITY OF SALMON ARM

Date: October 15, 2019

Moved: Councillor

Seconded: Councillor

THAT: the bylaw entitled City of Salmon Arm Zoning Amendment Bylaw No. 4326 be read a final time.

[ZON-1143; Johnson, A.; 2130 1 Avenue NE; R-1 to R-8]

Vote Record

- Carried Unanimously
- Carried
- □ Defeated
- Defeated Unanimously Opposed:
 - □ Harrison
 □ Cannon
 □ Eliason
 □ Flynn
 □ Lavery
 □ Lindgren
 - □ Wallace Richmond

SALMONARM

To:

His Worship Mayor Harrison and Members of Council

Date:

March 12, 2019

Subject:

Zoning Bylaw Amendment Application No. 1143

Legal:

Lot 4, Section 13, Township 20, Range 10, W6M, KDYD, Plan 23814

Civic:

2130 - 1 Avenue NE

Owner: Wilson, D. Applicant: Johnson, A.

MOTION FOR CONSIDERATION

THAT: a bylaw be prepared for Council's consideration, adoption of which would amend Zoning Bylaw No. 2303 by rezoning Lot 4, Section 13, Township 20, Range 10, W6M, KDYD, Plan

23814 from R-1 (Single Family Residential Zone) to R-8 (Residential Suite Zone);

AND THAT: Final reading of the zoning amendment bylaw be withheld subject to:

- Registration of Section 219 Land Title Act covenant(s) registered on title ensuring access to Okanagan Avenue is not permitted; and
- Approval by the Ministry of Transportation and Infrastructure.

STAFF RECOMMENDATION

THAT: The motion for consideration be adopted.

PROPOSAL

The subject parcel is located at 2310 1 Avenue NE (Appendix 1 and 2) and presently contains an existing single family dwelling. The proposal is to rezone the parcel from R-1 (Single Family Residential) to R-8 (Residential Suite) to permit the development of a detached suite.

BACKGROUND - SECONDARY SUITES

The subject parcel is approximately 0.34 acres, designated Medium Density Residential in the City's Official Community Plan (OCP), and zoned R-1 (Single Family Residential) in the Zoning Bylaw (Appendix 3 & 4). The subject parcel is located in a residential neighbourhood, largely comprised of R-1 zoned parcels containing single family dwellings, with nearby R-4 and CD-7 development as well. There is currently one R-8 zoned parcels within the proximity of the subject parcel, while the nearby CD-7 Zone allows for *secondary suites* as well.

Policy 8.3.25 of the OCP provides for the consideration of secondary suites in all Residential (High, Medium, and Low) designated areas via a rezoning application, subject to compliance with the Zoning Bylaw and the BC Building Code. Based on parcel area, the subject property has potential to meet the conditions for the development of a *detached suite*, including sufficient space for an additional off-street parking stall. Site photos and a Letter of Proposal are attached (Appendix 5 and 6).

COMMENTS

Ministry of Transportation & Infrastructure

The subject property is located within 800 m of the MOTI controlled intersection at 30 Street and the Trans Canada Highway. MOTI has granted preliminary approval.

Engineering Department

No concerns with rezoning. Records indicate water service and stormwater upgrades will be required at time of Building Permit, while a covenant prohibiting access to Okanagan will also be required. Comments attached as Appendix 7.

Building Department

BC Building Code requirements must be met to construct a detached suite.

Development Cost Charges (DCCs) are payable at the time of Building Permit for a Detached Suite in the amount of \$6,064.31 (same as the DCCs for a High Density Residential Unit).

Fire Department

No concerns.

Planning Department

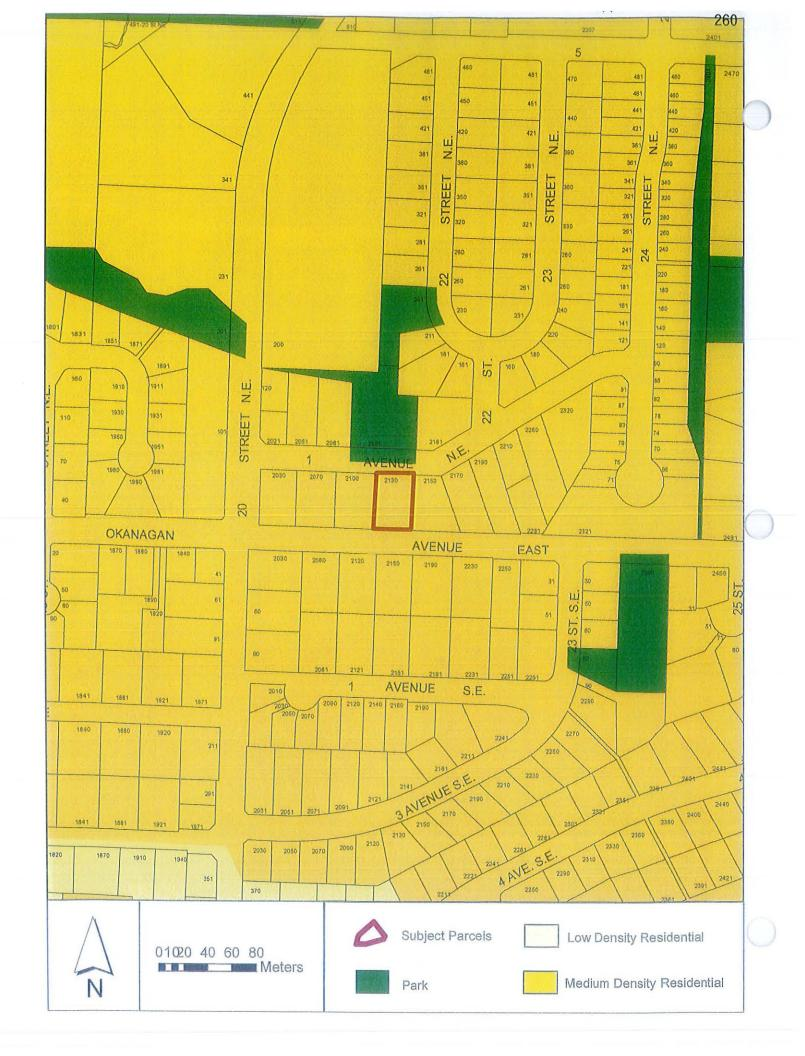
The proposed R-8 zoning of the subject parcel is consistent with the OCP and is therefore supported by staff. Any development of a detached suite would require a building permit and will be subject to applicable Development Cost Charges, as well as meeting Zoning Bylaw and BC Building Code requirements.

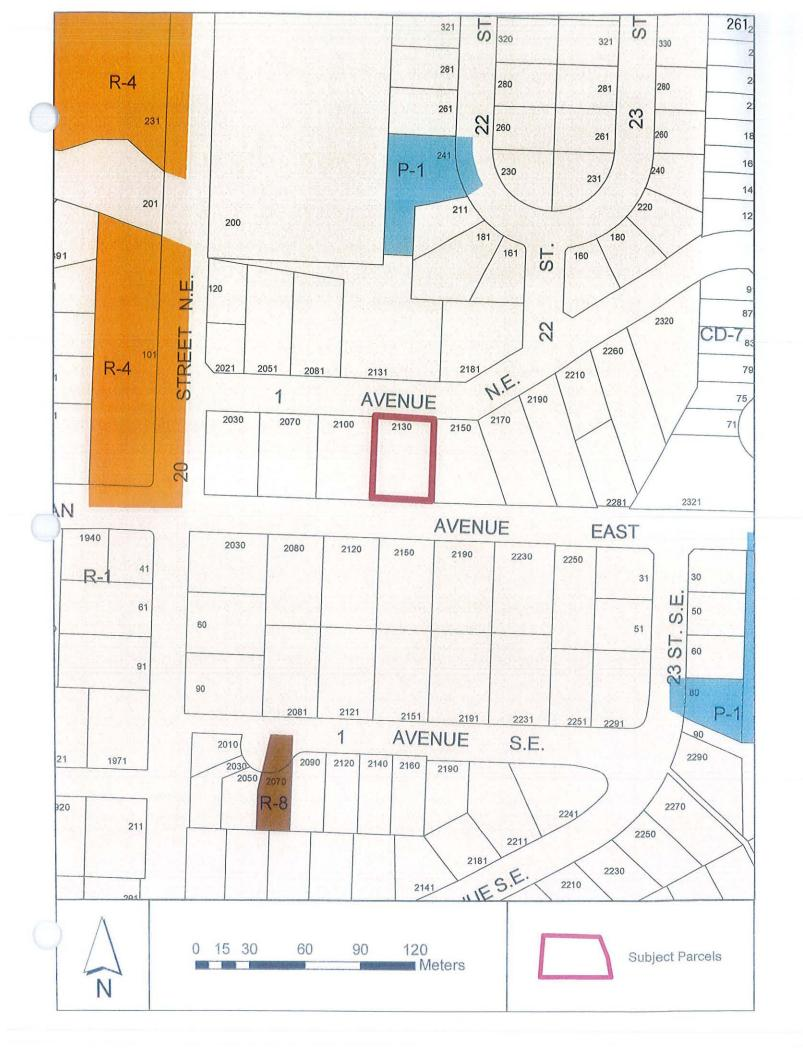
Prepared by: Chris Larson, MCP Planning and Development Officer


Reviewed by: Kevin Pearson, MCIP, RPP Director of Development Services











View of subject parcel looking southwest from 1 Avenue NE.



View of subject parcel looking southeast from 1 Avenue NE.

January 11, 2019

To whom it may concern,

I, Annemarie Johnson, am the daughter of Doris Wilson. My husband and I would like to build a carriage house on the property of 2130 1st Ave NE, Salmon Arm. Mom is getting older and we would like to be able to assist her with the property and be there for her if she needs us. We feel that this would be feasible for us as we also have an adult handicap son that lives with us. My mom has lived in this house since the early 1980's (I grew up in this house). We are long time residences of the area.

We are in the proposed stages of location of the carriage house. Ideally we would like to the west of the property in the back south towards Okanagan Ave. We feel that this would be an optimal location and there appears to be no conflict with utilities in the area. We have 1 Evergreen tree that would need to be removed. We would like to start building as soon as possible as our current place will need to be vacated by May 31/2019. If you have any questions I am open to phone calls or emails.

I've attached a few ideas that we are looking at for the carriage house-we need to tweak them so as to conform to the city requirements. The plan is to have a full garage/workshop/storage underneath with the living quarters above. The land is tiered so the garage will mostly be underground. We will also be re-siding mom's house to match the carriage house. We would also like to pave and re-landscape the yard as well.

Thank you

Regards, Annemarie Johnson

1 Ave NE 1 Ave NE 1 Ave NE 2130 1 Avenue Northeast Okanagan Ave E Okanagan Ave E Okanagan Ave E kanagan Ave E





Don't need to speak to anyone yet Favourite & Follow

Need More Info, Speak to a Home Expert

I'm interested in buying Setup a Free Consultation

I want a high quality printed copy Order the 2018 Home Catalog



Don't need to speak to snyone yet. Favourite & Follow

Need More Info, Speak to a Home Expert

I'm interested in buying Setup a Free Consultation

I want a high quality printed copy Order the 2018 Home Catalog

CITY OF SALYONARM

City of Salmon Arm Memorandum from the Engineering and Public Works Department

To:

Kevin Pearson, Director of Development Services

Date:

February 19, 2018

Prepared by: Xavier Semmelink, Engineering Assistant

Subject:

ZONING AMENDMENT APPLICATION FILE NO. ZON-1143

Legal:

Lot 4 Section 13, Township 20, Range 10, W6M KDYD, Plan 23814

Civic:

2130 - 1 Avenue NE

Owner: Applicant:

D. Wilson, Box 2288, Salmon Arm, BC V1E 4R3 A. Johnson, Box 2288, Salmon Arm, BC V1E 4R3

Further to your referral dated February 5, 2019, the Engineering Department has reviewed the site.

The following comments and servicing requirements are not conditions for rezoning; however, these comments are provided as a courtesy in advance of any development proceeding to the next stages:

- Records indicate that the existing property is serviced by a 19mm service from the 150mm diameter watermain on 1 Avenue NE. Due to the size and age of the existing service, upgrading to a new metered service (minimum 25mm) will be required. To request an estimate to upgrade the water service please contact the Engineering Department, otherwise an estimate will be provided at the time of the building permit. All existing inadequate / unused services must be abandoned at the main. Owner / Developer is responsible for all associated costs.
- An Alternative Stormwater System shall be required in accordance with Subdivision and Development Servicing Bylaw No. 4163, Schedule B, Part 1, Section 7.2.
- As Okanagan Avenue East is designated as a Collector Road, no accesses on Okanagan Avenue East will be permitted. A covenant shall be registered along the southern property line prohibiting access on Okanagan Avenue East. Only one access with a maximum width of 6 meters on 1 Avenue NE shall be permitted.

Xavier Semmelink **Engineering Assistant** lenn Wilson, P.Eng., LEED® AP

City Engineer

22. STATUTORY PUBLIC HEARING

1. Zoning Amendment Application ZON-1143 [Wilson, D. /Johnson, A.; 2130 1 Avenue NE; R-1 to R-8]

The Director of Development Services explained the proposed Zoning Amendment Application.

Submissions were called for at this time.

A. Johnson, the applicant, was available to answer questions from Council.

Following three calls for submissions and questions from Council, the Public Hearing for Bylaw No. 4326 was declared closed at 7:08 p.m.

CITY OF SALMON ARM

BYLAW NO. 4326

A bylaw to amend "District of Salmon Arm Zoning Bylaw No. 2303"

WHEREAS notice of a Public Hearing to be held by the Council of the City of Salmon Arm in the Council Chambers at City Hall, 500 – 2 Avenue NE, Salmon Arm, British Columbia, on April 8, 2019 at the hour of 7:00 p.m. was published in the March 27 and April 3, 2019 issues of the Salmon Arm Observer;

AND WHEREAS the said Public Hearing was duly held at the time and place above mentioned;

NOW THEREFORE the Council of the City of Salmon Arm in open meeting assembled enacts as follows:

1. "District of Salmon Arm Zoning Bylaw No. 2303" is hereby amended as follows:

Rezone Lot 4, Section 13, Township 20, Range 10, W6M, KDYD, Plan 23814 from R-1 Single Family Residential Zone to R-8 Residential Suite Zone attached as Schedule "A".

2. SEVERABILITY

If any part, section, sub-section, clause of this bylaw for any reason is held to be invalid by the decisions of a Court of competent jurisdiction, the invalid portion shall be severed and the decisions that it is invalid shall not affect the validity of the remaining portions of this bylaw.

3. ENACTMENT

Any enactment referred to herein is a reference to an enactment of British Columbia and regulations thereto as amended, revised, consolidated or replaced from time to time.

4. EFFECTIVE DATE

This bylaw shall come into full force and effect upon adoption of same.

City of Salmon Arm Zoning Amendment Bylaw No. 4326

5. CITATION

This bylaw may be cited as "City of Salmon Arm Zoning Amendment Bylaw No. 4326"

This bylaw may be cited as "City of	Salmon Arm 2	Coning Amend	ment Bylaw N	0. 4326"
READ A FIRST TIME THIS	25th	DAYOF	March	2019
READ A SECOND TIME THIS	25th	DAYOF	March	2019
READ A THIRD TIME THIS	8th	DAYOF	April	2019
APPROVED PURSUANT TO SECTION THE 23	ON 52 (3) (a) O	FTHE TRANS DAY OF AF	PORTATION A PRIL /	ACT 2019
	For Mir	ster of Transp	lan ortation & Infra) astructure
ADOPTED BY COUNCIL THIS		DAYOF		2019
				MAYOR

CORPORATE OFFICER

SCHEDULE "A"



THIS PAGE INTENTIONALLY LEFT BLANK

INFORMATIONAL CORRESPONDENCE - OCTOBER 15, 2019

1.	Building Department – Building Statistics – September 2019	N
2.	Building Department - Building Permits - Yearly Statistics	N
3.	R. Parenteau, on behalf of the Friends and Family of Robert Nash - letter dated August	Α
	22, 2019 - Letter of Request	
4.	M. Sinhuber – letter dated September 4, 2019 – Request for Memorial Bench	Α
5.	J. Hindbo - email dated September 9, 2019 - Rats in Hillside	N
6.	S. Ladner - letter dated September 9, 2019 - Request for evidence for declaration of	
	Climate Emergency	
7.	J. Seydell - letter to City of Salmon Arm, Centenoka Park Mall and No Frill's Owner	Α
	dated September 9, 2019 - No Handicap Zone Parking in Front of Store Entrance	
8.	B. Leyenhorst, Gemm Diesel Ltd email dated September 12, 2019 - Cell Phone Tower	Α
9.	A. Morris – email dated September 13, 2019 – Motor Vehicle Engine Idling	Α
10.	A. Morris - email dated October 6, 2019 - Follow-up letter regarding unnecessary	Α
	vehicle engine idling (for Council discussion on October 15)	
11.	K. and R. Popham letter dated September 16, 2019 - Request for Paving of 45th	Α
	Avenue NE	
12.	M. Zsadanyi - letter dated September 17, 2019 - Peter Jannink Nature Park	Α
13.	N. Harrish – letter dated September 19, 2019 – Condition of 45 Avenue between 25 and	A
	30 Streets	
14.	C. Jarvis - email dated September 24, 2019 - Climate Change	Α
15.	D. Lovestone and R. Owa – letter dated September 25, 2019 – Jake Brakes	Α
16.	R. Lipscomb – letter dated October 1, 2019 – Request for "refrain from using retarder	Α
	brakes" signage	
17.	P. Peach – letter dated October 2, 2019 – Request for blue lights in the bollard lighting	Α
	at City Hall	
18.	P. Webb - letter received October 2, 2019 - Upgrading of 45 Avenue NE to Community	Α
	Standards	
19.	B. Wilson – email dated October 4, 2019 – How will Salmon Arm act on this initiative?	Α
20.	L. Wong, Manager, Downtown Salmon Arm - letter dated September 11, 2019 -	R
	Christmas Pole Decorations	
21.	S. Desautels, Executive Driector, Royal Canadian Legion #62, Salmon Arm, BC - letter	R
	dated September 17, 2019 - Annual Poppy Campaign	
22.	P. McIntyre-Paul, The Shuswap Trail Alliance - email dated September 24, 2019 -	N
	Shuswap Trail News	
23.	L. Wong, Manager, Downtown Salmon Arm – letter dated September 27, 2019 – Winter	R
	Bonfire Night	
24.	L. Wong, Manager, Downtown Salmon Arm - letter dated October 1, 2019 - Treat Trail	R
25.	L. Wong, Manager, Downtown Salmon Arm - letter dated October 3, 2019 - Treble Clef	R
	Launch Celebration	
26.	T. Letham, President, Salmon Arm Pottery Club - letter dated October 3, 2019 - Grant-	N
	in-aid Funding	
27.	S. Caner, Chairperson, Shuswap Food Action Society – letter dated October 7, 2019 –	Α
	Application for funding area food action security plan	
	7.1	

K. Conroy, Minister of Children and Family Development - email dated October 2, 2019 - October is Foster Family Month
 R. Vanderfluit, Registar, Youth Parliament of BC Alumni Society - letter dated N September 12, 2019 - British Coulumbia Youth Parliament, 91st Parliament
 I. Mackenzie, Seniors Advocate, Province of British Columbia - letter dated October 1, 2019 - Statement from the Seniors Advocate on International Day of the Older Person

Item 13.1

CITY OF SALMON ARM

Date: October 15, 2019

Presentation 4:00 p.m. (approximately)

NAME: Staff Sergeant West, Salmon Arm RCMP

TOPIC: Quarterly Policing Report – July – September 2019

Vote Record

- □ Carried Unanimously
- □ Carried
- Defeated
- Defeated Unanimously Opposed:
 - □ Harrison
 □ Cannon
 □ Eliason
 □ Flynn
 - □ Lavery
 - □ Lindgren
 - □ Wallace Richmond



Gendarmerie royale du Canada

Security Classification/Designation Classification/désignation sécuritaire

NCO i/c Salmon Arm Detachment 1980 11th Ave NE. Salmon Arm, BC. VIE 2V5

Your File - Votre référence

Our File - Notre référence

195-7

Date

October 8, 2019

Mayor and Council City of Salmon Arm

RE: Salmon Arm RCMP Detachment Quarterly Policing Report - July 1 through September 30, 2019

Dear Mayor and Council,

My report this quarter covers the time period from July to September 2019.

Detachment News

Over the past three months our detachment has experienced up to 4 vacancies due to transfers and other extended off duty time. I am happy to report that one of our hard vacancies due to transfer has been filled and we have had another officer return to work from a medical leave. We are working to fill one other hard vacancy due to transfer. When that position is filled that will bring our membership up to 23 of 24.

Administratively our office will begin the three records projects and audits as indicated in my last report. All of these projects are labor intensive. We are sending a number of our recently hired administrative staff on mandated courses so they can operate our records and business systems more efficiently and effectively.

Over the summer our files were down slightly in both the rural and municipal areas of our detachment. This was due in part to the change in reporting on collisions as I have previously mentioned. Other self-generated work statistics were also down slightly because of member vacancies while officers investigated criminal offences as a result of public calls for service.

Our traffic contacts over the quarter were as follows:

- 386 Documented traffic stops.
- 14 High risk driving charges
- 8 traffic enforcement blitzes
- 33 reportable and injury collisions

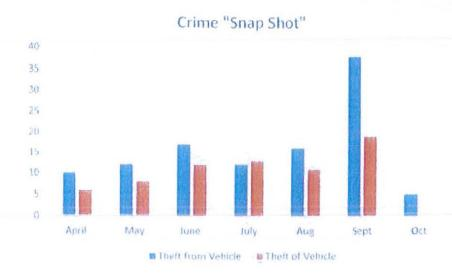


RCMP GRC 2823 (2002-11) WPT

THEYE T 00/0E 3

Investigative highlights this past quarter:

- · Over 21 curfew checks
- Increase in instances of theft of and from vehicles. (See attached Graphs)
 - Two suspects are in custody or have left our community.
- 17 Foot Patrols in business districts.
- 26 Child pornography files involving 4 to 5 suspects have our GIS expending substantial investigative time.
- Court testimony in the Arson investigation at the 7-11 in our downtown as well as other major investigations.



As a crime snap shot, the above graph will give Mayor and Council the effect of removing 2 priority property criminals. In this case, our local members became acutely aware of two individuals who had come back to our community. Through internal information sharing and targeting the two individuals, officers were successful in arresting one male (twice). He is now in custody for 30 days and the other individual left town due to a warrant for his arrest. The results are obvious thus far in October. Unaffected, we would expect October to be almost 1/3 of September by now (October 7 when the statistics were produced). Of note these are detachment wide statistics and not just within the city. When travelling criminals come through town, these trends are more difficult to arrest, pardon the pun.

Police Based Victim Services has been busy. In one notable case our victim services paid staff spent two days with a victim of a crime in court to support that victim as testimony was provided to the court. The demand for these services continue to be high within the area and we are meeting the demand with one staff member and volunteers. There were 109 clients that Police Based Victim Services assisted in the past 3 months.



On the horizon for our detachment is on line crime reporting. In short a person can report specific offences through an "app". Reporting would be for specific property crimes where there is no suspect or physical evidence. The program has been tested in 3 large detachments within BC and if utilized by the public can free up police, staff and operational communications centre employees. I will be engaging partners in the community like the City, and CSRD to promote this form of reporting as we move forward and have an implementation date from our Division Headquarters.

Yours in Service,

Scott West, S/Sgt.

NCO i/c Salmon Arm RCMP Detachment



SALMON ARM RCMP MAYOR'S REPORT QUARTER 3, 2019

Salmon Arm Detachment

1980 11th Ave N.E.

Salmon Arm, BC

V1E 2V5

Telephone (250) 832-6044 Fax (250) 832-6842

October 2, 2019

City of Salmon Arm 500 2nd Ave N.E. Salmon Arm, BC V1E 4 N2

Dear Mayor Alan Harrison,

RE: Quarterly Crime Statistics - July / August / September

CRIME CATEGORIES	CITY Q3 2018	CITY Q3 2019	RURAL Q3 2018	RURAL Q3 2019
Homicide / Attempted Homicide	0	0	0	0
Assaults	15	21	10	9
Sexual Offences	3	6	3	3
Robbery	0	0	2	1
Auto Theft	17	25	15	5
Break and Enters	21	24	13	6
Theft From Motor Vehicle	40	56	10	6
Drug Investigations	14	18	2	1
Motor Vehicle Collisions	63	55	19	31
Motor Vehicle Collisions W Fatality	0	0	1 1	0
Impaired Driving - CC	8	3	4	1
Impaired Driving - MVA (IRPs)	16	10	3	4
TOTAL PERSONS/VIOLENT CC	34	49	18	27
TOTAL PROPERTY CC	215	257	77	78
TOTAL OTHER CC	84	71	25	17
TOTAL CRIMINAL CODE (CC)	333	377	120	122
TOTAL CALLS FOR SERVICE	1593	1478	668	484

COMMUNITY	CITY Q3	CITY Q3	RURAL Q3	RURAL Q3
	2018	2019	2018	2019
Files with youth negative contacts	10	2	3	2

 Mental Health Related Calls
 113
 86
 34
 17

 Files involving Alcohol / Drugs
 269
 195
 85
 56

 Domestic Violence
 46
 26
 24
 12

Should you have any questions or concerns, or should you wish to discuss these statistics, please do not hesitate to contact me at 250-832-6044.

Yours truly,

Scott West, S/Sgt., NCO I/C Salmon Arm RCMP Detachment THIS PAGE INTENTIONALLY LEFT BLANK

Item 13.2

CITY OF SALMON ARM

Date: October 15, 2019

Presentation 4:15 p.m. (approximately)

NAME: Corryn Grayston, Executive Director, Salmon Arm & District Chamber of

Commerce

TOPIC: Visitor Information Centre Contract

Vote Record

- Carried Unanimously
- Carried
- □ Defeated
- □ Defeated Unanimously

Opposed:

- □ Harrison
- Cannon
- Eliason
- □ Flynn
- □ Lavery
- □ Lindgren
- Wallace Richmond





Annual Report to the City of Salmon Arm

October 15, 2019

CHAMBER OF COMMERCE SALMONARM

Membership Statistics



Total Chamber Members at October 15, 2019

336



2018 Financials (Summarized) Salmon Arm Chamber Salmon Arm Chamber Decomber 31, 2018 Financials (summarized) Total Chamber Revenue \$66,263 Chamber Expense \$66,009 Chamber Net Revenue (Deficit) \$254

2019 Budget Salmon Arm Chamber

2019 Budget	
	2019 Budge
Chamber Revenue	\$70,580
Chamber Expense	\$70,240


As a not-for-profit, the Chamber operates on a balanced budget

Visitor Centre Role

- Provide tourism information to visitors in person, by e-mail, telephone inquiry and other such forms of communication
- Maintain statistics on number of visitors, length of visit, country of origin, including other relevant information
- Promote the visibility and profile of Salmon Arm
- Support and collaborate with tourism and community organizations







Visitor Centre Statistics - Comparative #101, 20 Hudson Avenue NE May Feb Mar Jan Apr Jun Jul Aug Sep Oct Nov Dec Total Visitor Party 155 315 360 535 151 11,781 6,503 Visitor Party 355 1329 1415 153 100 12,941 7,221 Visitor Party Mobile Visitor Centre Program Jan Feb Mar Apr May Jun Aug Sep Oct Nov Dec Total Jul 3,333 1,051

Visitor Origin - Comparative

Area	2019 (to Sep)	2018	2017
3C	2272	2045	2,127
Local	1995	1722	1,961
AB	1342	1047	993
Europe	626	937	849
Canada	333	430	477
US	198	465	575
Asia/Aus	180	283	281

Duration of Stay - Comparative

	Same Day	1 Night	2 Nights	3 Nights	1 week	2 weeks	2 weeks+
2019 (to Sep)	2305	956	650	414	309	196	105
2018	1,988	1,064	670	563	424	272	188
2017	2,191	1,078	625	482	480	271	259

Salmon Arm Visitor Centre Projects & Committee Involvement

- · DBC Visitor Network Conference February
- Shuswap Tourism
- Social Media Campaigns
 - o FaceBook, Instagram, #exploresalmonarm
- Mobile Visitor Centre July & August
 - o 2 full-time staff
 - o Walk & bike throughout downtown and to wharf (Mon Fri) twice per day
 - Drive & walk throughout local campgrounds, Heralds Provincial Park, Canoe Beach (Tue-Thu)
 - o 3,333 visitor contacts for 2019 program
- VC Branded Booth & Event Participation
 - o BC Festival
 - o Roots and Blues
 - o Lewiston Ultra
- MRDT non-voting member





2018 Financials (Summarized) Salmon Arm Visitor Centre

Salmon Arm Visitor Ce December 31, 2018 Financials (summariz	
	Total
Visitor Centre Revenue	\$148,624
Visitor Centre Expense	\$148,423
Visitor Centre Net Revenue (Deficit):	\$ 201

Visitor Centre operates on a balanced budget. Detailed financial reports have been provided to City staff.

2019 Budget Salmon Arm Visitor Centre

2019 Budget

2019 Budget

Visitor Centre Revenue \$170,097

Visitor Centre Expense \$169,950

Visitor Centre operates on a balanced budget (City's portion of the above revenue is \$137,140).

Visitor Centre Value to Economy



- > Personal & direct marketing of attractions & services
- > Fill in vacation itinerary gaps
- > Market Salmon Arm for relocation requests & general inquiries

Financial Return on VC Investment

The City of Salmon Arm provided funding for the Visitor Centre in the amount of \$134,450 for the 2018 fiscal year.

DBC determines that the average daily spending for a tourist in BC is \$350 per day.

Annual Expense: \$134,450/11,781 = \$11.41 per person

Annual Revenue: \$175 x5,890 = \$1,030,750 (conservative calculation for RO!)

Annual ROI: \$1,030,750 - \$134,450 = \$896,300

We are confident tourism dollars spent in our community are substantially increased by the direct conversations and information provided through the VC and our staff.

2020 and Beyond Visitor Centre Key Elements

112 Visitor Centres in BC (certified through Destination BC - provincial DMO)

- > Location
- Visibility
- Signage (highway, building)
- Safety / ease of entry and exit points
- > Parking (cars, RV's, busses, transport trucks, bike racks)
- WiFi and charging stations
- Washrooms multiple (including family & diverse abilities)
- > Green space (picnic area, shade areas, fenced pet area)
- Indigenous culture / local heritage (artwork, pictorials, landscape features, etc.)
- Sani-dump
- > Water bottle refill stations
- > Café / bistro / diner
- Electric car charging stations
- > Indoor/outdoor seating
- Outdoor lighting



Kelowna: Incorporated multiple key elements in their new facility in July 2018
Stat details: Jul-Sep 2017: 8,513 | Jul-Sep 2018: 19,954 | Jul-Sep 2019: 21,604

0

Visitor Centre Service Contract

The existing contract expires December 31, 2019 as well as the lease for the current location of the Visitor Centre.

The Chamber is proud to have been the service provider for the Visitor Centre and we wish to continue in that role.

We are requesting a 3 year Service Provider Contract for Visitor Services.

2020 Contract - \$137,140 (no change in funding from 2019) 2021 Contract - \$138,515 (1% change in funding from 2020) 2022 Contract - \$139,900 (1% change in funding from 2021)

In a previous meeting with City staff - Corporate Officer, Erin Jackson and the Chief Financial Officer, Chelsea Van De Capelle we completed a financial review of the above including detailed line items for revenue and expense.

CHAMBER OF COMMERCE
SALMONARM



CHAMBER OF COMMERCE
SALMONARM



Questions / Comments

THIS PAGE INTENTIONALLY LEFT BLANK

Item 13.3

CITY OF SALMON ARM

Date: October 15, 2019

Presentation 4:30 p.m. (approximately)

NAME: Darcy Calkins, PAC and Chris Matheson, Vice Principal, Shuswap Middle School

TOPIC: Shuswap Middle School Tennis Courts

Vote Record

- □ Carried Unanimously
- □ Carried
- □ Defeated
- □ Defeated Unanimously Opposed:
 - HarrisonCannonEliason
 - □ Eliason
 □ Flynn
 - □ Lavery
 - Lindgren
 - □ Wallace Richmond

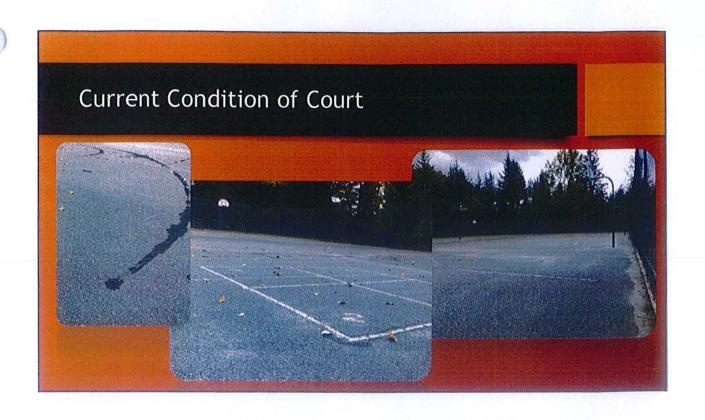
SMS Sports Court

2019/20 Resurfacing Project

Use of courts

- School use
 - . Student
 - Refore school
 - · Lunch
 - After School
 - PE Teachers often use courts due to having up to 5 classes in gym at one time
 - Basketball (currently used for basketball units)
 - · Tennis/Pickleball (currently can't use for this purpose due to condition)
- Community Use
 - Near other rec facilities (Field of Dreams, Salmon Arm Tennis Club, Rec Centre, Little Mountain trail system)
 - Free access evenings/weekends/summer

If we can teach students tennis or pickle ball at school, they may have the confidence to go out in the community and play on their own...



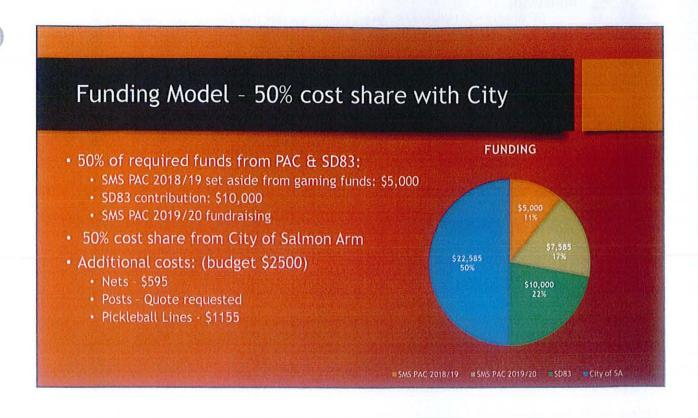


Proposed Surface Coating

- · Wash, fill cracks, level low points
- 3 coats of acrylic resurfacer
 - · Inspect, remove ridges, clear
- 1 coat of Plexipave colour filler coat
 - Inspect, remove ridges, clear
- · 1 coat of Plexipave colour finish coat
- Line painting (2 coats)

Proposal cost / References

- Cost (incl. GST): \$42,669.21
- References
 - · Salmon Arm Tennis Club
 - 4 Courts
 - Predator Ridge
 - 4 Tennis Courts
 - 4 Pickleball Courts
 - 1 Premier Tennis Court
 - · Kamloops Tennis Assoc.
 - 8 Courts





The Board of Education of School District No. 83 (North Okanagan-Shuswap)

PO Box 129 ~ 341 Shuswap St. S.W. ~ Salmon Arm, BC, V1E 4N2 ~ Phone: (250) 832-2157

September 30, 2019

Mr. Robert Niewenhuizen
Director of Engineering & Public Works
City of Salmon Arm
Box 40, 500-2nd Avenue NE
Salmon Arm, BC V1E 4N2

RE: Tennis Courts - Shuswap Middle School

Dear Mr. Niewenhuizen:

We appreciate the opportunity to have the City include our request for cost sharing the necessary resurfacing of our tennis courts in this year's budget discussions. These courts are used during the day by our Physical Education classes. When they are in good condition, they are widely used by the community as a place to play tennis free of charge on evenings and weekends. They are also widely used for basketball, even in their current state.

The Shuswap Middle School Parent Advisory Committee set aside \$5,000 of their 2018/19 budget (gaming funds) and have proposed to do the same during the 2019/20 school year. In addition, the school has fundraised an additional \$10,000. As you know, the estimate for the resurfacing is \$42,669.21 (please see attached). The school is confident they will be able to raise half of the funds this year.

We are hopeful that the City of Salmon Arm will consider a partnership for cost sharing purposes with School District 83. A fifty percent split would allow us to complete the work during the 2019/20 school year. We understand that a shared service agreement would have to be developed for the use and maintenance of the courts similar to the agreements we have on the Jackson field/courts and the Safeway fields.

Thank you for your consideration.

Your truly,

Peter Jory

Superintendent/CEO

School District No. 83 (North Okanagan-Shuswap)

PJ/eg

cc:

Suzy Beckner, Shuswap Middle School PAC Treasurer (past)

Mayor Harrison and Council



Plexipave Tennis Court Surface Coating Quotation

Tomas Court Surface Coating Guotatic

Quote #: 19-07-31-CH

Shuswap Middle School

19,200

Total Square Footage: Total Square Meters:

1,786

3

Court (s)

To Supply All Labour, Materials, and Equipment To:

- 1 Pressure wash the entire surface with minimum 3000 P.S.I. mechanical pressure washer.
- 2 Fill any major cracks or divots with tennis court crack grout and/or Court Patch Binder and Sand Cement mix.
 Fill any low spots using screed with Court Patch Binder and Sand Cement mix.
 Please note this is done on a best effort basis and we can not guarantee standing water removal.
- 3 Inspect the entire surface and clean the surface by mechanical blower.
- 4 Apply by squeegee manufacturer's specifications.
- 3 coat(s) of "Acrylic Resurfacer" as per
- Inspect the entire surface, remove any ridges, and clean the surface by mechanical blower.
- 6 Apply by squeegee manufacturer's specifications.

5

- 1 coat(s) of "Plexipave Color Filler Coat" as per
- 7 Inspect the entire surface, remove any ridges, and clean the surface by mechanical blower.
- 8 Apply by squeegee manufacturer's specifications.
- 1 coat(s) of "Fortified Plexipave Color Finish Coat" as per
- 9 Line painting of: 3 Tennis court (s) with "Textured line paint" as per manufacturer's specifications. The playing lines will be taped, and two coats of line paint will be brush applied. All playing lines will be straight and true.

CONTRACT PRICE:

\$40.637.35

G.S.T.: \$

2,031.87

TOTAL PRICE: \$

42,669.21

TERMS: 25 % on confirmation - <u>Deposit Prior to Start</u> 75 % on completion - <u>Cheque on Completion</u>

WARRANTY

Tomko Sports Systems Inc. WARRANTIES ITS USAGE OF MATERIALS
AND WORKMANSHIP AGAINST PEELING, AND FADING FOR
A PERIOD OF 24 MONTHS FROM COMPLETION. THIS DOES NOT INCLUDE
PROBLEMS CAUSED BY THE MOVEMENT OF THE ASPHALT /SUB-BASE.

**** ALL EXISTING CRACKS IN THE SURFACE / ASPHALT WILL RETURN OVER TIME ***

TERMS & CONDITIONS OF THIS QUOTATION LISTED ON NEXT PAGE

IN ADDITION:

- A Payment by credit card will have a 3% service fee charged to the total amount of the contract.
- B Any sprinkler systems impacting tennis court to be turned off for the duration of surface coating work.
- C Quote valid for 90 days from date received.

Plexipave Tennis Court Surface Coating Contract	Quote #:	19-07-31-CH
Please complete the following to proceed with this contract:		
CUSTOMER NAME :	SIGNATURE :	
DATE:	P.O.#:	
COLOR SCHEME: DAD :	DEDIMETED .	

e above customer hereby accepts the terms & conditions of this contract, and of payment for Tomko, orts Systems Inc. to under take the above quoted project.

Alberta Office

B.C. Office #165 - 6660 Graybar Road Richmond, B.C. V6W 1H9 Tel: (604) 273-0257 Fax: (604) 273-4910

Toll Free: 1-800-663-5952



#6C, 624 Beaver Dam Road Calgary, Alberta T2K 4W6 Tel: (403) 291-4267 Fax: (403) 291-4292

tab@tomkosports.com

Toll Free: 1-877-631-1913

tomkosports.com

TOMKO SPORTS SYSTEMS INC.

Owner's Responsibilities AND Terms & Conditions of Quotation

- Our Quotation is firm for the current construction season based on a steady USD exchange rate. All our materials are purchased in US dollars therefore fluctuating currency markets affect our pricing.
- It is the owner's responsibility to ensure that new asphalt courts are free from recycled asphalt products (RAP), ferrous metals / ore, clay pockets, dirt and other contaminants that may react adversely with the surface coating. * We will not be held responsible for poor asphalt quality and costs related to correcting such conditions.
- New asphalt courts are to achieve a minimum compaction of 95% and contain a maximum of 5% air voids. Our Material Usage is based on an asphalt mix design of maximum 1/2" aggregate & minimum 6% oil content. * We will not be held responsible for poor asphalt compaction and costs related to correcting such conditions.
- Concrete courts to have a "sandpaper" texture surface (not smooth) with a suitable vapour barrier under the slab. * We will not be held responsible for poor concrete quality and costs related to correcting such conditions.
- It is the owner's responsibility to treat all roots protruding and under the court with an appropriate sterilant. * We will not be held responsible for any roots / encroaching weeds / vegetation re-appearing after color coating.
- All cracks in the surface are likely to come back over time. Treatments such as Plexibond will extend the time it takes for surface cracks to reappear as will treatments such as Riteway crack repair for structural cracks. * We will not be held responsible for any cracks reappearing after the completion of the color coating.
- We are able to patch birdbaths that are < 8' wide x 12' long x 1/4" deep. Tomko Sports Systems has had a high success rate repairing drainage problems on tennis courts, but our ability to relinquish all bird baths is subject to the configuration of the asphalt base. Therefore we undertake to repair the existing birdbaths on a best effort basis. * We do not guarantee the removal of all standing water on the courts after color coating.
- The owner is responsible to supply the water for the duration of this contract within 150' of the court. The water must have adequate pressure (min. 60 PSI) to feed our power washer. If a water truck is to be supplied, it must have clean water a good working pump. Standby Labour costs associated with not providing water when our crew arrives will be the responsibility of the owner / general contractor and charged out at \$160.00 / crew hour.
- If other payment arrangements are required than those outlined above, they must be agreed upon prior to start.
- 10 The above quotation is based on color coating the court surface on the inside of the fence line only. There is considerable labour involved in coating a perimeter apron. If desired by the owner, we will quote this work separately or provide materials to be done by others - Please advise us if this is desired.
- 11 The Owner is responsible for the removal of any encroaching sod on the perimeter of the court. This shall be done prior to job start - Should this not be done prior to our arrival, Standby charges apply.
- 12 Additional charge out rate is \$160 per hour for Crew Labour & Equipment / Truck + Materials, Fuel, Room & Board and other ancillary costs incurred (i.e. rentals / supplies etc.).

B.C. Office #165 – 6660 Graybar Road Richmond, B.C. V6W 1H9 Tel: 604-273-0257

Fax: 604-273-4910 tbc@tomkosports.com



Alberta Office #6C, 624 Beaver Dam Road Calgary, Alberta T2K 4W6 Tel: 403-291-4267 Fax: 403-291-4292 tab@tomkosports.com

tom kosports.com ·

BC TENNIS & PICKLEBALL CLUB REFERENCE LIST

Arbutus Club

Vancouver, BC
Brent Ellington - (604) 266-7166
12 Plexipave Tennis Courts by Tomko

Hazelmere Golf & Tennis Club

Surrey, BC

Peter Knispel - (604) 922-0161 4 Plexipave IW Tennis Courts by Tomko

Hollyburn Country Club

West Vancouver, BC
Ed McLaughlin - (604) 913-4500
20 Plexipave Tennis Courts by Tomko
2 Hydro Court Clay Courts by Tomko
3 Grass Tennis Courts

Shaughnessy Golf & Country Club

Vancouver, BC
Jerome Fournier - (604) 266-9165
8 Plexipave Tennis Courts by Tomko

Jericho Tennis Club

Vancouver, BC
Brian Dore - (604) 224-2348
8 Plexipave Tennis Courts by Tomko
4 Plexicushion Tennis Courts by Tomko

Richmond Country Club

Richmond, BC Henry Choi - (604) 241-3707 8 Plexipave Tennis Courts by Tomko

Richmond Tennis Club

Richmond, BC (604) 273-3631 5 Plexipave Tennis Courts by Tomko

Vancouver Lawn Tennis Club

Vancouver, BC
Ken Gordon - (604) 731-2191
12 Plexipave Tennis Courts by Tomko
4 Hydro Court Clay Courts by Tomko

North Shore Winter Club

North Vancouver, BC Shane Hayes - (604) 985-4135 7 Plexipave IW Tennis Courts by Tomko 4 Premier Court Tennis Courts by Tomko

Whistler Racquet & Golf Club

Whistler, BC (604) 932-1991 7 Plexipave Tennis Courts by Tomko

West Vancouver Tennis Club

West Vancouver, BC Sandy Sutton - (604) 922-9733 5 Plexipave Tennis Courts by Tomko

Capilano Tennis Club

North Vancouver, BC Howie Jackson - (604) 980-0417 4 Plexipave Tennis Courts by Tomko

North Vancouver Tennis Centre

North Vancouver, BC Wayne Elderton - (604) 983-6483 9 Plexipave IW Tennis Courts by Tomko

Cedar Hill Recreation Centre

Victoria, BC Nathan Bailey - (250) 475-7121 4 Plexicushion IW Tennis Courts by Tomko B.C. Office

#165 – 6660 Graybar Road Richmond, B.C. V6W 1H9 Tel: 604-273-0257

Fax: 604-273-4910 tbc@tomkosports.com



Alberta Office #6C, 624 Beaver Dam Road Calgary, Alberta T2K 4W6

> Tel: 403-291-4267 Fax: 403-291-4292

tab@tomkosports.com

tomkosports.com –

BC TENNIS & PICKLEBALL CLUB REFERENCE LIST

UBC Tennis Centre

Vancouver, BC
JJ Mahony - (604) 827-4582
8 Indoor Premier Court Tennis Courts with
Plexipave IW by Tomko

Burnaby Tennis Club

Burnaby, BC Eliza Haight - (604) 291-0916 17 Plexipave Tennis Courts by Tomko

Oak Bay Tennis Club

Victoria, BC Bill Bradley - (250) 592-1514 4 Plexicushion Tennis Courts by Tomko

Oak Bay Recreation Centre

Victoria, BC (250) 370-7109 7 Plexipave Tennis Courts by Tomko

Panorama Recreation Centre

Victoria, BC Eric Knoester - (250) 656-7271 7 Plexipave Tennis Courts by Tomko

The Tennis Centre

Surrey & Coquitlam, BC Larry Jurovich - (778) 590-2880 11 Plexipave IW tennis Courts by Tomko

Predator Ridge

Vernon, BC
Breanne Tripp - (250) 542-3436
4 Plexipave Tennis Courts by Tomko
4 Acrylotex PB Pickleball Courts by Tomko
1 Premier Court Tennis Court by Tomko

Salt Spring Island Tennis Centre

Salt Spring Island, BC Erica Ross - (250) 537-5422 2 Plexipave Tennis Courts by Tomko

Lakeshore Racquets Club

Summerland, BC Grant Thompson - (250) 494-9733 3 Plexipave Tennis Courts by Tomko

Vernon Pickleball Association

Vernon, BC
Don Friesen - VernonPickleball@gmail.com
14 Acrylotex PB Pickleball Courts by Tomko

Salmon Arm Tennis Club

Salmon Arm, BC Don Ross - (250) 832-3214 4 Plexipave Tennis Courts by Tomko

Nelson Tennis Club

Nelson, BC
Keith Bridger - info@nelsontennisclub.com
3 Plexipave Tennis Courts by Tomko
3 Acrylotex PB Pickleball Courts by Tomko

Tsawwassen Tennis Club

Tsawwassen, BC
Derek Drake - (604) 943-5822
5 Plexipave Tennis Courts by Tomko

Kamloops Tennis Association

Kamloops, BC Kelly Hubbard - (250) 372-1783 8 Plexipave Tennis Courts by Tomko

Tomko Sports Systems Inc. is Western Canada's leading tennis court company, with over 8500 courts installed since our incorporation in 1978. We carry a complete line of tennis accessories, from nets and posts, to ball machines and benches.

Tomko Sports has the skills and ability to install Plexipave, Plexicushion, Acrylotex, Hydro Court Clay courts, Modular tile courts, Premier Courts, and Synthetic Turf Courts.

2019 Authorized Applicator Plexipave®

"Tomko Sports System, Inc."

This is to confirm that the above named company is the sole Authorized Applicator of the Plexipave® System. Plexipave is the world's largest manufacturer of acrylic sport surfaces. A select group of applicators have demonstrated the capability and the techniques to successfully install the Plexipave System. ICP Construction Inc. supports their efforts with technical service and marketing assistance. This authorization is reviewed annually to insure continued compliance with our standards. We are pleased to have this firm as a part of our network.

TonMagner

Tom Magner Director of Sales California Sports Surfaces



École Intermédiaire Shuswap Middle School

171 – 30th Street SE Salmon Arm, BC V1E 4P2
Tel 250-832-6031 Fax 250-832-7114 Email sms@sd83.bc.ca

September 16, 2019

Dear Mayor Harrison and City of Salmon Arm Councillors,

I am writing to you as the outgoing Treasurer of the Shuswap Middle School (SMS) Parent Advisory Council. One of our jobs as the Parent Advisory is to distribute the Gaming funds that SMS receives every year in October. For several years, the staff at SMS have been asking if we could resurface the tennis and basketball court that is on the school property. Last school year the PAC voted to set aside \$5000.00 of Gaming Funds to go towards that project.

During the summer we contacted the company that has done other resurfacing projects in Salmon Arm and they gave us an estimate for the project. The total estimate came to \$42,669.21, which is a significant amount of money for a school PAC to come up with.

This court is available for any member of the community to use during the time when school is not in session. On weekends if you drive by, you will often see community members of all ages playing basketball there. No tennis is currently being played because of the state of disrepair that it is in. As a PAC we feel strongly that a rejuvenation of this space would bring even more individuals from the community to this recreational space.

Page 2 September 30, 2019

The Shuswap Middle School PAC is hoping that there might be consideration for a partnership for cost sharing purposes with the City of Salmon Arm for this project. The first PAC meeting of this school year will be on Monday, Sept 23. At this time there will be more discussion with the PAC regarding a plan for this project. We look forward to hearing from the City of Salmon Arm regarding interest in a partnership for the court resurfacing.

Thanks for your time and consideration.

Sincerely,

Suzy Beckner SMS PAC Treasurer THIS PAGE INTENTIONALLY LEFT BLANK

Item 13.4

CITY OF SALMON ARM

Date: October 15, 2019

Presentation 4:45 p.m. (approximately)

Norma Harisch, President NAME:

TOPIC: R.J. Haney Heritage Village and Museum Budget Request

Vote Record

- □ Carried Unanimously
- Carried
- Defeated
- □ Defeated Unanimously

Opposed:

- Harrison
- Cannon
- Eliason
- Flynn
- Lavery
- Lindgren
- Wallace Richmond





R.J. Haney Heritage Village & Museum

751 Hwy. 97B NE

P.O. Box 1642

Salmon Arm, BC V1E 4P7

Mayor and Council City of Salmon Arm PO Box 40 Salmon Arm, BC V1E4N2 September 23, 2019

Re RJ Haney Heritage Village request for a capital grant 2020

Dear Mayor and Council

Thank you so much for supporting our most recent successful project the Montebello Museum. We attach herewith information relating to this project, along with accomplishments of our Society in 2019. Also attached are the exciting plans for the new Children's Museum & Discovery Centre (report sent in a separate email) along with plans for a new Sprig of Heather restaurant to be built in the old museum building.

It should be noted that our fee for service agreement must be renegotiated effective 31 December 2019. This agreement provides for operating funding, but in the past any capital projects are funded by the Society through grants, donations, events and charging for admission and services. The City of Salmon Arm fee for service (approximately \$112,716 in 2019) provides 17.1% of the total budgeted expenditures of \$657,000 in 2019 including payroll costs of \$356,000.

With that backdrop we respectfully request \$25,000 in capital funding so that we can start the next phase of our development before the 2020 tourist season. These funds would go towards the estimated costs of \$350,000 for this phase. We have provided the detailed budget for the Children's Museum and Discovery Centre which is attached to the report by Museum Consultant Cuyler Page in the amount of \$79075. The balance of the \$350,000 total estimated cost in the amount of \$271,000 is for the renovation, new septic system, services, and new and used commercial kitchen equipment for the Sprig of Heather restaurant. Architect Bernd Hermanski has completed the plans and the building permit has been issued. The commercial kitchen plans and site have been inspected by the health department and their approval is expected very soon. The budget for this renovation is nearly complete and we will forward it to you upon receipt.

Our slogan "It takes a Community to Build a Village" is appropriate in this case and we would hope that the City of Salmon Arm will share in monetary support. The next phase will enhance the sustainability of the museum while adding to an important tourist destination and educational experience for children. We would be pleased to make a presentation to Council to demonstrate the importance of this well planned phase of our development.

If you have any questions please do not hesitate to contact the writer or General Manager Susan Mackie.

Yours truly Salmon Arm Museum & Heritage Association

Norma Harisch, President

Real History - Hands-On Activities

Salmon Arm Museum & Heritage Association Operating as R.J. Heritage Village & Museum

1) Accomplishments for 2018

Archive & Collection

- Installed 1,631 lineal feet of shelving providing safe and accessible storage for Museum's collection which include 50,816 artefacts that connect the history of the region and supports museum storytelling
- A strong archival collection 14083 negatives, 14,083 photographs, 2714
 negatives, 134 fonds,1383 slides and 777 plans and maps, and 78 recordings
- We survived and cleaned up after a huge flood from a water valve failure resulting in restoration work, moving equipment and shelving and over \$20,000 in damages (partially covered by our insurance)
- People served in the archives-186 (but fonds were packed for several months due to the flooding)
- Opening of the "Pass the Popcorn" exhibit commemorating the Salmar Community Associations 70th anniversary
- Opening of the EA Palmer Butcher Shop September 19,2019 including dignitaries Mayor Alan Harrison, MP Mel Arnold, donors David Askew of Askews Foods, and Grandson of EA Palmer.
- Continuing to work on dioramas with the plans to open two in 2020, the Salmon Arm Observer and pool hall/barbershop
- Update on the Children's Museum presentation
- Visitors to the Village in 2019 -17,021 up from 16,110 in 2018
- Dinner Theatre attendance 2914 up from 2384
- Volunteer hours 7378 Hours tracked from over 200 volunteers up from 6992 hours in 2018

2) Update on the Montebello Museum legacy

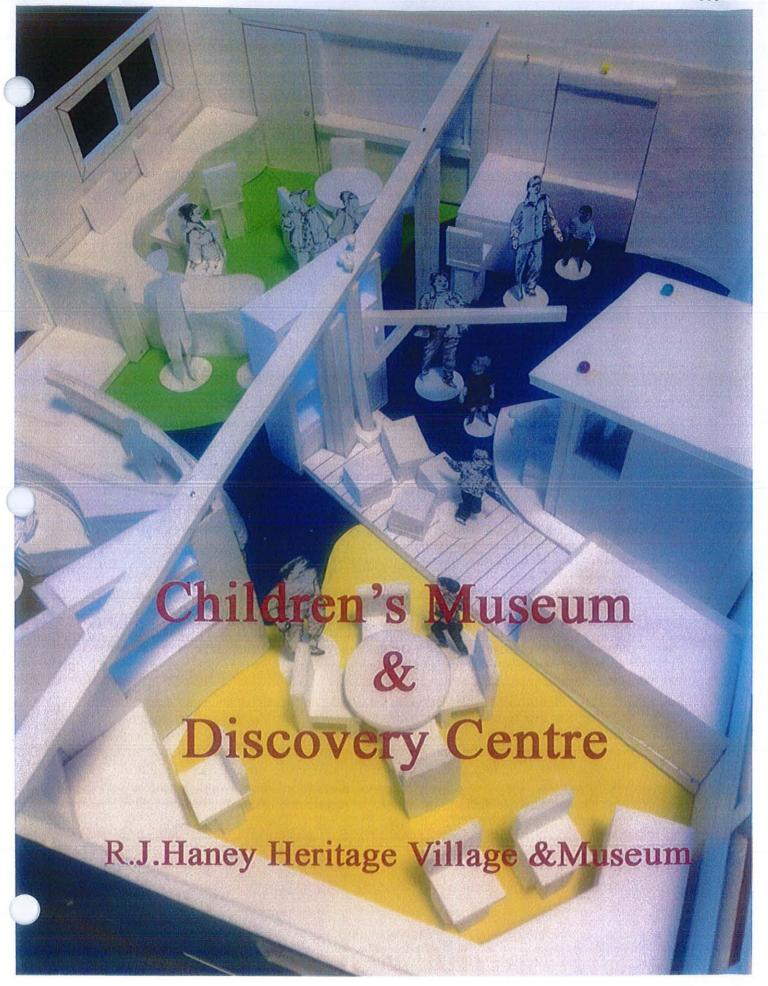
- Montebello completed with the exception of 4 Store interiors
- Estimated fair market value of the building is \$2,000,000
- Raised over \$1.600,000 mainly from the Businesses and Individuals
- The Society is left with some \$108,000 in bank loans as of September 2019 for the completion to be paid over 10 years
- The City of Salmon Arm contributed \$75,000 over 3 years ending 2018
- The City of Salmon Arm charged the project almost \$50,000 for permits and DCC's

3) Our Next Phase of the Salmon Arm Museum & Heritage Association strategic plan

- Through a BC Rural Dividend Fund grant we have been able to fund the feasibility and design of a Children's Museum & Discovery Center by consultant Cuyler Page
- Through the same grant we have been able to fund the design phase by Bernd Hermanski and Canadian Restaurant Supply for logistics and kitchen design for a new Sprig of Heather restaurant
- Total preliminary estimates of the next phase is \$350,000
- It is interesting that the City of Vernon recently approved via referendum by a wide margin to borrow \$25 million for a \$40 Million Art Gallery, Museum, and small 150-200 performance space which indicates the public is behind these types of cultural spaces.

4) Other

- Invitation for the Mayor and interested Council members and staff to see the new museum now that move is complete
- The lease and fee for service agreement between the City and Museum Society is due 31 December 2019
- Current fee for service covers 17.1 % of the Museum's Budgeted Expenses for 2019



R.J. Haney Heritage Village / Salmon Arm Museum

A Children's Museum & Discovery Centre

Children's Museums provide meaningful and memorable learning activities in a sociable and safe setting. Most Children's Museums focus on the local environment, the "Home Town" places and activities whose familiarity allows and encourages a deeper engagement and personal understanding of common aspects of life. For a child, this can often be the first time some familiar thing is actually examined instead of being taken for granted. "Learning through Play" is a common concept in the Children's Museum realm.

The Children's Museum & Discovery Centre will focus on the resources of the property, both the Heritage Village and the Natural Environment. Exhibits and activities will appeal to both children and their adults, for every child is accompanied by an adult when visiting HHV. Exhibits are designed to encourage adult involvement and participation as much as they are designed for children. The objective for that is to have children look up to see an adult engaged in playful learning. This demonstration is intentional, encouraging the young to think that it is natural to grow up to be adults who consider active lifelong learning a natural part of being an adult. "Every child has an adult inside.", and "Every adult has a child inside." A Children's Museum encourages a playful, childlike way of learning about the local environment.

The cultural environment of the town is governed by the natural environment, so both are presented in the two halves of the facility. Half of the displays focus on the HHV Woods and the Salmon Arm natural environment. Half focus on the Heritage Village just outside. The intent of both areas is to enhance the ability for visitors to see and appreciate the elements and details that make each area come to life.

During public consultative discussions in the Children's Museum planning process, Water was identified as a key element in the life of the region. So, Water is a central theme in the design. It is represented at the two entries into the Children's Museum by the boats of the two primary cultures of the region, a Carved Canoe of the Shuswap People and a Steamboat of early colonial settlers. Both sail in harmony on the Museum's central water-blue floor. Each brings knowledge from the historic lifestyles of their people. From the main street of the Heritage Village, one enters through the Pilot House of a Steamboat, complete with ship's wheel and a ship's bell. From the Forest south of the building, one enters beside a Carved Canoe located next to the Story Circle, a miniature version of the physical form of a Shuswap 1st Nations Winter Home.

The Children's Museum and the Shuswap Story

The **Indoor Outdoor Children's Museum & Discovery Centre** offers a wonderful opportunity to showcase the history of the land and the cultures of the region from the distant past to the present. Everyone who has ever lived in the Shuswap has experienced the landscape, the flora, the fauna and the other people who were here at any particular time. Everyone has their stories of remembrance to share.

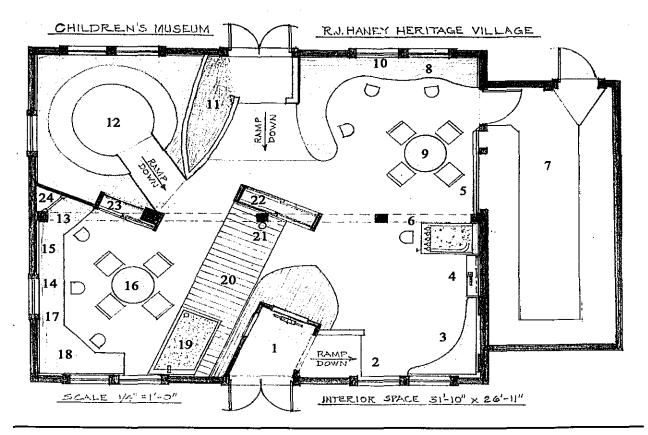
Modern Canadian museums are making a point of honouring the living cultures of the Indigenous Peoples, and in BC, the modern presence of museums on Unceded Land. The Canadian Museums Association and the Assembly of 1st Nations developed a Memorandum of Understanding in the early 1990s setting a standard that any exhibits or programs that involved information about a culture had to engage people of that culture in the process of creating the exhibits or programs. The current project offers a perfect example for the process and the objectives.

Displays can be developed to help tell the story of Nature and the Cultures in an integrated manner. It is not necessary to separate things and have an Indigenous area and a Colonist area of displays. It is possible to present instead the common needs of life that all humans share and the diverse ways those needs are met. In the process of sharing, the historic and modern life of the Shuswap peoples can be an important part of the presentations along with those of the Colonial cultures. The wealth of knowledge available can be shared in ways to appeal to children and the playful as well as being rich in information.

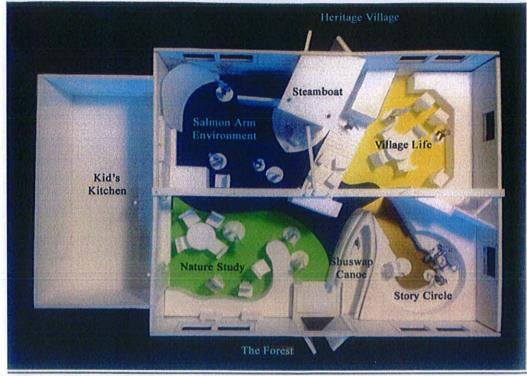
In the Children's Museum, every topic offers opportunities for story telling and the sharing of knowledge. Many different means can be employed. Displays of artefacts and art are common in all museums. Audio and visual displays are now common too and can be extremely engaging and memorable, a great way to share short stories. Imagine hearing such a story through a recording of a child's voice. There is a different sense of meaning when compared to a story heard through the voice of an adult. Cultural stories can also be shared through interactive exhibits such as the Salmon Pinball. Special games, books, puzzles and exploration tools such as magnifiers and telescopes can all be used to help tell stories of all sorts.

In discussing the Children's Museum project with a Shuswap Elder and Educator, many practical ideas quickly emerged that would fit perfectly into and enhance the concept as illustrated in the Model and this Report. Creativity for integrated story telling can occur with the display items as they are refined and constructed for the Museum. Detailed designs for the displays can include traditional Shuswap stories and knowledge along with historic colonial culture elements and modern scientific descriptions. In a small way, the new Children's Museum would be an example of the concept of Reconciliation at work, a practical and inspirational sharing of cultures in a friendly and respectful environment.

Exhibit Plan & Index



- 1. North Entry To and From the Village Main Street Steamboat Pilot House
- 2. North Entry Wall wall space beside the ramp and below the windows
- 3. The Salmon Arm Landscape the Lake to Mt. Ida & We are Water that Walks
- 4. Water Wall Uses of Water in Salmon Arm
- 5. Nature in the News A Tackboard for recent articles and photos about Nature
- 6. Salmon Pinball The Salmon Life Cycle
- 7. Kid's Kitchen A Place for Special Family Programs about Food
- 8. Nature Exploration Activity Counter with 21 Discovery Drawers
- 9. Nature Activity Table
- 10. Enlarged South Wall Windows in SW Corner to Allow Viewing of the Forest
- 11. South Entry To and From the Forest Shuswap Canoe
- 12. Story Telling & Reading Circle A Mini Suggestion of a Shuswap Winter Home
- 13. Log Building Counter Canadian (Lincoln) Logs
- 14. View to the Village Main Street Interactive Camera / Telescope
- 15. Village Exploration Activity Counter & with 15 Discovery Drawers
- 16. Village History Activity Table
- 17. Countertop Viewing of Historic Photos with Scope-On-A-Rope
- 18. Train Table Brio Train Set
- 19. Interactive Table with Water, Sand & Topical Toy Figures
- 20. The Dock A Raised "Loading Platform" with Cargo For the Steamboat
- 21. Simple Loading Crane Hand-Cranked and Swinging
- 22./23./24. Museum Display Cases Showcases for Artefacts & Special Projects



1. North Entry - from the Village - Steamboat Pilot House

The entry vestibule is raised above the main floor level, providing a slight overview of the Museum interior. The platform becomes the Steamboat Pilot House. Through the windows of the Steamboat Pilot House, upon entering one can see the several major areas of the Children's Museum, each defined by colours and styles of display elements. In the Pilot House, a Ship's Wheel and Compass provide character and activity along with a map of the Shuswap River and photos of the region's historic steamboats, captains and crew. The Ship's Wheel can be turned, and Ship's Bell will ring with a pull on a rope.

2. North Entry Wall - wall space beside the ramp and below the windows

On the North entry wall, immediately beside the Pilot House, is a statement Recognizing Presence in Traditional Shuswap Territory. There is also a Dedication to Children's Museum Sponsors, celebrating those who helped bring it to life. Listed can be those who contribute in any way to the creation of the project. Ideally, it will be made as an interactive display to engage visitors in the act of discovery. The North wall below the NW window will have thought provoking lists of interesting facts about the Salmon Arm region and its history.

3. The Salmon Arm Landscape - the Lake to Mt. Ida

Wrapping the NW corner of the room, is a sculptural/graphic representation of the Salmon Arm landscape with facts about the several geological and biological features of the area. Discovery Doors may be built into the wall, allowing access to information bits or mini display cases. The graphic wall will be very thin and built with doors to facilitate easy access to the two Electrical Panels. Special graphic covered doors in the display wall will provide the legally required access to the Electrical Panels. The entire thin and curved (around the NW corner) wall will also be built on rollers so that it can be easily moved to provide full access to the Electrical Panels. It will be as though the Panels were in a closet with a curved door.

We Are Water That Walks

To connect the topics of Nature and Culture in the Entry Area's introduction to the Children's Museum, an historic Weigh Scale will be located beside the Steamboat and facing the Salmon Arm (Mt. Ida) Landscape Wall. Visitors become part of the exhibit!






Our human bodies are more then 60% water. "We are Water the Walks".

Community consultation discussions held at Haney Heritage Village during Children's Museum Planning identified Water as a key topic for inclusion in the Children's Museum & Discovery Centre. Water seemed to emerge as an important element in almost every aspect of the life of Salmon Arm. The amount of water that falls from the sky governs the types of plants and animals that thrive here. The presence of these particular species has governed the possibilities for human cultural life here. Everything from food to building materials is a result of these living features of the land. Historically, even the landscape has been noticeably shaped by water flowing in liquid form as well as carved by the frozen form of glacial ice. The landscape allowed installation of railroads, etc.

Culturally, the water of rivers and lake provided important transportation routes for both 1st Nations peoples and the Colonial peoples. Canoes and then steamboats served for long and short distance travel as well as the movement of trade goods. River and lake waters, connected to the distant ocean, also served as a home for Salmon, one of the most important food sources in the region. The waters have also been enjoyed for recreation.

The inclusion of the Weigh Scale in the Water story is to connect in a tangible manner the personal life of visitors with the museum's topics of Nature and Culture in the Salmon Arm region. It demonstrates that we are not just observers of Nature. We are actually an integrated part of it in a very visceral manner.




4. Water Wall - Uses of Water in Salmon Arm

With transparent plastic piping, blue coloured water, a hand pump, and many valves, the wall represents a number of diverse uses of Water in Salmon Arm life. The display wall will be covered with a graphic representing Salmon Arm and the uses being represented. At the base, a hand powered water pump allows children and adults to pump water up to "clouds" near the ceiling from a reservoir ("lake") at the bottom of the wall. A maze of pipes allow water to descend, controlled by many valves, each representing a particular use of water in the community. Children and adults can open and close any valves they wish, in order to allow the water to proceed downward through the town to the "Lake" at the bottom. Typical uses may include watering a garden, having a bath, washing dishes, making ice for the hockey arena, washing a car, fighting a fire, making a drink, watering a lawn, flushing a toilet, filling a swimming pool.

The very young will appreciate the simple activity of operating the hand pump and seeing the flow of the resulting water, even being able to control it by opening and closing valves. For older children and adults, representations of common water use in daily life will provide provocative links to real world experiences and appreciations of Water.



5. Nature in the News - A Tackboard for recent articles and photos about Nature This Tackboard will fill the space above the Kitchen Counter, closing off the Kid's Kitchen from the Exhibit Space. The Tackboard will be installed to be easily removable when it is desired to open the Kitchen for special programs. The Tackboard will be divided into commonly recognized categories to prompt awareness of Nature's diversity. Through the posting of current articles and photos, it is intended to celebrate and inform about current affairs regarding local Nature and Natural Resources.



6. Salmon Pinball - The Salmon Life Cycle

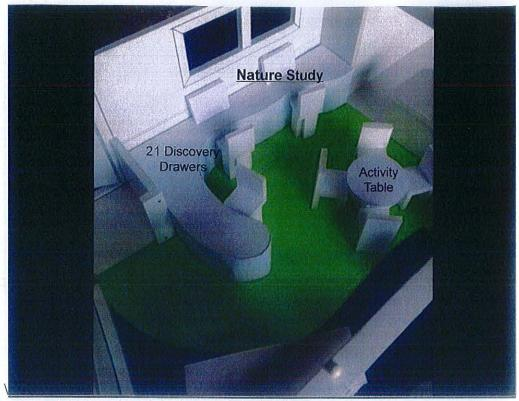
A pinball machine is made to represent the life cycle of salmon. A single ball represents a salmon fry, shot out into the world to grow and attempt to return to its spawning place. The ocean is at the top of the game and the return journey on the river is represented with obstacles and barriers in the return path, some of which can be controlled to allow the "salmon" to proceed. There would be a seal, fisherman, a hydroelectric dam, a bulldozer spoiling the water as it goes through the creek, a bear fishing, a Great Blue Heron, etc.

The game is based on one at the ECHO Discovery Centre in Burlington, Vermont.

7. Kid's Kitchen - A Place for Special Family Programs about Food

The commercial kitchen is repurposed as a place for special activity programs about food. Programs for children or family members together could include processing of fruits and vegetables, candy making, soup making, special healthy drinks and all manner of topics involving kitchen activities for making healthy foods.

The Kid's Kitchen will be closed to the public during normal visiting hours. A door will be installed to separate and secure the area. A Tackboard Screen will be made to fill the space above the existing counter, providing a visual and physical barrier to secure the Kitchen, but doing it in a manner that adds visually and meaningfully to the Children's Museum, as described above in "Nature in the News".



8. Nature Exploration - Activity Counter & Discovery Drawers

A long curving counter at normal table height displays items relevant to nature studies. 21 Discovery Drawers built into the counter are divided into 7 sets for different topics such as birds, snakes, insects, trees, flowers, berries, mammals, soils, ecological zones. Each drawer set has three drawers representing 1) Local, 2) Continental, 3) World examples. Drawers contain a variety of 1) specimen displays under glass, 2) hands-on activities to take to the Activity Table, 3) toy props or pictures from magazines such as National Geographic, etc. The variety of things one may find to do or see in the Discovery Drawers is intended to provoke curiosity and exploration of many drawers.

Special features of the Nature Counter are 1) Video Magnifiers, and 2) Binoculars. Scope-On-A-Rope hand held video magnifiers encourage group sharing of explorations when the images are visible on a video screen. Binoculars allow the experience of looking out into the Forest through the south wall's windows.

9. Activity Table with chairs for four or five people is a place for playing games, doing puzzles, and engaging with any of the activity boxes from the Discovery Drawers.

10. Enlarged South Wall Windows in SW Corner - to Allow Viewing of the Forest In order to facilitate appreciation of the Forest and binocular viewing by children in the Museum, it is recommended that the SW windows be made larger, lowering the sills by adding one row of window panes similar to those already existing. This will not compromise the historic character of the Schoolhouse exterior because these are windows hidden away on the south side of the building and not visible from the main street or central area of the Heritage Village. The value to visitor experience will be to greatly open up interest, and integrate the Forest as a meaningful aspect of a visit to the Heritage Village and Park.

11. South Entry - from the Forest - Shuswap Canoe

A partial Shuswap Carved Canoe is connected to the entry platform at the south doors, the entry doors facing the Forest. The canoe may be entered by simply stepping in through an open portion near the door. It will have paddles and some typical items to suggest practical use.

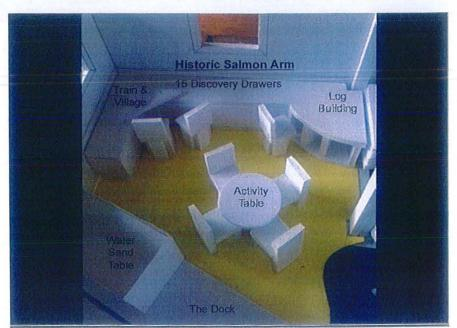
12. Story Telling & Reading Circle - A Mini Suggestion of a Shuswap Winter Home The circular sitting area promotes easy cozy comfort and sociability while reading or sharing stories. The top shelf is filled with books on all topics related to the Children's Museum, but especially those for Nature. A model of a Winter Home (Pit House) will be available in a small sealed case for easy handling and study. In addition to books, there may also be some simple games easy to play without a table.

13. Log Building Counter - Canadian (Lincoln) Logs

Mini logs are available on the counter in abundant quantity to encourage creative use by children and adults. Tools and photos of local historic log buildings are on the walls.

14. View to the Village Main Street - Interactive Camera / Telescope


A controllable camera allows telescopic views of the Heritage Village Main Street and buildings. A video screen shares the view, encouraging a social experience among visitors while viewing and discussing the buildings and people on the street.



15. /16. Village Exploration - Activity Counter / Discovery Drawers / Activity Table 5 Discovery Drawer Sets (15 Drawers) are filled with items for handling, such as games, puzzles, photo albums, and appropriate artefacts. As in the Nature Discovery area, some drawers have sealed glass tops to allow viewing of artefacts on display inside them.


17. Countertop Viewing of Historic Photos with Scope-On-A-Rope

Historic photos placed under a glass countertop cover can be viewed in magnified detail through a Scope-On-A-Rope microscope and a Video Screen. A pack of "Scavenger Hunt Discovery Cards" can suggest things to look for in the photos.



18. Train Table - Brio Train Set & Salmon Arm Village

In a dedicated area at the NE corner of the Counter Top, a large quantity of Brio Train pieces encourages some elaborate train track building. Special items can be selected to represent features common to Salmon Arm. Simple wood block façade models of Salmon Arm historic buildings such as those in the Heritage Village will enhance this play area. Historic photos of the town and trains will be placed on the walls.




19. Interactive Table with Water, Sand & Topical Toy Figures

Water and sand combine for gentle play on a slightly sloping table-trough with low side walls. A closed water system involves a reservoir tank and small electric pump built in and hidden below the table. Mortar sand provides the moveable and shapeable landscape. A variety of toy props and figures can be available to create different scenes in the table's landscape. The play props can be changed from time to time for variety or to suit any special exhibits currently on display at the Heritage Village.

One side of the Water Table is easily accessed by adults. The other side can be accessed by young children while standing on the platform known as The Dock. With the small children's standing area located between the Water Table and the Steamboat wall, there is no risk of falling off the raised platform. Based on experience from other Children's Museums, this should be a satisfying play area for visitors of all ages, and in particular a place for social interaction area between them.

20. The Dock - A Raised "Loading Platform" with Cargo For the Steamboat

A simple wooden board deck on the floor between the "Blue Water" and the "Creamy Land" provides a place for Discovery Suitcases and Apple Boxes, stacked and ready to load on the deck of the Steamboat, or unload, as the case may be. The Suitcases can be filled with objects to represent particular people of local history. The Apple Boxes can be decorated with reproductions of historic box labels. Loading and unloading can be done by hand or with a simple crane attached to the nearby column.





21. Simple Loading Crane - Hand-Cranked and Swinging

A simple swinging crane arm supported by the column at the end of the Dock will allow crates and suitcases to be lifted and moved from the Steamboat to the Dock, or the other way. The elevated level of items lifted by the crane will be limited and always kept low for safety. However, the act of doing real "work" is what gives Children's Museums vitality. Lifting and lowering will be accomplished by a hand-cranked winch designed for safe use by small children.

22./23./24. - Museum Display Cases - Showcases for Artefacts & Special Projects
Attached to the room's central column, at the end of the Dock, a large Display Case with
glass doors on both sides allows exhibits of artefacts and the results of museum program
projects or contests. Objects on display might be things brought in by children, found
things such as a wasp nest or a fossil, or crafted objects that help tell the story of local
history. A display could be made of items made from Lego for a special contest.
Photos of local wild flowers or special views of old buildings might be displayed.
Diverse geological specimens could be displayed along with explanations of their origins
and local locations. Creative models made by children could be displayed.
The Display Case is for changeable displays, as much as possible the result of collection
activities by local children. These might be casual collection events or periodic contests.
It offers a special yet simple opportunity for sharing and community engagement.

Sky Blue Ceiling & Ceiling Clouds - Reflectors and Refractors for Ceiling Lights
Sculptural thin cloth "Clouds" below each renovated light fixture disperse the light in the room while adding character and suggesting the atmospheric role of clouds in the Museum's theme of Water. Made with cloth on light wire frames, for convenient maintenance the "Clouds" will be designed for easy removal and washing.

The Floor - Colours - Carpet or Paint


Colours of flooring help define the four major areas of the Children's Museum. 1) Blue for Water, 2) Green for Nature, 3) Creamy Yellow for the Village, and 4) Tan for the Story Circle.

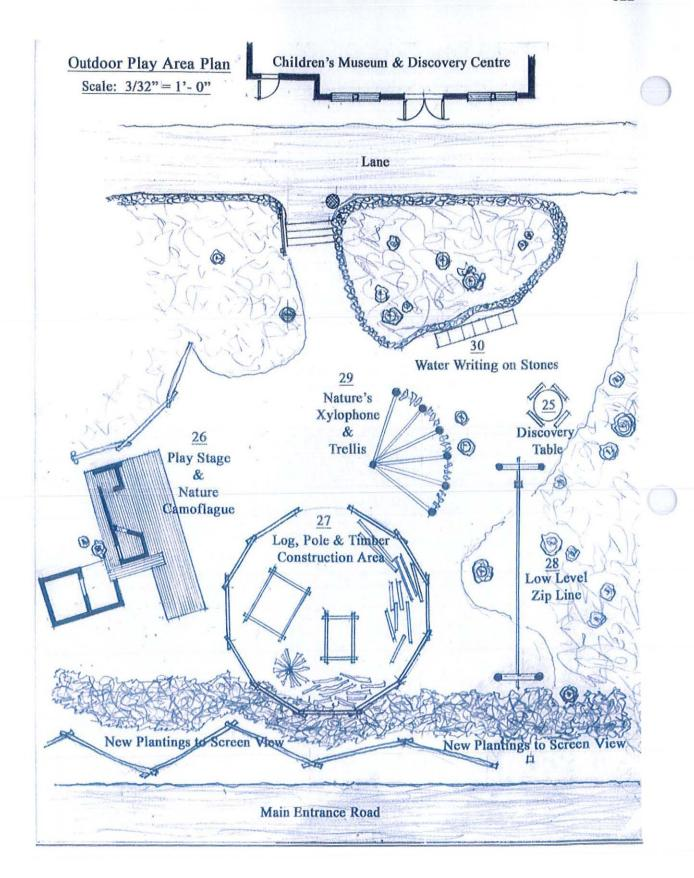
A floor helps set the atmosphere for any environment. In a Children's Museum, levels of activity can be the key ideas to consider in deciding on flooring. Carpet is preferred in order to keep sound levels low. Low sound levels promote thoughtfulness, sociability, and calm activities.

The softness of carpet compared to the hardness of painted concrete suggests a cozy friendly place like home. Carpet is also suitable for floor play by the very young because of its comfort. It makes the place comfortable for everyone.

Carpet requires regular vacuuming for cleaning and general maintenance. However, both carpet and painted surfaces have to be cleaned nicely for public occupancy, and painted floors require washing.

Modern Nylon Carpet Tiles would appear to provide the best flooring option for the Children's Museum. They offer the durability and comfort as well as layout economy.





Outdoors in the Forest - Related Outdoor Activity Centres

There are many opportunities for outdoor Nature Discovery activities. Below are a few simple examples. Local naturalists could help expand this concept to the trails around the property, extending the Children's Museum outdoors to enhance the entire place as a unique "Discovery Centre" for marketing purposes.

25. A Discovery Table with benches can be located in the little wooded clearing just SE of the Schoolhouse. A few simple magnifying glasses can be secured to the table by chains, allowing personal exploration of natural subjects. If the table has a glass top, leaves and flowers and other specimens can be placed under the glass for viewing. Found items such as pine cones can be left on the table to prompt the ideas of discovery and examination.

Identity Cards can be available in boxes at the Table. They may have illustrations and descriptions of the various trees and shrubs and plants to be found in the area immediately around the table. The cards can be laminated to make them waterproof for outdoor use, simply leaving them available there in a box at the Table at all times.

A Soil Discovery activity involves digging a small sample of soil and using a magnifying lens to see what is living in it. Comparing samples from differing environments can be a delightful and enlightening experience. With hand-held magnifying lenses chained to a table, this activity can be combined with clipboards for drawing. Also available there is a homemade waterproof outdoor Field Book with pictures and simple descriptions of the most common soil critters living in the area(s). Fresh drawings can be posted for sharing on a large tack board.

- 26. An Interactive Camouflage Display located at the play place's Outdoor Stage, can include a mirror and some large pieces of selectively patterned cloths to allow observation of the effects of camouflaging oneself against background environments. Displays of insects that accomplish camouflage can be here too, sealed in cases and fixed to walls.
- 27. A Log Building area allows the construction of fantasy structures using logs, boards and poles of a variety of sizes. The materials will be carefully prepared and of appropriate sizes for safe use. This area will be surrounded by a low wooden fence to make sure that the risks are contained and those who might be vulnerable, especially tiny tots, do not enter. Boards and logs will be notched for interlocking use when stacked.
- 28. A Low Level Zip Line hanging from trees will allow participation in a popular activity. This will make use of the natural sloping of the land in the play area. A take off spot might be the south end of the stage platform. This would keep the flight zone off to the side of the play space, reducing risk of collisions.
- 29. A Nature Xylophone is made with resonant wood and metal pieces suspended from a sculptural structure of natural poles and tree limbs.
- 30. Water Writing Stones provide a water play activity where paint brushes are used with water to make temporary drawings on slate stone or faux-stone tablets.

Children's Museums with Outdoor Spaces & Activities

Here are six Children's Museums with outdoor activity areas. They are all very large museums, indicating substantial audience and visitor use. https://www.playgroundprofessionals.com/playground/theme/6-great-childrens-museums-outdoor-play210

Of course, there are many small Children's Museums with outdoor areas, generally based on local interests of the local environment. The six large museums in this list simply have a greater web presence. It is well worth taking some time to explore their web sites to see the variety of approaches possible.

- 1) CHILDREN'S DISCOVERY MUSEUM OF SAN JOSE, CALIFORNIA https://www.cdm.org/visit/exhibits/bills-backyard/
- 2) KIDSPACE CHILDREN'S MUSEUM, PASADENA, CALIFORNIA https://www.kidspacemuseum.org/exhibits/arroyo-adventure
- 3) BAY AREA DISCOVERY MUSEUM, SAUSALITO, CALIFORNIA http://bayareadiscoverymuseum.org/exhibit/lookout-cove/
- 4) PORTLAND CHILDREN'S MUSEUM, OREGON https://www.portlandcm.org/exhibits/outdoor-adventure and https://www.portlandcm.org/exhibits/zoom-tree
 Ahhhh, if only Haney Heritage Village had a Zoom Tree!!!
- 5) HANDS ON CHILDREN'S MUSEUM, OLYMPIA, WASHINGTON https://www.hocm.org/outdoor-discovery-center/
- 6) CHILDREN'S MUSEUM OF DENVER, COLORADO https://www.mychildsmuseum.org/exhibits/joy-park/ and https://www.mychildsmuseum.org/exhibits/adventure-forest-in-joy-park/

Overall Budget for Planning Purposes

The values on the Planning Spreadsheet are for anticipated costs for each line item. They include Labour and Materials. Some, such as carpets and drawer cabinets, are based on quotes from local suppliers. Others are based on thoughtful consideration.

Following common practice, it would be advised to add a 10% Contingency Fund to the Budget in order to have a workable estimate of potential total costs.

For example:

With the Museum area at 864 sq ft: \$70,000 = \$81 per sq ft.

With a 10% Contingency Fund added: \$77,000 = \$89 per sq ft.

Common values for basic exhibit developments in Children's Museums in North America are from \$125 to \$170 per sq ft. More elaborate exhibits can cost \$300 to \$600 per sq ft. Estimates here are based on use of local skills, simplicity of design, and applying frugality to the process and finish. The level of use here will not be as intense as at museums in big cities, so there is some benefit from using more simple materials and methods. For example, graphics can be very elaborate or quite simple. A simple style of design can still communicate ideas very effectively while being less expensive. Where limited, available funds can be put more effectively to meaningful research and inspiring text writing than to elaborate graphic displays.

The Objective

Overall, the objective for this facility is to encourage life-long learning as a normal aspect of human development. For facility design, this means providing meaningful and engaging things for people of all ages, and also providing natural opportunities for social interactivity during the process of exploration. Tables and chairs promote social sharing. A diversity of displays and activities provide things suitable for a diversity of individuals. Hands-on activities stimulate the senses and promote active memories.

The diversity of topics possible in a Children's Museum or Discovery Centre creates opportunities for the museum's engagement with a variety of community organizations and individuals. By inviting them to contribute through sharing their special areas of expertise, a broad local interest in the use and support for the Children's Museum can grow naturally. Involving them in the details of display information and exhibit items will make for natural connections with the local community, and facilitate increased visitation. Children's Museums and Discovery Centres have a tendency to become extremely popular.

Every Children's Museum is visited by both Children and their Adults. It is an opportunity for the adults to demonstrate to the children what it is to be an interesting and interested adult. It is an opportunity for adults to be reminded what it is to be a child with an open mind and experiences yet to discover. It is an opportunity for all to learn something new and relevant for their local life and its environment.

No.	ITEM	DETAILS	SIZE		TOTAL	
	- Last update November 2 -		or	COST	COST	
		ST - Costs include Materials and Labour	Qty	\$	79,075	
		um Furnishings & Displays			71,075 8,000	
	Cost for Outdoor Discovery & Play Features					
1	Steamboat Pilot House - North Entry Vestibule	Steamboat Deck & Cabin & Ramp - 7' x 9' = 64 sf	64	40	2,560	
•	Steam Dury 100 House 1101 Hay 100 May	Ship's Wheel & Interior Hardware	1	500	500	
		Ship's Bell	1	100	100	
		Graphics = Maps, Photos, Texts, Ship's Log & Day Notes	1	400	400	
2	North Entry Wall				0	
	a) Honour Wall - Commemoration Plaque	Recognize Contributors, Supporters & Donors	1	200	200	
	b) Salmon Arm Facts & Statistics - Wall Graphic	Interesting facts and statistics about Salmon Arm	1	500	500	
					0	
3	Mt. Ida Wall - Salmon Arm Landscape	Local Geology and Landscape brought to life - graphic display	1	2000	2,000	
					0_	
4	Interactive Water Wall - Water Uses in Salmon Arm	Water Pump, Pipes, Valves & Graphics to Illustrate Local Uses	1	2500	2,500	
					0	
5	Nature in the News - Removeable Tackboard	- Current nature stories from newspapers and magazines	1	200	200	
	or Nature Banner - filling space at Kitchen Counter	or Graphic Forest Photo on roll-up hardware - 7' x $4' = 28 \text{ sf}$		2,000	0	
					0	
6	Salmon Pinball - Interactive Ecco-Game	Salmon Life Cycle Illustrated through Pinball Game	1	3000	3,000	
_	TOTAL TOTAL	Details selection Little of Constraints	1		0	
7	Kid's Kitchen - existing kitchen facility	Retain existing kitchen for special program use	į,	0	0	
	a) Door to Kitchen - Install a Door to Secure Kitcher	Plain Door Skin to allow installation of a Nature Graphic	1	300	300	
0	Discovery Durway Country Notice Studies	Counter and Drawers - 18' x \$50/ft	18	50	900	
8	Discovery Drawer Counter - Nature Studies	7 - 24" wide 3 Drawer Sets @ \$600 = \$4,200	16 7	50 600	4,200	
	a) Interactive Discovery Itams Access in Drawers	A variety of artefacts, specimens & interactive games (8x3+24)		100	2,400	
	b) Interactive Magnifiers - for Top of Counter	2 Scope-On-A Rope Magnifiers, 4 lenses & Stand	2	1,000	2,400	
	Neture Specimens for Display and Evamination	A Variety of Specimens - Flora, Fauna, Insect, Geological	1	3,000	3,000	
	c) Nature Specimens - for Display and Examination	Binoculars or Video Telescope to share views of the forest	1	500	500	
	d) Binoculars or Telescope - to View Foreste) Graphics for Nature Study Area	A variety of graphics, photos and texts	1	3,000	3,000	
	e) Graphics for Nature Study Area	Triange, or Bushings, Karana and and a			0	

9	Discover Table & Chairs - Activity Place	Social Place for Interactive use of Discovery Drawers, Etc.	1	300	300 0
10	Enlarge SW Windows - to Improve View to Forest	Lower Sill to add one layer of panes, improving view access	1	2,000	2,000 0
11	Shuswap Dugout Canoe - beside South Entry	Half of a Traditional Carved Canoe - positioned for easy access	1	5,000	5,000
	a) Landscape Around Canoe - Rocks & Faux Soil	Faux Landscape built with carved foam insulation	1	2,000	2,000 0
12	Story Telling Circle - for Sitting, Reading, Talking	Construction of the Story Circle - 10' x 14' = 140sf	140	20	2,800
	a) Books & Resources - for Reading & Story Circle	Books, Faux Furs & Props for Storytelling (Hand Puppets)	1	1,500	1,500 0
13	Log Building Activity	"Canadian Logs" (Lincoln Logs) in abundant quantity	1	100	100 0
14	Video Telescope - to View Main Street Buildings	Interactive Telescope & Video Screen	1	1,000	500 0
15	Village History Discovery Drawer Counter	Counter & Drawers - 18' x \$50/ft	18	50	900
		5 - 24" wide 3 Drawer Sets @ \$600 = \$3,000	5	600	3,000
	b) Interactive Items - for Access in Drawers	A variety of artefacts, specimens & interactive games (8x3+24)	24	100	2,400 0
16	Discover Table & Chairs - Activity Place	Social Place for Interactive use of Discovery Drawers, Etc.	1	300	300 0
17	Interactive Magnifier - Scope-On-A- Rope	Video Microscope & Video Screen - to study Historic Photos	1	1,200	1,200 0
18	Countertop Interactives - re Village Life	Village Building Pieces, Brio Train Set, etc.	1	2,000	2,000 0
19	Interactive Water Table - Water, Sand & Story Props	Slow-flow Water & Sand Table for use by Adults and Children	1	3,000	3,000 0
20	Dock for the Steamboat - Wooden Raised Platform	Wooden Deck, Suitcases, Apple Boxes & Crates - 14'x4'=56 sf	56	20	1,120 0
21	Simple Loading Crane to Load Cargo at Dock	Hand Cranked & Swinging - light weight parcels			0 0
22	Museum Display Case - Large	Glass Walled Display Case for Specimens and Projects	1	1,200	1,200 0
23	Museum Display Case - Medium	Glass Walled Display Case for Specimens and Projects	1	800	800 0
24	Museum Display Case - Small	Glass Walled Display Case for Specimens and Projects	1	600	600 0

A-1	Floor Paint - $32' \times 27' = 864 \text{ sf}$	Painted Floor Option - \$740 Epoxy or & \$600 Porch & Floor	864		0
	or	or (includes paint & installation)			0
A-2	Floor - Carpet Tiles - 582 sf needed in 3 colors	Commercial Carpet Option - Nylon Tiles - 4 colors (includes delivery, special floor prep, instalation)	65		4,975 0
A-3	Ceiling Light Fixtures & Clouds	Broad Reflective Lighting Fixtures & Suspended "Clouds"	1	4,000	4,000 0
A-4	Paint Ceiling - Sky Blue	Paint ceiling & walls down to window tops 34' x 29' = 986 sf	986	2	620 0
A-5	Kid's Kitchen - Special Space for Food Programs	Retain Existing Kitchen Facilities for Special Activities		0	0 0
A-6	Storm Windows - to retain heat during Winter	Removeable Storm Windows - 10 units @ \$250	10	250	2,500 0

OUTDOOR DISCOVERY ACTIVITIES & PLAY YARD			8,000		
25	Discovery Table, Benches & Hands-On Activities a) Magnifying Glasses, Activity Cards, Games	A large rustic table with Nature items for studying objects. Waterproof cards for games and identifying natural specimens.	1	800	800 0 0
26	Camoflage Display - Become a Butterfly or Moth	With a mirror on the stage and some patterned cloth to wear, it is possible to see how camoflague works for animals.	1	200	200 0 0
27	Log Building - An Activity Place for Little Engineers	Small logs, poles and timbers allow construction projects. A Rail Fence encloses the work area for safety and interest.	1	2,000	2,000 0 0
28	Low Level Zip Line - Fly through the Forest	A 30' long Zip Line suspended low enough to allow children to hang and just above the ground.	1	2,000	2,000 0 0
29	Nature Xylophone & Trellis - musical sounds	Diverse materials are hung from the Trellis so they can make musical sounds when struck with a wooden mallet.	1	2,000	2,000 0 0
30	Water Writing Stones - Slate / Water / Paint Brushes	Drawings with water on slate allow creating temporary art.	1	1,000	1,000 0

NOTES & QUOTES	for MATERIAL CHOICES			
Floor Paint - $32' \times 27' = 864 \text{ sf} / \text{plan for } 800 \text{ sf}$	1) Epoxy - $400 \text{ sf} = \$120 \times 2 = \240	2	120	24
Materials Only (General Paint/Sherwin WIlliams)	2) Water Based - $400 \text{ sf} = \$40 \text{ x } 2 = \$80 \text{ (Ben Moore} = \$100)$	2	40	8
Labour	\$500	1	500	50
Total Installation (Epoxy)				74
Floor Carpet - 32' x 37' = 864 sf = 96 sq yds	1) Nylon - Better Lasting & Easier Cleaning = \$40/sq yd	96	40	3,8
Materials Only	2) Polypropylene - Less Costly = \$20/sq yd	96	20	1,9
Labour	\$1,000	1	1,000	1,0
Total Installation	Nylon carpet			\$4,
Floor - Nylon Carnet Tiles (Nufloors quote - Vernon)	"Color Frame" style / 3 colours - includes special floor prep			64
21001 Tigate Carpet Thes (Tuneous quote Vollier)	Color France Style / 3 Colours - Meludes special floor prep			\$4,9
Ceiling Paint - 34' x 29' = 986 sf	1) Water Based - for economy in ceiling painting			Γ
Materials Only (General Paint/Sherwin WIlliams)	Water Based - $400 \text{ sf} = $40 \times 3 = 120	3	40	12
Labour	\$500	1	500	50

THIS PAGE INTENTIONALLY LEFT BLANK

CITY OF SALMON ARM

Date: October 15, 2019

a) Moved: Councillor

Seconded: Councillor

THAT: Council accept the revised 2019 Community Resiliency Investment application that proposes an adjustment to treatment unit locations in the Canoe Creek Watershed from the TU requiring road upgrade and bridge/culvert installation to a treatment unit across from the gravel pit TU2 ~5.1ha. This revised application also includes shifting a couple of treatment units on IR 2 for NIB to treat TUs 3a and 4c.

b) Moved: Councillor

Seconded: Councillor

THAT: Council accept the 2020 CRI application to treat TU1&3 in the Canoe Creek watershed to accommodate a Fir Bark Beetle outbreak, and to treat Little Mountain Park as well as support treatments of IR2 TUs 2a,b and 3b,c,d and IR3 TU1.

c) Moved: Councillor

Seconded: Councillor

THAT: the proposed changes to the 2019 FES proposal shifting the treatment areas to accommodate the Bark Beetle outbreak on the west side of East Canoe Creek to accommodate the beetle management work being carried out by Canoe Forest Products on Crown Provincial Lands, and to undertake wildfire fuel management work along the base of Mt. Ida in cooperation with BC Timber Sales, and to undertake fuel management. Further changes will also be proposed to treating areas around IR2 Chase. TU's have not been confirmed for Mt. Ida.

Vote Record

- Carried Unanimously
- Carried
- □ Defeated
- Defeated Unanimously Opposed:
 - HarrisonCannon
 - □ Cannon □ Eliason
 - □ Flynn
 - 11,111
 - Lavery
 - □ Lindgren
 - Wallace Richmond

Item 18.1 - continued

CITY OF SALMON ARM

Date: October 15, 2019

d) Moved: Councillor

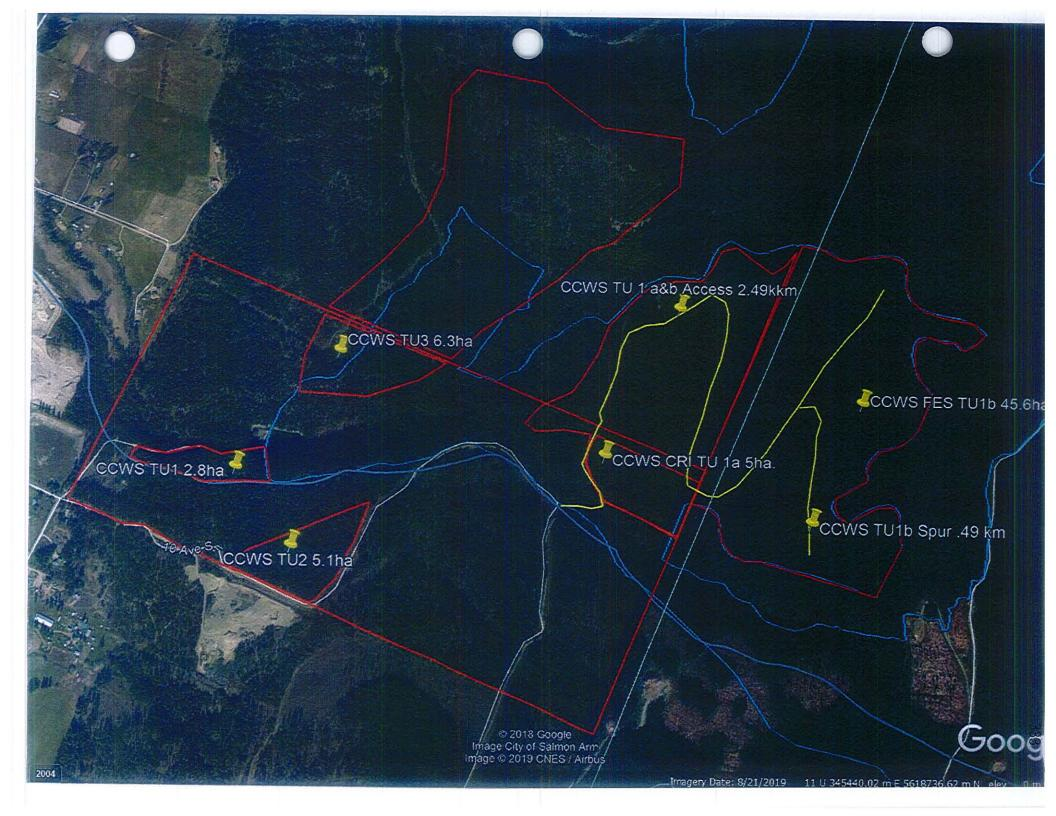
Seconded: Councillor

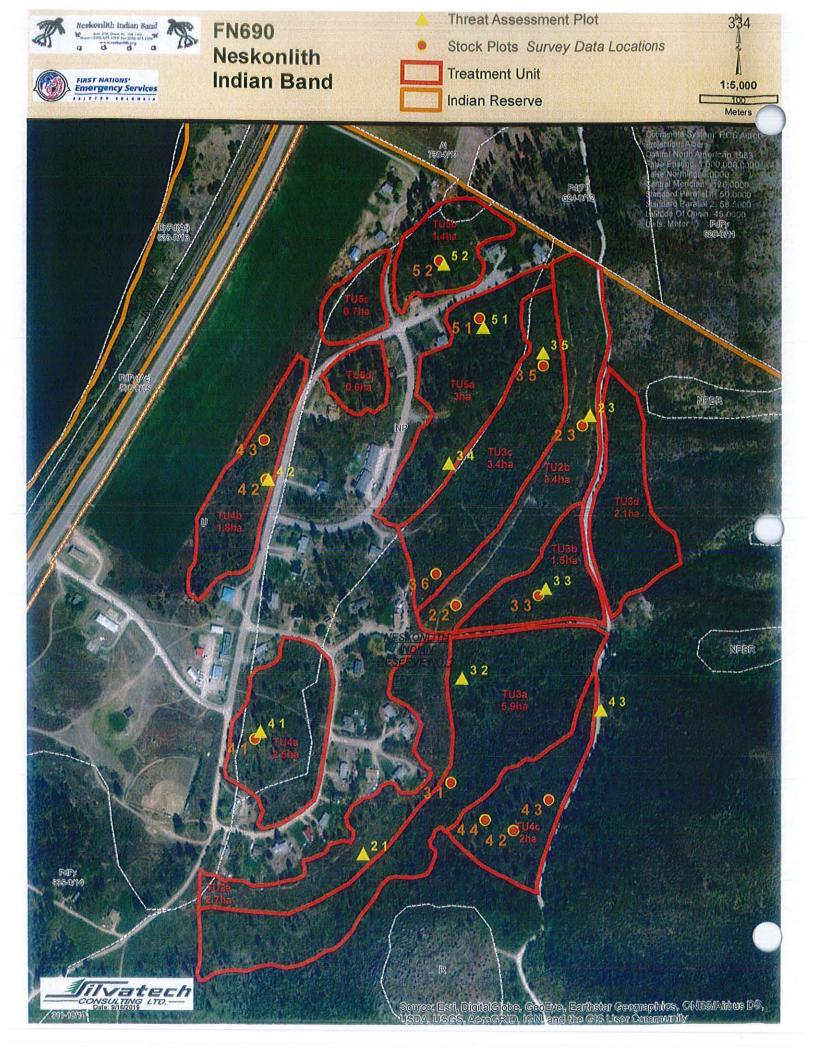
THAT: motion 0458-2018 be amended as follows:

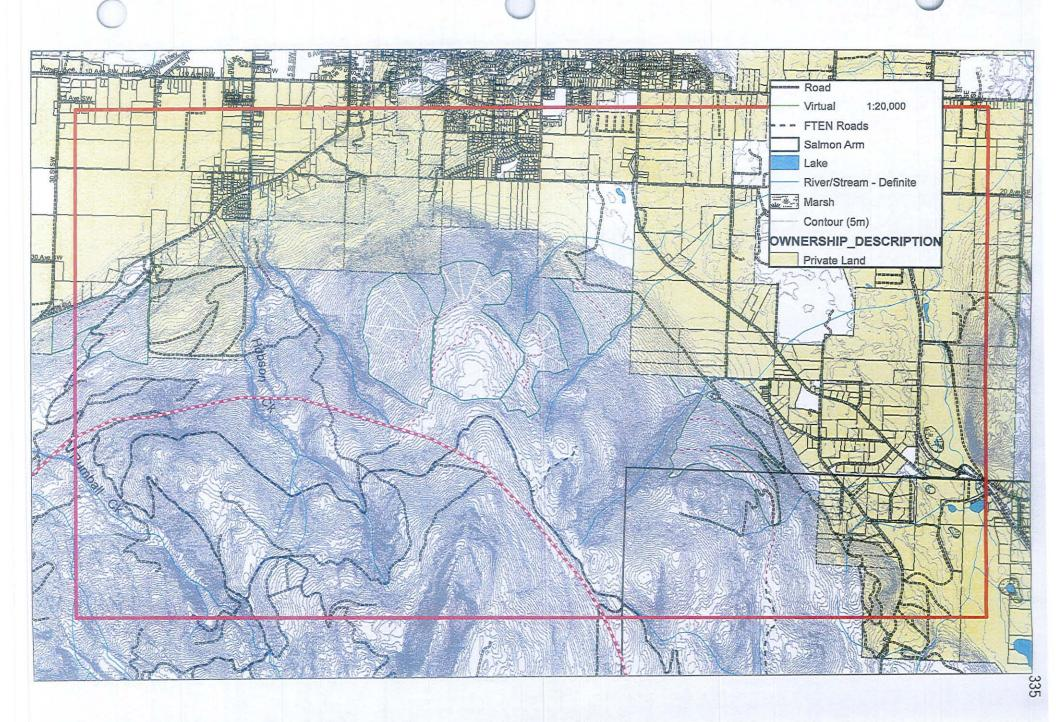
"Council authorize the sole sourcing of these works and services to "Sk'atsin Silvatech Ventures LLP", a Neskonlith Indian Band subsidiary ."

Vote Record

- □ Carried Unanimously
- Carried
- Defeated
- Defeated Unanimously Opposed:
 - Harrison
 - Cannon
 - Eliason
 - □ Flynn
 - □ Lavery
 - □ Lindgren
 - □ Wallace Richmond









City of Salmon Arm Regular Council Meeting of October 22, 2018

18. OTHER BUSINESS

1. <u>Wildfire Protection (Community Resiliency Investment Program and Forest Enhancement Society Wildfire Risk Reduction Program)</u>

Councillor Lavery spoke regarding the Wildfire Protection (Community Resiliency Investment Program and Forest Enhancement Society Wildfire Risk Reduction Program).

0458-2018

١,

Moved: Councillor Lavery Seconded: Councillor Jamieson

WHEREAS the City of Salmon Arm and neighbouring lands have been and are vulnerable to the threat of wildfire;

AND WHEREAS Council recognizes the importance of mitigating these effects where possible;

AND WHEREAS Local Governments and First Nations are increasingly working together to address common interests, challenges and mutual opportunities for their communities;

AND WHEREAS at the May 14, 2018 Regular Meeting of Council, Council Resolved to proceed with an application for Provincial funding for wildfire risk reduction and prevention, in a joint application with the Neskonlith Indian Band as follows:

THAT: Council direct staff to move forward with option 1, as outlined in the staff report dated May 1, 2018;

AND THAT: associated costs of data collection and/or preparation of an application for Provincial funding be shared with the Neskonlith Indian Band;

AND FURTHER THAT: Council authorize the sole sourcing of these works and services to Silvatech Consulting Ltd.;

AND WHEREAS such a model / partnership may lead to partnerships with other First Nations and neighbouring communities;

THERFORE BE IT RESOLVED THAT Council accept the proposal from Neskonlith Indian Band (NIB) to prepare, pro-bono, an application under the Community Resiliency Investment Program (CRI) on behalf of the City of Salmon Arm and the NIB that will serve as the first step in a community to community approach to addressing wildfire risks in the area;

AND THAT Council authorize the use of \$15,000.00, which was allocated in the 2018 Budget for the purpose of undertaking a wildfire mitigation initiative, to cover any necessary expenses related to a CRI and/or Forest Enhancement Society of BC (FESBC) application and any next steps that may be required from either the CRI or FESBC programs;

AND FURTHER THAT any resulting work or contract(s) which may arise from a successful CRI or FESBC application (other than which is considered community to community) will be administered /awarded in accordance with the City's procurement process and program guidelines, if applicable.

THIS PAGE INTENTIONALLY LEFT BLANK

CITY OF SALMON ARM

Date: October 15, 2019

Moved: Councillor

Seconded: Councillor

THAT: Development Variance Permit No. VP-501 be authorized for issuance for Lots 1 & 3, Section 5, Township 20, Range 9, W6M, KDYD, Plan 31652, which will vary Subdivision and Development Servicing Bylaw No. 4163 as follows:

1. Waive the requirement to install a fire hydrant to the minimum 90 metre spacing along Auto Road SE.

[Presch, A./Neudorf, W.; 5501 46 Avenue SE; Fire Hydrant Requirement]

Vote Record

- Carried Unanimously
- Carried
- Defeated
- □ Defeated Unanimously Opposed:
 - □ Harrison
 □ Cannon
 □ Eliason
 □ Flynn
 □ Lavery
 □ Lindgren
 - □ Wallace Richmond

CITY OF SALMONARM

TO:

His Worship Mayor Harrison and Members of Council

FROM:

Director of Development Services

DATE:

September 16, 2019

SUBJECT:

Development Variance Permit Application No. VP-501

Legal:

Lots 1 & 3, Section 5, Township 20, Range 9, W6M, KDYD, Plan 31652

Civic Address:

5501 - 46 Avenue SE

Owner / Applicant: Presch, A.

Agent:

Neudorf, W.

MOTION FOR CONSIDERATION

THAT: Development Variance Permit No. VP-501 be authorized for issuance for Lots 1 & 3, Section 5, Township 20, Range 9, W6M, KDYD, Plan 31652, which will vary Subdivision and Development Servicing Bylaw No. 4163 as follows:

Waive the requirement to install a fire hydrant to the minimum 90 metre spacing along Auto Road SE.

STAFF RECOMMENDATION

THAT:

The motion for consideration be defeated.

PROPOSAL

The subject property is located in the Industrial Park at 5501 – 46 Avenue SE (Appendix 1 & 2). The applicant is requesting to vary the provisions of the Subdivision and Development Servicing Bylaw No. 4163, by waiving the requirement to install a fire hydrant along Auto Road SE, to meet the minimum spacing of 90 metres as specified for properties zoned industrial. The applicant has submitted a letter of rationale, site plan and photos attached as Appendix 3.

BACKGROUND

The property is designated Industrial - General in the City's Official Community Plan (OCP) and is zoned M-1 General Industrial Zone in the City's Zoning Bylaw (Appendix 4 & 5).

The owner of the property leases the property to Talius, a business which specializes in rollshutters & screens. The building on the property contains both Talius's head office and manufacturing plant. Building Permit No. 16112B was issued for a 600 m² (6,459 ft²) addition to the building to increase warehouse space and to add a loading bay. The building permit was issued in May, 2019 with a declared value of construction of \$475,000.

As a condition of the building permit, two fire hydrants are required as frontage improvements. The subject property has existing fire hydrants along the Auto Road and 46 Avenue frontages. The three closest fire hydrants to the subject property are spaced on average approximately 130 metres apart and do not meet the required minimum spacing of 90 metres as specified in the Subdivision and Development Servicing Bylaw (Appendix 6).

The estimated cost for the fire hydrants, including a standard 25% contingency is \$30,000. The owner/applicant has bonded for the cost of two fire hydrants and this variance request is to waive the requirement to install one of the two required fire hydrants. The applicant is requesting to waive the fire hydrant along Auto Road SE as they feel the grade would make the proposed fire hydrant inaccessible; contour map is attached as Appendix 7. However, the applicant does not object to the installation of the required fire hydrant along 46 Avenue SE, as they feel it would be beneficial.

STAFF COMMENTS

Fire Department

See attached referral comments (Appendix 8).

Building Department

No BC Building Code concerns.

Engineering Department

See attached engineering report (Appendix 9).

Planning Department

As per Subdivision & Development Servicing Bylaw No. 4163, all development (which includes building permits), are subject to the minimum servicing levels as specified in Table 1: Service Levels for Subdivision & Development (Appendix 10). Fire hydrants are included in the water service level and are to be spaced every 90 metres in industrial areas.

Industrial properties are exempt from frontage improvements if the footprint of expansion is equal to or less than 50m² (538 ft²). The building permit is for a 600 m² (6,459 ft²) addition to the building; therefore, it does not qualify for an exemption. The owner/applicant has been approved for an Industrial Revitalization Tax Exemption as the property is within the Industrial Revitalization Tax Exemption Area and the building permit value is in excess of \$300,000.

Currently there are six active building permits in the Industrial Park. Four properties (including this property) out of the six, have had a related variance application this year to waive the requirement to install fire hydrants (Appendix 11). One of the four applications, VP-497 for The Woodshop Millwork & Joinery Inc., located at 4921 Auto Road SE has an approved variance to waive the installation of one fire hydrant. VP-499 for T-1 Enterprises (5731 Auto Road SE) and Dinoflex (5590 – 48 Avenue SE) was a request to waive the installation of two hydrants; that application was defeated. In addition to the properties with active building permits, there have been three recent preliminary development proposals northwest of the subject property. If any of these proposed development plans proceed, each proposed development would trigger a minimum of two to four hydrants per development to be installed.

CONCLUSION

Staff appreciates the applicant's rationale and recognizes the lot has two frontages with three existing City fire hydrants; and, the applicant's proposal to install one hydrant along 46 Avenue SE is recognised.

Although, Fire Department comments indicate current hydrant locations are sufficient should a fire occur on the subject property, the department is not opposed to additional hydrants. In addition, the engineering report strongly recommends that the requirement to waive the installation of a fire hydrant be denied.

Considering the potential for future development in the industrial park, the City's ongoing participation in the Fire Underwriters Survey (which has an impact on insurance rates) and, the servicing level requirements of the Subdivision & Development Servicing Bylaw No. 4163, it is recommended Council deny this variance request.

Denise Ackerman

Planner, Development Services Department

eyn Pearson, MCIP,RPP

Director of Development Services





0 37.5 75 150 225 300 Meters



Subject Parcel



To:

City Of Salmon Arm
Development Services Department
500 – 2nd Avenue NE
Salmon Arm, BC V1E 4N2

September 12, 2019

Re: Variance Permit Application for 5501 - 46 Avenue SE

Dear Sir/Madam

This letter replaces the letter sent to you on July 17, 2019.

I have filed a variance permit application for the above address. The City Of Salmon Arm has requested that I pay for the installation of two fire hydrants in the Industrial Park. My request is that the City reduces its demand to the cost of the installation of one hydrant and that it produces a cost accounting after installation is complete.

My request rests on these points:

- 1. The proposed hydrant along Auto Road SE is of little benefit to my property as it is nearly inaccessible to my property. It is of much benefit to the businesses on the other side of the street who should pay for its eventual installation.
- 2. There is no binding external requirement that would press the City to implement its bylaw of the 90m rule right now.
- 3. The estimated cost of \$ 15,000 per installed hydrant seems high. I'd like to receive a cost accounting after substantial completion.

Point 1:

The hydrants in question will be installed like this:

One hydrant would be located alongside my property on 46 Avenue SE. I accept that this hydrant will be of benefit to my property and I am willing to pay the cost of installation.

The second hydrant would be installed on Auto Road SE. While this location also abuts my property it would add little value as it will be inaccessible, down a heavily wooded 7 meter high embankment. The other three hydrants - one existing and one proposed along 46 Avenue SE plus one existing at my driveway on Auto Road SE - would be far more accessible. Pictures are attached of Auto Road SE, showing the steep and wooded embankment as well as the easily accessible area along 46 Ave SE. Existing and proposed hydrant locations are marked in orange.

In case of fire the existing hydrants would also be abundantly sufficient as was confirmed by a representative of the fire department upon a recent unrelated visit.

The proposed hydrant on Auto Road SE would be of significantly greater benefit to the properties across the road. It appears that the City of Salmon Arm has adopted the principle that property owners who require a building permit are asked to pay for planned hydrants in the vicinity of their properties. If that is indeed the principle then I request that you approach the property owners across the street on Auto Road SE to pay for the hydrant whenever they require a permit next.

Point 2:

At the hearing on August 12th re Development Variance Permit 499 (Dinoflex) I heard city staff and the fire chief state that they believe the City's Insurance might possibly be cancelled if the 90 m hydrant spacing by-law was not implemented. "Believe" and "might" expressed the uncertainty about the statement. Factual evidence was not presented regarding the City's insurance coverage being at risk. For example, a statement from the insurance company would have clarified the matter. This indicates that there hasn't been great concern about the matter or it would have followed it already.

I subsequently followed up with an engineer whose career has been spent working for seven municipalities throughout British Columbia. These are his responses: The Underwriters' Society recommends the 90 m rule. It is a private society and it does not create laws. Insurance companies may prefer to follow its recommendations but they are by no legal means bound by them. Significantly, there has not been a case in British Columbia where a city has been denied insurance coverage due to not following the 90 m spacing recommendation. The impression gained is that it is sufficient to gradually move towards the guideline's implementation as a best practise. Progress towards that goal will be considered sufficient by insurers. The City of SA has time to implement its bylaw. Therefore it is reasonable to request that the City waits until the property owners across from my property along Auto Road SE apply for building permits and at that time be approached to pay for the additional hydrant.

1671 24 Street NE Salmon Arm, B.C. V1E 3M5 Canada email: presch@presch.org

Mobile: 250-832-5851

Point 3:

I would like to receive a cost accounting for the installed hydrant. I was charged \$30,000 for the installation of two hydrants which includes an estimated contingency of 15% – 20 %. Even disregarding the contingency the cost seems high. After a collision by a truck in Tsawwassen a hydrant was replaced for a total of about \$8,000. A damaged hydrant could potentially be more labour intensive to replace than cutting a new one into an existing waterline. A physical hydrant itself seems to cost about \$5,000. Considering that along my property the feeder pipes are already in place, located in shallow depth consisting of mere sand and easily accessible from the roadside it seems that an installed cost of \$12,000 - \$15,000 per hydrant is high. A cost accounting is therefore appreciated.

I have prepaid the anticipated cost of two hydrants in the amount of \$ 30,000 which should not be interpreted that I was in agreement with the City's request for two hydrants.

Thank you for your time and consideration. I or my contractor, Wolfgang Neudorf, would like to be in attendance at the hearing.

Sincerely,


Andreas Presch

APPENDIX 3: Letter of Rationale 348

A01



Approximate location of proposed hydrant



Hydrant on 46 Avenue SE



Hydrant on Auto Road SE



Hydrant at the corner of Auto Road & 46 Avenue SE







Print

Submit Form



DEVELOPMENT SERVICES DEPARTMENT Box 40, 500 - 2nd Avenue NE, Salmon Arm, BC, V1E 4N2 Phone: 250-803-4010 FAX: 250-803-4041

TO:

DIRECTOR OF DEVELOPMENT SERVICES (Kevin) PLANNING AND DEVELOPMENT OFFICER (Scott) PLANNING AND DEVELOPMENT OFFICER (Chris) PLANNING AND DEVELOPMENT OFFICER (Denise) MANAGER OF PERMITS & LICENSING (Maurice) FIRE DEPARTMENT (Brad) ENGINEERING & PUBLIC WORKS DEPARTMENT (Shelly) BC HYDRO, via email utilities group FORTISBC, via email utilities group TELUS, via email utilities group SHAW CABLESYSTEMS, via email utilities group

REFERRAL:

DATE:

July 31, 2019

OWNER:

Presch, Andreas, 1671 - 24 Street NE, Salmon Arm, BC V1E 3M5 Neudorf, Wolfgang, 2281 - 24 Avenue NE, Salmon Arm, BC V1E 3Y4 DEVELOPMENT VARIANCE PERMIT APPLICATION NO. VP-501

SUBJECT: LEGAL:

Lot 1 & 3, Section 5, Township 20, Range 9, W6M KDYD, Plan KAP31652

CIVIC:

5501 - 46 Avenue SE

ASSOCIATED:

n/a n/a

PREVIOUS:

APPLICANT / AGENT:

Attached is an application and supporting documentation for a variance to the Subdivision & Development Servicing Bylaw No. 4163. The applicant is requesting to waive the requirement to install fire hydrant(s)

Your comments are required A.S.A.P.

Thank you.

Denise Ackerman

Planner - Development Services

COMMENTS for VP-501

Current hydrant locations sufficient for combatting fire at this business however not opposed to additional hydrants

SIGNATURE: B. Shirley

DATE: August 1st, 2019

CITY OF SALMONARM

Memorandum from the Engineering and Public Works Department

TO:

Kevin Pearson, Director of Development Services

DATE:

05 September 2019

PREPARED BY: Chris Moore

OWNER: APPLICANT: Presch, Andreas, 1671 – 24 Street NE, Salmon Arm, BC V1E 3M5 Neudorf, Wolfgang, 2281 – 24 Avenue NE, Salmon Arm, BC V1E 3Y4 DEVELOPMENT VARIANCE PERMIT APPLICATION NO. VP- 501

SUBJECT: LEGAL:

Lot 1 & 3, Section 5, Township 20, Range 9, W6M KDYD, Plan KAP31652

CIVIC:

5501 - 46 Avenue SE

Further to the request for variance dated May 3, 2019; the Engineering Department has reviewed the site and offers the following comments and recommendations relative to the requested variances:

1. Waive the requirement to install a fire hydrant.

Subdivisions and Developments are required to complete frontage improvements to meet the service levels required in the Subdivision and Development Services Bylaw 4163 (SDSB) unless they fall under one of several exemptions.

Industrial properties are exempt from frontage improvements if the footprint of expansion is equal to or lesser than 50m2. This exemption was changed from the previous SDSB which had a value based exemption of up to \$150,000 because this resulted in many developers artificially lowering their building permit values in order to fall under the exemption. This building permit value is \$475,000 and does not fall under any previous or current exemptions.

The SDSB states that fire hydrant spacing shall be approximately, and in all cases shall not exceed 150 meters in low density residential zones and 90 meters in medium and high density residential zones, commercial, industrial and institutional (ICI) zones and 300 meters in ALR/Rural zones. Please refer to the attached map showing the hydrant coverage deficiencies. The hydrant installations are the only frontage improvement that this property is subject to through the SDSB.

It is understood that the applicant is willing to pay for the hydrant on 46 Avenue SE, but requests a variance to the one required on Auto Road, because he sees the hydrant on 46 Avenue as being of direct benefit to his property, but believes that the hydrant on Auto Road would only benefit the property across the road. It should be noted that the SDSB requirement to install hydrants is not intended to directly benefit only the property fronting the hydrant, but is a frontage upgrade obligation that benefits all properties using that part of the road. Waiving this requirement would put the full burden of providing this hydrant on the much smaller property on the north side of the road should they undertake any development in the future.

DEVELOPMENT VARIANCE PERMIT APPLICATION NO. VP-501Page 2

Fire Hydrant spacing recommendations are provided by the Fire Underwriters Survey (formerly the Insurers' Advisory Organization and Canadian Underwriters Association), a national organization that provides data on public fire protection for fire insurance statistical work and underwriting purposes of subscribing insurance companies. Specifically, the Water Supply for Public Fire Protection (Fire Underwriters Survey – A service to insurers and municipalities, 1999) states:

"The maximum recommended spacing of hydrants in commercial, industrial, institutional and multi-family residential areas is 90 meters; in single family residential areas 180 metres is recommended."

Staff reviewed over 25 other municipalities and found that the City of Salmon Arm's bylaw is very consistent with municipalities throughout BC and Canada.

We note that the cost of hydrant installation in ICI & high density areas can be quite high due to the size of the water mains (a significant portion of the cost is the hot-tap into the watermain). We also note that the estimate that has been given to the applicants has significant contingency values added and it would be expected that the applicant will pay 75% of the estimate or less if no issues are encountered during installation.

Recommendation:

The Engineering Department recommends that the requirement to waive the installation of a fire hydrant be denied. Setting a precedent of waiving safety related requirements against the recommendation of FUS would likely cause liability issues for the City and creates a grey area for applicants on City requirements.

Although Engineering would not support such an initiative, if the hydrant spacing in the ICI & high density residential areas is deemed too onerous by Council the inherent risks of reduced coverage should be explored and the service level (SDSB hydrant spacing requirements) should be decreased to create a known requirement for applicants.

Chris Moore

Engineering Assistant

Jenn Wilson, P.Eng., LEED® AP

City Engineer

TABLE 1: Service Levels for Subdivision and Development (1)

SERVICE	SERVICE LEVEL	DEVELOPMENT AREA						
		Urban	Rural	Industrial	Light Industrial	City Centre	Urban Hillside	Rural Hillside
Highways:	RD-1 - Urban Local (18m)	Х					X	
Road Standards, including curb, gutter, paving, etc. shown on applicable specification drawing. Collector and Arterial Road Standards shall be applied where designated in the Official Community Plan	RD-2 - Urban Local (20m)	Х					Х	
	RD-3 - Urban Collector (20m)	X					X	
	RD-4 - Urban Arterial (25m)	X (7)					X (7)	
	RD-5 - Town Centre (Varies)	Х				Х		
	RD-6a - Industrial Area (20m)	1		Χ]	
	RD-6b – Light Industrial (20m)	1			X			
	RD-7 - Rural Local (20m)	1	X					X
	RD-8 - Rural Collector (20m)		X	Χ				X
	RD-9 - Rural Arterial (25m)	1	X (7)	X (7)				X (7)
	RD-14 - Canoe Beach Drive (20m)	X					7.44-1-21	
	RD-15 – Urban Local Hillside (18m)	1					X	
	RD-16 – Rural Local Hillside (18m)							X
Road dedication	Based on applicable road cross-section (2)	Х	X	Х	X	X	X	X
Water	City Water System including fire hydrants	Х	(8)	X	X	X	X	(8)
	Alternate Water Supply		X (6)					X (6)
Sanitary	City Sewer System	Х		X (3)	X (3)	X	X	
	Sewage Disposal to Ground System		X	Х	Χ			X
Storm	City Storm Sewer System	Х		Х	X	X	X	
	Open Channel System	X (10)	Х	X	Χ		X (10)	X
	Ground Discharge	X (10)	X	X	Χ		X (10)	Х
Hydro, Telecommunications (Civil Works Required)	Overhead Distribution to Property Line	(4)	Х	X	Х		(4)	X
	Underground Distribution to Property Line	X (5)				X (5)	X (5)	
	Overhead Service (within lot)	(4)	Χ	X	Χ		(4)	X
	Underground Service (within lot)	X			,	X	X	1
Natural Gas (Optional)	Underground	X	X	X	X	X	X	X
Street Lighting	Schedule B, Part 1, Section 8.0	X	(9)	X	X	X	Х	(9)
Sidewalk	One Side (Limited Local)	X		X	Х		X	
	Two Sides (Collector/ Arterial or Medium to High Density Development)	X				X	Х	
Street Tree & Boulevard Furnishings & Planting	Street Trees/Park Benches/Planters					Х		
Trail and Roadside Corridors	CGS-7 to CGS-12	X	X	X	Х	X	X	X

1 The applicable service level is indicated with an X.

2 Road dedication is capped at a 20 metre wide right-of-way and is not required for Development.

3 Required where the City system is within 100 metres and a gravity connection is possible.

4 Small Subdivisions and Developments do not require underground distribution where they are in an area of existing overhead distribution and the City Engineer in consultation with BC Hydro approves overhead works.

5 Three-phase BC Hydro distribution to be located underground only where a tri-party cost sharing agreement is in place between the Owner/Developer, BC Hydro and the City.

6 The Owner/Developer is required to grant a potable water treatment covenant in a form acceptable to the Approving Officer.

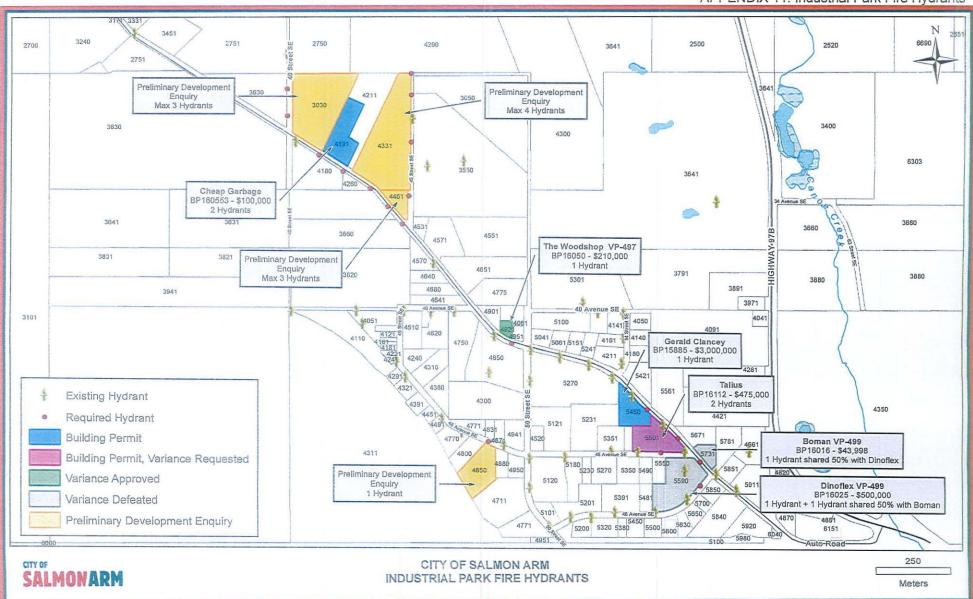
7 The Owner/Developer is to construct adjacent arterial road Frontage with one traffic lane (second lane funded by City if required).

8 Extension of municipal system into the rural area is permitted where supported by the OCP.

9 If street lighting is required for safety purposes. Rural Street lighting covered under Policy 5.5.

10 With specific approval from the City Engineer as part of an integrated stormwater management plan. Owner/Developer may be required to grant an Alternative Stormwater maintenance covenant in a form acceptable to the Approving Officer and the Director of Development Services.

APPENDIX 11: Industrial Park Fire Hydrants



THIS PAGE INTENTIONALLY LEFT BLANK

CITY OF SALMON ARM

Date: October 15, 2019

Moved: Councillor

Seconded: Councillor

THAT: Development Variance Permit No. VP-502 be authorized for issuance for Lot 2, Section 32, Township 20, Range 9, W6M, KDYD, Plan 9322 which will vary the provisions of Subdivision and Development Servicing Bylaw No. 4163 for the residential development of a single family dwelling and secondary suite (or detached suite) as permitted under the current A-2 – Rural Holding Zoning regulations as follows:

- 1. Waive the requirement to upgrade the frontages of the subject property;
- 2. Waive the requirement to extend and connect to the sanitary sewer system; and
- 3. Waive the requirement to upgrade the water system.

[Forsyth, K., Hartwig, T. & J]H Investment Corp.; 5161 60 Avenue NE; Servicing Requirements]

Vote Record

- Carried Unanimously
- Carried
- Defeated
- □ Defeated Unanimously

Opposed:

- Harrison
- Cannon
- □ Eliason
- Flynn
- □ Lavery
- □ Lindgren
- Wallace Richmond

SALMONARM

TO:

His Worship Mayor Harrison and Members of Council

DATE:

September 12, 2019

SUBJECT:

Variance Permit Application No. VP-502 (Servicing)

Legal: Lot 2, Section 32, Township 20, Range 9, W6M, KDYD, Plan 9322

Civic Address: 5161 - 60 Avenue NE

Owner/Applicant: Forsyth, K., Hartwig, T. & JJH Investment Corp.

MOTION FOR CONSIDERATION

THAT:

Development Variance Permit No. VP-502 be authorized for issuance for Lot 2, Section 32, Township 20, Range 9, W6M, KDYD, Plan 9322 which will vary the provisions of Subdivision and Development Servicing Bylaw No. 4163 for the residential development of a single family dwelling and secondary suite (or detached suite) as permitted under the current A-2 — Rural Holding Zoning regulations as follows:

- 1. Waive the requirement to upgrade the frontages of the subject property;
- Waive the requirement to extend and connect to the sanitary sewer system; and
- 3. Waive the requirement to upgrade the water system.

STAFF RECOMMENDATION

THAT

The motion for consideration be adopted.

PROPOSAL

The subject parcel is located at 5161 – 60 Avenue NE (Appendix 1 and 2), directly adjacent to the Rural Area, a location with known servicing deficiencies (the nearest sanitary sewer line is north of the Trans Canada Highway). The owners wish to remove an existing older single family dwelling and construct a new one, potentially with a secondary suite (or detached suite), which triggers full service and frontage upgrades. The applicant is requesting that Council vary the provisions of the Subdivision and Development Servicing (SDS) Bylaw No. 4163 as outlined in the Motion for Consideration. A letter of rationale has been provided (Appendix 3), including conceptual plans of potential future development.

BACKGROUND

The subject parcel is approximately 0.8 hectares (2 acres) in size, and there is an existing single family dwelling on the property which the owners intend to demolish as well as an accessory building.

The parcel is designated "Commercial Highway Service / Tourist" in the City's Official Community Plan (OCP), is just within the Urban Containment Boundary, and is zoned Rural Holding (A-2) in the Zoning Bylaw (Appendix 4 & 5). A single family dwelling and secondary suite (or detached suite), as well as a home occupation, are permitted uses within the A-2 zone. Site photos are attached as Appendix 6.

Staff note that limited commercial use is permitted on the subject parcel under the *home occupation* provisions (with a maximum commercial floor area of 100 square metres and a maximum screened outside storage area of 200 square metres) of the zoning bylaw.

An application to rezone the parcel to permit a commercial use would be required for future commercial development as described in the letter of rationale. Such a future application would trigger the full service upgrades as required by SDS Bylaw No. 4163 that are being requested to be varied at this time.

While the subject parcel primarily fronts 60 Avenue NE, along the west parcel line of the subject parcel is an unopened, unconstructed 8 m wide municipal road. Engineering comments indicate no current plans for this road and that no improvements are required at this time relative to the current application. Under some unforeseen future development scenario, this road may or may not be required, along with additional dedication and construction to an Urban standard, as triggered by either some form of subdivision or and/or commercial development.

COMMENTS

Engineering Department

Attached as Appendix 7. Recommends that the requested variances be granted.

Building Department

No concerns.

Fire Department

No concerns.

Planning Department

The applicant is requesting three variances to the Subdivision and Development Servicing Bylaw No. 4163 to accommodate redevelopment permitted by the present A-2 zoning. Given the zoning, the parcel does not qualify for residential exemptions and full upgrades are triggered. However, as noted in Appendix 7, exemptions would apply to the frontage and sewer service requirements if in the Rural area on the other side of 60 Avenue NE, and the property would meet water system requirements.

Frontage Upgrades

Upgrades triggered by development to the RD-2 standard would involve road widening, curb, gutter, sidewalk, and street lighting installation. If the parcel was within the Rural area directly adjacent or within a residential zone, the redevelopment proposed would be exempt from these requirements. Given the proposal is a residential redevelopment replacing an existing single family home (possibly including a secondary suite), with the current frontage matching the adjacent rural standard frontage, the requested variance is considered reasonable to staff at this time.

Sanitary System

The closest sanitary system connection is on the north side of the Trans Canada Highway approximately 315 m from the subject parcel. As such, under residential zoning the parcel would be exempt from this requirement. Given the proposal is a residential redevelopment and considering the distance to create a connection, the requested variance is considered reasonable to staff at this time.

Water System

The applicant has had a flow test conducted that indicates the parcel exceeds the 30 litre per second fire flow requirement. While the 30 l/s flow meets the Rural area standard, the Urban area standard is 60 l/s. However, given the proposal is a residential redevelopment directly adjacent the Rural area, the requested variance is considered reasonable to staff at this time.

Staff consider the requested variances to be reasonable given the proposed development at this time, the unique location of the parcel at the edge of the Urban/Rural areas, and the potential for future upgrades associated with the applicant's vision of the property. Should the owner choose to undertake commercial development in the future, service upgrades will be required to the full standard of the SDS bylaw.

Prepared by: Chris Larson, MCP Planning and Development Officer

Reviewed by: Kevin Pearson, MCIP, RPP Director of Development Services





0 45 90 180 270 360 Meters



Subject Parcel



Ty Hartwig
On behalf of Ty Hartwig, Kevin Forsyth, Jamie Hodgson
5161 60 Ave NE || Canoe BC, V1E 1Y6
(780) 360-5733 || ty@c3powersports.com

June 19, 2019

City of Salmon Arm Development Services 500 2nd Avenue | Salmon Arm, BC V1E 4N2

Dear Chris / team,

As outlined in the attached forms and supporting material, we (the property owners Kevin, Jamie, and I) intend to begin a project on our A2 property 5161 60 Ave NE in late summer 2019.

There is an existing ~1100 sqft 1-storey home in the center of the property. The condition of this structure is dismal. Rather than undergo extensive repair, we plan to invest in the property and community and construct a new ~1400 sqft 2.5-storey building near the southeast corner of the property as a replacement. It will utilize the natural topography and be constructed from high-quality materials in a pleasing style. An accompanying accessory suite is also being considered.

We require variance from bylaw requirements on three counts:


- Sanitary it is impossible/impractical to extend the City sanitary sewer to this property (nearest existing pipe is ~0.4km away and on the other side of the TCH). We propose to reuse the existing septic system for the forseeable future.
- Water the 2011 Water Study has a theoretical flow in the City line of 17L/s here, short of the 30L/s required. Again, it is unlikely that this can be remedied without extensive construction including crossing the highway. We propose to connect to the existing line, using proper materials to ensure forward compatibility.
- Roads If applicable, any upgrading 60th Ave to Urban Local Road RD-2 should also be considered beyond the reasonable scope of this project.

I hope the City will agree that the above would be considered unreasonable and far beyond what should be expected when replacing our existing building with a similar building.


It is worth mentioning that we are considering commercial rezoning and expansion on the property in the 3-10 year timeframe, once the available services permit. We are currently petitioning local property owners whether to initiate City-led expansion of the sanitary and water infrastructure in the neighbourhood. City engineers have indicated that this path forward may be favourable for the City as well. As such, the structures of interest in this application will be constructed in a style and to the codes that would enable the future switch. Some rough details also attached.

Best regards,

Ty Hartwig




Rough site overview. Parked cars are no longer present. 40x60 shop on north half would stay for the forseeable future; dilapidated shed and house on south half would be disposed of

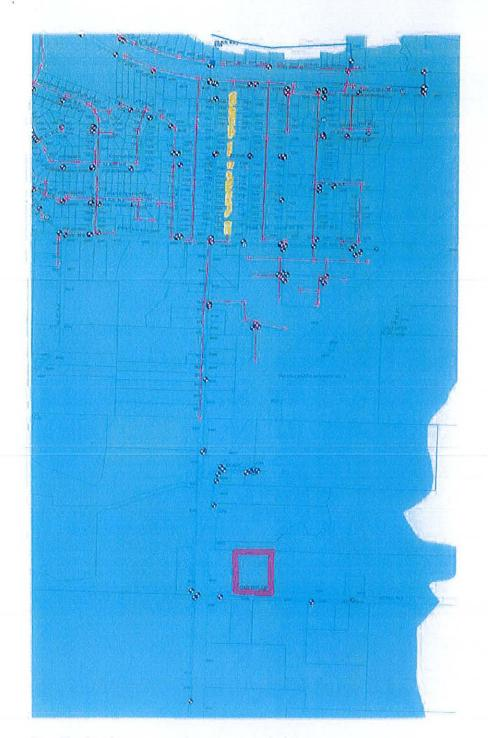


Rough overview of planned "walk-up" home and driveway. Existing trees shown, will be preserved as best as possible throughout. Fair amount of dirtwork here.

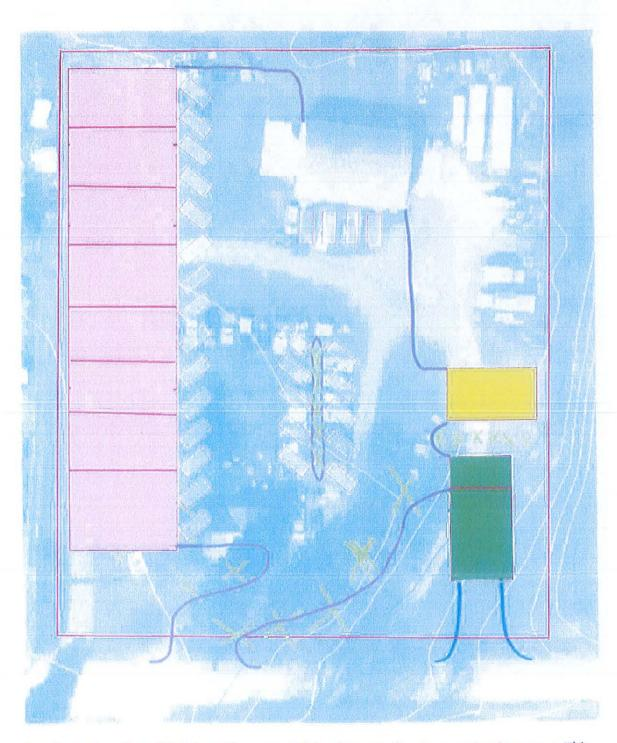
and new




Rough overview including possible Accessory detached secondary suite



Roughly showing sewer and sanitary constraints



Rough overview of possible "Phase 2" commercial development, showing paved parking areas. This would occur after a city-led expansion of sanitary and suitable water.



Rough overview of possible "Phase 3" to replace existing 40x60 shop and expand parking area accordingly. Architecture, landscaping, and construction materials would be cohesive, modern, and attractive through all 3 phases.





Some examples of possible sources of inspiration for building style



View of subject parcel looking north-east on 60 Avenue NE.



View of subject parcel looking north-west on 60 Avenue NE.

SALMONARM

City of Salmon Arm Memorandum from the Engineering and Public Works Department

TO:

Kevin Pearson, Director of Development Services

DATE:

05 September 2019

Prepared by:

Chris Moore, Engineering Assistant

OWNER:

T. Hartwig, PO Box 531, Salmon Arm, BC, V1E 1Y6

SUBJECT:

DEVELOPMENT VARIANCE PERMIT APPLICATION NO. VP-502 Lot 2, Section 32, Township 20, Range 9, W6M, KDYD, Plan KAP9322

LEGAL: CIVIC:

5161 - 60 Avenue NE

Further to the request for variance dated 29 July, 2019; the Engineering Department has thoroughly reviewed the site and offers the following comments and recommendations, relative to the variance requested:

The applicant is requesting a variance to Subdivision & Servicing Bylaw 4163, Section 3.0 as follows:

- 1. Waive the requirement to upgrade the frontages of the subject property;
- 2. Waive the requirement to extend and connect to the sanitary sewer system; and
- 3. Waive the requirement to upgrade the water system.

1. Waive the requirement to upgrade the frontages of the subject property

The Subdivision & Development Servicing Bylaw 4163 (SDSB) requires that developers upgrade their frontage onto all City roads to meet the current bylaw standards. This helps the City to move towards a more uniform road standard and reduces the burden on the City to fund upgrades across the frontage of development properties.

60 Avenue NE is currently constructed to an Interim Rural Local Road standard. The subject property is within the Urban Containment Boundary and as such upgrading to the Urban Local Road standard is required by the SDSB, in accordance with Specification Drawing No. RD-2. Upgrading may include, but is not limited to, road widening and construction, curb & gutter, sidewalk, boulevard construction, street lighting, fire hydrants, street drainage and hydro and telecommunications.

The location of the subject property is unusual, since it is in the Urban area, but all properties beyond it and on the opposite side of 60 Ave NE are in the Rural area. Furthermore, the property is currently zoned A-2, but identified in the OCP as C-3. If the subject property was in the Rural area, then the existing Rural Road Standard would not require any further upgrades. Likewise if the property was zoned Residential then the development would be exempt under Section 5.5 of the SDSB and frontage upgrades would not be required.

Development Variance Permit Application No. VP-502 T. Hartwig, Page 2

Under the circumstances, the Engineering Department supports the variance to waive the requirement to upgrade the 60 Ave NE frontage to the Urban Local Road standard, for the purposes of replacing the existing Residential Dwelling only. Should the owner choose in the future to undertake a commercial development of this property, full upgrading to the Urban Local Road standard will be required.

The Subject Property also fronts onto a closed road on the west property line. The City has no plans to open or upgrade this road and no improvements are required.

Recommendation:

The Engineering Department recommends that the requested variance to waive the requirement to upgrade the frontages of the subject property be approved.

2. Waive the requirement to extend and connect to the sanitary sewer system.

As discussed above, the location of this property is unusual. For construction of a single family dwelling, properties in the Rural area are exempt from connection to the City sanitary system, however this A-2 property is actually in the Urban area. Properties in the Urban Area are exempt from sanitary extensions over 100m, but must be zoned Residential.

Under the circumstances, the Engineering Department supports the variance to waive the requirement to extend and connect to the sanitary sewer system. The owner will be required to prove that the existing septic system has sufficient capacity for the proposed development or install a new onsite sanitary system which will require approval by the Interior Health Authority. Should the owner choose in the future to undertake a commercial development of this property, extension of the sanitary sewer to the property will be required.

Recommendation:

The Engineering Department recommends that the requested variance to waive the requirement to extend and connect to the sanitary sewer system be approved.

3. Waive the requirement to upgrade the water system.

The subject property is located within an area of identified fire flow deficiency, according to the 2011 Water Study (OD&K 2012). The SDSB requires that fire flows should be at least 30 litres/second in the rural area; and 60 litres/second in the Urban area. The owner's Engineer has carried out flow tests and the recorded flows exceed the 30 l/s requirement for the Rural area but do not reach the 60 l/s required for the Urban area.

As discussed above, the subject property is immediately adjacent to the Rural area and since the minimum 30 l/s has been met, the Engineering Department supports the variance to waive the requirement to upgrade the City watermain, for the construction of a residential dwelling only. Should the owner choose in the future to undertake a commercial development of this property, offsite upgrades will be required to achieve 150 l/s; which is the SDSB requirement for commercial properties.

Recommendation:

The Engineering Department recommends that the requested variance to waive the requirement to upgrade the water system be approved.

Chris Moore

Engineering Assistant

Venn Wilson, P.Eng., LEED® AP

City Engineer

Item 25.

CITY OF SALMON ARM

(

Date: October 15, 2019

Moved: Councillor Flynn

Seconded: Councillor Lindgren

THAT: the Regular Council Meeting of October 15, 2019, be adjourned.

Vote Record

- □ Carried Unanimously
- Carried
- □ Defeated
- □ Defeated Unanimously Opposed:

□ Harrison
□ Cannon
□ Eliason
□ Flynn
□ Lavery

LaveryLindgren

□ Wallace Richmond

THIS PAGE INTENTIONALLY LEFT BLANK