1. August 12, 2019 Council Agenda And Council Information

Documents:

AUGUST 12, 2019 COUNCIL AGENDA.PDF AUGUST 12, 2019 COUNCIL INFORMATION.PDF



0

AGENDA

City of Salmon Arm Regular Council Meeting

Monday, August 12, 2019 1:00 p.m. Room 100, City Hall

[Public Session Begins at 2:30 p.m.] Council Chamber of City Hall 500 – 2 Avenue NE

| Page # | Item # | Description |
|---------|--------|---|
| | 1. | CALL TO ORDER |
| 1 – 2 | 2. | IN-CAMERA SESSION |
| | 3. | ADOPTION OF AGENDA |
| | 4. | DISCLOSURE OF INTEREST |
| | 5. | CONFIRMATION OF MINUTES |
| 3 - 14 | 1. | Regular Council Meeting Minutes of July 22, 2019 |
| 15 – 18 | 2. | Special Council Meeting Minutes of August 1, 2019 |
| | 6. | COMMITTEE REPORTS |
| 19 – 22 | 1. | Development and Planning Services Committee Meeting Minutes of August 6, 2019 |
| 23 - 26 | 2. | Downtown Parking Commission Meeting Minutes of July 16, 2019 |
| | 7. | COLUMBIA SHUSWAP REGIONAL DISTRICT UPDATE |
| 27 - 36 | 1. | Board in Brief – July, 2019 |
| | 8. | STAFF REPORTS |
| 37 - 40 | 1. | Director of Development Services - Solar Feasibility Study |
| 41 - 52 | 2. | Director of Development Services – Body Gripping Animal Traps – For Information |
| 53 - 64 | 3. | Chief Administrative Officer – Canoe Beach Campsites – Rental Agreements (Previously provided July 11, 2016) |
| 65 - 68 | 4. | Director of Engineering and Public Works – Award of Engineering Services (Phase 2.4) Ross Street Underpass Design and Tender Services |
| 69 - 70 | 5. | Chief Financial Officer – Policy No. 7.1 – Banking Services |
| 71 – 74 | 6. | Director of Corporate Services – Telus Communications Inc. – Hazard Beacon H2 Lease Agreement |

1

| | 9. | | INTRODUCTION OF BYLAWS |
|---|------------|----------------------------|--|
| 75 – 90 | 10. | 1. | RECONSIDERATION OF BYLAWS City of Salmon Arm Zoning Amendment Bylaw No. 4341 [ZON-1152; Bennett, K. & S.; 1811 22 Street NE; R-1 to R-8] – Final Reading |
| 91 - 92 | 11. | 1. | CORRESPONDENCE Informational Correspondence |
| | 12. | | NEW BUSINESS |
| 93 - 98 99 - 106 | 13. | 1. 2. | PRESENTATIONS / DELEGATIONS Presentation 4:00 – 4:15 p.m. (approximately) Staff Sergeant West, Salmon Arm RCMP Detachment – Quarterly Policing Report – April – June 2019 Presentation 4:15 – 4:20 p.m. (approximately) |
| 99 - 100 | | ۷. | Presentation 4:15 – 4:30 p.m. (approximately) Lindsay Wong, Manager, Downtown Salmon Arm – Business Improvement Area Bylaw |
| | 14 | | |
| | 14. | | COUNCIL STATEMENTS |
| | 14. 15. | | SALMON ARM SECONDARY YOUTH COUNCIL |
| 107 - 112 113 - 114 115 - 116 117 - 118 119 - 120 | | 1. 2. 3. 4. 5. | |
| 113 - 114 115 - 116 117 - 118 | 15. | 2. 3. 4. | SALMON ARM SECONDARY YOUTH COUNCIL NOTICE OF MOTION Councillor Lindgren – Climate Action Plan Councillor Lavery – FireSmart Curbside Chipping Program Councillor Lavery – Active Transportation Plan: Let's Move Salmon Arm Councillor Lavery - Food and Urban Agricultural Plan: Let's Grow Salmon Arm |
| 113 - 114 115 - 116 117 - 118 | 15. 16. | 2. 3. 4. | SALMON ARM SECONDARY YOUTH COUNCIL NOTICE OF MOTION Councillor Lindgren – Climate Action Plan Councillor Lavery – FireSmart Curbside Chipping Program Councillor Lavery – Active Transportation Plan: Let's Move Salmon Arm Councillor Lavery - Food and Urban Agricultural Plan: Let's Grow Salmon Arm Councillor Lavery - Affordable Housing Reserve |

A 2

.

7:00 p.m.

| Page # | Item # | Description |
|-----------|-------------------|--|
| | 20. | DISCLOSURE OF INTEREST |
| | 21. | HEARINGS |
| 131 - 152 | 1. | Development Variance Permit Application No. VP-499 [0924020 BC Ltd. (T-1 Enterprises) and Dinoflex Holdings Inc.; 5731 Auto Road SE and 5590 46 Avenue SE; Fire Hydrant Requirement] |
| 153 - 164 | 2. | Development Variance Permit Application No. VP-500 [Cowan, W. & S./Arsenault, G.; 4340 20 Street NE; Retaining Wall & Fence] |
| 165 - 176 | 22. 1. | STATUTORY PUBLIC HEARINGS Zoning Amendment Application No. ZON-1151 [Gagnon, G.R. & Morgan, K.; 741 – 2 Avenue NE; R-1 to R-8] |
| 177 - 180 | 23 . 1. | RECONSIDERATION OF BYLAWS City of Salmon Arm Zoning Amendment Bylaw No. 4346 [ZON-1151; Gagnon, G.R. & Morgan, K.; 741 – 2 Avenue NE; R-1 to R-8] – Third Reading |
| | 24. | QUESTION AND ANSWER PERIOD |
| 181 - 182 | 25. | ADJOURNMENT |

THIS PAGE INTENTIONALLY LEFT BLANK

s ;

CITY OF SALMON ARM

Date: August 12, 2019

Moved: Councillor Cannon

Seconded: Councillor Flynn

THAT: pursuant to Section 90(1) of the Community Charter, Council move In-Camera.

.

Vote Record

- □ Carried Unanimously
- \Box Carried
- □ Defeated
- Defeated Unanimously Opposed:
 - □ Harrison
 - Cannon
 - Eliason
 - 🗆 Flynn
 - □ Lavery
 - □ Lindgren
 - □ Wallace Richmond

THIS PAGE INTENTIONALLY LEFT BLANK

۷

1

CITY OF SALMON ARM

Date: August 12, 2019

Moved: Councillor Flynn

Seconded: Councillor Lavery

THAT: the Regular Council Meeting Minutes of July 22, 2019, be adopted as circulated.

Vote Record

- □ Carried Unanimously
- □ Carried
- □ Defeated
- Defeated Unanimously Opposed:
 - □ Harrison
 - Cannon
 - 🗆 Eliason
 - 🗆 Flynn
 - □ Lavery
 - 🗆 Lindgren
 - Wallace Richmond

REGULAR COUNCIL

Minutes of a Regular Meeting of Council of the City of Salmon Arm commenced in Room 100 at 1:00 p.m. and reconvened in the Council Chamber at 2:30 p.m. of the City Hall, 500 – 2 Avenue NE, Salmon Arm, British Columbia on **Monday**, July 22, 2019.

PRESENT:

Mayor A. Harrison Councillor D. Cannon Councillor C. Eliason Councillor K. Flynn Councillor T. Lavery Councillor L. Wallace Richmond

Chief Administrative Officer C. Bannister Director of Corporate Services E. Jackson Director of Engineering & Public Works R. Niewenhuizen Director of Development Services K. Pearson Chief Financial Officer C. Van de Cappelle Recorder B. Puddifant

ABSENT:

Councillor S. Lindgren

1. <u>CALL TO ORDER</u>

Mayor Harrison called the meeting to order at 1:00 p.m.

2. IN-CAMERA SESSION

0392-2019

Moved: Councillor Lavery Seconded: Councillor Eliason THAT: pursuant to Section 90(1) of the Community Charter, Council move In-Camera.

CARRIED UNANIMOUSLY

4

Council moved In-Camera at 1:00 p.m. Council returned to Regular Session at 2:06 p.m. Council recessed until 2:30 p.m.

3. <u>REVIEW OF AGENDA</u>

Addition under 14.1 - Brad Bennett - Woodlands Manager, Interfor Corporation Adams Lake Division - Forest tenure (Canfor Vavenby operation) - Motion 0389-2019.

Additional information for item 22.1 – L. Fitt, Manager, Salmon Arm Economic Development Society – email dated July 22, 2019 – Proposed Fee Schedule Changes

4. **DISCLOSURE OF INTEREST**

5. CONFIRMATION OF MINUTES

7

1. <u>Regular Council Meeting Minutes of July 8, 2019</u>

0393-2019 Moved: Councillor Cannon Seconded: Councillor Wallace Richmond THAT: the Regular Council Meeting Minutes of July 8, 2019, be adopted as circulated.

CARRIED UNANIMOUSLY

6. <u>COMMITTEE REPORTS</u>

1. Development and Planning Services Committee Meeting Minutes of July 15, 2019

0394-2019 Moved: Councillor Flynn Seconded: Councillor Cannon THAT: the Development and Planning Services Committee Meeting Minutes of July 15, 2019 be received as information.

CARRIED UNANIMOUSLY

2. Downtown Parking Commission Meeting Minutes of June 18, 2019

0395-2019 Moved: Councillor Eliason Seconded: Councillor Lavery THAT: the Downtown Parking Commission Meeting Minutes of June 18, 2019, be received as information.

CARRIED UNANIMOUSLY

3. Social Impact Advisory Committee Meeting Minutes of July 12, 2019

0396-2019 Moved: Councillor Wallace Richmond Seconded: Councillor Flynn THAT: the Social Impact Advisory Committee Meeting Minutes of July 12, 2019, be received as information.

CARRIED UNANIMOUSLY

0397-2019 Moved: Councillor Wallace Richmond Seconded: Councillor Lavery THAT: the Terms of Reference for the Social Impact Advisory Committee be amended to include a representative of the Okanagan Regional Library in the membership of the Committee.

CARRIED UNANIMOUSLY

7. <u>COLUMBIA SHUSWAP REGIONAL DISTRICT UPDATE</u>

8. <u>STAFF REPORTS</u>

1. <u>Chief Financial Officer – Property Tax Collection</u>

Received for information.

8. STAFF REPORTS - continued

3. Chief Financial Officer - Annual Financial Audit Services - 2019, 2020 and 2021

0398-2019Moved: Councillor Eliason
Seconded: Councillor Cannon
THAT: BDO Canada LLP, Chartered Accountants, be appointed as the Municipal
Auditors for the City of Salmon Arm for the three (3) year term of 2019 to 2021;

AND THAT: the fee for services provided be as follows:

- 2019 \$19,100.00 (plus taxes);
- 2020 \$19,600.00 (plus taxes); and
- 2021 \$20,000.00 (plus taxes).

CARRIED UNANIMOUSLY

4. <u>Director of Engineering and Public Works - Purchase Recommendation for</u> <u>Replacement of Unit #86 - Rubber Backhoe</u>

0399-2019 Moved: Councillor Eliason Seconded: Councillor Flynn THAT: Council approve the purchase of the Unit #86 Rubber Tire backhoe replacement, from Brandt Tractor Ltd. for the quoted amount of \$183,338.40 including extended warranty and taxes.

CARRIED UNANIMOUSLY

5. Director of Development Services - Agricultural Advisory Committee Appointment

0400-2019

Moved: Councillor Eliason

Seconded: Councillor Lavery THAT: Council appoint the following two (2) people to the Agricultural Advisory Committee for the remainder of this Committees term (ending July 31, 2020):

- 1) Barrie Voth; and
- 2) Mike Schroeder.

CARRIED UNANIMOUSLY

6. Director of Corporate Services - Community Housing Strategy RFP Award

0401-2019 Moved: Councillor Wallace Richmond Seconded: Councillor Lavery THAT: Council award the Community Housing Strategy contract to Urban Matters CCC for the quoted price of \$59,000.00, excluding applicable taxes.

CARRIED UNANIMOUSLY

9. INTRODUCTION OF BYLAWS

1

1. <u>City of Salmon Arm Zoning Amendment Bylaw No. 4346 [ZON-1151; Gagnon, G.R. &</u> Morgan, K.; 741 - 2 Avenue NE; R-1 to R-8] - First and Second Readings

0402-2019Moved: Councillor Flynn
Seconded: Councillor Eliason
THAT: the bylaw entitled City of Salmon Arm Zoning Amendment Bylaw No.
4346 be read a first and second time;

AND THAT: Final Reading of the Zoning Amendment Bylaw be withheld subject to Ministry of Transportation and Infrastructure approval.

CARRIED UNANIMOUSLY

10. <u>RECONSIDERATION OF BYLAWS</u>

1. <u>City of Salmon Arm Cemetery Management Amendment Bylaw No. 4340 (2019/2020</u> <u>Cemetery Rates) - Final Reading</u>

0403-2019 Moved: Councillor Lavery Seconded: Councillor Eliason THAT: the bylaw entitled City of Salmon Arm Cemetery Management Amendment Bylaw No. 4340 be read a final time.

CARRIED UNANIMOUSLY

2. <u>City of Salmon Arm Municipal Ticket Information Amendment Bylaw No. 4342 -</u> Street Solicitation - Final Reading

0404-2019 Moved: Councillor Wallace Richmond Seconded: Councillor Lavery THAT: the bylaw entitled City of Salmon Arm Municipal Ticket Information Amendment Bylaw No. 4342 be read a final time.

CARRIED UNANIMOUSLY

11. <u>CORRESPONDENCE</u>

- 1. Informational Correspondence
 - 3. <u>B. Magneson letter dated July 10, 2019 39th Annual Terry Fox Run, now</u> proclaimed to be 'Terry Fox Day', Sunday, September 15, 2019
- 0405-2019Moved: Councillor Eliason
Seconded: Councillor Cannon
THAT: Council authorize Brady Magneson to use Blackburn Park from 8:00 a.m.
to 1:00 p.m. on September 15, 2019 to host the annual fundraising event for the
Terry Fox Foundation subject to the provision of adequate liability insurance and
any applicable fees.

CARRIED UNANIMOUSLY

Page 4

1

11. <u>CORRESPONDENCE - continued</u>

1. <u>Informational Correspondence - continued</u>

- 7. <u>P. Wright, Co Chair, Salmon Arm Fair letter dated July 16, 2019 Request for</u> permission to use the Safeway Field for parking during the Fair (September 6, 7 and 8, 2019)
- 0406-2019 Moved: Councillor Eliason Seconded: Councillor Lavery THAT: Council authorize Salmon Arm and Shuswap Lake Agricultural Association/Girl Guides to use 251 - 5 Avenue SW for parking during the Salmon Arm Fall Fair from September 6 - 8, 2019, subject to the provision of adequate liability insurance.

CARRIED UNANIMOUSLY

1. <u>D. Didow - letter dated May 21, 2019 - Intersection at 3rd Street South West</u> and 5 Avenue South West

0407-2019 Moved: Councillor Eliason Seconded: Councillor Lavery THAT: Council refer Mr. Didow's correspondence to the Traffic & Safety Committee for review.

CARRIED UNANIMOUSLY

10. D. Hewitt, Peace Vigil Chair, GreenSpace - letter received June 2019 - Request for "Peace Vigil" September 21, 2019 at Marine Peace Park

0408-2019Moved: Councillor Wallace Richmond
Seconded: Councillor Flynn
THAT: Council authorize GreenSpace Community to use Marine Peace Park for
a "Peace Vigil" on September 21, 2019 from 3:00 to 5:00 p.m., subject to the
provision of adequate liability insurance.

J. Carter, representative of GreenSpace, spoke regarding the proposed event and was available to answer questions from Council.

CARRIED UNANIMOUSLY

2. <u>T. Piccini - letter dated July 18, 2019 - Request to hold Josh Hunter Memorial</u> <u>Skateboard Competition at Blackburn Skateboard Park, September 28, 2019</u>

0409-2019 Moved: Councillor Cannon Seconded: Councillor Eliason THAT: Council authorize the Josh Hunter Memorial Skateboard Competition at Blackburn Skateboard Park on September 28, 2019 from 9:00 a.m. to 7:00 p.m., subject to the provision of adequate liability insurance.

CARRIED UNANIMOUSLY

12. <u>NEW BUSINESS</u>

14. COUNCIL STATEMENTS

1. <u>Brad Bennett - Woodlands Manager, Interfor Corporation Adams Lake Division -</u> <u>Forest tenure (Canfor Vavenby operation) - Motion 0389-2019</u>

0410-2019 Moved: Councillor Cannon Seconded: Councillor Wallace Richmond THAT: Council reconsider Motion 0389-2019.

<u>CARRIED</u>

Mayor Harrison and Councillor Flynn Opposed

0389-2019 Moved: Councillor Lindgren Seconded: Councillor Wallace Richmond THAT: Council send a letter to Minister Doug Donaldson supporting the transfer of the Canfor Vavenby timber licenses to Interfor to provide ongoing timber supply support to the Adams Lake operation and the associated jobs the facility provides to the regional economy and copied to Gorman Brothers and Canoe Forest Products.

Amendment:

Moved: Councillor Cannon Seconded: Lavery THAT: Council send a letter to Minister Doug Donaldson supporting the transfer of a portion of the Canfor Vavenby timber licences to Interfor and the balance allocated between community forests and First Nations.

> CARRIED Mayor Harrison and Councillor Flynn Opposed

Motion as Amended:

CARRIED Mayor Harrison and Councillor Flynn Opposed

17. UNFINISHED BUSINESS AND DEFERRED / TABLED ITEMS

Councillor Eliason left the meeting at 3:40 p.m. and returned at 3:41 p.m.

1. <u>Councillor Lavery - Transportation Parcel Tax (Notice of Motion from June 24, 2019)</u>

0411-2019 Moved: Councillor Lavery Seconded: Councillor Wallace Richmond WHEREAS the existing Transportation Parcel Tax funds important asphaltic maintenance and upgrading of our road systems;

AND WHEREAS there has not been a council review of taxation method options to fund this function, other than periodic increases to the parcel tax, since the inception of the Transportation Parcel Tax;

17. UNFINISHED BUSINESS AND DEFERRED / TABLED ITEMS - continued

1. <u>Councillor Lavery - Transportation Parcel Tax (Notice of Motion from June 24, 2019) -</u> <u>continued</u>

THEREFORE BE IT RESOLVED THAT Council ask staff to report back on taxation options to achieve the annual goals of maintaining and improving our road system;

AND THAT a public input session be held after that report is available;

AND FURTHER THAT Council review and decide on the taxation approach it wishes to pursue to maintain road networks in the 2021 budget and beyond.

CARRIED Councillor Eliason Opposed

The Meeting recessed at 3:54 p.m. and reconvened at 4:00 p.m.

15. SALMON ARM SECONDARY YOUTH COUNCIL

16. <u>NOTICE OF MOTION</u>

13. **PRESENTATIONS**

1. Carson Carter, Canoe Beach Rental Lots

Councillor Cannon entered the meeting at 4:03 p.m.

Carson Carter and Kendall Pritchard presented on the Canoe Beach Rental Lots and requested Council reconsider allowing tenancy beyond October 31, 2021. They were available to answer questions from Council.

This item and the previously submitted Staff Report dated June 10, 2016, will be placed on the next Regular Council Meeting Agenda.

8. STAFF REPORTS - continued

2. <u>Chief Administrative Officer Report dated June 10, 2016 - Canoe Beach Campsites -</u> <u>Rental Agreements, Original Motion and Background</u>

Received for information.

13. <u>PRESENTATIONS - continued</u>

2. Dale Unruh and Brooks Christensen, Salmon Arm Silverbacks

Dale Unruh and Brooks Christensen, Salmon Arm Silverbacks provided an overview of the Salmon Arm Silverbacks and presented their contract proposal. They were available to answer questions from Council.

18. <u>OTHER BUSINESS</u>

19. QUESTION AND ANSWER PERIOD

Council held a Question and Answer session with the members of the public present.

The Meeting recessed at 4:41 p.m. The Meeting reconvened at 7:00 p.m.

PRESENT:

Mayor A. Harrison Councillor D. Cannon Councillor C. Eliason Councillor K. Flynn Councillor T. Lavery Councillor L. Wallace Richmond

Chief Administrative Officer C. Bannister Director of Corporate Services E. Jackson Director of Engineering & Public Works R. Niewenhuizen Director of Development Services K. Pearson Recorder B. Puddifant

ABSENT:

Councillor S. Lindgren

20. DISCLOSURE OF INTEREST

21. <u>HEARINGS</u>

22. <u>PUBLIC HEARINGS</u>

1. Fee for Service Amendment Bylaw No. 4343 – Development Services Fees

The Director of Development Services explained the proposed Fee for Service Amendment Bylaw No. 4343.

Submissions were called for at this time.

The letter from Lana Fitt, Manager, Salmon Arm Economical Development Society was received for information.

Councillor Wallace Richmond left the meeting at 7:10 p.m. and returned at 7:13 p.m.

Following three calls for submissions and questions from Council, the Public Hearing was closed at 7:19 p.m. and consideration of the next item ensued.

23. STATUTORY PUBLIC HEARINGS

1. Zoning Amendment Application No. 1152 [Bennett, K. & S.; 1811 22 Street NE; R-1 to R-8]

The Director of Development Services explained the proposed Zoning Amendment Application.

Submissions were called for at this time.

K. & S. Bennett, the applicants, were available to answer questions from Council.

Following three calls for submissions and questions from Council, the Public Hearing was closed at 7:22 p.m.

24. <u>RECONSIDERATION OF BYLAWS</u>

- 1. <u>City of Salmon Arm Fee for Service Amendment Bylaw No. 4343 Development</u> Services Fees - Third and Final Readings
- 0412-2019Moved: Councillor Eliason
Seconded: Councillor Flynn
THAT: the bylaw entitled City of Salmon Arm Fee for Service Amendment
Bylaw No. 4343 be read a third and final time.

CARRIED UNANIMOUSLY

2. <u>City of Salmon Arm Zoning Amendment Bylaw No. 4341 [ZON-1152; Bennett, K. & S.;</u> 1811 22 Street NE; R-1 to R-8] – Third Reading

0413-2019Moved: Councillor Wallace Richmond
Seconded: Councillor Lavery
THAT: the bylaw entitled City of Salmon Arm Zoning Amendment Bylaw No.
4341 be read a third time.

CARRIED UNANIMOUSLY

25. QUESTION AND ANSWER PERIOD

26. ADJOURNMENT

0414-2019

 $\sim 10^{-10}$

Moved: Councillor Eliason Seconded: Councillor Flynn THAT: the Regular Council Meeting of July 22, 2019, be adjourned.

CARRIED UNANIMOUSLY

The meeting adjourned at 7:27 p.m.

CERTIFIED CORRECT:

Adopted by Council the

day of

, 2019.

CORPORATE OFFICER

MAYOR

Page 10

THIS PAGE INTENTIONALLY LEFT BLANK

)

CITY OF SALMON ARM

Date: August 12, 2019

Moved: Councillor Cannon

Seconded: Councillor Flynn

THAT: the Special Council Meeting Minutes of August 1, 2019, be adopted as circulated.

Vote Record

- □ Carried Unanimously
- □ Carried
- □ Defeated
- Defeated Unanimously Opposed:
 - □ Harrison
 - Cannon
 - 🛛 🛛 Eliason
 - 🗅 Flynn
 - □ Lavery
 - □ Lindgren
 - □ Wallace Richmond

SPECIAL COUNCIL

Minutes of a Special Meeting of Council of the City of Salmon Arm commenced in the Council Chamber at 8:00 a.m. of the City Hall, 500 - 2 Avenue NE, Salmon Arm, British Columbia, on Thursday, August 1, 2019.

PRESENT:

Mayor A. Harrison Councillor D. Cannon Councillor C. Eliason (entered the meeting at 8:01 a.m.) Councillor K. Flynn Councillor T. Lavery

Director of Corporate Services E. Jackson Director of Development Services K. Pearson Chief Financial Officer C. Van de Cappelle

ABSENT:

Councillor S. Lindgren Councillor L. Wallace Richmond

1. CALL TO ORDER

Mayor Harrison called the meeting to order at 8:00 a.m.

2. <u>REVIEW OF AGENDA</u>

Councillor Eliason entered the meeting at 8:01 a.m.

3. DISCLOSURE OF INTEREST

4. <u>CORRESPONDENCE</u>

1. <u>L. Fitt, Salmon Arm Economic Development Society – letter dated July 30, 2019 –</u> Advertising Partnership Request

L. Fitt, Manager, Salmon Arm Economic Development Society, spoke regarding the request and was available to answer questions from Council.

0415-2019Moved: Councillor Cannon
Seconded: Councillor Flynn
THAT: Council provide \$5,000.00 from 2019 Council Initiatives to the Salmon
Arm Economic Development Society for the Salmon Arm advertising
partnership opportunity as outlined in the letter dated July 29, 2019.

<u>CARRIED</u> Councillor Eliason Opposed }

4. <u>CORRESPONDENCE - continued</u>

2. <u>B. Sansom, Salmar Community Association - letter dated July 29, 2019 - Blackburn</u> Park Picnic Structure Financial Contribution - For Information

Received for information.

5. <u>ADJOURNMENT</u>

)

0416-2019 Moved: Councillor Lavery Seconded: Councillor Eliason THAT: the Special Council Meeting of August 1, 2019, be adjourned.

CARRIED UNANIMOUSLY

The meeting adjourned at 8:08 a.m.

CERTIFIED CORRECT:

CORPORATE OFFICER

Adopted by Council the

day of

, 2019.

MAYOR

17

THIS PAGE INTENTIONALLY LEFT BLANK

CITY OF SALMON ARM

Date: August 12, 2019

Moved: Councillor Eliason

Seconded: Councillor Lavery

THAT: the Development and Planning Services Committee Meeting Minutes of August 6, 2019 be received as information.

Vote Record

- Carried Unanimously
- □ Carried
- □ Defeated
- Defeated Unanimously Opposed:
 - □ Harrison
 - Cannon
 - 🗆 Eliason
 - 🗆 Flynn
 - □ Lavery
 - □ Lindgren
 - Wallace Richmond

DEVELOPMENT AND PLANNING SERVICES COMMITTEE

Minutes of a Meeting of the Development and Planning Services Committee of the City of Salmon Arm held in Council Chambers at City Hall, 500 - 2 Avenue NE, Salmon Arm, British Columbia, on **Tuesday, August 6, 2019.**

PRESENT:

Mayor A. Harrison Councillor K. Flynn Councillor T. Lavery Councillor D. Cannon Councillor C. Eliason

Chief Administrative Officer C. Bannister Director of Corporate Services E. Jackson Director of Development Services K. Pearson City Engineer J. Wilson Recorder B. Puddifant

ABSENT:

Councillor L. Wallace Richmond Councillor S. Lindgren

1. CALL TO ORDER

Mayor Harrison called the meeting to order at 8:00 a.m.

2. <u>REVIEW OF THE AGENDA</u>

3. DECLARATION OF INTEREST

4. <u>PRESENTATIONS</u>

5. <u>REPORTS</u>

1. <u>Development Variance Application No. VP-499 [0924020 BC Ltd. (T-1 Enterprises) and</u> <u>Dinoflex Holdings Inc.; 5731 Auto Road SE and 5590 46 Avenue SE; Fire Hydrant</u> <u>requirement]</u>

Moved: Councillor Eliason Seconded: Mayor Harrison THAT: the Development and Planning Services Committee recommends to Council that Development Variance Permit Application No. VP-499 be authorized for issuance for Lot A, Section 5, Township 20, Range 9, W6M, KDYD, Plan 28401 and Lot 1, Section 5, Township 20, Range 9, W6M, K DYD, Plan KAP59849, which will vary Subdivision & Development Servicing Bylaw No. 4163 as follows:

5. <u>REPORTS - continued</u>

Ì

- 1. <u>Development Variance Application No. VP-499 [0924020 BC Ltd. (T-1 Enterprises) and</u> <u>Dinoflex Holdings Inc.; 5731 Auto Road SE and 5590 46 Avenue SE; Fire Hydrant</u> <u>requirement] - continued</u>
 - 1. Waive the requirement to install a fire hydrant to the minimum 90 metre spacing.

T. Boman the applicant, outlined the application and was available to answer questions from the Committee.

CARRIED UNANIMOUSLY

2. <u>Development Variance Application No. VP-500 [Cowan, W. & S. / Arsenault, G.; 4340 20</u> <u>Street NE; Retaining Wall & Fence]</u>

Moved: Councillor Eliason

Seconded: Councillor Flynn

THAT: the Development and Planning Services Committee recommends to Council that Development Variance Permit Application No. VP-500 be authorized for issuance for Lot 17, Section 25, Township 20, Range 10, W6M, KDYD, Plan EPP90378, which will vary Zoning Bylaw No. 2303 as follows:

1. Section 4.12.1 (a) Fences and Retaining Walls – increase the maximum permitted height of a retaining wall from 2.0 m (6.5 ft) to 4.9 m (16 ft).

CARRIED UNANIMOUSLY

6. FOR INFORMATION

1. <u>Solar Feasibility Study</u>

Moved: Councillor Eliason

Seconded: Councillor Lavery

THAT: the Development and Planning Services Committee recommends to Council receive as information the Solar PV Feasibility Review prepared by Riverside Energy Ltd.;

AND THAT: Council direct staff to proceed with a Request for Quotations or similar process to install a 10.2 kwp demonstration roof top Solar PV system, as referenced in the Feasibility Review, at the Salmon Arm Arts Centre to be funded from the Climate Action Reserve to a maximum of \$30,000.00.

CARRIED UNANIMOUSLY

2. <u>Body Gripping Animal Traps</u>

Received as information.

7. <u>IN CAMERA</u>

8. <u>LATE ITEM</u>

9. <u>ADJOURNMENT</u>

Moved: Councillor Cannon Seconded: Councillor Lavery THAT: the Development and Planning Services Committee meeting of August 6, 2019, be adjourned.

CARRIED UNANIMOUSLY

The meeting adjourned at 8:40 a.m.

Minutes received as information by Council at their Regular Meeting of , 2019.

Mayor Alan Harrison Chair)

CITY OF SALMON ARM

Date: August 12, 2019

Moved: Councillor Eliason

Seconded: Councillor Lavery

THAT: the Downtown Parking Commission Meeting Minutes of July 16, 2019 be received as information.

Vote Record

- □ Carried Unanimously
- □ Carried
- □ Defeated
- Defeated Unanimously Opposed:
 - Harrison
 - Cannon
 - Eliason
 - 🗆 Flynn
 - Lavery
 - □ Lindgren
 - □ Wallace Richmond

CITY OF SALMON ARM

Minutes of the **Downtown Parking Commission** Meeting held in Room 100 at City Hall, 500 - 2 Avenue NE, Salmon Arm, British Columbia, on **Tuesday, July 16, 2019.**

PRESENT:

| Chad Eliason | Councillor, City of Salmon Arm |
|------------------|---|
| Regan Ready | Member at Large |
| Bill Laird | Member at Large |
| Linda Thompson | Downtown Salmon Arm Representative |
| Jacquie Gaudreau | Downtown Salmon Arm Representative |
| June Stewart | Downtown Salmon Arm Representative, Chair |
| Rob Niewenhuizen | Resource Personnel, Director of Engineering |
| | & Public Works |
| Marcel Bedard | Resource Personnel, Bylaw Officer |
| Jenn Wilson | Resource Personnel, City Engineer |
| | |
| ABSENT: | |

| Vic Hamilton | Member at Large |
|--------------------|------------------------------------|
| Cathy Ingebrigston | Member at Large |
| Gerald Foreman | Downtown Salmon Arm Representative |

GUEST:

The meeting was called to order at 8:00 a.m. by Chairperson June Stewart.

1. INTRODUCTIONS AND WELCOME

2. PRESENTATIONS

3. APPROVAL/CHANGES/ADDITIONS TO AGENDA

Addition of 6.2) - Street parking at the Post Office - update

Moved: Jacquie Gaudreau Seconded: Bill Laird THAT: the Downtown Parking Commission Meeting Agenda of July 16, 2019 be approved with addition.

CARRIED UNANIMOUSLY

4. <u>APPROVAL OF MINUTES FROM JUNE 18, 2019</u>

Moved: Regan Ready Seconded: Jacquie Gaudreau THAT: the Downtown Parking Commission Meeting Minutes of June 18, 2019 be adopted as circulated.

CARRIED UNANIMOUSLY

5. OLD BUSINESS ARISING FROM MINUTES

6. <u>NEW BUSINESS</u>

- 1) Hudson Street Revite Update parking & temporary loading zone The parking and temporary loading zone has been removed.
- 2) Street parking at the Post Office updateA parking machine will be installed at this location in place of the parking meters.

7. OTHER BUSINESS

8. NEXT MEETING - Tuesday, August 20, 2019

The next meeting of the Downtown Parking Commission will be Tuesday, August 20, 2019. Chairperson will be Gerald Foreman.

9. <u>ADJOURNMENT</u>

Moved: Regan Ready Seconded: Bill Laird THAT: the Downtown Parking Commission Meeting of July 16, 2019 be adjourned.

CARRIED UNANIMOUSLY

The meeting adjourned at 8:19 a.m.

Marcel A. Bedard Bylaw Officer

Minutes received as information by Council at their Regular Meeting of

, 2019.

THIS PAGE INTENTIONALLY LEFT BLANK

Ì

) 7

CITY OF SALMON ARM

Date: August 12, 2019

Board in Brief - July, 2019

Vote Record

- Carried Unanimously
- \Box Carried
- Defeated
- Defeated Unanimously Opposed:
 - □ Harrison
 - □ Cannon
 - a Eliason
 - 🗆 Flynn
 - □ Lavery
 - □ Lindgren
 - □ Wallace Richmond

REGIONAL DISTRICT

www.csrd.bc.ca



#YourCSRD - July 2019

July 2019

Tweet Like

Web version

Highlights from the Regular Board Meeting

<u>Bylaw Approval from Ministry of Municipal Affairs</u> and Housing (July 3, 2019)

The CSRD has been advised that the bylaw regarding the proposed North & South Shuswap Community Arts, Recreation and Culture Programs Financial Contribution Service Area Establishment has been approved by the Ministry. The Board may now proceed with the Alternative Approval Process in Electoral Area C and a portion of Electoral Area F. View Letter.



Delegations

Ministry of Transportation and Infrastructure

Steve Sirett, District Manager, Okanagan-Shuswap District, was in attendance to present about the Ministry of Transportation and Infrastructure, and how it fits in and interacts with the CSRD. View Report.

Correspondence

Correspondence from Canadian Wildlife Service (June 17, 2019)

The Board discussed a letter from Blair Hammond, Regional Director of the Canadian Wildlife Service regarding early engagement on the approach to developing the federal Grizzly Bear Management Plan. View Letter.

<u>Correspondence from the Ministry of Forests, Lands, Natural Resource Operations</u> and Rural Development (July 15, 2019)

The Board discussed a letter from the Ministry of Forests, Lands, Natural Resource Operations and Rural Development in response to letter from Chair Martin regarding Crown land closures and protection of mountain caribou. View Letter.

Business General

Electronic Submissions Policy A-73

The CSRD currently accepts Alternative Approval Process (AAP) Elector Response Forms in the paper format only and delivered to the CSRD by mail or in person to the CSRD office. This policy was brought forward to allow for AAP Elector Response Forms to be delivered to the CSRD by email for all future AAP initiatives. Citing concerns with fraud or tampering, a majority of the Board defeated the introduction of this policy. **View Report. View Press Release**.

<u>Alternative Approval Process – Centennial Field Community Park Service</u> <u>Establishment and Loan Authorization</u>

The Board approved proceeding with four motions to set up the Centennial Field Community Park Service Establishment and Loan Authorization Alternative Approval Process in Electoral Area C. **View Report**.

Electoral Area Feasibility Study Fund - Centennial Field

The Board approved accessing to the Electoral Area Feasibility Study Fund in the amount of up to \$25,000 to cover the costs of legal and administrative fees associated with the development of the Centennial Field purchase agreement and to conduct the Alternative Approval Process in Electoral Area C. View Report.

Encumbrances on CSRD Owned Lands, Amendment to Policy A-47

The Board endorsed the revised Policy A-47 regarding Encumbrances on CSRD-Owned Lands, and approved its inclusion into the CSRD Policy Manual. The amendment allows for exceptions on the Sicamous-to-Armstrong Rail Trail Corridor (formerly the CP Rail lands) only. **View Report**.

Amendments to Cannabis Business Related Policy A-71

The Board agreed to amend the policy to provide consistency with the latest Agricultural Land Reserve regulations. It also clarified separation and setback distances from other buildings or public places. **View Report**.

<u>Director Brooks-Hill – Request for Board support for a letter to write letter to</u> <u>Ministry of FLNRO</u>

Director David Brooks-Hill made a verbal request for the Board to write a letter to the Ministry regarding concerns from residents about bike trails on Mount Cartier and the need for public consultation on the topic. The motion was denied by the Board, however, it was suggested that Revelstoke Mayor Gary Sulz and Brooks-Hill work together to consult with some of the affected groups. It was also noted Brooks-Hill could write his own letter to the ministry.

Director Brooks-Hill - Request for Board Support - Remove portion of Electoral Area B from Building Inspection Service

Director Brooks-Hill was seeking Board support for a motion to direct staff to prepare a petition that would initiate a process for the removal of a portion of Electoral Area B, outside the Fire Protection Area, from the Sub-Regional Building Inspection Service. A majority of Board Directors defeated the motion. **View Memo. View Press Release.**

Surveillance Cameras Policy A-74

CSRD drafted a policy dealing with the use of video surveillance cameras in light of their use on CSRD-property. The Board endorsed adding Policy A-74 "Overt Surveillance Policy" into the CSRD Policy Manual. **View Policy**.

Grant applications for South Shuswap Transportation Society

In a late addition to the agenda, the Board approved a motion directing CSRD staff to oversee the development of grant applications to the BC Rural Dividend Fund and the BC Gaming Capital Projects Fund in support of the South Shuswap Transportation Society for the purchase of an electric vehicle.

Grant-in-Aid Requests

The Board approved allocations from the 2019 electoral grants-in-aid. View Report.

Grant in Aid - Policy Waiver

The Board agreed to waive policy to consider an application from the Carlin Hall Community Association for emergent work needed to be completed at the Carlin Hall and approved a \$6,000 contribution to Carlin Hall Community Association for the repair of a retaining wall and foundation. **View Report**.

<u>Overview of the Engagement Process and Feedback Results – Proposed Electoral</u> <u>Area C Residential Curbside Garbage and Recycling Collection Service</u>

The Board approved two motions to conclude the public outreach process and not proceed with the establishment of a Residential Curbside Collection Program within Electoral Area C at this time. **View report**. **View Survey Results**. **View Press Release**.

Sorrento Waterworks Service Area Amendment Bylaw No. 5803, 2019

The Board approved the amendment which adds one property to the service area. **View Bylaw.**

Saratoga Waterworks Service Area Amendment Bylaw No. 5799, 2019

The Copper Island RV Park property owners have requested their property located at 4162 Squilax Anglemont Road be connected to the Saratoga Water System. The Board supported three readings of the bylaw for the inclusion of the property into the service area. The bylaw requires approval of the Inspector of Municipalities. **View Report**.



https://eblast.breezeweb.ca/t/ViewEmail/r/5ED29CD4A049AE2E2540EF23F30FEDED/... 07/24/2019



LAND USE MATTERS

Agricultural Land Commission (ALC) Applications

<u>Electoral Area A: Agricultural Land Commission (ALC) Application under Section 30</u> (1) – Exclusion LC2569A

The owners of subject properties located at Imler Road and Hwy 95 in the Parson area of Electoral Area A want to exclude a 51.8 ha portion of the properties from the ALR for future subdivision and development. The Board endorsed staff's recommendation for approval and it will now be sent to the ALC for final decision. **View Report**.

<u>Electoral Area C: Agricultural Land Commission (ALC) Application Section 20(3) –</u> <u>Non-Farm Use in the Agricultural Land Reserve (ALR) LC2567C</u>

Owners of the subject property located at 2336 Balmoral Road of Electoral Area C have made an application to the ALC for non-farm use in the Agricultural Land Reserve (ALR) for newly constructed buildings to be used for a stable operation and for boarding horses and livestock. The Board endorsed staff's recommendation for approval and it will now be sent to the ALC for final decision. **View Report**.

Development Permits (DP's) & Development Variance Permits (DVP's)

Electoral Area C: Development Variance Permit No. 701-77

The owner of the subject property at 1585 Blind Bay Road would like to establish setbacks for an existing boathouse, an existing deck attached to an existing cabin and an existing detached garage located on the property. This required variances to the front and rear parcel line setbacks, which were approved by the Board. Other

requested variances associated with the existing boathouse were denied. View Report.

Electoral Area C: Development Variance Permit No. 701-92

The subject property is located at 2495 Rocky Point Road in Blind Bay of Electoral Area C. The owners want to construct a new detached garage adjacent to the unconstructed McArthur Road right of way. The proposal needed a Development Variance Permit to vary the exterior side parcel line setback from 4.5 m to 1 m. The Board approved issuance of the DVP but withheld issuance until a Lakes 100m Development Permit is also issued. View Report.

Electoral Area F: Development Variance Permit No. 800-33

The property is located at 6346 Squilax-Anglemont Road. As part of the bylaw amendment application (BL800-31) to rebuild a garage that burned down on the subject property, the proposed building required a variance to front and side parcel setbacks. A variance to the maximum gross floor area and the height was also required. The Board approved the issuance of the permit. **View Report**.

Zoning, OCP and Land Use Amendments

Electoral Area B: Electoral Area B Official Community Plan Amendment (Illecillewaet Development Inc.) Bylaw No. 850-12 and Electoral Area B Zoning Amendment (Illecillewaet Development Inc.) Bylaw 851-15

The subject property is located east of Revelstoke at Greely, south of the Trans-Canada Highway. Illecillewaet Development Inc. is applying for an amendment to the Electoral Area B Official Community Plan Bylaw and Zoning Bylaw to incorporate proposed expansions of the Revelstoke Adventure Park. The Board approved second reading and delegation of a public hearing. **View Report. View Press Release.**

<u>Electoral Area C: Electoral Area C Official Community Plan Amendment (Zappone)</u> Bylaw No. 725-15

The subject property is located at 3453 Ford Road, Tappen. The property owner wants to subdivide a 2 ha parcel from the 18.27 ha parent parcel. One of the conditions of subdivision approval is successful redesignation of the parcel from MH – Medium Holdings to RR2 – Rural Residential 2. The Board adopted the amendment. **View Report**.

<u>Electoral Area D: Salmon Valley Land Use Amendment (674816 BC LTD.) Bylaw No.</u> 2558

The owner of property on Highway 97 in Falkland has amended a previous application by removing the special regulation for outdoor storage and seacan storage and is now only applying to redesignate and rezone the northern portion of the property from C -Commercial to RS - Single and Two Family Residential to facilitate a subdivision. The Board approved second reading as amended and delegation of a public hearing. View Report.

<u>Electoral Area D: Salmon Valley Land Use Amendment (Tereposky-MacDonald)</u> <u>Bylaw No. 2561</u>

The subject property is located at 2950 Wetaskiwin Road in Falkland. The owners applied to amend the zone and designation of the Salmon Valley Land Use Bylaw No. 2500 from R – Rural to RH – Rural Holding. The Board approved second reading and delegation of a public hearing. View Report.

Electoral Areas C, E & F: Lakes Zoning Amendment (CSRD) Bylaw No. 900-25

The CSRD was proposing to amend the Lakes Zoning Bylaw No. 900 to increase the maximum allowable size of docks and walkways. Following a public hearing, staff proposed to amend the bylaw to increase the total upward facing surface area of a floating or fixed dock in foreshore residential zones from 24 m2 to 32 m2. The Board further amended this to 33.45 m2. The Board approved third reading as amended and the bylaw will now be sent to the Ministry of Transportation and Infrastructure for statutory approval. **View Report**.

Electoral Area F: Scotch Creek/Lee Creek Zoning Amendment (Mosher) Bylaw No. 825-40

The subject property is located at 3740 Ancient Creek Lane in Scotch Creek. The owners are applying to amend the zone of the Scotch Creek/Lee Creek Zoning Bylaw No. 825 from MU – Mixed Use to R1 – Residential – 1. This will continue to allow a single family dwelling or standalone residential campsite as a principal use for the subject property but will not permit the commercial principal uses that are listed in the MU zone. The Board approved third reading and adopted the amendment. **View Report.**

Electoral Area F: Magna Bay Zoning Amendment (Coueffin) Bylaw No. 800-31

The applicant is wanting to rebuild a garage that burned down at 6346 Squilax-Anglemont Road in Magna Bay. With the construction of the garage, the property will exceed the maximum allowed parcel coverage for the RS (Residential) zone. The applicant is proposing a site-specific amendment to the RS zone to increase the permitted parcel coverage. The Board approved third reading and adopted the amendment. View Report.

NEXT BOARD MEETING

The Regular CSRD Board Meeting will be held Thursday, August 15, 2019 at 9:30 AM at the CSRD Boardroom, 555 Harbourfront Drive NE, Salmon Arm.



Columbia Shuswap Regional District 555 Harbourfront Drive NE, PO Box 978 Salmon Arm, BC V1E 4P1 www.csrd.bc.ca | 250.832.8194 You are receiving this because you are currently involved in or were previously involved with one of the CSRD's programs; or have subscribed to the CSRD Newsletter. Unsubscribe THIS PAGE INTENTIONALLY LEFT BLANK

N T

CITY OF SALMON ARM

Date: August 12, 2019

Director of Development Services - Solar Feasibility Study

Vote Record

- Carried Unanimously
- □ Carried
- □ Defeated
- Defeated Unanimously Opposed:
 - Harrison
 - Cannon
 - Eliason

 - a
 - Flynn Lavery Lindgren
 - Wallace Richmond

6. FOR INFORMATION

1. <u>Solar Feasibility Study</u>

Moved: Councillor Eliason

Seconded: Councillor Lavery

THAT: the Development and Planning Services Committee recommends to Council receive as information the Solar PV Feasibility Review prepared by Riverside Energy Ltd.;

AND THAT: Council direct staff to proceed with a Request for Quotations or similar process to install a 10.2 kwp demonstration roof top Solar PV system, as referenced in the Feasibility Review, at the Salmon Arm Arts Centre to be funded from the Climate Action Reserve to a maximum of \$30,000.00.

CARRIED UNANIMOUSLY



To: His Worship Mayor Harrison and Members of Council

From: Development Services Department

Date: July 24, 2019

Subject: Solar Feasibility Study

MOTION FOR CONSIDERATION

THAT: Council receive as information the report prepared by Riverside Energy Ltd.

BACKGROUND

At the January 28, 2019 Council Meeting City Council passed the following Resolution:

THAT: Council direct staff to engage a consultant and/or solar provider to evaluate the solar electricity potential for the following existing City buildings and/or properties:

- Salmon Arm Arts Centre (70 Hudson Avenue NE);
- City Hall (500 2 Avenue NE); and
- Fire Hall #3 (141 Ross Street NE);

AND THAT: the intent of the feasibility assessment be to make recommendations and provide a cost estimate for the design and installation of a potentially grid fed solar photovoltaic (PV) system, including structural assessment, the capital cost and projected annual operating and maintenance costs;

AND THAT: the project be funded to a maximum of \$5,000.00 from the Climate Action Reserve;

AND THAT: the 2019 Budget contained in the 2019 – 2023 Financial Plan Bylaw be amended to reflect a solar feasibility assessment in the amount of \$5,000.00 funded from the Climate Action Reserve.

The City issued a Request for Proposals to complete the feasibility assessment in February 2019 and Riverside Energy Ltd. was the successful proponent. The Riverside Energy Systems Solar PV Feasibility Review, dated July 8, 2019 (.PDF version), was distributed to City Council on July 26, 2019.

PROCESS

Riverside Energy Systems examined the feasibility of both a demonstration, 4 -10 kWp, and ultimate build out solar PV system at three locations. All three locations were said to have very good to excellent potential for solar PV performance. In all cases the existing electrical systems can accommodate demonstration systems with minor modifications. The assessment was completed within the parameters of the BC Hydro Net-Metering program.

Riverside Energy conducted solar photography and assessed the suitability of each site for ballasted racking installations. The results are summarized in the table on Page 2.

Solar Feasibility Study

July 24, 2019

| | City Hall | Fire Hall No. 3 | Arts Centre | |
|-----------------------------------|---------------------|---------------------|---------------------|--|
| Demonstration | 4 -10 kWp | 4-10 kWp | 4-10 kWp | |
| Electricity Consumption Reduction | 0.8% - 2% | 13% - 33% | 26% - 53% | |
| Annual Savings (2019 Rates) | \$281 - \$703 | \$583 - \$1,415 | \$708-\$1,416 | |
| Installation Cost Estimate | \$10,600 - \$24,000 | \$11,130 - \$24,480 | \$13,260 - \$24,480 | |
| Ultimate Build Out | 108 kWp | 19.2 kWp | 19.8 kWp | |
| Electricity Consumption Reduction | 22% | 62% | Net Zero (100%) | |
| Annual Savings (2019 Rates) | \$7,972 | \$2,664 | \$2,747 | |
| Installation Cost Estimate | \$221,400 | \$45,120 | \$62,880 | |

Each site has it benefits and constraints. City Hall, being the newest building, has existing electrical system capacity and the most unobstructed roof area. Fire Hall No. 3 and the Arts Centre are limited in size, but could provide a better return on investment considering the BC Hydro rates. The Arts Centre may provide the best opportunity for demonstration and public engagement. The Arts Centre has been designated as a municipal heritage site since 1992 and a resolution by Council (at a minimum) would be required for any exterior alterations. The report also contemplates a patio shade structures or covered parking structures at City Hall or the Arts Centre which would be effective for demonstration purposes but capital costs would likely be higher.

A professional structural assessment would be required at the chosen location and the estimated costs could be between \$1,500 and \$3,500. The estimated ongoing annual maintenance include monitoring, cleaning and inspections is between 12 and 15 hours. The effective lifespan of the panels is typically 30 years, but they can last much longer. Other hardware replacement costs could be between \$2,500 and \$4,000 for a 4-10 kWp system over the effective lifespan. A careful assessment of the roof warranty would be required.

CONCLUSION

The Riverside Energy Ltd. report provides a clear concise description of the feasibility and costs involved for both a demonstration solar PV system that meets the required criteria of the RFP and a larger scale system. If Council wanted to proceed with a demonstration project they would need to budget for between \$12,500 and \$28,000 for capital costs plus the required annual maintenance with reserves for demonstration/public engagement and to replace components as required.

At present there are no funds specifically earmarked for this project.

Prepared by: Scott Beeching, MCIP, RPP Senior Planner

Reviewed by: Kevin Pearson, MCIP, RPP Director of Development Services

CITY OF SALMON ARM

Date: August 12, 2019

Director of Development Services – Body Gripping Animal Traps For Information

Vote Record

- □ Carried Unanimously
- □ Carried
- □ Defeated
- Defeated Unanimously Opposed:
 - Harrison
 - □ Cannon
 - Eliason
 - 🗆 Flynn
 - 🗆 Lavery
 - Lindgren
 - □ Wallace Richmond

CITY OF

To: His Worship Mayor Harrison and Members of Council

Date: July 24, 2019

Th.

Subject: Body Gripping Animal Traps

FOR INFORMATION

At the May 22, 2019 Council Meeting City Council received a 22 page petition signed by supporters of Molly's Law, to ban snare traps within Salmon Arm City Limits by way of a bylaw. The petition was prompted by a family dog that was, unfortunately, ensnared and killed in a trap situated on private property and presumably meant for wildlife. A letter of support for the ban was also received from the Fur Bearers, a wildlife non-profit based in BC.

Staff reviewed a bylaw to regulate such traps that was adopted by the Town of Gibsons in 2011 after a similar incident (bylaw attached). Staff communicated with Gibsons Bylaw Enforcement Officer and was told that only one known bylaw infraction has occurred since it was adopted. Staff is unaware of other municipalities in the Province with a similar bylaw.

The Wildlife Act regulates trapping in the Province and is administered by the Ministry of Forests, Lands, Natural Resource Operations & Rural Development (regulations attached). A permit can be authorized to trap wildlife on your own property for the purpose of agriculture crop protection, to protect personal property from destructive wildlife, for educational purposes, for scientific study of wildlife and capture of wildlife for research or salvage. Licensed fur trappers can set their lines on Crown land with no requirement to give public notice. It is an offence to trap within 200 metres of a residence. There is no requirement to set traps back from public roadways or trails.

Local governments have "concurrent authority" with the Province, pursuant to the Community Charter, to adopt bylaws regulating the use of body gripping animal traps (neck snares, leg hold traps, etc.). Similar to the Plastic Bag Bylaw of the City requiring approval by the Ministry of Environment & Climate Change, a bylaw to regulate trapping practices would require approval by the Ministry of Forests, Lands, Natural Resource Operations & Rural Development. A local government bylaw could ban the use of body-gripping traps or require notice requirements on public land, but cannot contradict the authority of the Wildlife Act.

Conservation Officers are exempt from the Wildlife Act and Firearm Act when engaged in the performance of their duties and may deem it necessary to use body-gripping animal traps, which would also be exempt from a local government bylaw. Conservation Officers and licensed trappers prefer not to post signage; when the public is aware of the location, traps can be stolen or tampered with.

CONCLUSION

Staff does not recommend proceeding with the creation of a bylaw to regulate body-gripping animal traps. The responsibility of regulation and enforcement of animal trapping lies with the Ministry of Forests, Lands, Natural Resource Operations & Rural Development. Provincial Conservation Officers have the authority and expertise to manage the Wildlife Act and its regulations. A City bylaw would have no effect on legal trapping under the Wildlife Act; Conservation Officers and agricultural operators could continue to. use body-gripping traps without posting notice.

If the 200 m distance or other aspects of the Wildlife Act regulations are deemed to be insufficient, Council may want to lobby the Ministry responsible for a province-wide regulatory change.

DSD Memorandum


Body Gripping Animal Traps

43

iani 01

Reviewed by: Keyin Pearson, MCIP, RPP Director of Development Services

Prepared by: Scott Beeching, MCIP, RPP Senior Planner



Gibsons, BC: August 2, 2011 – Gibsons Town Council has adopted the first bylaw in Canada to totally ban leghold, conibear and snare traps.

The Town of Gibsons Ban of Body Gripping Traps Bylaw No. 1147, 2011 was adopted August 2, 2011 after two separate major incidents where pets were caught and seriously injured in body griping traps.

In the first incident a dog out for a walk with its owner in Sechelt got stuck in a leghold trap intended for wolves and had to be rescued by a Conservation Officer. The second incident at the end of June was a cat caught in a conibear trap in a residential area.

A delegation including, members of Concerned Citizens of the Sunshine Coast and the Association for the Protection of Fur-Bearing Animals proposed the bylaw to the Town of Gibsons, the District of Sechelt and the Sunshine Coast Regional District. Town Council pushed the bylaw forward with very little opposition.

Mayor Janyk stated:

- 30 -

The Town of Gibsons is a thriving community of 4,182 residents known as the "Gateway to the Sunshine Coast." Recently named the world's most liveable community in the United Nations-endorsed International Awards for Liveable Communities, Gibsons is spectacularly located on B.C.'s west coast and just a scenic 40-minute ferry trip from Horseshoe Bay in West Vancouver. For more information visit www.gibsons.ca.

Reference:

Warren Waycheshen Chief Administrative Officer Town of Gibsons 604-886-2274 paul.gipps@gibsons.ca Barry Janyk Mayor Town of Gibsons 604-886-2274 bjanyk@gibsons.ca





POLICY AND PROCEDURE MANUAL

| SUBJECT: BODY GRIPPING TRAPS | SECTION: PARKS NUMBER: 6.8 PAGE 1 OF 1 |
|---|--|
| ADOPTED: July 19 th , 2011 REVISED: | RESOLUTION NO.: |

A. Purpose

- 1. Conservation Officers are exempt from Trapping of Wildlife regulation under Section 86 of the Wildlife Act:
 - Officers exempted

86. The offence provisions of this Act and the regulations and section 9 of the Firearm Act do not apply to an officer engaged in the performance of his or her duties.

- For Public Safety reasons Conservation Officers may deem it necessary to use "Body Gripping" traps for control of dangerous animals within the boundaries of the Town of Gibsons.
- 3. The Town of Gibsons Ban of Body Gripping Traps Bylaw No. 1147, 2011 states that: No person shall use a body-gripping trap or device within the municipality.
- The Provincial Wildlife Act will take priority over the Town of Gibsons bylaw in the event that the provincial employees deem it necessary for public safety to use "Body Gripping" traps.

B. Policy

In the event that Provincial regulations are imposed and Conservation Officers use "Body Gripping" traps they will be requested to:

- 1. Advise the Town of Gibsons Chief Administrative Officer or his designate the reason for, location and number of traps being used.
- Post signage at trail entrances or public access areas to warn the public of the potential danger from the dangerous animal and the use of "Body Gripping" traps.
- Once the animal has been captured or the "Body Gripping" traps have been removed the Conservation Officers will be asked for a brief report which will be submitted to Council for information purposes only.

C. Procedures

- 1. This policy will be referred to the local Conservation Officers and their cooperation solicited.
- 2. When Conservation Officers use "Body Gripping" traps they will be asked in writing to provide the information and the signage as noted above.

TRAPPING REGULATIONS

Major Regulation Changes for 2018-2020

- 1. Updated list of certified traps under the Agreement on International Humane Trapping Standards
- 2. Lengthened wolf trapping season on Vancouver Island
- 3. Revised wolf trapping seasons in the Kootenay Region
- 4. Shortened wolverine trapping season in the Kootenay Region

BC FUR MANAGEMENT PROGRAM

▶ In British Columbia, some 3,500 trappers actively manage 17 furbearing animal species, following standards, legislation and regulations developed by Ministry of Forests, Lands, Natural Resource Operations and Rural Development. About half of the province's trappers are Aboriginal.

> The Fur Management Program includes:

- The BC Trappers Association's (BCTA) Trapper Education Program courses for new and experienced trappers.
- The "Furbearer Management Guidelines" available for muskrat, beaver, mink, marten, fisher, weasel, wolverine, otter, bobcat, lynx, fox, coyote, and wolf. These guidelines outline the role that trappers can play in the wise management of these species. The guidelines can be found on the Wildlife and Habitat Branch website at www.gov.bc.ca/ hunting.

Regulating Harvest

In general, appropriate trapping seasons have been developed by considering a variety of criteria including pelt primeness, relative vulnerability of age and sex classes to harvesting, abundance and capture technology.

• The registered trapline system continues to be the primary system for setting harvest guidelines and managing furbearing animals. Harvest levels are guided by species management strategies, with furbearers being divided into three classes:

Class I Species - can be managed on individual traplines. This class includes beaver, fox, marten, mink, muskrat, raccoon, skunk, squirrel and weasel.

Class 2 Species - move between and among traplines and thus are not manageable on individual traplines. Harvests will be regulated regionally in consultation with local trappers. This class includes lynx, bobcat, wolverine, fisher and otter:

Class 3 Species - also move between

and among traplines, but generally are not vulnerable to over-trapping. This class includes the wolf and coyote. Trappers will be encouraged to trap these species, especially in areas of chronic animal damage control problems.

DEFINITIONS

egg trap - means a holding device set in a manner to capture a raccoon by a front paw. foot snare - means a snare that is designed to capture the animal for which it is set by the foot or leg.

furbearing animal or furbearer - means any fox, beaver, marten, fisher, Canada lynx, bobcat, mink, muskrat, river otter, raccoon, skunk, squirrel (excluding ground squirrels), weasel, wolverine, wolf, coyote and black bear.

killing snare - means a snare that is designed to capture the animal for which it is set by the neck.

killing trap - means a trap or trapset that is designed to kill an animal.

leghold trap - means a trap or device, other than a snare, which is set in such a way as to capture the animal for which it is set by the leg or foot.

modified leghold trap - means a trap which has a minimum space of 5 mm between the jaws of the trap when in the closed position, or has manufactured pads of a rubber-like substance fastened to the trap jaws, or has lamination of the trap jaws to increase the surface area of the jaw face.

trapping - means the act of setting or placing a trap in an operative condition or killing by the use of a firearm.

GENERAL REGULATIONS & INFORMATION

Checking Traps

► A holder of a licence, permit or other authorization to trap commits an offence unless that person examines the holding or non-killing traps he or she has set on a trapline at least once every 72 hours, the egg trap(s) he or she has set for raccoons at least once every 24 hours, and killing traps or killing snares that he or she has set on the trapline at least once every 14 days.

► A holder of a licence, permit or other authorization to trap on private property commits an offence unless that person examines the holding or non-killing traps he or she has set on private property at least once every 24 hours.

▶ It is an offence to trap a furbearing animal, and if the animal is alive when the trap is checked, fail to immediately release or kill the animal.

> Except as authorized by regulation, it is an offence to trap a furbearing animal, and if the animal is alive, to transport it to another area

and release it without a permit.

Use of Firearms

It is an offence to trap wildlife using a firearm from one hour after sunset on any day until one hour before sunrise on the day following, unless using a firearm to kill a furbearing animal caught in a trap on a registered trapline.

Trapping Near A Dwelling Or On Private Property

It is an offence to trap within 200 metres of a dwelling, unless you use:

If trapping on land, a live box trap or egg trap, or if trapping on or in water,

- a Conibear trap not larger than size #330 or equivalent, or
- leghold traps not larger than size #2, or
- submarine traps.

It is an offence to trap on private property without a trapping licence and the written permission of the property owner.

Removal of Fur Bearer Hides

It is an offence to kill fur bearers and fail to remove either the hide or the edible portions to the person's normal dwelling place or to a meat cutter or the owner or operator of a cold storage plant. A person who kills wildlife is exempted from the requirement to remove the hide if that person transfers possession of the wildlife to another person who complies with the requirement.



Taxidermy Studio 90 day delivery Pick-up and delivery available grifonetaxidermy.com 1.250.365.6327 Castlegar, BC

THE AGREEMENT ON INTERNATIONAL HUMANE TRAPPING STANDARDS

On June I, 1999, the Agreement on International Humane Trapping Standards (AIHTS, or the "Agreement") came into effect. Signed by the Government of Canada, the European Community, and the Government of the Russian Federation, the Agreement serves to protect Canada's access to the European fur market and thus protects the wild fur industry in Canada.

The AIHTS sets performance thresholds on traps for specific species. Those traps that meet the performance thresholds are then eligible for certification.

In order to comply with the Agreement, BC has made numerous regulatory changes and will make further regulatory changes to ensure that only certified traps will be legal for those species listed in the AIHTS.

WHAT DOES THE AGREEMENT MEAN FOR BRITISH COLUMBIA'S TRAPPERS?

The Agreement applies to most furbearers trapped in B.C., including beaver, bobcat, coyote, ermine, fisher, lynx, marten, muskrat, otter, raccoon and wolf for the following purposes:

- 1. for wildlife management purposes, including wildlife conflict control;
- 2. to obtain furs, skins or meat;
- 3. for conservation purposes.

Since the 2007/2008 trapping season, a person using killing traps for beaver, fisher, marten, raccoon and muskrat and restraining traps for lynx has been required, by law, to use only species-specific traps included in BC's trapping regulations which have been certified under the Agreement. See page 94 for the list of traps. As additional traps are tested and certified for these species they will be added to this list of legal traps – traps for these species are not legal until they have been added to BC's regulations.

If no certified trap is available for a given species after June 2007, current trap types and/or models will be allowed for the given species until a reasonable number of traps have been certified through the aforementioned process.

Please consult the Ministry's website at **www.gov.bc.ca/hunting** or the Fur Institute of Canada website at **www.fur.ca** for a list of killing traps currently certified for lynx, weasel and river otter. Notice is being given now of these intended regulation changes to allow trappers sufficient time to acquire certified traps for these species.

Since 1999, the Province of British Columbia has been moving towards meeting its obligations under the Agreement. The implementation of the Agreement allows trappers to continue to market their furs internationally, and will ensure Canada continues to play a leading role in the research, development and implementation of humane trapping methods to effectively manage our fur resource.

For more information on the Agreement and to see an updated list of traps currently meeting the standards of the Agreement, please visit the Fur Institute of Canada's website at **www.fur.ca**.

Use of Road-Kill Wildlife

Trappers may pick up and transport any dead mule deer, white-tailed deer, elk, moose, black bear, or any wildlife listed in Schedules B or C (see the "What is Wildlife?" section for current schedules) if:

- (a) the wildlife is dead as a result of colliding with a motor vehicle, other than a motor vehicle operated by the trapper;
- (b) the meat of the wildlife is unfit for human consumption;
- c) the carcass of the wildlife is to be used only
 (i) by the trapper, and

(ii) as bait for traps set under the authority of the trapper's licence or licence exemption; and

(d) at the time of possession and transportation, the trapper has, on his or her person, the trapper's current trapping licence or proof of the trapper's licence exemption.

Trappers who pick up road-kill wildlife to use as bait must, within 30 days of picking up the road kill, complete a "Trapper Road Kill Possession Report Form" (available at any regional office, Service BC office, or on the Ministry website: www.gov.bc.ca/hunting and submit it to the address shown on the



41

Trappers must retain a copy of every completed Trapper Road Kill Possession Report Form for at least 2 years after the date of pick up of the road kill described on the form.

Bait for traplines

Trappers may keep the carcass of a Beaver, Coyote, Ermine, Fox, Marmot (except Vancouver Island Marmots), Mink, Mole, Muskrat, Prairie dog, River Otter, Squirrel (ground, flying, Douglas, red), or wildlife described in Schedules B or C

TRAPPING REGULATIONS

(see the "What is Wildlife?" section for current schedules) trapped out of season if:

- (a) the wildlife carcass is to be used only by the trapper, and
 - as bait for traps set under the authority of the trapper's licence or licence exemption, and
- (b) at the time of possession and transport,

the trapper has, on his or her person,

- (i) his or her current trapping licence or proof of licence exemption, and
- a permit issued under section 2 (c)
 of the Permit Regulation, BC Reg. 253/2000, permitting him or her to trap that wildlife during the closed season.

Collared, Implanted or Ear-tagged Furbearing Animals

▶ Several furbearing animal research projects are under way within the province. Please report the harvest of any collared, implanted or ear-tagged animal and return collars or implants to the nearest Ministry regional office. Radio collars and implants are property of the Crown and must be returned.

Trapline Cabins

▶ Trappers must register their trapline cabins that are on Crown land. Cabin applications may take six months or more to process. Contact the Ministry regional office in the area of the trapline for more information. See below for more information on trapline cabins in parks.

Ecological Reserves, Provincial Parks, & Recreation Areas

Trapping within ecological reserves is prohibited.

▶ Registered trapline tenure within Provincial Parks is subject to the provisions of the *Park Act* and its regulations. Trappers are required to obtain a Park or Resource Use Permit to trap that part of their trapline occurring within a Provincial Park or Recreation Area. This permit can be obtained from FrontCounter BC (see page 24).

Trapline cabins in Provincial Parks and Recreation Areas also require authorization by a Park Use or a Resource Use Permit.

TRAPLINE REGISTRATION USE & RELINQUISHMENT

▶ It is an offence to set a trap for, hunt, kill, take or capture a furbearing animal in any area of the province unless you are the registered holder of the trapline for that area or are authorized by regulation or permit.

> Registration of a trapline on Crown land may only be granted to a person 19 years of age or older who is a citizen of Canada or has the status of a permanent resident of Canada.

▶ No more than one trapline shall be registered to a person unless traplines are adjoining, and a fur management plan is approved by the Regional Manager.

- Registration of a trapline does not:
 - give the holder of a trapline any proprietary rights in wildlife, or
 - restrict the rights of another person to hunt or capture wildlife where authorized by regulation or permit
- The boundaries of a trapline are defined by the Regional Manager.

✤ The relinquishment or transfer of a trapline must be approved by the Regional Manager.

No person shall continue to hold a registered trapline unless he or she:

- carries on active trapping on his or her registered trapline to the satisfaction of the Regional Manager, or
- obtains permission from the Regional Manager to temporarily discontinue the use of his or her registered trapline for a period not exceeding two years, or
- uses or causes the use of his or her trapline by a licensed trapper or a person exempted from holding a licence.

▶ A person fails to use a trapline where, within a year, that person fails to take from the trapline furbearing animals of a value of \$200, or 50 pelts, except where it is unreasonable for that value of animals or number of pelts to be taken from the trapline.

→ The Province reserves the right to remove nuisance animals from Crown land, whether or not the Crown land in question is under a trapline registration.

OTHER RESTRICTIONS AND INFORMATION

▶ The Assigned Trapper Number (ATN) is required by the Fur Trader when accepting, exporting and selling fur. It is also required when paying fur royalties. Please remember to write your ATN on a slip of paper or letter when shipping your fur to a fur trader. This will prevent delays in getting your furs to market and cash returns to you. Fur traders cannot ship or sell fur without recording your ATN.

▶ You are reminded that, under Sections 247 and 446 of the Criminal Code of Canada, it is an offence for anyone to wilfully cause, or permit to be caused, unnecessary pain, suffering or injury to an animal or injury to a person.

▶ As approved humane traps become available, trapping regulations restricting or prohibiting the use of certain other traps in the capture of various animals will be brought into effect. Please see the notice on page 91.

► A person who knowingly damages or interferes with a lawfully-set trap commits an offence.

▶ It is an offence to have live wildlife in your personal possession except under a licence or permit or as provided by regulation. A trapping licence does NOT authorize the possession of live wildlife.

• Any raw fur or skin of a furbearing animal shipped out of the province for commercial purposes must be accompanied by an Export Permit.

▶ When trapping near recreational areas or communities, trappers should evaluate whether lethal traps are necessary at the site. It is important to remember that the landscape is utilized by a number of different user groups and that the safety of non-target species is vital to good trapline management. Warning signs should be used to inform people of trapping activities.

COMPULSORY REPORTING & INSPECTION

▶ In order to better record the harvest of furbearing animals, the Wildlife and Habitat Branch requires that certain species be reported or submitted to a Ministry office. The information gathered is critical to the management of these populations, and trapper compliance is needed to ensure that seasons are properly set. Please review the following requirements and keep accurate records pertaining to them.

Compulsory Reporting

▶ Trappers must, within 15 days following the end of the trapping season, report the harvest of:

- fisher in all MUs, other than region 3, when trapped in a fisher open season;
- wolverine in regions 3, 5, 6 and 7;
- lynx in region 8;
- bobcat in MUs 1-14 and 1-15, and in regions 2 and 8; and
- wolf in regions 1 and 2.

▶ Compulsory reporting forms are available at any Ministry regional office and **www.gov.bc.ca/hunting.** Reporting may be done by mail (to the address on the form), phone or in person.

When reporting, please give the following information:

- name, address and Assigned Trapper Number (top of licence),
- location and date of kill,
- type of trap and set used,
- number of days the trap was set before the animal was killed, and
- the sex and age class of the animal.

Compulsory Inspecting

Trappers must submit a carcass and pelt of the following to a Ministry office, within 15 ays following the end of the trapping season:

- furbearers that are killed incidentally in areas with no open season; and
- fisher in all MUs when trapped outside a fisher open season.

These animals cannot be reclaimed by the trapper and may be donated by the Province to the Trapper Education Program.

▶ Trappers must submit the following to a compulsory inspection center, within 15 days following the end of the trapping season:

- fisher in region 3;
- wolf in region 4;
- wolverine in regions 1, 2, 4 and 8;
- weasel in region 1 and MUs 6-12 and 6-13, and a long-tailed weasel in MU's 2-3, 2-4, 2-6, 2-18 and 2-19;
- lynx in MUs 1-14 and 1-15, regions 2 and 4; and
- bobcat in region 4.

 Trappers must provide the following to the compulsory inspection center:

- entire carcass of the animal and the pelt,
- name, address and Assigned Trapper Number (top right corner of licence),
- location and date of kill,
- type of trap and set used, and
- number of days the trap was set before the animal was killed.

LICENCE AND REGISTRATION FEES

➤ Applications for trapping licences are available at www.frontcounterbc.gov.bc.ca. For assistance with your application please contact FrontCounter BC at 1-877-855-3222. (See Wildlife Permits & Commercial Licences article, page 24.)

> The fees payable for the issuance of the following licences are:

- For a duplicate licence to a person who,
- upon satisfactory proof, shows that his/her licence has been lost or destroyed\$10.00
- 3. To transfer registered trapline rights to a person or group of persons \$50.00
- 4. For a fur trader's licence.....\$100.00
- 5. For a fur trader to trade from a place of business in another province....\$400.00

Note: Trapping licences shall be valid from the date of issuance to June 30.

FUR ROYALTY REGULATIONS

▶ Royalty must be paid by a person to keep the pelt or skin of a furbearing animal (not raised in captivity) lawfully taken under their TRAPPING licence, unless that person sells the pelt or skin to a licensed fur trader.

▶ Royalty fee payments may be submitted by mail or courier with cheque (payable to The Minister of Finance), money order or credit card to any FrontCounter BC location (see page 24).

► If the pelt or skin of a furbearing animal was lawfully taken under a person's HUNTING licence, a royalty does not need to be paid, unless that person intends to offer the pelt or skin for sale.

Fur Royalties

Royalty payments for pelts/skins is set at 3% of the average price paid at auction for the pelt or skin of the particular species over the preceding three years.

 Royalty values vary from year to year, and generally range from between \$0.25 to \$10 per pelt, depending on the species.

Because royalties vary from year to year, they are not included in this two year synopsis. Visit www.gov. bc.ca/hunting for the current year fur royalties.

TRAPPER EDUCATION PROGRAM

▶ British Columbia is committed to regulating humane traps as they become available and ensuring that trappers are educated in the use of humane traps. All trappers have a responsibility to ensure they are trained and use the most humane traps available, that furbearing animals in their trapping areas are managed wisely, and pelts are handled professionally.

It is an offence to trap unless you have completed a Trapper Education Program (TEP) approved by the Director of the Wildlife and Habitat Branch. Approved TEP courses include those obtained in British Columbia since July 1, 1982; from Quebec since July 1,1988; and from the Yukon, Alberta and Ontario since July 1, 1989.

In cooperation with the Ministry the BC Trappers Association (BCTA) delivers TEP.

▶ TEP courses are 3 days in length.

The cost of the TEP course is \$390.00.

 The BC Trapper Education Manual is available from the BCTA (who produced and published it) at TEP courses for \$35.00.
 Instructors are located around the Province. The demand for TEP courses continues to be high and the delivery of a course is subject to instructor availability.
 If you are interested in TEP, please contact BC Trappers Association PO Box 1063, Prince George, BC V2L 4V2. Phone: 250-962-5452, fax: 250-962-5462.


LEAST WEASEL INFORMATION WANTED

Least weasels are the smallest carnivore in the world and also the one we know the "least" about. To get a better picture of where the species occurs in BC, FTs are interested in getting information from trappers about this species. You can tell least weasels apart from other weasels by their tails – usually <2" long with a few or no black hairs on the tip (much less than ermines or long-tailed weasels). If you have caught or seen least weasels in the past 10 years, please call the Weasel Hotline at 1-888-223-4376 or email weasels@ artemiswildlife.com and pass along this important information.

IMPORTANT NOTICE ABOUT FISHERS

▶ Fishers are blue-listed in B.C., but trapping seasons are open in areas of the province that can support a harvest. All fishers trapped during an open season must be Compulsory Reported, and those incidentally trapped in areas or at times with no open season must be Compulsory Inspected (see Compulsory Reporting/Inspection requirements, page 92). Fisher populations will continue to be assessed as new data becomes available. Trappers are encouraged to help provide this data by ensuring all fishers taken are compulsory reported or inspected in a timely manner.

To minimize incidental capture of fisher in marginal areas and to enhance populations, marten boxes can be modified by making them longer and the entry hole $\leq 21/4$ " in diameter (see diagram below).



Marten box modified with fisher exclusion plate. The exclusion plate splits in middle and is held in place with thick rubber straps to allow of extraction of an animal.

Population Enhancement

• Establish food sites for fishers by hanging carcasses in trees to reduce competition by other land predators.

Finish marten trapping early in the season to reduce incidental capture of adult female fishers.

| SPECIES | CERTIFIED KILLING TRAPS | | | | | | | |
|---|--|--|---|--|--|--|--|--|
| BEAVER Underwater or on land | Bélisle Classique 330 Bélisle Super X 280 and Super X 330 B.M.I. 280 Bodygripper, 330 Bodygripper B.M.I. BT 300 Bridger 330 | Duke 280 and Duke 330 LDL C280 and LDL C280 Magnum LDL C330 and LDL C330 Magnum Rudy 280 and Rudy 330 Sauvageau 1000-11F | Sauvageau 2001-8, 2001-11, 2001-12 Species-Specific 330 Dislocator Half Magnum Species-Specific 440 Dislocator Half Magnum Woodstream Oneida Victor Conibear 280 Woodstream Oneida Victor Conibear 330 | | | | | |
| BOBCAT | Bélisle Super X 280 and Super X 330 B.M.I. 220 Body Gripper B.M.I. 280 Body Gripper B.M.I. 220 Magnum Body Gripper B.M.I. 280 Magnum Body Gripper | Bridger 220 Bridger 280 Magnum Body Gripper LDL C220 and C220 Magnum LDL C280 Magnum LDL C330 and C330 Magnum | Rudy 330 Sauvageau 2001-8 Sauvageau 2001-11 Woodstream Oneida Victor Conibear 33 | | | | | |
| CANADA LYNX | Bélisle Super X 280 and Super X 330 B.M.I. 220 Body Gripper B.M.I. 280 Body Gripper B.M.I. 220 Magnum Body Gripper B.M.I. 280 Magnum Body Gripper | Bridger 220 Bridger 280 Magnum Body Gripper Duke 280 LDL C220 LDL C220 Magnum | LDL C330 LDL C330 Magnum Rudy 330 Sauvageau 2001-8, Sauvageau 2001-11 Woodstream Oneida Victor Conibear 330 | | | | | |
| FISHER | Bélisle Super X 120 Bélisle Super X 160 Bélisle Super X 220 Koro #2 | LDL C160 MagnumSauvageau 2001-5LDL C220 MagnumSauvageau 2001-6Rudy 120 MagnumSauvageau 2001-7Rudy 160 Plus and Rudy 220 PlusSauvageau 2001-8 | | | | | | |
| MARTEN | Bélisle Super X 120 Bélisle Super X 160 B.M.I. 126 Magnum Body Gripper LDL B120 Magnum | LDL C160 Magnum Koro #1 and Koro #2 Northwoods 155 Rudy 120 Magnum | Rudy 160 Plus Sauvageau C120 Magnum Sauvageau 2001-5 Sauvageau 2001-6 | | | | | |
| MUSKRAT On land only | Bélisle Super X 110 and Super X 120 B.M.I. 120 Body Gripper B.M.I. 120 Body Gripper Magnum B.M.I. 126 Body Gripper Magnum Bridger 120 Bridger 120 Magnum Body Gripper Bridger 155 Magnum Body Gripper Duke 120 | Koro Muskrat Trap Koro Large Rodent Double spring LDL B120 and LDL B120 Magnum Oneida Victor 120 Stainless Steel Oneida Victor Conibear 110-3 Stainless Steel Ouell 411-180 and Ouell RM Rudy 110 | Rudy 120 and Rudy 120 Magnum Sauvageau C120 Magnum Sauvageau C120 "Reverse Bend" Sauvageau 2001-5 Triple M WCS Tube Trap International Woodstream Oneida Victor Conibear 110 Woodstream Oneida Victor Conibear 120 | | | | | |
| MUSKRAT Underwater only | Any jaw type trap (body gripping or legh maintains this animal underwater. | old) set as a submersion set that exer | ts clamping force on a muskrat and that | | | | | |
| OTTER | Bélisle Super X 220 and Super X 280 Bélisle Super X 330 LDL C220 and LDL C220 Magnum LDL C280 Magnum | Rudy 220 Plus Rudy 280 and Rudy 330 Sauvageau 2001-8 Sauvageau 2001-11 | Sauvageau 2001-12 Woodstream Oneida Victor Conibear 220 Woodstream Oneida Victor Conibear 280 Woodstream Oneida Victor Conibear 330 | | | | | |
| RACCOON | Bélisle Classique 220 Bélisle Super X 160, 220 and 280 B.M.I. 160 and B.M.I. 220 B.M.I. 280 Body Gripper B.M.I. 280 Magnum Body Gripper Bridger 160 and Bridger 220 | Bridger 280 Magnum Body Gripper Duke 160 and Duke 220 Koro #2 LDL C160 and LDL C160 Magnum LDL C220 and LDL C220 Magnum LDL C280 Magnum | Northwoods 155 Rudy 160, 160 Plus, 220 and 220 Plus Sauvageau 2001-6, 2001-7 and 2001-8 Species-Specific 220 Dislocator Half Magnur Woodstream Oneida Victor Conibear 160 Woodstream Oneida Victor Conibear 224 | | | | | |
| WEASELS | Bélisle Super X 110 and Super X 120 B.M.I. #60 B.M.I. 120 Magnum Bodg Gripper B.M.I. 126 Magnum Body Gripper Bridger 120 Bridger 120 Magnum Body Gripper Bridger 155 Magnum Body Gripper | Koro Muskrat Trap and Koro Rodent Trap Koro Large Rodent Double Spring LDL B120 Magnum Ouell 411-180 and Ouell 3-10 Ouell RM Rudy 120 Magnum Sauvageau 2001-5 | Sauvageau C120 Magnum Sauvageau C120 "Reverse Bend" Triple M Victor Rat Trap WCS Tube Trap Int'l Woodstream Oneida Victor Conibear 110 Woodstream Oneida Victor Conibear 120 | | | | | |
| SPECIES | CERTIFI | ED LEGHOLD RESTRAINING | G TRAPS | | | | | |
| BOBCAT | Bélisle Footsnare #6 and Bélisle Sélectif Oneida Victor #1.5 Soft Catch equipped to Oneida Victor #1.75, offset, laminated jaw Oneida Victor #3 Soft Catch equipped with Oneida Victor #3 equipped with 3/16-ind and 1/4-inch on underside of jaws), with | ws equipped with 2 coil springs th 2 coil springs and 4 coil springs ch offset, double rounded steel jaw lar | niniations (3/16-inch on topside of jaw | | | | | |
| LYNX | Bélisle Footsnare #6, Bélisle Sélectif Oneida Victor #3 Soft Catch equipped wi Oneida Victor #3 equipped with at least mounted on a base plate | th 2 coil springs and 4 coil springs 8 mm thick, non-offset steel jaws, 4 co | il springs and an anchoring swivel centre | | | | | |

| TRAPPING METHODS | | | | | | | | |
|------------------|---------------|---------------------|-------------------------|-----------------------|---------------|------------|--------------------------|---------------------|
| | Killing Snare | Modified Leghold | Leghold - Submerging | Killing Trap | Live Box Trap | Foot Snare | Rifle, Shotgun or Bow | Egg Trap |
| Beaver | Х | | Х | X ⁵ | Х | | X | |
| Black Bear* | | | | | | | X ^{3,4} | |
| Bobcat | Х | X | | X5 | х | Х | X | |
| Coyote | X | X | | Х | х | Х | х | |
| Fisher | X | | | X5 | Х | | х | |
| Fox | X | X | | Х | х | Х | X | |
| Lynx | X | X ⁶ | | X5 | X | Х | X | |
| Marten | X | | | X ⁵ | х | | X | |
| Mink | X | | X | х | х | | X | |
| Muskrat | X | | X ² | X5 | X | | х | |
| Otter | X | | X | X ⁵ | X | | X | A DECEMBER OF LEAST |
| Raccoon | X | | | X ⁵ | X | | X | Х |
| Skunk | X | | | х | х | | X | |
| Squirrel | X | | | х | X | | х | |
| Weasel | X | | | X ⁵ | Х | | Х | |
| Wolf | × | XI | | Х | Х | Х | X ³ | |
| Wolverine | X | | | Х | Х | | Х | |

"X" means that this is a legal trapping method in B.C. * black bear may not be trapped by placing bait or by using a dead animal or part of it as bait.

- 1 For solidly-fastened leghold traps designed to trap wolves, no more than 60 cm of chain between the trap and the point to which it is fastened may be used.
- 2 A minimum weight of 150 g must be securely attached to all muskrat submerging sets smaller than size #11/2.
- 3 It is an offence to shoot/kill a black bear, or a wolf not caught in a trap or a snare, with a nifle using a rimfire cartridge, or with a shotgun with a bore size of less than 20 gauge, or using shells of shot size smaller than No. I Buck.
- 4 Refer to the Hunting Methods table, page 16, for firearm and archery requirements for black bear, the Bears section page 9, and the Important Notice for Bear Hunters page 63.
- 5 Only killing traps certified under the AIHTS may be used see list on page 94.
- 6 Only leghold restraining traps certified under the AIHTS may be used see page 94.

NOTE: Use of certified bobcat restraining and killing traps will become mandatory in the fall of 2018. Use of certified restraining traps will become mandatory for wolf and beaver (cages) in the fall of 2020.



It's Unlawful

You should know that it is unlawful to: Use a leghold trap which has teeth or other projections on the jaws of the trap. Use a killing snare on land, unless the snare is equipped with a locking device, or is designed to catch squirrels or hares, or is a mechanically-powered killing snare.

• Use a snare made of wire heavier than 20 gauge unless licenced or authorized to trap.

▶ Use a snare made of braided wire unless licenced or authorized to trap.

Set spring poles or running poles unless they are equipped with a killing trap.

▶ Use a trap equipped with a spearing device.

✤ Use any Conibear trap larger than, but not including, #220 for land sets within any municipality in the Province.


▶ Use a rat trap unless the bait and trigger are completely covered, with an opening not larger than 4.5 cm wide and 5 cm high.

Trap with a rifle using a full metal jacketed non-expanding bullet, or a tracer, incendiary, or explosive bullet, or with a shotgun using a tracer or incendiary shot shell.

 Use electronic or recorded calls for trapping furbearing animals other than for trapping wolf, coyote, bobcat or lynx.

✤ To cause or allow dogs to pursue furbearers under the authority of a trapping licence.

Trappers should be aware of the restrictions described in the It's Unlawful section (page 14) and the Hunting Methods and Restrictions sections (pages 16 and 17).





THIS PAGE INTENTIONALLY LEFT BLANK

()

 $\left(\right)$

CITY OF SALMON ARM

Date: August 12, 2019

Chief Administrative Officer – Canoe Beach Campsites – Rental Agreements (Previously provided July 11, 2016)

Vote Record

- Carried Unanimously
- Carried
- Defeated
- Defeated Unanimously Opposed:
 - □ Harrison
 - □ Cannon
 - Eliason
 - 🗆 Flynn
 - □ Lavery
 - Lindgren
 - Wallace Richmond



City of Salmon Arm Memorandum from the Chief Administrative Officer

| TO: | Her Worship Mayor Cooper and Council |
|-----|--------------------------------------|
|-----|--------------------------------------|

DATE: June 10, 2016

SUBJECT: Canoe Beach Campsites – Rental Agreements

RECOMMENDATIONS

- THAT: the Rental Agreements for the Canoe Beach Lots be offered for a final five year Rental (Licence for Use and Occupation) term commencing on November 1, 2016 and expiring on October 31, 2021, with no change to the associated fee;
- AND THAT: all tenants be provided formal notice that this is the final term and that all structures (including underground) must be removed upon expiry, at the renters expense, as outlined in the Rental Agreement;

AND FURTHER THAT: a gate be installed at the entrance to the campsites that is closed/locked during the months of November through March inclusive.

BACKGROUND

Term/Official Community Plan

The Canoe Beach Campsites have, in recent years, been offered on a three year rental term with the current term ending on October 31, 2016.

The following forms part of the current Rental Agreements:

- 2.02 The Tenant acknowledges that:
 - the Official Community Plan which has been adopted by the City of Salmon Arm designates that the Property is to be converted to park land at some future date;
 - (b) this Rental Agreement is for a relatively short fixed term and it is without renewal rights; and
 - (c) while the Tenant may apply to rent the Campsite for a further period upon the expiry of the Term, there is no assurance that this Rental Agreement will be rewritten, extended, or renewed by the Landlord upon the expiry of the Term.

Page 2

The following excerpt is from the Official Community Plan:

11.3.7 Retain the Canoe Beach waterfront land leases until the year 2021. In the interim, Council may review and renew individual leases on an annual or longer basis to a maximum term of three years less one day. Eventually, as demand increases, the land will be developed with park facilities, including picnic areas, children's play equipment, and other beach-related uses as determined through public consultation.

The proposed 5 year term will align with this OCP Policy. Despite the above OCP reference, there is no legal requirement to continue to rent these areas until 2021, if Council should choose otherwise. The fact is that this date has been moved forward in successive OCP revisions, as much for political expediency as anything else (i.e. no desire to hold up adoption of a new OCP on this issue alone). Dating back 20 years, Official Community Plan Bylaw No. 2301 (1995) indicated that the Canoe Beach waterfront residential leases be retained to the year 2005 and this date has been moved forward ever since.

While this is admittedly a difficult issue for Council to deal with, and the present occupiers likely stand to lose the equity in their cabins / structures, they are located on prime waterfront land that is best suited for a park/public beach. It is preferable to deal with the issue now with clarity and conviction, rather than kick the proverbial can down the road again.

Rental Area Tenure

There are 28 rental lots in total (See Appendix 1). These are not surveyed and are not fee simple lots. Rather, they simply represent a portion of City owned Lot 1, Plan No. 4310 (see Appendix 2) and are defined by crude measurements referenced in the respective rental agreements and shown on a 1977 Plan (see Appendix 3). The gravel road which accesses these rental lots is not a dedicated city road, but simply part of Lot 1, Plan No. 4310.

The Shuswap Association for Rowing and Paddling (SARP) is on a 5 year Licence for Use and Occupation, ending December 31, 2017 and occupies the easternmost portion of Lot 1, Plan 4310, adjacent to the wharf.

Recent case law, International Paper Industries Ltd. v. Top Line Industrial Inc. (1996), provided that a person may not lease an un-subdivided lot of a legal parcel of land for a term of more than three years (leases of portions of a building are exempt). Legal Counsel has advised that the proposed 5 year Rental Agreement/Licence for Use and Occupation is permissible (although likely not registerable at the Land Title Office).

Fee/Rental Amount

While a slight increase may be justified due to market forces, staff are recommending no change to the fee/rental amount as this is contemplated as the final rental term.

<u>Beach Area</u>

The beach area at this location is seldom used by the public. The rental lot areas generally extend west of the cabins / structures to the natural boundary of Shuswap Lake (within City Lot 1, Plan 4310). The beach area(s) form part of the Rental Agreements, but the bed of Shuswap Lake is Crown Land. At this location, the lake is spotted with decks, buoys and boats, appears to be private and is generally not accessible to or used by the public.

Canoe Beach Master Plan

The Canoe Beach Master Plan, which has not yet been approved by Council, shows parking, a multi-use path, public beach and expansion of public amenities at this location (see Appendix 4). Although it has not emerged as a major issue, the culmination of this plan, which will ultimately be a refinement to the OCP, obviously requires an end to the Canoe Beach Rental Agreements and removal of all structures. A presentation to Council of the Canoe Beach Master Plan is scheduled for the July 4 Development and Planning Services Committee meeting.

City Resources

The Canoe Beach Rental Lots have become a major administrative burden to the City (not to mention the BC Assessment Authority). Over recent years staff have been embroiled in prolonged and protracted disputes and discussions on a multitude of issues:

- lease/rental rates;
- taxes;
- assessments;
- zoning;
- building code;
- rental area definition;
- flood construction levels and setbacks;
- Riparian Areas Regulation;
- demand for additions and redevelopment;
- third party rental use outside of defined rental period;
- maximum floor area ratios;
- parking/use of RV's by unauthorized third parties
- excessive noise;
- land ownership disputes;
- non-payment of rent;
- demolitions/removals; and
- legal challenges.

There have been numerous instances of unauthorized building / alteration of structures which has consumed a great deal of staff resources. During recent site visits to the area in preparation for sewer main reconstruction, it has come to the attention of staff that some tenants have expanded outside of the campsite area and at least one unauthorized septic system has been installed. The environmental implications of this are considerable and may further complicate the eventual demolition of the sites.

Insurance brokers are having increasing difficulty finding insurance for these sites and it is felt that the City will be left vulnerable if coverage is cancelled or denied. The structures are in varying degrees of dilapidation and, without the ability to quickly and easily remedy the issues, renters will likely continue to complete unauthorized alterations.

Should Council accept and follow the staff recommendation to only one more 5-year term, it is anticipated that some non-compliance will carry on for several more years, putting us well past the year 2021 referred to in the OCP. Many, if not most, of the renters will likely leave the structures for the City to deal with and this will be problematic.

Page 3

Revenue

1000

The City derives approximately \$124,000/year in revenue from these rental lots and has established a reserve of \$278,000. It is anticipated that most, if not all, of this reserve fund will be consumed in the City's efforts to return this property to parkland.

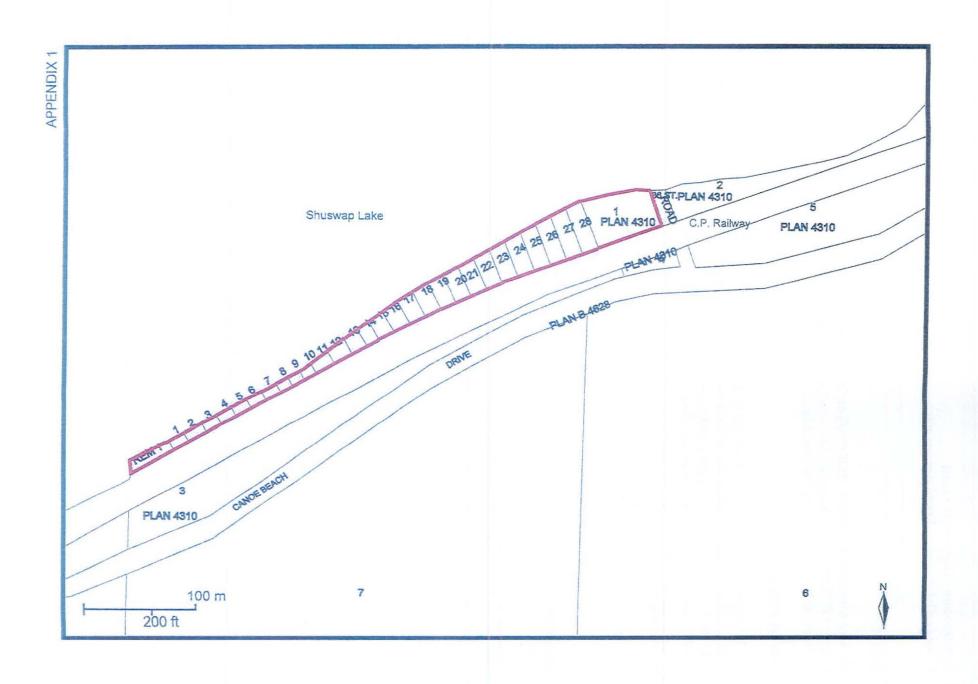
Seasonal Restriction


The Agreements clearly state that occupancy is limited to the months of April through October; however, there is evidence to suggest that some of the tenants may be occupying the cabins on a year round basis. In an effort to further discourage entry to the area during the period of November through March, staff recommend installing a gate across the entrance to the campsites and locking it during those months.

Respectfully submitted,

Carl Bannister, MCIP, RPP

Appendices Appendix 1: Subject Property Appendix 2: Plan No. 4310 Appendix 3: 1977 Plan Appendix 4: Canoe Beach Concept Plan Page 4







CANOE BEACH PARK MASTER PLAN



11. STAFF REPORTS

1. Chief Administrative Officer - Canoe Beach Campsites Rental Agreement

0276-2016 Moved: Councillor Flynn Seconded: Councillor Lavery

THAT: the Rental Agreements for the Canoe Beach Lots be offered for a final five year Rental (Licence for Use and Occupation) term commencing November 1, 2016 and expiring on October 31, 2021, with no change to the associated fee;

AND THAT: all tenants be provided formal notice that this is the final term and that all structures (including underground) must be removed upon expiry, at the renters expense, as outlined in the Rental Agreement;

AND FURTHER THAT: a gate be installed at the entrance to the campsites that is closed/locked during the months of November through March inclusive.

CARRIED UNANIMOUSLY

)

City of Salmon Arm

500 - 2 Avenue NE Mailing Address: Box 40 Salmon Arm, BC V1E 4N2 Tel: 250.803.4000 Fax: 250.803.4041 www.salmonarm.ca

Galmon/tem

03

July 12, 2016

Dear

Re: Canoe Beach Rental Agreement Campsite No. - Roll No.

I wish to advise that at the July 11, 2016 Regular Meeting of Council for the City of Salmon Arm, Council resolved to enter into a five (5) year Licence of Use and Occupation for the Canoe Beach Campsites, subject to the following:

- that this shall be the final term and all improvements and personal belongings must be removed from the property at the expiry of the term;
- that the rental fee for each of the five (5) years (not including property taxes) remain unchanged from the 2016 amount;
- that there will be a gate installed and locked during the period of November 1 to March 31 of each year, in order to prohibit vehicular access to the sites; and
- that the sites are for the use and enjoyment of the tenants. Sub-letting and rental of the sites to third parties is not permitted.

Council's decision aligns with both the City of Salmon Arm Official Community Plan, which designates that this area will be returned to parkland and the Canoe Beach Master Plan, which envisions the area as an extension of the public beach.

Please note that pursuant to the Community Charter, Council's intent to allow use and occupation of this property will be advertised in the local newspaper.

The Agreement requires that you provide the City with a copy of your comprehensive general liability insurance in the amount of \$2,000,000.00 per occurrence naming the City of Salmon Arm as an additional insured.

Prior to the execution of the Agreement for the term of November 1, 2016 to October 30, 2021, the outstanding balance on your property tax account and 2016 rental fee must be paid in full and a copy of your liability insurance forwarded to the City.

Enclosed are two (2) copies of the Agreement, please sign both copies of and return to our office. Following execution by the City, one (1) copy will be returned to you for your records.

Should you have any questions, please contact the undersigned at 250-803-4029 or by e-mail at ejackson@salmonarm.ca.

Yours truly,

. . .

a - 1 .a

> Erin Jackson Corporate Officer

N j

CITY OF SALMON ARM

Date: August 12, 2019

Moved: Councillor

Seconded: Councillor

THAT: the Engineering Services Contract for Phase 2.4 of the Ross Street Underpass Detailed Design be awarded to R.F. Binnie & Associates Ltd. for \$307,018.00 plus taxes as applicable;

AND THAT: the City's Purchasing Policy No. 7.13 be waived in procurement of the additional Engineering Services relative to Project No. ENG2019-36 to authorize the sole sourcing of same to R.F. Binnie & Associates Ltd.

Vote Record

- □ Carried Unanimously
- □ Carried
- □ Defeated
- Defeated Unanimously Opposed:
 - Harrison
 - □ Cannon
 - Eliason
 - 🛛 🛛 Flynn
 - □ Lavery
 - Lindgren
 - Wallace Richmond

CITY OF

File: 2019-36

| TO: | His Worship Mayor Harrison and Members of Council |
|--------------|---|
| FROM: | Robert Niewenhuizen, Director of Engineering and Public Works |
| PREPARED BY: | Jenn Wilson, City Engineer |
| DATE: | July 10, 2019 |
| SUBJECT: | AWARD OF ENGINEERING SERVICES (PHASE 2.4) ROSS STREET UNDERPASS DESIGN AND TENDER SERVICES |

STAFF RECOMMENDATION

- THAT: The Engineering Services Contract for Phase 2.4 of the Ross Street Underpass Detailed Design be awarded to R.F. Binnie & Associates Ltd. for \$307,018.00 plus taxes as applicable;
- AND THAT: The City's Purchasing Policy No. 7.13 be waived in procurement of the additional Engineering Services relative to Project No. ENG2019-36 to authorize the sole sourcing of same to R.F. Binnie & Associates Ltd.

BACKGROUND

City Council approved the award to RF Binnie & Associates Ltd. (Binnie) on January 28, 2019 (Resolution 0079-2019) for the detailed design Phase 2.3A (90% detailed design drawings) and 2.3B (100% detailed design and tender package). Since the award City Staff have been working with Binnie and Canadian Pacific Railway (CPR) to finalize the underpass and rail designs.

This is a very complex project and as we move forward with the varied components additional works are being realized in order to bring the designs to a tender ready state. We are also managing the project risks by putting the additional effort into the design. The due diligence being put into the detailed design may help mitigate any costly overages during the construction phase of the project.

The attached Schedule of Effort (Phase 2.4) prepared by Binnie provides a breakdown and hourly rates for these project items:

- CP Rail coordination, weekly meetings, advance Agreements
- Third Party Utility Coordination (need to finalize and capture in tender documents)
- Shoring Wall Design and supporting Geotechnical Investigation
- CP Rail Signaling and Communications Design
- Hot Box Detector Survey, Design and Field Reviews

 $\sum_{i=1}^{n}$

- Tender Documents we still need to pull all components together (will do when shoring wall design complete)
- Utility Crossing Agreement working with CP's review team to get this to the finish line
- Design/Report Updates

Please note that Phase 2.4 would be undertaken under the same Terms and Conditions that were agreed in previous Phases.

CPR has taken on the responsibly for the Hot Box Detector (HBD) set-off track extension "early works" tender and construction; however the City and our consultants are responsible for detailed design of these works. Mobilization and construction of this portion of the works is imminent. There are several other important elements to the overall design which may see additional design works being required, these include the mainline track diversion, shoring wall, geotechnical design, utility crossings, Rogers fibre line coordination, etc., these elements are all dependent on approvals from CPR and third parties.

Although we do not yet have the funding agreement in place with CPR we must keep this project moving in order to meet critical path tasks on the tender and construction schedules. The project is more or less on schedule at this point.

STAFF COMMENTS

Staff have thoroughly reviewed the proposal and above fees and recommend award of the additional design components and tender services (Phase 2.4) for the Ross Street Underpass to R.F. Binnie & Associates Ltd. in an amount of \$307,018.00 plus taxes as applicable per their proposal dated July 8, 2019.

We note that we are still projecting to complete the project within the approved project budget (\$1,400,000.00 for Engineering portion) including the above noted work and anticipated future costs through construction.

Respectfully submitted,

Robert Niewenhuizen, AScT Director of Engineering and Public Works

X:\Operations Depl\Engineering Services\5220-CAPITAL\2019\2019-36 RSU\2.0 Consultants\2.1 Engineer\HWM Report - Eng Award Phase 2.4.docx

THIS PAGE INTENTIONALLY LEFT BLANK

.

CITY OF SALMON ARM

Date: August 12, 2019

Moved: Councillor

Seconded: Councillor

THAT: the Banking Services Contract with Scotiabank be extended for the two (2) year term of January 1, 2020 to December 31, 2021.

Vote Record

- □ Carried Unanimously
- \Box Carried
- □ Defeated
- Defeated Unanimously Opposed:
 - Harrison
 - 🗆 Cannon
 - D Eliason
 - 🗆 Flynn
 - □ Lavery
 - □ Lindgren
 - Wallace Richmond

CITY OF SALMONARM

To: Mayor Harrison and Members of Council Date: July 30, 2019 From: Chelsea Van de Cappelle, Chief Financial Officer Subject: Policy No. 7.1 – Banking Services

Recommendation

That the Banking Services Contract with Scotiabank be extended for the two (2) year term of January 1, 2020 to December 31, 2021.

Background

A Request for Proposal (RFP) was undertaken in 2014 for the years 2015 to 2019. Scotiabank was the successful proponent. Policy 7.1 - Banking Services - provides for the extension of services for a further two (2) year period. Scotiabank has agreed to provide banking services to the City of Salmon Arm (City) under the same terms and conditions. It is quite an extensive process to change banking institutions given the onset of electronic banking (i.e. property tax prepayments, payroll, electronic funds transfer not to mention the replacement of cheques, deposit bags, books, etc.) and the level of commitment to programming changes by the bidding bank, consequently it is prudent to only proceed to RFP every seven (7) years.

Scotiabank has provided cooperative and responsive service in meeting the City's needs.

It is recommended that the City extend the Banking Services contract for a further two (2) year period and proceed to RFP in 2021 for the next seven (7) year term.

Chelsea Van de Cappelle, CPA

CITY OF SALMON ARM

Date: August 12, 2019

Moved: Councillor

Seconded: Councillor

THAT: the Mayor and Corporate Officer be authorized to execute the lease agreement for Hazard Beacon H2 with Telus Communications Inc. for a five (5) year term from May 1, 2020 to April 30, 2025, for \$1,750.00 plus applicable taxes, per year.

Vote Record

- □ Carried Unanimously
- □ Carried
- Defeated
- Defeated Unanimously Opposed:
 - Harrison
 - □ Cannon
 - Eliason
 - 🗆 Flynn
 - □ Lavery
 - □ Lindgren
 - □ Wallace Richmond

CITY OF SALMONARM

TO: His Worship Mayor Harrison and Council DATE: August 7, 2019 SUBJECT: Telus Communications Inc. - Hazard Beacon H2 Lease Agreement

MOTION FOR CONSIDERATION:

THAT: the Mayor and Corporate Officer be authorized to execute the lease agreement for Hazard Beacon H2 with Telus Communications Inc. for a five (5) year term from May 1, 2020 to April 30, 2025, for \$1,750.00 plus applicable taxes, per year.

In early 2017, Telus acquired Mascon Cable Systems and assumed Mascon's lease for space on the City's Airport Hazard Beacon H2, located on that part of the Northeast 1/4 of Section 9, Township 20, Range 9, West of the Sixth Meridian, Kamloops Division of Yale District (as shown on Appendices A-1 & A-2).

The agreement allows the company to attach wireless communication equipment to the beacon and operate, repair, replace and maintain the equipment as necessary. The current agreement will expire on April 30, 2020 and Telus has formally requested a renewal for an additional five (5) year term. Due to the increased cost of providing hydro to the site, the new lease rate will be increased from \$1,500.00 to \$1,750.00 (plus GST), per year.


The City has a similar five (5) year agreement with MYBC Datacom which has wireless communication equipment on Airport Hazard Beacon H3.

The agreement will be advertised pursuant to the Community Charter.

Respectfully submitted,

nehe

Erin Jackson



/3

| • | | J | Province til British Galumbia | Michaely of Poissing and Lands | Tegal Description Schedule |
|---|---|------------|----------------------------------|-----------------------------------|----------------------------|
| | Į | TENETE NIA | | 333021 | 和事件 3404015 |

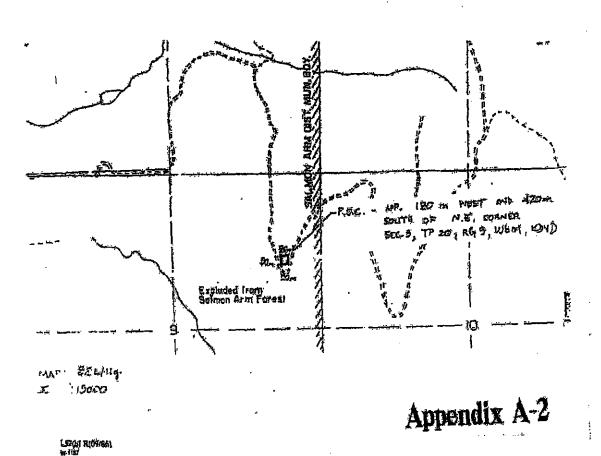
*1*4:

1.1 Level Destining

That part of the Martupast 1/4 of Sochian B. Tomoshia 20, Range 9, Mest of the Sigth Meridian, Kamiospy Division of Yale District, more particularly shown outlined to red on sketch below, and containing 0.2500 Mectares more or Tass.

H-2

1.2 Stends Plus



N T

CITY OF SALMON ARM

Date: August 12, 2019

Moved: Councillor

Seconded: Councillor

THAT: the bylaw entitled City of Salmon Arm Zoning Amendment Bylaw No. 4341 be read a final time.

[ZON-1152; Bennett, K. & S.; 1811 22 Street NE; R-1 to R-8]

Vote Record

- Carried Unanimously
- \Box Carried
- □ Defeated
- Defeated Unanimously Opposed:
 - Harrison
 - Cannon
 - Eliason
 - 🛛 🛛 Flynn
 - □ Lavery
 - Lindgren
 - □ Wallace Richmond

CITY OF

To: His Worship Mayor Harrison and Members of Council

Date: June 26, 2019

Subject:

ect: Zoning Bylaw Amendment Application No. 1152

Legal: Lot 3, Section 24, Township 20, Range 10, W6M, KDYD, Plan EPP73048 Civic: 1811 22 Street NE Owner/Applicant: Bennett, K. & S.

MOTION FOR CONSIDERATION

- THAT: a bylaw be prepared for Council's consideration, adoption of which would amend Zoning Bylaw No. 2303 by rezoning Lot 3, Section 24, Township 20, Range 10, W6M, KDYD, Plan EPP73048 from R-1 (Single Family Residential Zone) to R-8 (Residential Suite Zone);
- AND THAT: Final Reading of the Zoning Amendment Bylaw be withheld subject to Ministry of Transportation and Infrastructure approval.

STAFF RECOMMENDATION

THAT: The motion for consideration be adopted.

PROPOSAL

The subject parcel is located at 1811 22 Street NE (Appendix 1 and 2) and is currently under development. The proposal is to rezone the parcel from R-1 (Single Family Residential) to R-8 (Residential Suite) to permit the construction and use of a secondary suite within a single family dwelling.

BACKGROUND

The subject parcel is designated Medium Density Residential in the City's Official Community Plan (OCP) and zoned R-1 (Single Family Residential) in the Zoning Bylaw (Appendix 3 & 4). The subject parcel is located in the residential uptown area of the City, largely comprised of parcels containing single family dwellings and associated accessory buildings. There are presently 11 R-8 zoned parcels within the vicinity of the subject parcel.

The subject parcel is part of a four-lot subdivision approved in June 2017. The parcel is approximately 22.8 m wide by 57.7 m deep, with an area of approximately 0.133 ha. The subject parcel meets the conditions as specified to permit a secondary suite within the proposed R-8 zone. Site photos are attached as Appendix 5. The intent of the applicant is to develop a conforming secondary suite within the basement of the single family dwelling currently being built, as shown in the plans attached (Appendix 6).

Secondary Suites

Policy 8.3.25 of the OCP provides for the consideration of secondary suites in all Residential designated areas via a rezoning application, subject to compliance with the Zoning Bylaw and the BC Building Code. Based on parcel area and width, the subject property has potential to meet the conditions for the development of a secondary suite (or a detached suite), including sufficient space for an additional off-street parking stall.

76

ZON 1152

COMMENTS

Ministry of Transportation & Infrastructure

MOTI has granted preliminary approval.

Engineering Department

No engineering concerns.

Building Department

BC Building Code will apply. No concerns with proposed zoning.

Fire Department

No concerns.

Planning Department

The proposed R-8 zoning of the subject parcel is consistent with the OCP and is therefore supported by staff. The plans submitted indicate that all R-8 Zone requirements can be met, including the provision of onsite parking, and that the proposed building substantially aligns with development patterns in the area. Any development of a secondary suite would require a building permit and will be subject to meeting Zoning Bylaw and BC Building Code requirements.

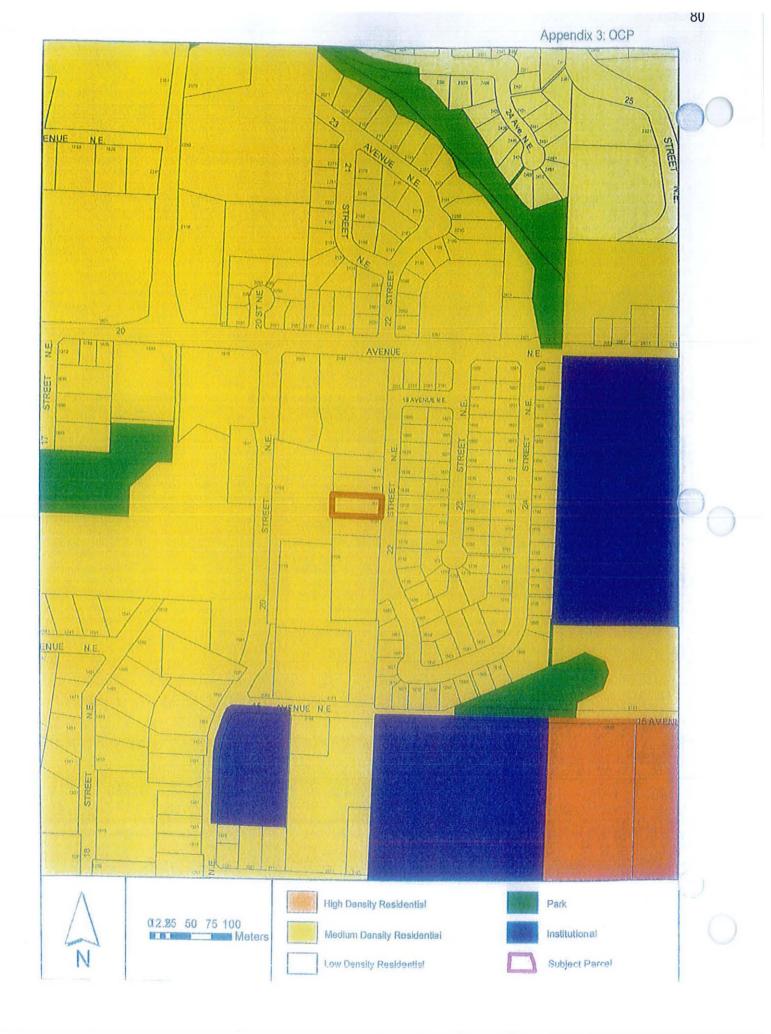
Prepared by: Chris Larson, MCP Planner, Development Services

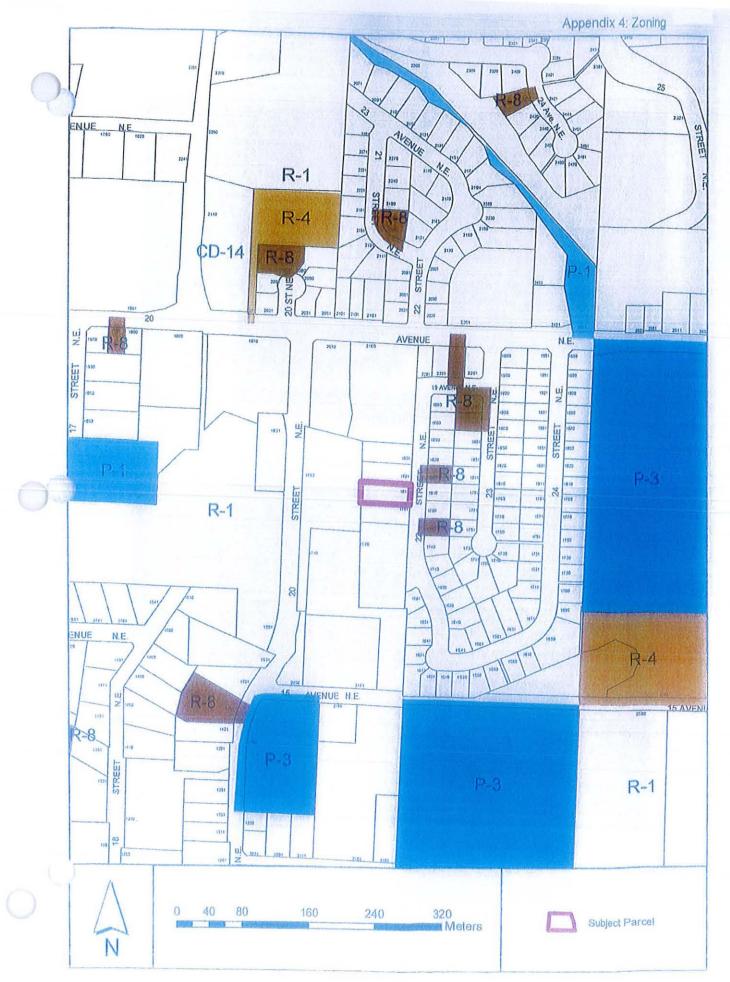
cem

Reviewed by: Keyin Pearson, MCIP, RPP Director of Development Services









Appendix 5: Site Photos

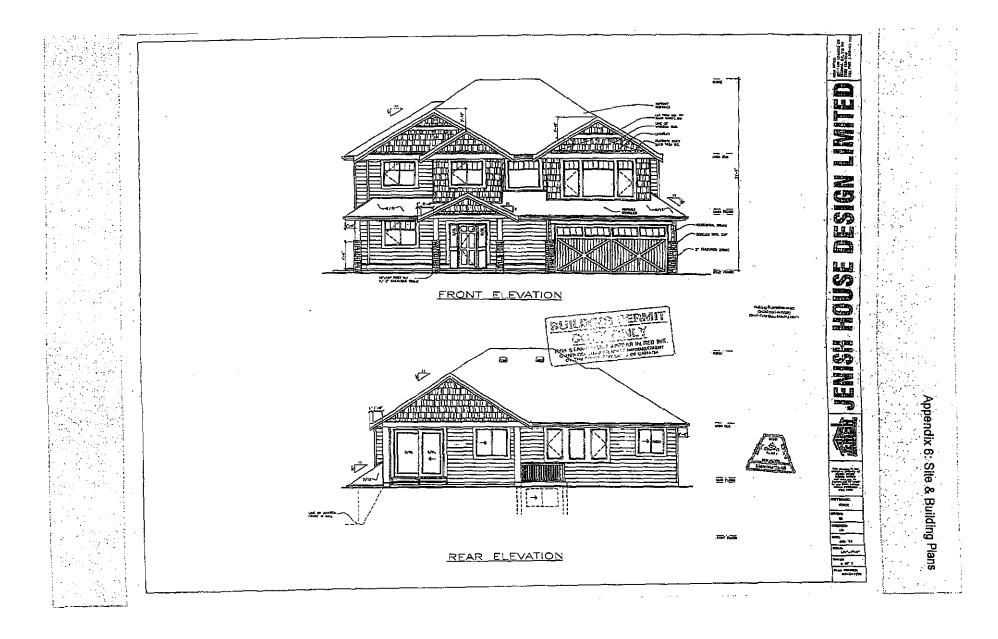


View north from 22 Street NE.



View south-west from 22 Street NE.

Oe

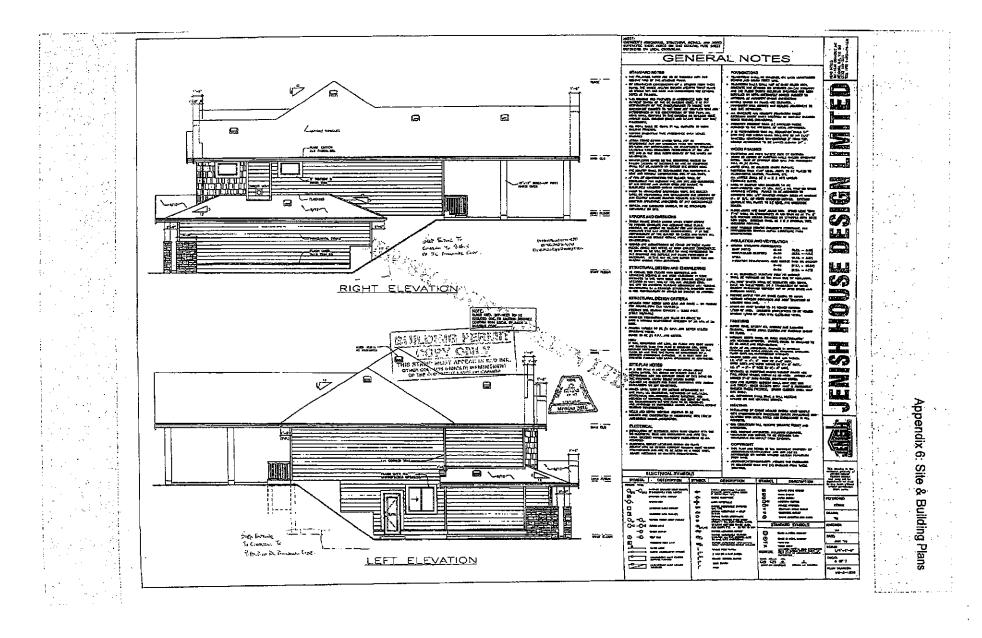


e tota talendar esta data en talendar en esta e

and the second second

1

.

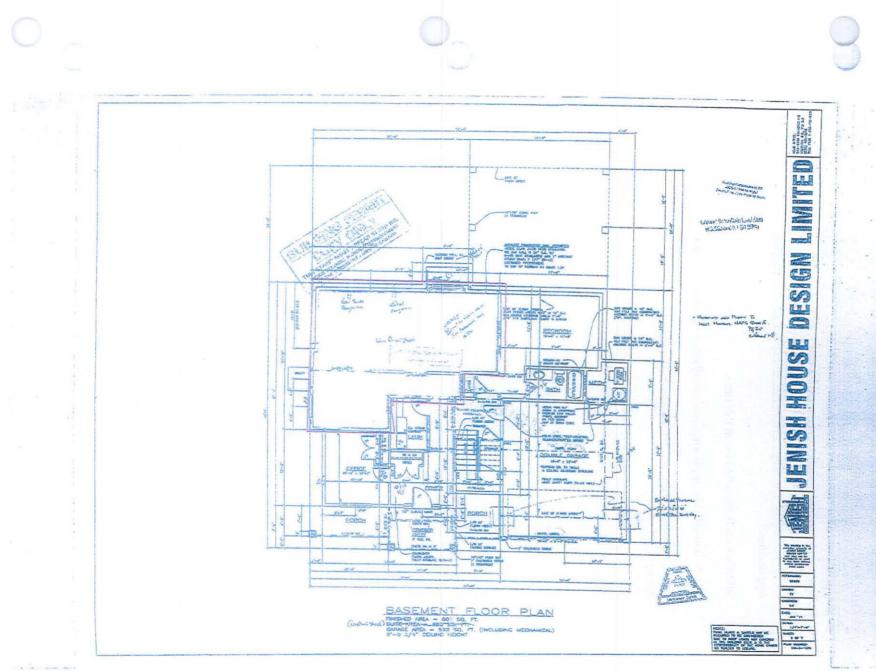


and the second state of the

and the second second second

84 84

~~~



Appendix 6: Site & Building Plans

#### 23. STATUTORY PUBLIC HEARINGS

#### 1. Zoning Amendment Application No. 1152 [Bennett, K. & S.; 1811 22 Street NE; R-1 to R-8]

The Director of Development Services explained the proposed Zoning Amendment Application.

Submissions were called for at this time.

K. & S. Bennett, the applicants, were available to answer questions from Council.

Following three calls for submissions and questions from Council, the Hearing was closed at 7:22 p.m.

#### **CITY OF SALMON ARM**

#### **BYLAW NO. 4341**

#### A bylaw to amend "District of Salmon Arm Zoning Bylaw No. 2303"

WHEREAS notice of a Public Hearing to be held by the Council of the City of Salmon Arm in the Council Chambers at City Hall, 500 – 2 Avenue NE, Salmon Arm, British Columbia, on July 22, 2019 at the hour of 7:00 p.m. was published in the July 10 and July 17, 2019 issues of the Salmon Arm Observer;

AND WHEREAS the said Public Hearing was duly held at the time and place above mentioned;

NOW THEREFORE the Council of the City of Salmon Arm in open meeting assembled enacts as follows:

1. "District of Salmon Arm Zoning Bylaw No. 2303" is hereby amended as follows:

Rezone Lot 3, Section 24, Township 20, Range 10, W6M, KDYD, Plan EPP73048, from R-1 (Single Family Residential Zone) to R-8 (Residential Suite Zone), attached as Schedule "A".

#### 2. SEVERABILITY

1.14

If any part, section, sub-section, clause of this bylaw for any reason is held to be invalid by the decisions of a Court of competent jurisdiction, the invalid portion shall be severed and the decisions that it is invalid shall not affect the validity of the remaining portions of this bylaw.

#### 3. ENACTMENT

Any enactment referred to herein is a reference to an enactment of British Columbia and regulations thereto as amended, revised, consolidated or replaced from time to time.

#### 4. EFFECTIVE DATE

This bylaw shall come into full force and effect upon adoption of same.

City of Salmon Arm Zoning Amendment Bylaw No. 4341

5. CITATION

This bylaw may be cited as "City of Salmon Arm Zoning Amendment Bylaw No. 4341"

| READ A FIRST TIME THIS                                | 8th              | DAYOF            | July             | 2019        |
|-------------------------------------------------------|------------------|------------------|------------------|-------------|
| READ A SECOND TIME THIS                               | 8th              | DAYOF            | July             | 2019        |
| READ A THIRD TIME THIS                                | 22nd             | DAYOF            | July             | 2019        |
| APPROVED PURSUANT TO SECT<br>ON THE 25 <sup>4</sup> / | ION 52 (3) (a) C | DAY OF           | SPORTATION       | ACT<br>2019 |
| · ·                                                   |                  | Shigh            | N-               |             |
|                                                       | For Mi           | nister of Transp | portation & Infr | astructure  |

ADOPTED BY COUNCIL THIS

DAYOF

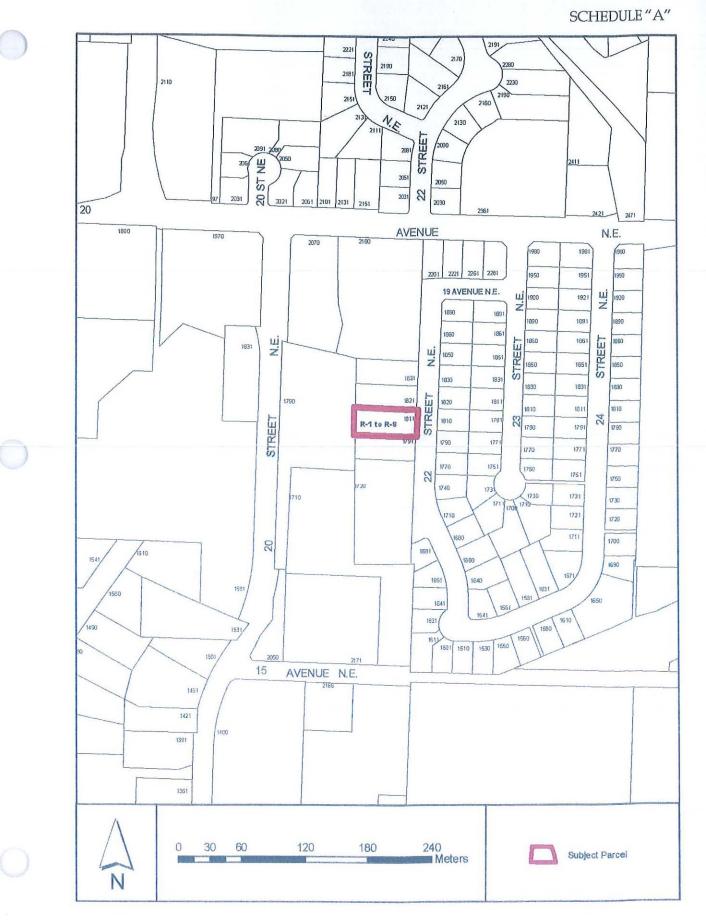
2019

.

MAYOR

CORPORATE OFFICER

City of Salmon Arm Zoning Amendment Bylaw No. 4341



THIS PAGE INTENTIONALLY LEFT BLANK

## INFORMATIONAL CORRESPONDENCE - AUGUST 12, 2019

| 1.  | Building Department – Building Statistics – July 2019                                    | Ν |
|-----|------------------------------------------------------------------------------------------|---|
| 2.  | Building Department - Building Permits - Yearly Statistics                               | Ν |
| 3.  | A. Reid - email dated July 13, 2019 - New panhandling bylaw                              | Ν |
| 4.  | A. Priefer – email dated July 14, 2019 – Bag ban                                         | Ν |
| 5.  | S. Campolin – email dated July 14, 2019 – Panhandling fines                              | Ν |
| 6.  | D. Gregory – email dated July 17, 2019 – Salmon Arm approved \$50 fine for people        | Ν |
|     | sitting on sidewalks asking for money                                                    |   |
| 7.  | A. Arcand - letter dated July 18, 2019 - Intersection at 3rd Street South West and 5th   | Α |
|     | Avenue South West                                                                        |   |
| 8.  | P. Martin - email dated July 18, 2019 - Sidewalk fines                                   | Ν |
| 9.  | M. and R. Moerike - letter dated July 26, 2019 - Letter of October 31, 2018              | Ν |
| 10. | J. Funfer – email dated July 29, 2019 – Paper                                            | А |
| 11. | A. Kirkpatrick - email dated July 29, 2019 - Accessibility not                           | А |
| 12. | K. Spalding – email from August 5, 2019 – Canoe cottages                                 | Ν |
| 13. | P. McIntyre-Paul, Secretariat for the Sicamous-to-Armstrong Rail Trail Governance        | Ν |
|     | Advisory Committee and Technical Operational Committee c/o The Shuswap Trail             |   |
|     | Alliance – media release dated July 26, 2019 – Governance partners move planning and     |   |
|     | technical consultation forward for Sicamous-to-Armstrong Rail Trail                      |   |
| 14. | G. Arsenault, Green Emerald Construction Inc email dated August 1, 2019 -                | А |
|     | Regarding Utility Billing date after issuance of building permit (Policy 7.22)           |   |
| 15. | A. Singh, UBCM President - letter dated July 22, 2019 - Gas Tax Agreement                | Ν |
|     | Community Works Fund Payment                                                             |   |
| 16. | Dr. Sue Pollock, Dr. Karin Goodison, Dr. Silvina Mema, and Dr. Kamran                    | Ν |
|     | Golmohammadi, Medical Health Officer, Interior Health letter dated July 25, 2019 -       |   |
|     | Heat and Smoke Community Planning                                                        |   |
| 17. | G. Mandziuk, President and Chief Executive Officer, Thompson Okanagan Tourism            | Α |
|     | Association - letter dated July 16, 2019 - "Drive for Sustainability"                    |   |
| 18. | R. Fraser, Mayor, District of Taylor to the Honourable Rob Fleming, Minister of          | Ν |
|     | Education - letter dated July 15, 2019 - Provincial Support for Libraries                |   |
| 19. | L. Ackerman, Mayor, City of Fort St. John to the Honourable Rob Fleming, Minister of     | Ν |
|     | Education – letter dated July 15, 2019 – Provincial Support for Libraries                |   |
| 20. | M. O'Halloran, Deputy Corporate Officer, Municipality of North Cowichan - letter         | Ν |
|     | dated July 15, 2019 – UBCM Resolution – Regional Management of Forestry                  |   |
| 21. | B. Beamish, Mayor, Town of Gibsons to the Honourable Rob Fleming, Minister of            | Ν |
|     | Education - letter dated July 16, 2019 - Provincial Support for Libraries                |   |
| 22. | L. Michetti, Mayor, Corporation of the Village of Pouce Coupe to the Honourable Rob      | Ν |
|     | Fleming, Minister of Education - letter dated July 19, 2019 - Provincial Support for     |   |
|     | Libraries                                                                                |   |
| 23. | L. Hall, Mayor, City of Prince George to the Honourable Rob Fleming, Minister of         | Ν |
|     | Education - letter dated July 23, 2019 - Provincial Support for Libraries                |   |
| 24. | D. McKerracher, Mayor, District of Elkford to the Honourable Rob Fleming, Minister of    | Ν |
|     | Education - letter dated July 24, 2019 - Provincial Support for Libraries                |   |
| 25. | B. Dingwall, Mayor, City of Pitt Meadows - letter dated July 24, 2019 - District of West | Ν |
|     | Vancouver Council Resolution regarding "Confirming Municipal Jurisdiction to             |   |
|     | Regulate Single-Use Items"                                                               |   |
|     |                                                                                          |   |

| N = No Action Required | S = Staff has Responded |
|------------------------|-------------------------|
| A = Action Requested   | R = Response Required   |

- 26. B. Dingwall, Mayor, City of Pitt Meadows to the Honourable Rob Fleming, Minister of N Education- letter dated August 2, 2019 - City of Victoria's resolution requesting provincial support for libraries
- 27. British Columbia Utilities Commission letter dated August 1, 2019 British Columbia N Utilities Commission – An Inquiry into the Regulation of Municipal Energy Utilities – Regulatory Timetable Establishment

-----

S = Staff has Responded R = Response Required ÷

### CITY OF SALMON ARM

Date: August 12, 2019

## Presentation 4:00 p.m. (approximately)

NAME: Staff Sergeant West, Salmon Arm RCMP Detachment

TOPIC: Quarterly Policing Report - April - June 2019

#### Vote Record

- □ Carried Unanimously
- □ Carried
- □ Defeated
- Defeated Unanimously Opposed:
  - □ Harrison
  - □ Cannon
  - 🗆 🛛 Eliason
  - 🗆 Flynn
  - □ Lavery
  - Lindgren
  - Wallace Richmond

Royal Canadian Mounted Police

Gendarmerie royale du Canada

NCO i/c Salmon Arm Detachment 1980 11<sup>th</sup> Ave NE, Salmon Arm, BC. V1E 2V5

Mayor and Council City of Salmon Arm

Security Classification/Designation Classification/désignation sécuritaire

Your File - Votre référence

Our File - Notre référence 195-7

Date

August 8, 2019

RE: Salmon Arm RCMP Detachment Quarterly Policing Report – April through June 30, 2019

Dear Mayor and Council,

I provide you this report on our detachment's efforts in policing the Salmon Arm and greater area. The report covers the period of April through June of 2019.

#### **Detachment News**

Our Detachment has had one of our veteran members transfer to New Brunswick. Constable Dan Booker and his family are in the midst of a cross Canada journey. He had been stationed in Salmon arm since 2008 straight from the Depot Training Academy. We all wish him well. We will have a member arriving at our detachment in September to fill one of our two vacant positions.

Our Municipal and Public Service staffing is up to full complement with the filling of our final municipal vacancy in to the Detachment in mid June.

Administratively our office has three major projects slated for the upcoming fall. The province and our information section requires a file audit and retention of all files pertaining to First Nations persons, purging of historical PRIME files, and the migration of remaining files under our previous information management program (PIRS) to our current information management system (PRIME). All three audits and migrations are tasks that will be labor intensive and time consuming.

In order to facilitate these projects internally we are seeking the availability of a Public Service Employee on a short term contract. At this time it appears that wages would be covered under our existing budget but the CFO will be engaged.



RCMP GRC 2823 (2002-11) WPT

Have I og/de 3

In the City of Salmon Arm our calls for service overall were down just slightly over the same period last year. When we look at specific statistics it appears that property crime and violent criminal code offences were up over last year and motor vehicle collisions were down. I will remind council that our statistic's reporting had changed which would skew these statistics. The reporting of collisions is down but the threshold for reporting is now \$10,000 so we are opening less files. Based on the drastic number change in this specific statistic I believe that collision reports did decline.

Our officers were active in traffic law enforcement in this period. Our officers:

- · Wrote 308 traffic tickets and warnings in the quarter.
- 36 high risk driving charges were laid.
- · Conducted 9 traffic enforcement blitz's.

We did unfortunately have one fatal collision in the rural area which we serve which is being investigated by our Regional Highway Patrol.

Investigative highlights from the past quarter:

- 30 Downtown Foot Patrols.
- 22 Curfew checks of priority offenders.
- Investigation of a Homicide in the City of Salmon Arm.

As you are all aware we did have a homicide in Salmon Arm in April. Our member have been working diligently on that investigation in consultation with Provincial Crown Council. The person believed responsible for that horrible act is in custody and has remained in custody since the incident. Our General Investigation Section has sent Provincial Crown Council a number of disclosure packages and the investigation and prosecution is on track with a number of charges being laid as a result.

Additionally, our local Police Based Victim Services has been and continues to be engaged with the congregation and family involved in this horrible incident. They are helping all directly involved that were negatively impacted by this incident. On the Police Based Victim Services topic they dealt with 156 new clients in this quarter of which 108 were referred by police and the balance was referred from other sources. The City's valuable support of the Safe Society and Police Based Victim Services is appreciated and contributes to the success of this program in providing support to the victims of crime in our area.

The community session that was held after this event which was supported by The City of Salmon Arm at the SASCU Recreation Center was well received and did help in connecting some people with help. Some of these people were citizens that were not directly involved but were traumatized due to this occurring in our community.

Canadä

RCMP GRC 2823 (2002-11) WPT

1100yE 2 00/8E 3

I have attached a copy of our statistics for your review locally as well.

Yours in Service,

Scott West, S/Sgt. NCO i/c Salmon Arm RCMP Detachment

Canadä

RCMP GRC 2823 (2002-11) WPT



## SALMON ARM RCMP MAYOR'S REPORT QUARTER 2, 2019

City of Salmon Arm 500 2nd Ave N.E. Salmon Arm, BC V1E 4 N2 1980 11th Ave N.E. Salmon Arm, BC V1E 2V5 Telephone (250) 832-6044 Fax (250) 832-6842

August 6, 2019

Salmon Arm Detachment

Dear Mayor Alan Harrison,

#### RE: Quarterly Crime Statistics - April / May / June

|                                     | CITY<br>Q2 2018 | CITY<br>Q2 2019 | RURAL<br>Q2 2018 | RURAL<br>Q2 2019 |  |
|-------------------------------------|-----------------|-----------------|------------------|------------------|--|
| Homicide / Attempted Homicide       | 0               | 1               | 0                | 0                |  |
| Assaults                            | 9               | 15              | 8                | 2                |  |
| Sexual Offences                     | 5               | 7               | 0                | 5                |  |
| Robbery                             | 1               | 1               | 0                | 0                |  |
| Auto Theft                          | 9               | 15              | 4                | 6                |  |
| Break and Enters                    | 15              | 22              | 5                | 5                |  |
| Theft From Motor Vehicle            | 20              | 34              | 8                | 3                |  |
| Drug Investigations                 | 12              | 12              | 5                | 1                |  |
| Motor Vehicle Collisions            | 48              | 26              | 21               | 15               |  |
| Motor Vehicle Collisions W Fatality | 0               | 0               | 0                | 1                |  |
| Impaired Driving - CC               | 8               | 11              | 6                | 7                |  |
| Impaired Driving - MVA (IRPs)       | 11              | 3               | 0                | 3                |  |
| TOTAL PERSONS/VIOLENT CC            | 36              | 74              | 19               | 25               |  |
| TOTAL PROPERTY CC                   | 102             | 233             | 42               | 55               |  |
| TOTAL OTHER CC                      | 67              | 85              | 15               | 11               |  |
| TOTAL CRIMINAL CODE (CC)            | 205             | 392             | 76               | 91               |  |

| 119 20 10 10 10 10 10 10 10 10 10 10 10 10 10 | Constant of the second second | CONTRACTOR STORE          | a set of the |  |
|-----------------------------------------------|-------------------------------|---------------------------|-----------------------------------------------------------------------------------------------------------------|--|
| ITOT                                          |                               |                           | VICE                                                                                                            |  |
|                                               | AL CALL                       | FOR SER                   | VILL                                                                                                            |  |
| and the second second                         | and the second                | CONTRACTOR AND ADDRESS OF | and the second second                                                                                           |  |

1304 586

373

| COMMUNITY                          | СІТҮ Q2<br>2018 | CITY Q2<br>2019 | RURAL Q2<br>2018 | RURAL Q2<br>2019 |
|------------------------------------|-----------------|-----------------|------------------|------------------|
| Files with youth negative contacts | 8               | 10              | 2                | 4                |
| Mental Health Related Calls        | 101             | 97              | 19               | 19               |
| Files involving Alcohol / Drugs    | 248             | 176             | 82               | 42               |
| Domestic Violence                  | 36              | 35              | 16               | 18               |

1359

Should you have any questions or concerns, or should you wish to discuss these statistics, please do not hesitate to contact me at 250-832-6044. Yours truly,

Scott West, S/Sgt., NCO I/C Salmon Arm RCMP Detachment THIS PAGE INTENTIONALLY LEFT BLANK

}

ţ

## CITY OF SALMON ARM

Date: August 12, 2019

## Presentation 4:15 p.m. (approximately)

NAME: Lindsay Wong, Manager, Downtown Salmon Arm

TOPIC: Business Improvement Area Bylaw

. ... ......

#### Vote Record

- Carried Unanimously
- Carried
- Defeated
- Defeated Unanimously Opposed:
  - Harrison
  - □ Cannon
  - Eliason
  - 🗆 Flynn
  - □ Lavery
    - □ Lindgren
    - Wallace Richmond

# SALMONARM

Our vision is to create a vibrant destination where *commerce* thrives, and *community* pride and *collaborations* are valued.











COMMUNITY











## Education



## Beautification







### **Transportation and Parking**



## COMMERCE

## **Social Media**





### Marketing



## Social Issues & Safety



## **Downtown***cares*



## COLLABORATION



Multicultural Festival

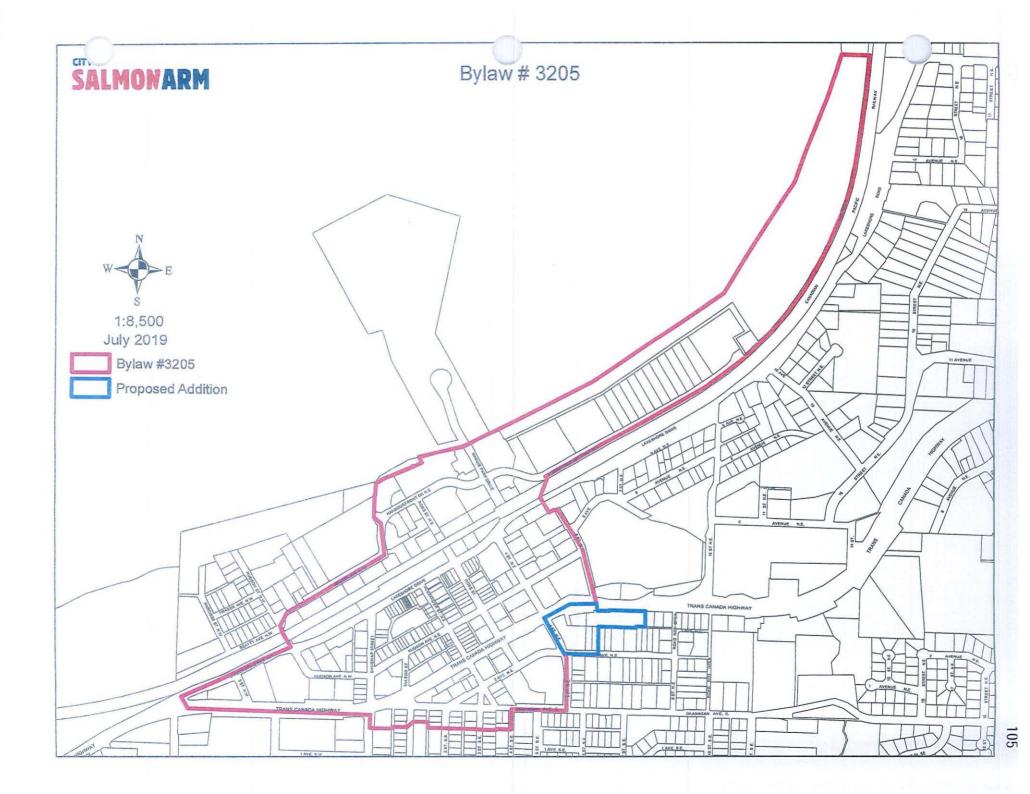
JUNE 27th



# SALMONARM

## 2020 - 2027

- Build upon current successes
- Continue advocacy for our downtown businesses
- Promote sustainable growth and thoughtful development in the downtown core



| owntown Salmon Arm Bylaw Budget                                             |                   |        |                                         |                       |                    |              |              |
|-----------------------------------------------------------------------------|-------------------|--------|-----------------------------------------|-----------------------|--------------------|--------------|--------------|
| ar and annon sum after analysis                                             | 2020              | 2021   | 2022                                    | 2023                  | 2024               | 2025         | 2026         |
|                                                                             |                   |        | 101500                                  |                       | 220201             | 229009       | 238170       |
| Levy Revenue                                                                | 188230            | 195759 | 203589                                  | 211733                | 420201             | 229009       | 6304/0       |
| r Income - Grants                                                           |                   |        |                                         |                       |                    |              |              |
| er Income-Sponsors                                                          |                   |        |                                         |                       |                    |              |              |
| et Cleaning Contract                                                        |                   |        |                                         |                       |                    |              |              |
| CE ADMINISTRATION                                                           |                   |        |                                         |                       |                    |              |              |
| ounting & Legal                                                             | 1800              | 1854   | 1909                                    | 1966                  | 2025               | 2085         | 2148         |
| okkeeping                                                                   | 2200              | 2310   | 2310                                    | 2425                  | 2425               | 2546         | 2546         |
| urance                                                                      | 2000              | 2040   | 2080                                    | 2122                  | 2164               | 2207         | 2251         |
| emberships                                                                  | 800               | 800    | 800                                     | 840                   | 840                | 840          | 382          |
| mmunications                                                                | 3840              | 3840   | 3916                                    | 3916                  | 3994               | 3994         | 4074         |
| ebsite                                                                      | 5000              | 1575   | 1575                                    | 1653                  | 1653               | 1735         | 1735         |
| ice Maintenance                                                             | 1200              | 1260   | 1260                                    | 1323                  | 1323               | 1389         | 1389         |
| fice Supplies & Expenses                                                    | 3500              | 3500   | 3850                                    | 3850                  | 4235               | 4235         | 4235         |
| wuter upgrades                                                              | 1000              |        |                                         | 1200                  |                    |              | 1000         |
| /ards & Gifts                                                               | 700               | 735    | 735                                     | 735                   | 771                | 771          | 771          |
| ofessional Development                                                      | 3000              | 3000   | 3000                                    | 3300                  | 3300               | 3300         | 3300         |
| conference, wortshops                                                       |                   | 6147   |                                         |                       |                    |              |              |
| nt                                                                          | 14000             | 14560  | 14560                                   | 14560                 | 15142              | 15747        | 16376        |
| onsorships                                                                  | 700               | 700    | 770                                     | 770                   | 770                | 847          | 847          |
| ages & Benefits                                                             | 96000             | 97920  | 99878                                   | 101875                | 103913             | 105991       | 108111       |
| per et etterner                                                             | 135740            | 134094 | 136643                                  | 140535                | 142555             | 145687       | 149665       |
|                                                                             |                   |        |                                         |                       |                    |              |              |
| OJECT EXPENSES                                                              |                   |        |                                         |                       |                    |              |              |
| 51/1                                                                        | 700               | 757    | 757                                     | 757                   | 794                | 836          | 833          |
| arketing & Advertising<br>lining guide, threater, print, radio ads, signage | 9000              | 9900   | 9900                                    | 10890                 | 11979              | 11979        | 11979        |
| AUTIFICATION<br>banners<br>wayfinding signage                               | 3000              | 3000   | 4830                                    | 1830<br>4550          | 1830<br>4550       | 2830<br>3050 | 5830<br>1150 |
| Lighting - Hydro Chargeback Fee                                             |                   |        | 2000                                    | 4550                  | 4330               | 3030         | 1150         |
| Christmas decorations                                                       | 10400             | 11753  | 5100                                    | 5100                  | 15641              | 16105        | 16105        |
| grad flower bed                                                             | 600               | 630    | 630                                     | 630                   | 661                | 661          | 661          |
| graffiti removal                                                            | 300               | 300    | 330                                     | 330                   | 330                | 363          | 363          |
| streetscape/sidewalks                                                       | 1000              | 1000   | 1000                                    | 4000                  | 1100               | 1100         | 2710         |
| street cleaning contract SACL /low                                          | throught from CSA |        |                                         |                       |                    | and a        |              |
| EMBERSHIP ENGAGEMENT                                                        | 1700              | 1785   | 1874                                    | 1957                  | 2066               | 2169         | 2273         |
| vsletver, open house,                                                       |                   |        |                                         |                       |                    |              |              |
| tinuing education                                                           |                   |        | 12.20                                   |                       | 10000              |              |              |
| wintown Dollars                                                             | 1590              | 1590   | 2473                                    | 2547                  | 2623               | 2702         | 2783         |
|                                                                             | 28790             | 32215  | 26394                                   | 32601                 | 41574              | 41795        | 44687        |
| ENTS                                                                        |                   |        |                                         |                       |                    |              |              |
| plefest                                                                     | 1000              | 1100   | 1210                                    | 1210                  | 1464               | 1610         | 1776         |
| owntown Live                                                                | 3500              | 4400   | 7400                                    | 4840                  | 4840               | 6324         | 5324         |
| lloween Treat Trail                                                         | 750               | 750    | 787                                     | 787                   | 826                | 826          | 826          |
| ristmas                                                                     | 13000             | 15750  | 16537                                   | 17364                 | 17364              | 17364        | 18232        |
| itdoor Movie                                                                | 250               | 250    | 250                                     | 262                   | 262                | 275          | 275          |
| ty Street Fest                                                              | 400               | 400    | 440                                     | 440                   | 440                | 882          | 484          |
| Iticultural Day                                                             | 300               | 800    | 840                                     | 840                   | 840                | 882          | 882          |
| rmers Market                                                                | 1500              | 1500   | 2500                                    | 3500                  | 1650               | 1917         | 1815         |
| mmunity Clean-Up                                                            | 500               | 500    | 550                                     | 550                   | 605                | 665          | 665          |
| exander Street Closure                                                      | 2000              | 4000   | 3400                                    | 3400                  | 5400               | 4000         | 8700         |
| nage, barricades, beautification                                            | - Therefore an    |        | 2.4.010                                 | and the second second | ALC: NOT THE OWNER | No.          | 71-11        |
| ding events and special programming                                         |                   |        |                                         |                       |                    |              |              |
| ther Projects                                                               |                   |        | 4638                                    | 5404                  | 2381               | 6782         | 4839         |
| in transportation, wharf, breezeway                                         |                   |        | 2 1 1 1 1 1 1 1 1 1 1 1 1 1 1 1 1 1 1 1 | -2111-211             |                    | -1.000       |              |
|                                                                             |                   |        |                                         |                       | South the          | 100          |              |
|                                                                             | 23700             | 29450  | 38552                                   | 38597                 | 36072              | 41527        | 43616        |
|                                                                             |                   |        |                                         |                       |                    |              |              |

Item 16.1

#### CITY OF SALMON ARM

#### Date: August 12, 2019

Notice of Motion - Councillor Lindgren - Climate Action Strategy [To be brought forward for consideration at the August 26, 2019 Regular Council Meeting]

WHEREAS the British Columbia government declared a provincial state of emergency in 2018 over record-setting wildfires;

AND WHEREAS the Legislature of British Columbia and the House of Commons of Canada have acknowledged the growing crisis of climate breakdown by holding emergency debates following the release of the Intergovernmental Panel of Climate Change (IPCC) report;

AND WHEREAS Local governments worldwide are taking action to avoid the worst impacts of climate change and calling on senior levels of government for an urgent, emergency response;

AND WHEREAS the effects of Climate Change are already prevalent in the City of Salmon Arm;

AND WHEREAS the City of Salmon Arm has taken many important steps already, including:

- Implementation of curbside recycling and food waste programs;
- Geothermal heating and cooling at City Hall;
- Climate Leader, BC Climate Action Community 2016;
- Salmon Arm Landfill gas capture project (in conjunction with CSRD);
- Solar Feasibility Study;
- Purchase of hybrid vehicles for City fleet;
- Installation of LED and energy efficient boilers;
- Upgrades to Recreation Centre HVAC System (heating, ventilation and air conditioning);
- Installation of LED lighting at some key locations; and
- Adoption of a Pesticide Bylaw;

- Carried Unanimously
- □ Carried
- □ Defeated
- Defeated Unanimously
  - Opposed:
- Harrison
- Cannon
- 🗅 Eliason
- 🗆 Flynn
- Lavery
- 🛛 Lindgren
- Wallace Richmond

#### CITY OF SALMON ARM

#### Date: August 12, 2019

THEREFORE BE IT RESOLVED THAT Council direct staff to engage the Community Energy Association to prepare a Climate Action Plan for the City of Salmon;

AND THAT the Climate Action Plan Report be funded in the amount of \$15,000.00 from the Climate Action Reserve (approximate balance \$146,000.00 at December 2019);

AND THAT the City recognize this is a Strategic Priority to be considered in decision making and investment moving forward;

AND FURTHER THAT Council recognize the urgent need for a Climate Action Plan and corresponding action for the City of Salmon.

- □ Carried Unanimously
- □ Carried
- Defeated
- Defeated Unanimously Opposed:
  - Harrison
  - □ Cannon
  - 🗆 Eliason
  - 🗆 Flynn
  - □ Lavery
    - □ Lindgren
    - U Wallace Richmond

## Funding sources for Climate Action Initiatives

#### Mitigation

#### BC Government -

- Funding: climate action revenue incentive program (CARIP) reports. (CHECK!) <u>https://www2.gov.bc.ca/gov/content/governments/local-governments/grants-</u> <u>transfers/climate-action-revenue-incentive-program-carip</u>
- BC Government Climate Action Toolkit see links on https://www.toolkit.bc.ca/funding-local-government-climate-action-initiatives

#### **Federation of Canadian Municipalities**

- <u>Partners for Climate Protection</u> no funding available by helps to monitor and build a framework towards emission reduction may be redundant, as already signed up for CARIP.
- <u>Transition 2050</u> funding for training and support to reduce GHG emissions.
  - <u>List of Partners</u> examples of ones that have already partnered with BC municipalities: City Green Solutions, CUSP, West Kootenay EcoSociety

#### Adaptation

#### BC Government -- Local Government Climate Action

- Matrix to identify strategies that are appropriate for your specific community
  - Broad overview of areas for initial scoping: hydrology and water resources; agriculture; biodiversity; forests, forest industry, parks and urban trees; tourism and recreation; energy; transportation; infrastructure; eoastal resources and ecosystems; aquatic ecosystems and fisheries; business; health; emergency response. Pg14-17
  - <u>https://www.wcel.org/sites/default/files/publications/WCEL\_climate\_change\_FINAL.pdf</u>

#### Pacific Climate Impacts Consortium - Plan2Adapt

- No funding available; however, helps identify what will be a real need in the region under future climate models.
  - Chose which predictor period you wish to look at under the Columbia/Shuswap Regional District
  - Can see real impacts from a changing climate look at impact tab in tool

#### Union of BC Municipalities (UBCM)

• Funding for Strategic Wildfire Prevention (check!)

- <u>Community Emergency Preparedness Fund</u> (to be assessed?) this helps build up capacity in the community for emergency response to events caused by climate change. Some examples below:
  - Funding for structural flood mitigation (Oct 25, 2019)
  - Flood risk assessment, flood mapping and flood mitigation planning (Jan 24, 2020)
  - Emergency support services (Feb 14, 2020)
  - Emergency operation centre and training (Mar 13, 2020)
- <u>Community Resiliency Investment.</u> Related to FireSmart funding and supports (Oct 18 2019)

#### Federation of Canadian Municipalities (FCM)

- Municipalities for Climate innovation program.
  - This is a useful page to link up with partners/ collaborators for adaptation
  - o Government of Canada funds this through grants- \$2.4 million
  - <u>List of Partners</u> examples of ones that have already partnered with BC municipalities -Fraser Basin Council, ICLEI Canada, Selkirk College, Smart Prosperity Institute, <u>WaterCanada</u>
- <u>Climate and Asset Management Network</u>
  - Look at asset management under climate change lens then undertake project reflective of new framework.
- <u>Green Municipal Fund</u> this can fall under mitigation or adaptation depending on the project. **federal funds** fall into 4 broad categories:
  - o Sustainable Affordable Housing Innovation Fund
  - o Community EcoEfficiency Acceleration Fund
  - o LC3-FCM Collaboration on Community Climate Action
  - Municipal Asset Management Capacity Fund

Other areas to explore for funding opportunities in the FCM are <u>Infrastructure</u>, and <u>Public</u> <u>Transit</u>.

#### Universities and School with partnership opportunities

- The Pacific Institute for Climate Solutions <u>PICS</u>
- Funding opportunities for up to \$250 000/ year in collaboration with UBC, SFU, or UNBC. Letter of intent must come from a faculty member from one of those schools
  - some funding must go to a graduate student/post-doc.
- The Intact Centre on Climate Adaptation ICCA
- Training and guides through the University of Waterloo for
  - Home Flood protection program
  - Infrastructure adaptation program
  - Corporate-specific adaptation program.
- SFU's ACT group, the Adaptation to Climate Change Team, a policy planning initiative which is part of the Faculty of Science. The City of Vernon' climate leadership group has received non-financial support from this, with links to the Real Estate Foundation funding. <u>https://act-adapt.org/about-sfu-new/</u>

#### **Government of Canada**

Disaster Mitigation and Adaptation Fund

- \$2 billion fund for large scale infrastructure projects.
  - Minimal eligibility expenditure must have projects >\$20 million. Will share up to 40% of costs.

#### Adaptation and / or Mitigation?

#### Foundations

<u>Real Estate Foundation of BC</u> "REFBC grants support projects that address current land use challenges and help communities to plan for the future." See

https://www.refbc.com/sites/default/files/Info-GeneralGrants.pdf Local governments are eligible; the Foundation funds up to 50% of the cash costs of a project. Partnerships and collaborations are encouraged.

#### Hewlett Foundation

https://hewlett.org/qa-with-anand-gopal-tackling-climate-change-through-transportationsolutions/

A focus on vehicle electrification:

"We have found that real, scalable climate successes have been difficult to achieve through urban planning and public transportation alone, so over the next five years, our strategy will favor vehicle electrification over planning approaches at the city level."

#### **Ivey Foundation**

All proposals must be submitted from a registered Canadian charitable organization. Partnerships with a local charitable organization will be essential. The primary focus for the Foundation's resources is the **Economy and Environment Program.** http://www.ivey.org/program/

Canadian Environmental Grantmakers Network See http://www.cegn.org/about/members/ THIS PAGE INTENTIONALLY LEFT BLANK

)

ì

#### **CITY OF SALMON ARM**

#### Date: August 12, 2019

#### Notice of Motion - Councillor Lavery - FireSmart Curbside Chipping Program

[To be brought forward for consideration at the Monday, August 26, 2019 Regular Council Meeting]

WHEREAS Salmon Arm is adopting a FireSmart approach to better protect our community from wildfires;

AND WHEREAS property owners are encouraged to take individual FireSmart actions to clear vegetation surrounding their own homes with the recognition that such preventative actions can make a big difference;

THEREFORE BE IT RESOLVED THAT staff prepare costs and funding options for a bi-annual 2020 curbside chipping program for consideration during the upcoming budget process.

- Carried Unanimously
- □ Carried
- □ Defeated
- Defeated Unanimously Opposed:
  - □ Harrison
  - Cannon
  - 🛛 🛛 Eliason
  - 🗆 Flynn
  - 🛛 Lavery
    - Lindgren
    - Wallace Richmond

THIS PAGE INTENTIONALLY LEFT BLANK

-----

#### CITY OF SALMON ARM

#### Date: August 12, 2019

#### Notice of Motion - Councillor Lavery – Active Transportation Plan: Let's Move Salmon Arm

[To be brought forward for consideration at the October 21, 2019 Special Council Budget Meeting]

WHEREAS there are increasing opportunities and demands for Active Transportation for health, recreational, commuting and environmental reasons;

AND WHEREAS the City relies on the existing but dated Greenway Strategy as a key planning document for improving Active Transportation;

AND WHEREAS an updated comprehensive Active Transportation Plan is the best way for the community to renew a vision along with policies and actions to guide the development of safe, attractive and convenient active transportation options for people of all ages and abilities over the next 20 years:

THEREFORE BE IT RESOLVED THAT twenty thousand dollars (\$20,000.00) be allocated annually over the next 3 years to reserve, starting with the 2020 budget, to leverage potential Active Transportation funding opportunities from higher levels of government and for funding Active Transportation as part of the upcoming OCP review.

- Carried Unanimously
- $\Box$  Carried
- Defeated
- Defeated Unanimously Opposed:
  - Harrison
  - Cannon
  - Eliason
  - 🗆 Flynn
  - □ Lavery
  - 🗆 Lindgren
  - □ Wallace Richmond

THIS PAGE INTENTIONALLY LEFT BLANK

N i j

#### CITY OF SALMON ARM

#### Date: August 12, 2019

#### Notice of Motion - Councillor Lavery - Food and Urban Agricultural Plan: Let's Grow Salmon Arm

[To be brought forward for consideration at the October 21, 2019 Special Council Budget Meeting]

WHEREAS Salmon Arm is an agricultural community that values farmland and food growers and producers as integral to a healthy food system, economy, and culture;

AND WHEREAS a Food and Urban Agricultural Plan would provide Salmon Arm with a coordinated approach for supporting agriculture and improving food security over the next 20 years including farming and food processing as economic drivers, urban agriculture and access to locally grown and produced food:

THEREFORE BE IT RESOLVED THAT ten thousand dollars (\$10,000.00) be allocated annually over the next 3 years to reserve, starting with the 2020 budget, to leverage potential Food and Urban Agricultural Plan funding opportunities from higher levels of government and for funding a Food and Urban Agricultural Plan as part of the upcoming OCP review.

- Carried Unanimously
- Carried
- Defeated
- Defeated Unanimously Opposed:
  - Harrison
  - Cannon
  - 🗆 Eliason
  - 🗆 Flynn
  - □ Lavery
  - □ Lindgren
  - Wallace Richmond

. 118

## THIS PAGE INTENTIONALLY LEFT BLANK

J

#### CITY OF SALMON ARM

Date: August 12, 2019

#### Notice of Motion - Councillor Lavery - Affordable Housing Reserve [To be brought forward for consideration at the October 21, 2019 Special Council Budget Meeting]

WHEREAS obtaining future affordable housing grants will likely depend on further financial contributions from the city;

AND WHEREAS a Salmon Arm Community Housing Strategy that will highlight policy options for the city to financially support future affordable housing will be developed but not in time for the upcoming 2020 budget process;

THEREFORE BE IT RESOLVED THAT Council add one hundred thousand dollars (\$100,000.00) to the Affordable Housing Reserve in the 2020 fall budget process.

- Carried Unanimously
- Carried
- Defeated
- Defeated Unanimously Opposed:
  - Harrison
  - Cannon
  - □ Eliason
  - 🛛 🛛 Flynn
  - Lavery
  - Lindgren
  - Wallace Richmond

## THIS PAGE INTENTIONALLY LEFT BLANK

120

#### CITY OF SALMON ARM

Date: August 12, 2019

Disc Golf Proposal for 4380 10 Avenue SE - For Information

- Carried Unanimously
- □ Carried
- □ Defeated
- Defeated Unanimously Opposed:
  - Harrison
  - Cannon
  - Eliason
  - 🗆 Flynn
  - Lavery
  - □ Lindgren
  - U Wallace Richmond

#### 6. <u>STAFF REPORTS</u>

#### 2. Director of Development Services - Disc Golf Course Proposal - 4380 - 10 Avenue SE

0038-2019 (ic)Moved: Councillor Lindgren<br/>Seconded: Councillor Lavery<br/>THAT: Council authorize staff to enter into a Letter of Understanding authorizing<br/>the Rapattack team to brush the property located at 4380 10 Avenue SE in<br/>preparation for a disc golf course.

CARRIED UNANIMOUSLY

)



AUG 0 7 2019

July 25, 2019

#### LETTER OF UNDERSTANDING

Duncan Walters Salmon Arm, BC 604-833-3627 Duncan.walters@hotmail.com

Dear Sir:

RE: Disc Golf Proposal for 4380 – 10 Avenue SE

This letter is to confirm the City's approval for brushing and clearing works to be completed for the above address in support of an informal disc golf course. It is understood that any maintenance and any issues that arise from such use or otherwise as a direct result are the sole responsibility of the Proponent.

This letter has been made to the best of City Staff's knowledge, information and belief. It does not constitute acceptance of any work not in accordance with the disc golf proposal. It is understood that the City of Salmon Arm may allow the proposed use until September 1, 2024, at which time the City will evaluate the use of the parcel and other potential considerations.

At any time prior to September 1, 2024, the City may require the use of the informal disc golf course to cease due to unforeseen factors. In such a case, the City will attempt to provide reasonable notice to the Proponent.

At this point in time, the City of Salmon Arm has not committed any budget towards related facilities, and is not considering formally opening the site for formal public use until such time as a suitable public access and parking area is constructed.

Please sign and return to the City at your earliest possible convenience.

Regards

Kevin Pearson, MCIP, RPP Director of Development Services

**Duncan Walters** 

Authorized Signatory: Name (Print)

Title: Proponent Date:

Cc: Mayor & Council, Director of Engineering & Public Works

Prepared By: Duncan Walters – April 11, 2019 duncan.walters@hotmail.com – 604-833-3627

## **Disc Golf Course Proposal**

#### **General Information**

This proposal is for an 18-hole disc golf course located on the municipal parcel North of the Salmon Arm airport and south of 10<sup>th</sup> Ave, SE. This parcel is roughly 3.25 ha, or 8 acres in size and provides variable terrain and sparsely treed areas that suit this particular use well.

#### Benefits

#### Low-cost added recreation and livability

Disc golf is one of the fastest growing sports in North America and a course in Salmon Arm would further make the town an exciting place to live. These courses have relatively low setup costs and provide recreational opportunities to citizens without financial barrier. A wide range of ages tend to use these courses and it would provide a good space to for all ages to socialize in an outdoor setting.

#### Connected greenway

The greenway on the municipal easement surrounding the Rapattack base is used regularly by walkers. This trail system could connect in with trails built on the disc golf course and help connect 40<sup>th</sup> street SE to 10<sup>th</sup> Ave, adding trail length and usable greenspace. In other areas disc golf courses are often multiuse, combining with other trail networks and parks that can be used by more than just disc golf users.

#### Rapattack involvement

One of the main focuses of the Rapattack program is community involvement and work is often done in parks or in the local trail systems. Being a partner in the disc golf course provides a good opportunity to have a positive impact on the community and fulfill our chainsaw training requirements when doing upkeep.

#### Map

This draft course was mapped out on March 30, 2019. Holes were placed to manage encroachment on the airport and also to manage risk to houses, roadways and park users. Without specific knowledge of the property, the holes would have to be checked to ensure they are on municipal land.

#### Cost

The baskets constitute a large portion of the cost so during the design of the course an attempt was made to have some of the baskets serve multiple holes. This resulted in only 13 baskets needing purchasing. It is asked that the cost of the baskets be supplied by the City of Salmon Arm. For cost comparison, the DGA Mach 2 basket is an entry level basket often used at schools/college campuses and summer camps. The Mach 3 basket is more expensive but is more common in parks that see reasonably heavy use. Both types of baskets are removable if the park was to change locations.

|                       | DGA Mach 2 Basket       | DGA Mach 3 Basket          |  |  |
|-----------------------|-------------------------|----------------------------|--|--|
| 13 Baskets            | 13x\$366.67 = \$4766.67 | 13*413.33 = <b>\$5,373</b> |  |  |
| 13 bags of concrete   | 13x\$6.60 = <b>\$85</b> | 13x\$6.60 = <b>\$85</b>    |  |  |
| 18 Hole Signs         | 18x65 = \$1170          | 18x65 = \$1170             |  |  |
| 1 Large Greeting Sign | \$200                   | \$200                      |  |  |
| Freight for baskets   | \$931                   | \$931                      |  |  |
| Total                 | \$7152.67               | \$7759.00                  |  |  |

Signage also represents a large cost, and although important for the playability of the course, a lower cost solution could be worked out if the longevity of the course was in question.

#### Maintenance and Construction

The maintenance and construction of the course will be handled by the Rapattack crew. Minimal work needs to be done in order to prepare the course for play. Fairways would be brushed out and tee boxes would be constructed from material onsite. Currently there are no plans to have buildings on site, so the project would not require building permits. Disc golf courses generally need very little maintenance, but Rapattack members are close by to ensure the course does not pose a safety risk and to plan ongoing improvements.

#### Timeline

Given that there is a master plan for Klahani park there is recognition that this disc golf course may not be permanent and that the baskets may be relocated to the new park. Despite this fact, the relatively minor improvements that the park needs in order to be a very enjoyable course make it a great stepping stone that we think is worth exploring. This potentially temporary park would still serve the community well and act as somewhat of a trial course. The current Industrial A2 zoning was noted in preliminary discussion and lease options and potential rezoning (to park & rec zone or having a temporary use permit) may be required prior to the commencement of the project.

#### Concerns/Liability

The holes were designed on the course to greatly reduce the chance of an errant disc going off course. The course itself has a mostly treed perimeter which stops discs, and holes are oriented in such a way that there is a minimal risk to structures or public. The hole placed closest to the airport is 130 meters away from the Northern part of the runway. This hole is situated laterally to the runway and is lower in elevation.

Prepared By: Duncan Walters – April 11, 2019 duncan.walters@hotmail.com – 604-833-3627

Despite every effort to design a safe course, it would be requested that the City provide liability insurance for the course.



August 8, 2019

Re: 4380 - 10 Avenue SE

The purpose of this letter to inform you of the City's intent to permit a temporary outdoor recreation use through the development of a disc golf course on the City-owned property at 4380 - 10 Avenue SE.

The City owns the parcel of land at 4380 - 10 Avenue SE, noted as A-2 (Rural Holding) in our Zoning Bylaw which allows park and public use, including active and passive park and recreation, community or special events uses. The subject parcel is designated Industrial - Light in the City's Official Community Plan (OCP). The City's OCP and Greenways Strategy identify a future trail on this parcel, and there is also a future road network proposed in this area.

The City will work with the proponents, users, and neighbours towards maintaining and enhancing this parcel. The understanding is for this use of the site to be temporary, starting with a 5-year period.

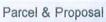
City Council has not committed any 2019 funds for the project, however funding may be proposed for improvements as a part of the 2020 budget.

The aim is for these improvements to result in an improved experience for all user groups, as well as adjacent home owners.


Please let me know if you have any questions or concerns regarding this proposal.

Sincerely,

Chris Larson Planner City of Salmon Arm







### THIS PAGE INTENTIONALLY LEFT BLANK

#### **CITY OF SALMON ARM**

Date: August 12, 2019

Moved: Councillor

Seconded: Councillor

THAT: Development Variance Permit Application No. VP-499 be authorized for issuance for Lot A, Section 5, Township 20, Range 9, W6M, KDYD, Plan 28401 and Lot 1, Section 5, Township 20, Range 9, W6M, KDYD, Plan KAP59849, which will vary Subdivision & Development Servicing Bylaw No. 4163 as follows:

1. Waive the requirement to install a fire hydrant to the minimum 90 metre spacing.

[VP-499; 0924020 BC Ltd. (T-1 Enterprises) and Dinoflex Holdings Inc.; 5731 Auto Road SE and 5590 46 Avenue SE; Fire Hydrant Requirement]

- □ Carried Unanimously
- □ Carried
- □ Defeated
- Defeated Unanimously Opposed:
  - Harrison
  - 🛛 Cannon
  - Eliason
  - 🗆 Flynn
  - Lavery
  - □ Lindgren
  - □ Wallace Richmond

## SALMONARM

TO: His Worship Mayor Harrison and Members of Council **Director of Development Services** FROM: DATE: July 24, 2019 SUBJECT: Development Variance Permit Application No. VP-499 Legal: Lot A, Section 5, Township 20, Range 9, W6M, KDYD, Plan 28401; and Lot 1, Section 5, Township 20, Range 9, W6M, KDYD, Plan KAP59849 Civic Address: 5731 Auto Road SE and 5590 - 46 Avenue SE Owner: 0924020 BC Ltd (T-1 Enterprises) and Dinoflex Holdings Inc. Applicant: Owners

#### MOTION FOR CONSIDERATION

- THAT: Development Variance Permit No. VP-499 be authorized for issuance for Lot A, Section 5, Township 20, Range 9, W6M, KDYD, Plan 28401 & Lot 1, Section 5, Township 20, Range 9, W6M, KDYD, Plan KAP59849, which will vary Subdivision & Development Servicing Bylaw No. 4163 as follows:
  - Waive the requirement to install a fire hydrant to the minimum 90 metre spacing.

#### STAFF RECOMMENDATION

THAT: The motion for consideration be defeated.

#### PROPOSAL

This variance application includes two properties, 5731 Auto Road SE and 5590 – 46 Avenue SE. The properties are located in the Industrial Park and are across the street (Auto Road SE) from each other. (Appendix 1 & 2). The applicants are requesting to vary the provisions of the Subdivision and Servicing Bylaw No. 4163, by waiving the requirement to install two fire hydrants to meet the minimum spacing of 90 metres as specified for properties zoned industrial. This variance application includes two properties because the business owners have applied for a building permit at approximately the same time and are required to install one of the same hydrants (along Auto Road SE). The applicants have submitted letters of rationale attached as Appendix 3, and site photos are attached as Appendix 4.

#### BACKGROUND

Both properties are designated Industrial - General in the City's Official Community Plan (OCP) and are zoned M-1 General Industrial Zone in the City's Zoning Bylaw (Appendix 5 & 6).

T-1 Enterprises is a steel fabrication business located at 5731 Auto Road SE. Building Permit No. 16016B was issued for a 42' x 56' fabric building (SpanMaster Structures Ltd.) The building permit value is \$43,998. The fire hydrant is the only frontage improvement required and the estimated cost, including a standard 25% contingency is \$16,587.

Dinoflex Holdings Inc., located at 5590 - 46 Avenue SE, is the other property under application. Building Permit No. 16025B was issued for a 10,000 ft<sup>2</sup> addition with a building permit value of \$500,000. Frontage upgrades required for the building permit included two fire hydrants, one fire hydrant along 48 Avenue SE and, one fire hydrant along Auto Road SE. The fire hydrants are the only frontage improvements required, and the estimated cost including a standard 25% contingency is \$33,175. As the one fire hydrant along Auto Road is the same fire hydrant required for T-1 Enterprises, the two business owners each bonded for the cost of half of the hydrant (\$8,293.75).

Both properties have existing fire hydrants along their property frontages. The three closest fire hydrants to the subject properties are spaced approximately 130 metres apart and do not meet the required minimum spacing of 90 metres as specified in the Subdivision & Development Servicing Bylaw (Appendix 7).

#### STAFF COMMENTS

<u>Fire Department</u> See attached referral comments (Appendix 8).

Building Department No BC Building Code concerns.

#### Engineering Department

See attached engineering report (Appendix 9).

#### Planning Department

As per Subdivision & Development Servicing Bylaw No. 4163, all development (which includes building permits), are subject to the minimum servicing levels as specified in Table 1: Service Levels for Subdivision & Development (Appendix 10). Fire hydrants are included in the water service level and are to be spaced every 90 metres in industrial areas.

Industrial properties are exempt from frontage improvements if the footprint of expansion is equal to or less than  $50m^2$  (538 ft<sup>2</sup>). The building permit issued for T-1 Enterprises is for a 219 m<sup>2</sup> (2,352 ft<sup>2</sup>) building; and, the building permit issued for Dinoflex is for a 929 m<sup>2</sup> (10,000 ft<sup>2</sup>) addition. Therefore, both properties do not qualify for an exemption.

Although both properties are within the Industrial Revitalization Tax Exemption Area, only Dinoflex qualifies for an Industrial Revitalization Tax Exemption Application as the building permit value is \$500,000. Applications for Industrial Revitalization Tax Exemptions can only be made if the building permit value is in excess of \$300,000 (as determined by the City of Salmon Arm). Dinoflex has been approved for an Industrial Revitalization Tax Exemption.

Currently there are six active building permits in the industrial area, and four businesses out of the six, have a related variance application to waive the requirement to install fire hydrants (Appendix 11). One of the four applications, VP-497 for The Woodshop Millwork & Joinery Inc., located at 4921 Auto Road SE has an approved variance to install one fire hydrant. Due to the fact that there are two other active building permits, there is potential (or an expectation) for two more fire hydrant variance requests to Council. In addition to the active building permits, there have been three recent preliminary development proposals northwest of the subject property. If any of these proposed development to be installed.

#### **CONCLUSION**

Although the Fire Department comments indicate no potential problem with fighting a fire on the subject property using the existing nearby hydrants, the engineering report strongly recommends that the requirement to waive the installation of a fire hydrant be denied.

**Development Services Department Memorandum** VP-499 (T-1 Enterprises & Dinoflex)

Considering the potential for future development in the industrial park, the City's ongoing participation in the Fire Underwriters Survey (which has an impact on insurance rates) and, the servicing level requirements of the Subdivision & Development Servicing Bylaw No. 4163, it is recommended Council deny this variance request.

Denise Ackerman Planner, Development Services Department

in

Kevin Pearson, MCIP, RPP Director of Development Services

Ì

July 24, 2019





April 30, 2019

I am writing this letter to ask for a variance regarding Subdivision and Development Services Bylaw No. 4163 that requires fire hydrants to be spaced at 90 meters apart within the Industrial Zone. I am being required by the city to do upgrading along Auto road by installing an additional fire hydrant on my frontage due to my application to put up a 42' x 56' portable fabric building on my property at 5731 Auto road SE. Along my Auto road frontage the existing fire hydrants are approx. 120 meters apart.

#### Description of my business,

I am the owner/operator of T-1 Enterprises in Salmon Arm located at 5731 Auto rd. SE which is a small company I started through community futures in 2008. We contract steel fabrication services to the local sawmill engineering companies also located in the Salmon Arm Industrial park. My business currently has two fulltime employees who are local, and I also work with the school district and industry Training Authority (ITA) by providing skills training and employment opportunities to students.

To stay competitive in this industry it became apparent my company needed to move into a new location in 2014 to allow us to safely handle and fabricate bigger equipment to meet client needs. I purchased the land and building at this location (5731 auto road SE) in 2014 and cleaned up the property over the past few years which I think has reflected very positively on the surrounding businesses in the Salmon Arm industrial park.

In January of this year I decided to purchase a fabric building to store raw steel materials and partially completed work in a secure area protected from the weather to free up space in the small fabrication shop. There have been a lot of thefts in the surrounding area, so this building gives me the option to extend my security system to monitor unauthorized entry of the enclosed building.

Before purchasing the fabric building, I researched my options and worked with city staff on how best to go about this project in a timely, cost effective manner. In doing so I also contracted a local company, who has previously worked with the city building department, to supply and erect the building turn key. This contractor has supplied and erected new fabric buildings in various location throughout the Salmon Arm industrial park and was very knowledgeable of the building requirements. I felt assured this building would conform with all city requirements and bylaws as my contractor put up a very similar fabric building across the street from me in July of 2018 for Talius (46 Ave SE # 5501). To my knowledge they were not required to do any upgrading to the fire hydrants spaced at 120 meters along it frontages on Auto road and 155 meters on 46 Ave SE.

I applied for a building permit Feb 12, 2019. As requested by the city I had my property surveyed, provided a professional architect report on a fire risk assessment on the building structure and supplied all engineering documentation conforming to the most recent building codes (schedule B). All theses steps were communicated to me as a requirement in my Jan 2019 inquiry with the city which led me to believe I was in full compliance with the city to obtain a building permit.

On March 12, 2019 I received an email from the city informing me I was now required to install a new fire hydrant along my Auto road frontage as there was a bylaw passed in 2016 that changed the existing fire hydrant spacing to 90 meters apart. Cost estimate for a fire hydrant as per email was is \$16,587.50, including a 25% contingency.

The existing two fire hydrants along my frontage are approx. 120 meters apart with one located at each end of my property. On the north west side of my frontage the existing fire hydrant that is directly across Auto road from my shop is approx. 50 meters to the corner of my main building's concrete foundation. From the center of Auto road to my property line it is approx. 11 meters away in a direct straight line to the main shop. A new fire hydrant between the 2 existing ones along my frontage would put the spacing at approx. 60 meters apart and the new one would be further away from my building than the existing one across the street.

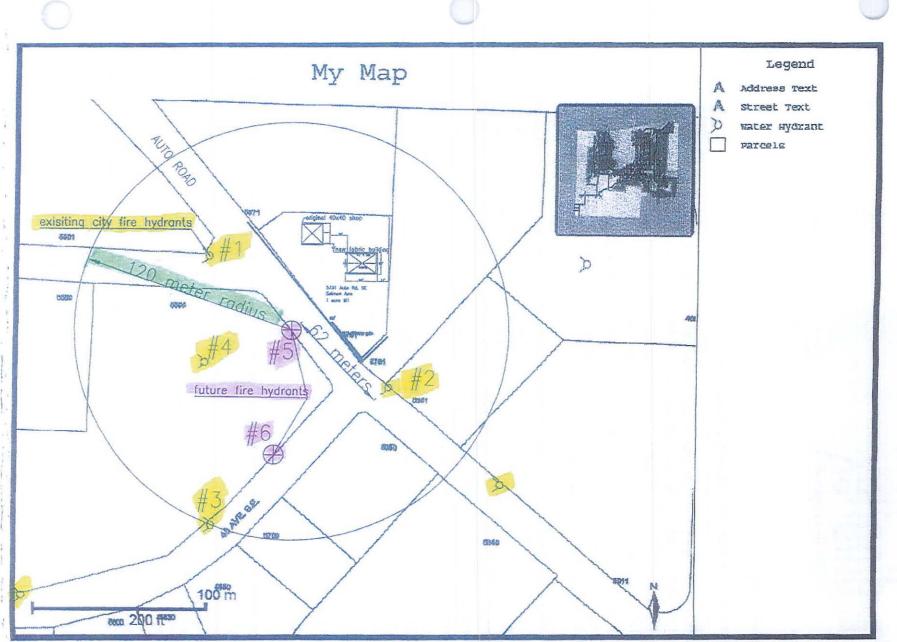
With a new fire hydrant installed on my frontage along Auto road, along with another new hydrant Dino Flex across the street is being requested to install on 48<sup>th</sup> Ave SE, would bring the number of fire hydrants to six in a 120 meter radius from the "new" fire hydrant location along Auto road. At present time there are four fire hydrants on the city map in this radius.

I am asking city council for a variance to forgo the requirement of an additional fire hydrant along my Auto road frontage. I have submitted a drawing using the city's online mapping tool to clearly show the existing fire hydrants around my property. The costs associated to have three fire hydrants 60 meters apart on my frontage is quite significant for a small business to absorb.

Thank you for your time and consideration to review this variance request.

Tom Bornan R Ban.

owner/operator



The City of Salmon Arm makes no representation as to the completeness, timeliness and accuracy of the information contained on this website. The City of Salmon Arm expressly disclaims liability for any and all damages and losses arising from or in any way related to the use of this website.

139



5590 – 46<sup>th</sup> Ave S.E. •P.O. Box 3309 Salmon Arm, British Columbia Canada V1E 4S1 <u>www.dinoflex.com</u> P 250 832-7780 F 250 832-7788

June 21, 2019

Dear Mayor and Councillors of the City of Salmon Arm:

This letter is to request a variance regarding Bylaw No. 4163 that requires fire hydrants to be at a minimum distance of 90 metres apart. Dinoflex is responsible to fund the installation of 1.5 hydrants under this bylaw, 50% of the addition of hydrant along Auto Road, and 100% of the addition of a hydrant on 48<sup>th</sup> Ave. These were required by the city as part of our building permit for an addition to our existing manufacturing facility at 5590 46<sup>th</sup> Ave SE in the Industrial park of Salmon Arm. T1 Enterprises is responsible for the remaining 50% of the hydrant along Auto Road for his application for a portable fabric building at 5731 Auto Road SE.

Dinoflex currently employs 44 people at our facility in the Salmon Arm industrial park. We have been a leading innovator in the manufacture of recycled rubber products for over 30 years, specializing in producing premium quality rubber flooring, surfaces, tiles and custom products. Our merchandise provides solutions for architects, designers, and builders across the globe that are cost effective and environmentally friendly. Our unique process produces an impressive range of richly colored flooring suitable for a multitude of sport and commercial applications.

A second component of our business in Salmon Arm operates as International Polyurethane Solutions (IPS) and has been a long-standing innovator in the production of polyurethane and polyurea products for over two decades. IPS specializes in premium quality binder, casting resin, spray coatings, and foam products and are sold throughout North America.

Our IPS production, warehouses, and racking are all equipped with engineered sprinkler systems.

There are four existing fire hydrants on the peripheral of our property. In addition to these four hydrants, we have a certified hydrant directly in the centre of our property. This hydrant is professionally certified each year and all proper connections supplied. This hydrant is also kept accessible all year round. The fire department has a key to the property for easy access during non-business hours via a key box at the gate.

We believe that the current configuration of five hydrants satisfies what we interpret is the intent of Bylaw No. 4163 - which is to provide reasonable redundancy of fire hydrants for fire services in the event of an emergency. The additional two hydrants proposed creates needless redundancy in our view – which would lead to higher and unnecessary maintenance and service costs for the city in future years.



"We believe when we help our customers succeed, we succeed."

The location of the fire hydrant on 48<sup>th</sup> Avenue is near a dirt parking lot – with no proximity to structures. We also noticed that 48<sup>th</sup> Avenue was recently paved and it would be unnecessary for the city to now proceed with excavation for a water line on this newly paved road.

We ask the council to approve our variance request of not being required to install the fire hydrant on the Auto Road frontage and the fire hydrant on the 48<sup>th</sup> frontage.

Mark Bunz, CEO

**Dinoflex Group LP** 


all of to Mank Burz



"We believe when we help our customers succeed, we succeed."



T-1 Enterprises, new fabric structure shown on the right



Facing northwest, showing hydrant along 48 Avenue SE with Dinoflex in the background



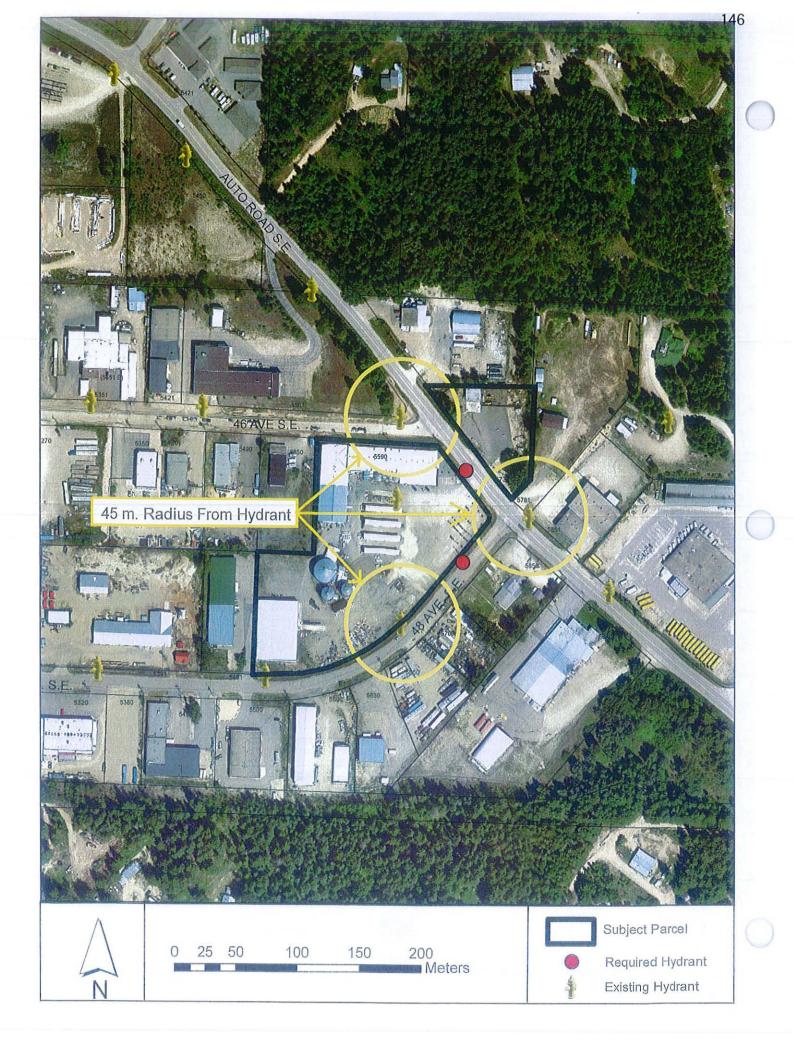
Facing southeast, showing the hydrant on Auto Road SE, southeast of the subject properties



Facing east towards T-1 Enterprises, showing the fire hydrant at the intersection of 46 Avenue & Auto Road SE







Submit Form

Print

# CITY OF

DEVELOPMENT SERVICES DEPARTMENT Box 40, 500 - 2nd Avenue NE, Salmon Arm, BC, V1E 4N2 Phone: 250-803-4021 FAX: 250-803-4041

DIRECTOR OF DEVELOPMENT SERVICES (Kevin) PLANNING AND DEVELOPMENT OFFICER (Scott) PLANNING AND DEVELOPMENT OFFICER (Chris) PLANNING AND DEVELOPMENT OFFICER (Denise) MANAGER OF PERMITS & LICENSING (Maurice) FIRE DEPARTMENT (Brad) ENGINEERING & PUBLIC WORKS DEPARTMENT (Rob, Jenn & Shelly) BC HYDRO, via email utilities group FORTISBC, via email utilities group TELUS, via email utilities group SHAW CABLESYSTEMS, via email utilities group

#### REFERRAL:

TO:

| May 03, 2019                                                            |                                                                                                                                                                                                                                   |
|-------------------------------------------------------------------------|-----------------------------------------------------------------------------------------------------------------------------------------------------------------------------------------------------------------------------------|
| 0924020 BC Ltd, [Tom Boman] 3281 - 10 Avenue SE, Salmon Arm, BC V1E 1W8 |                                                                                                                                                                                                                                   |
| n/a                                                                     |                                                                                                                                                                                                                                   |
| DEVELOPMENT VARIANCE PERMIT APPLICATION NO. VP-499                      |                                                                                                                                                                                                                                   |
| Lot A, Section 5, Township 20, Range 9, W6M KDYD, Plan 28401            |                                                                                                                                                                                                                                   |
| 5731 Auto Road SE                                                       |                                                                                                                                                                                                                                   |
| n/a                                                                     |                                                                                                                                                                                                                                   |
| n/a                                                                     |                                                                                                                                                                                                                                   |
|                                                                         | 0924020 BC Ltd, [Tom Boman] 3281 – 10 Avenue SE, Salmon Arm, BC V1E 1W8<br>n/a<br>DEVELOPMENT VARIANCE PERMIT APPLICATION NO. VP- 499<br>Lot A, Section 5, Township 20, Range 9, W6M KDYD, Plan 28401<br>5731 Auto Road SE<br>n/a |

Attached is an application and supporting documentation. The applicant is requesting a servicing variance to not install a fire hydrant.

Your comments are required A.S.A.P.

Thank you.

Kevin Pearson, MCIP, RPP Director of Development Services

#### COMMENTS for VP-499

Further to my visit to the business located at 5731 auto road S.E, my opinion is the fire department would have no problems in combatting a fire and establishing a sufficient water supply from fire hydrants located adjacent to this property.

SIGNATURE: Brad Shirley

DATE: May 27th, 2019

Submit Form

Print

# SALMONARM

DEVELOPMENT SERVICES DEPARTMENT Box 40, 500 - 2nd Avenue NE, Salmon Arm, BC, V1E 4N2 Phone: 250-803-4021 FAX: 250-803-4041

| DIRECTOR OF DEVELOPMENT SERVICES (Kevin)                   |
|------------------------------------------------------------|
| PLANNING AND DEVELOPMENT OFFICER (Scott)                   |
| PLANNING AND DEVELOPMENT OFFICER (Chris)                   |
| PLANNING AND DEVELOPMENT OFFICER (Denise)                  |
| MANAGER OF PERMITS & LICENSING (Maurice)                   |
| FIRE DEPARTMENT (Brad)                                     |
| ENGINEERING & PUBLIC WORKS DEPARTMENT (Rob, Jenn & Shelly) |
| BC HYDRO, via email utilities group                        |
| FORTISBC, via email utilities group                        |
| TELUS, via email utilities group                           |
| SHAW CABLESYSTEMS, via email utilities group               |

#### REFERRAL:

| DATE:              | June 25, 2019                                                           |
|--------------------|-------------------------------------------------------------------------|
| OWNER:             | 0924020 BC Ltd, [Tom Boman] 3281 - 10 Avenue SE, Salmon Arm, BC V1E 1W8 |
|                    | Dinoflex Holdings Inc. 5590 – 46 Avenue SE, Salmon Arm, BC V1E 1X2      |
| APPLICANT / AGENT: | Owner(s)                                                                |
| SUBJECT:           | DEVELOPMENT VARIANCE PERMIT APPLICATION NO. VP- 499 Amended             |
| LEGAL:             | Lot A, Section 5, Township 20, Range 9, W6M KDYD, Plan 28401            |
| CIVIC:             | 5731 Auto Road SE                                                       |
|                    | 5590 – 46 Avenue SE                                                     |
| ASSOCIATED:        | n/a                                                                     |
| PREVIOUS:          | n/a                                                                     |

Attached is an application and supporting documentation. The applicant is requesting a servicing variance to not install a fire hydrant.

Your comments are required A.S.A.P.

Thank you.

Kevin Pearson, MCIP, RPP Director of Development Services

COMMENTS for VP-499 Amended

Do not disagree with the 90m spacing of fire hydrants however from a response perspective, there are sufficient hydrants adjacent to this property.

SIGNATURE: Brad Shirley

DATE: May 27th, 2019

# CITY OF

Memorandum from the Engineering and Public Works Department

| TO:<br>DATE:<br>PREPARED BY:<br>OWNER: | Kevin Pearson, Director of Development Services<br>June 4, 2019<br>Jenn Wilson, City Engineer<br>0924020 BC Ltd. (Tom Boman), 3281 – 10 Avenue SE, Salmon Arm, BC V1E 1W8<br>Dinoflex Holdings Inc. 5590 – 46 Avenue SE, Salmon Arm, BC V1E 1X2 |
|----------------------------------------|-------------------------------------------------------------------------------------------------------------------------------------------------------------------------------------------------------------------------------------------------|
| APPLICANT:                             | Owner(s)                                                                                                                                                                                                                                        |
| SUBJECT:                               | DEVELOPMENT VARIANCE PERMIT APPLICATION NO. VP-499                                                                                                                                                                                              |
|                                        | Amended                                                                                                                                                                                                                                         |
| LEGAL:                                 | Lot A, Section 5, Township 20, Range 9, W6M KDYD, Plan 28401                                                                                                                                                                                    |
| CIVIC:                                 | 5731 Auto Road SE                                                                                                                                                                                                                               |
|                                        | 5590 – 46 Avenue SE                                                                                                                                                                                                                             |
| ASSOCIATED:                            | BP 16016B                                                                                                                                                                                                                                       |
| PREVIOUS:                              | N/A                                                                                                                                                                                                                                             |
|                                        |                                                                                                                                                                                                                                                 |

Further to the request for variance dated May 3, 2019; the Engineering Department has reviewed the site and offers the following comments and recommendations relative to the requested variances:

#### 1. Waive the requirement to install a fire hydrant.

Subdivisions and Developments are required to complete frontage improvements to meet the service levels required in the Subdivision and Development Services Bylaw 4163 (SDSB) unless they fall under one of several exemptions.

Industrial properties are exempt from frontage improvements if the footprint of expansion is equal to or lesser than 50m2. This exemption was changed from the previous SDSB which had a value based exemption of up to \$150,000 because this resulted in many developers artificially lowering their building permit values in order to fall under the exemption. These building permit applications have a value of \$43,998 for 5731 Auto Road SE and \$500,000 for 5590 - 46 Avenue SE and do not fall under any current exemptions.

The SDSB states that fire hydrant spacing shall be approximately, and in all cases shall not exceed 150 meters in low density residential zones and 90 meters in medium and high density residential zones, commercial, industrial and institutional (ICI) zones and 300 meters in ALR/Rural zones. Please refer to the attached map showing the hydrant coverage deficiencies. The hydrant installation is the only frontage improvement that either property is subject to through the SDSB. It is the City's understanding that the applicants intend to split the cost of the hydrant installation on Auto Road 50-50% should the variance application fail.

150

#### DEVELOPMENT VARIANCE PERMIT APPLICATION NO. VP-497 Page 2

Fire Hydrant spacing recommendations are provided by the Fire Underwriters Survey (formerly the Insurers' Advisory Organization and Canadian Underwriters Association), a national organization that provides data on public fire protection for fire insurance statistical work and underwriting purposes of subscribing insurance companies. Specifically, the Water Supply for Public Fire Protection (Fire Underwriters Survey – A service to insurers and municipalities, 1999) states:

"The maximum recommended spacing of hydrants in commercial, industrial, institutional and multi-family residential areas is 90 meters; in single family residential areas 180 metres is recommended."

Staff reviewed over 25 other municipalities and found that the City of Salmon Arm's bylaw is very consistent with municipalities throughout BC and Canada.

We note that the cost of hydrant installation in ICI & high density areas can be quite high due to the size of the water mains (a significant portion of the cost is the hot-tap into the watermain). We also note that the estimate that has been given to the applicants has significant contingency values added and it would be expected that the applicant will pay 75% of the estimate or less if no issues are encountered during installation.

#### **Recommendation:**

The Engineering Department strongly recommends that the requirement to waive the installation of a fire hydrant be denied. Setting a precedent of waiving safety related requirements against the recommendation of FUS would likely cause liability issues for the City and creates a grey area for applicants on City requirements.

Although Engineering would not support such an initiative, if the hydrant spacing in the ICI & high density residential areas is deemed too onerous by Council the inherent risks of reduced coverage should be explored and the service level (SDSB hydrant spacing requirements) should be decreased to create a known requirement for applicants.

Jenn Wilson City Engineer

TABLE 1: Service Levels for Subdivision and Development (1)

|                                                                                                                                                    |                                                                         | DEVELOPMENT AREA |       |            |                     |                |                   |                   |
|----------------------------------------------------------------------------------------------------------------------------------------------------|-------------------------------------------------------------------------|------------------|-------|------------|---------------------|----------------|-------------------|-------------------|
| SERVICE                                                                                                                                            | SERVICE LEVEL                                                           | Urban            | Rural | Industrial | Light<br>Industrial | City<br>Centre | Urban<br>Hillside | Rural<br>Hillside |
| Highways:                                                                                                                                          | RD-1 - Urban Local (18m)                                                | X                |       |            |                     |                | Х                 | 0                 |
|                                                                                                                                                    | RD-2 - Urban Local (20m)                                                | X                |       |            |                     |                | X                 | 1                 |
|                                                                                                                                                    | RD-3 - Urban Collector (20m)                                            | X                |       |            |                     |                | Х                 | 1                 |
|                                                                                                                                                    | RD-4 - Urban Arterial (25m)                                             | X (7)            |       |            |                     |                | X (7)             | 1                 |
| oad Standards, including curb,                                                                                                                     | RD-5 - Town Centre (Varies)                                             | X                |       |            |                     | X              |                   | 1                 |
| gutter, paving, etc. shown on                                                                                                                      | RD-6a - Industrial Area (20m)                                           |                  |       | Х          |                     |                |                   | 1                 |
| applicable specification<br>rawing. Collector and Arterial<br>oad Standards shall be applied<br>where designated in the Official<br>Community Plan | RD-6b – Light Industrial (20m)                                          |                  |       |            | Х                   |                |                   | 1                 |
|                                                                                                                                                    | RD-7 - Rural Local (20m)                                                |                  | X     |            |                     |                |                   | X                 |
|                                                                                                                                                    | RD-8 - Rural Collector (20m)                                            |                  | Х     | Х          |                     |                |                   | X                 |
|                                                                                                                                                    | RD-9 - Rural Arterial (25m)                                             |                  | X (7) | X (7)      |                     |                |                   | X (7)             |
|                                                                                                                                                    | RD-14 – Canoe Beach Drive (20m)                                         | X                |       |            |                     |                |                   |                   |
|                                                                                                                                                    | RD-15 – Urban Local Hillside (18m)                                      |                  |       |            |                     |                | Х                 | 1                 |
|                                                                                                                                                    | RD-16 – Rural Local Hillside (18m)                                      |                  |       |            |                     |                |                   | Х                 |
| Road dedication                                                                                                                                    | Based on applicable road cross-section (2)                              | Х                | X     | X          | Х                   | X              | Х                 | X                 |
| TULL                                                                                                                                               | City Water System including fire hydrants                               | Х                | (8)   | X          | X                   | X              | Х                 | (8)               |
| Water                                                                                                                                              | Alternate Water Supply                                                  | 1                | X (6) |            |                     |                |                   | X (6)             |
| a                                                                                                                                                  | City Sewer System                                                       | Х                |       | X (3)      | X (3)               | X              | X                 |                   |
| Sanitary                                                                                                                                           | Sewage Disposal to Ground System                                        |                  | Х     | Х          | Х                   |                |                   | X                 |
|                                                                                                                                                    | City Storm Sewer System                                                 | X                |       | X          | X                   | X              | Х                 |                   |
| Storm                                                                                                                                              | Open Channel System                                                     | X (10)           | X     | X          | Х                   |                | X (10)            | X                 |
|                                                                                                                                                    | Ground Discharge                                                        | X (10)           | X     | X          | Х                   |                | X (10)            | X                 |
|                                                                                                                                                    | Overhead Distribution to Property Line                                  | (4)              | X     | X          | Х                   |                | (4)               | Х                 |
| Hydro, Telecommunications                                                                                                                          | Underground Distribution to Property Line                               | X (5)            |       |            |                     | X (5)          | X (5)             |                   |
| (Civil Works Required)                                                                                                                             | Overhead Service (within lot)                                           | (4)              | X     | X          | Х                   |                | (4)               | X                 |
|                                                                                                                                                    | Underground Service (within lot)                                        | X                |       |            | **********          | Х              | X                 |                   |
| Natural Gas (Optional)                                                                                                                             | Underground                                                             | X                | X     | X          | Х                   | X              | Х                 | X                 |
| Street Lighting                                                                                                                                    | Schedule B, Part 1, Section 8.0                                         | Х                | (9)   | X          | Х                   | X              | Х                 | (9)               |
|                                                                                                                                                    | One Side (Limited Local)                                                | X                |       | X          | Х                   |                | Х                 |                   |
| Sidewalk                                                                                                                                           | Two Sides (Collector/Arterial or Medium to<br>High Density Development) | X                |       |            |                     | х              | X                 |                   |
| Street Tree & Boulevard<br>Furnishings & Planting                                                                                                  | Street Trees/Park Benches/Planters                                      |                  |       |            |                     | х              |                   |                   |
| Trail and Roadside Corridors                                                                                                                       | CGS-7 to CGS-12                                                         | Х                | X     | X          | Х                   | X              | Х                 | X                 |

1 The applicable service level is indicated with an X.

2 Road dedication is capped at a 20 metre wide right-of-way and is not required for Development.

3 Required where the City system is within 100 metres and a gravity connection is possible.

4 Small Subdivisions and Developments do not require underground distribution where they are in an area of existing overhead distribution and the City Engineer in consultation with BC Hydro approves overhead works.

5 Three-phase BC Hydro distribution to be located underground only where a tri-party cost sharing agreement is in place between the Owner/Developer, BC Hydro and the City.

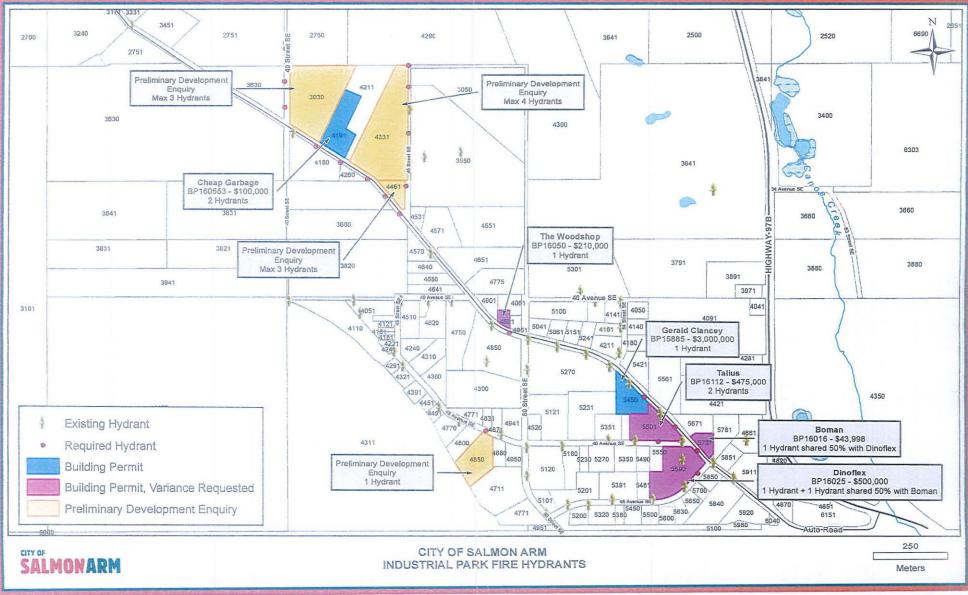
6 The Owner/Developer is required to grant a potable water treatment covenant in a form acceptable to the Approving Officer.

7 The Owner/Developer is to construct adjacent arterial road Frontage with one traffic lane (second lane funded by City if required).

8 Extension of municipal system into the rural area is permitted where supported by the OCP.

9 If street lighting is required for safety purposes. Rural Street lighting covered under Policy 5.5.

10 With specific approval from the City Engineer as part of an integrated stormwater management plan. Owner/Developer may be required to grant an Alternative Stormwater maintenance covenant in a form acceptable to the Approving Officer and the Director of Development Services.



X Administration Deptilnformation Services/GIS/Projects/Hydrants/Industrial Park Hydrants/Industrial Park Hydrants.mxd

AFFENDIA 11, IIIUUSUIAI FAIN FIYUIAIIIS

152

#### CITY OF SALMON ARM

Date: August 12, 2019

Moved: Councillor

Seconded: Councillor

THAT: Development Variance Permit Application No. VP-500 be authorized for issuance for Lot 17, Section 25, Township 20, Range 10, W6M, KDYD, Plan EPP90378, which will vary Zoning Bylaw No. 2303 as follows:

1. Section 4.12.1 (a) Fences and Retaining Walls – increase the maximum permitted height of a retaining wall from 2.0 m (6.5 ft) to 4.9 m (16 ft).

[VP-500; Cowan, W. & S. / Arsenault, G.; 4340 20 Street NE; Retaining Wall & Fence]

#### Vote Record

- □ Carried Unanimously
- □ Carried
- □ Defeated
- Defeated Unanimously Opposed:
  - osea.
- Harrison
- 🛛 Cannon
- Eliason
- 🗆 Flynn
- Lavery
- Lindgren
- □ Wallace Richmond

## CITY OF SALMONARM

TO: His Worship Mayor Harrison and Members of Council

FROM: Director of Development Services

DATE: July 25, 2019

 SUBJECT:
 Development Variance Permit Application No. VP-500

 Legal:
 Lot 17, Section 25, Township 20, Range 10, W6M, KDYD, Plan EPP90378

 Civic Address:
 4340 – 20 Street NE

 Owner /Applicant:
 W. & S. Cowan

 Agent:
 G. Arsenault

#### MOTION FOR CONSIDERATION

THAT: Development Variance Permit No. VP-500 be authorized for issuance for Lot 17, Section 25, Township 20, Range 10, W6M, KDYD, Plan EPP90378, which will vary Zoning Bylaw No. 2303 as follows:

Section 4.12.1 (a) Fences and Retaining Walls - increase the maximum permitted height of a retaining wall from 2.0 m (6.5 ft) to 4.9 m (16 ft).

#### STAFF RECOMMENDATION

THAT: The motion for consideration be adopted.

#### PROPOSAL

The subject property is located at 4340 - 20 Street NE which is located in the Green Emerald Estates subdivision (Appendix 1 & 2). The proposal is to build a rock retaining wall along the west property line at the rear of the house (Appendix 3). The applicant is requesting a variance to increase the maximum permitted height of a retaining wall from 2.0 m (6.5 ft) to 4.9 m (16 ft) as per the elevation plan provided by the applicant (Appendix 4). Site photos are attached as Appendix 5

#### BACKGROUND

The subject property is designated Low Density Residential in the City's Official Community Plan (OCP) and zoned R-7, Large Lot Single Family Residential Zone in the City's Zoning Bylaw (Appendix 6 & 7). It is noted on the site and elevation plans, the wall is encroaching on the property to the west. This property to the west is still owned by the developer. For access and maintenance purposes, it has been suggested to the developer that an easement be registered.

The lots along 20 Street NE naturally slope up to the east from  $20^{th}$  Street. The subject property is a panhandle lot off of 20 Street and a retaining wall is required to stabilize the slope from the west to the east, between the two lots. The retaining walls will be constructed with native large rock from the site. There will be two walls, each with a height of 2.4 m (8 ft). The walls will be setback 1.2 m (4 ft) from each other. Both walls exceed the maximum permitted height of a retaining wall in a rear and interior side yard of 2.0 m (6.5 ft). A building permit has been issued for the first 2.0 m (6.5 ft) section of the wall closest to the property line (as shown in Appendix 5, site photos).

#### STAFF COMMENTS

Fire Department No Fire Department Concerns.

#### **Building Department**

Wall will be designed and reviewed by a registered professional. A building permit is in place for the initial section of the wall which does not exceed 2 metres in height.

#### Engineering Department

No Engineering Concerns.

#### Planning Department

The applicant is requesting a variance to Section 4.12.1 of the Zoning Bylaw. The Zoning Bylaw permits a maximum height of 2.0 m (6.5 ft) for a retaining wall in all rear and interior side yards in residential zones.

In this situation, the applicant is requesting a variance from the maximum height of 2.0 m (6.5 ft) to 4.9 m (16 ft) to allow for a level swimming pool in the rear yard. Each wall will have a height of 2.4 m (8 ft) and will be spaced 1.2 m (4 ft) apart. From a structural stability and building code perspective, the walls are considered one wall, with a total height of 4.9 m (16 ft). This is because the distance between the walls does not meet the 1:1.5 vertical to horizontal spacing ratio. To achieve this vertical to horizontal ratio, the distance between the walls would need to be 3.7 m (12 ft). However, a height variance would still be required with each wall being over 2.0 m (6.5 ft) in height. It should be noted that properties in Green Emerald Estates have a restrictive no build covenant stating no single family dwellings can be constructed within 15 m (49 ft) of the eastern parcel line. Because of this covenant, the rear yards are significantly reduced in size, making it difficult to off-set walls to achieve structural stability, while working within the confines of maximum permitted retaining wall heights.

As the natural slope of the property is from the west to the east, the retaining walls will commence along the north and south parcel lines and extend across the entire length of the west parcel line. As shown on the contour map on Appendix 8, the western portions of the panhandle lots significantly slope; thus, some form of a retaining wall will be required between the lots. The south adjacent lot (4270 - 20 Street NE) already has a new house and a retaining wall, built out of the same rock as with this proposal. Therefore, this retaining wall will fit in well with neighbouring properties and will provide stability to the slope between the lots to the west and east.

Due to the topography of Salmon Arm, there are many residential neighbourhoods built on steep slopes and construction of retaining walls is a common approach to creating level backyards in residential neighbourhoods such as this. Although OCP Policy 8.3.22 suggests minimizing cut, fill and retaining walls on hillside areas, as well as the preparation of grading plans prior to servicing and construction, this is the first retaining wall variance application for this neighbourhood and the neighbouring property to the south was able to achieve a level backyard, not going over the maximum permitted height of 2.0 m.

#### CONCLUSION

)

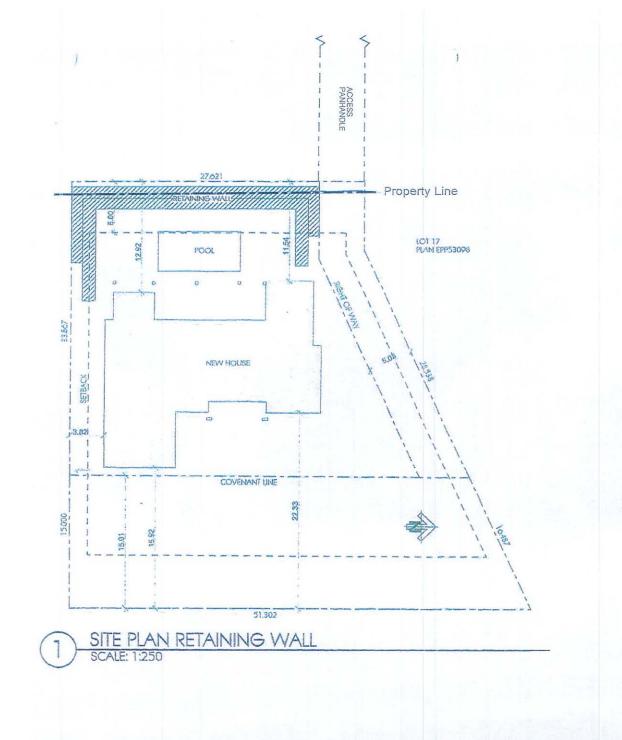
Although the applicant is asking for a significant height variance for the retaining walls, the walls will conform and fit in well with existing retaining walls on neighbouring properties. Staff feel that there are unique site specifics such as the topography and the restrictive no build covenant which justify this variance request.

Denise Ackerman Planner, Development Services Department

Key'n Pearson, MCIP, RPP Director of Development Services



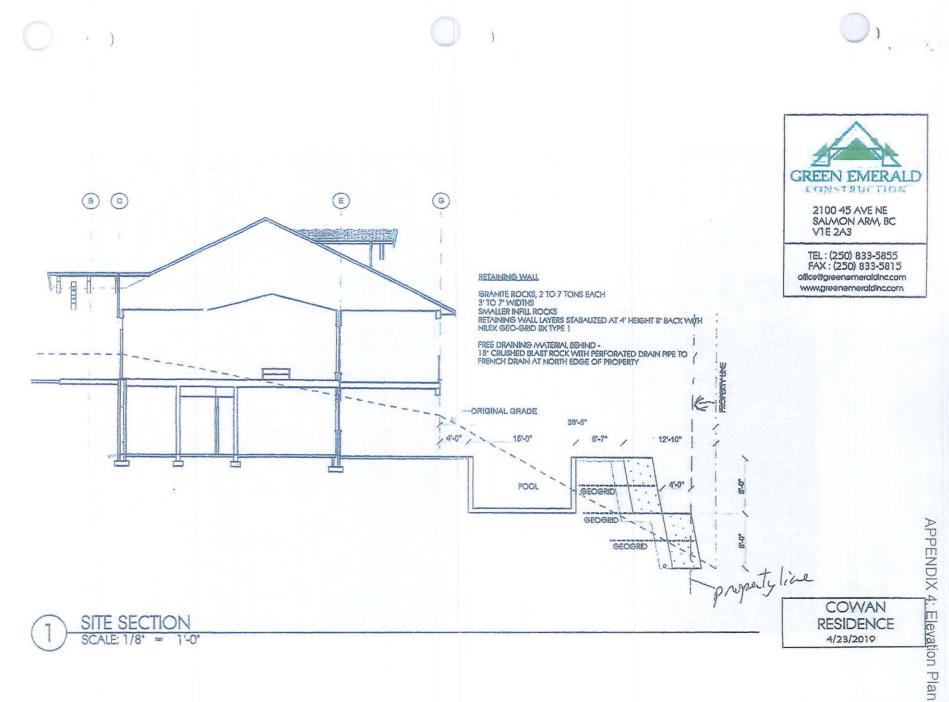







COWAN RESIDENCE 4/23/2019

APPENDIX 3: Site Plan






View looking west towards 20<sup>th</sup> Street NE



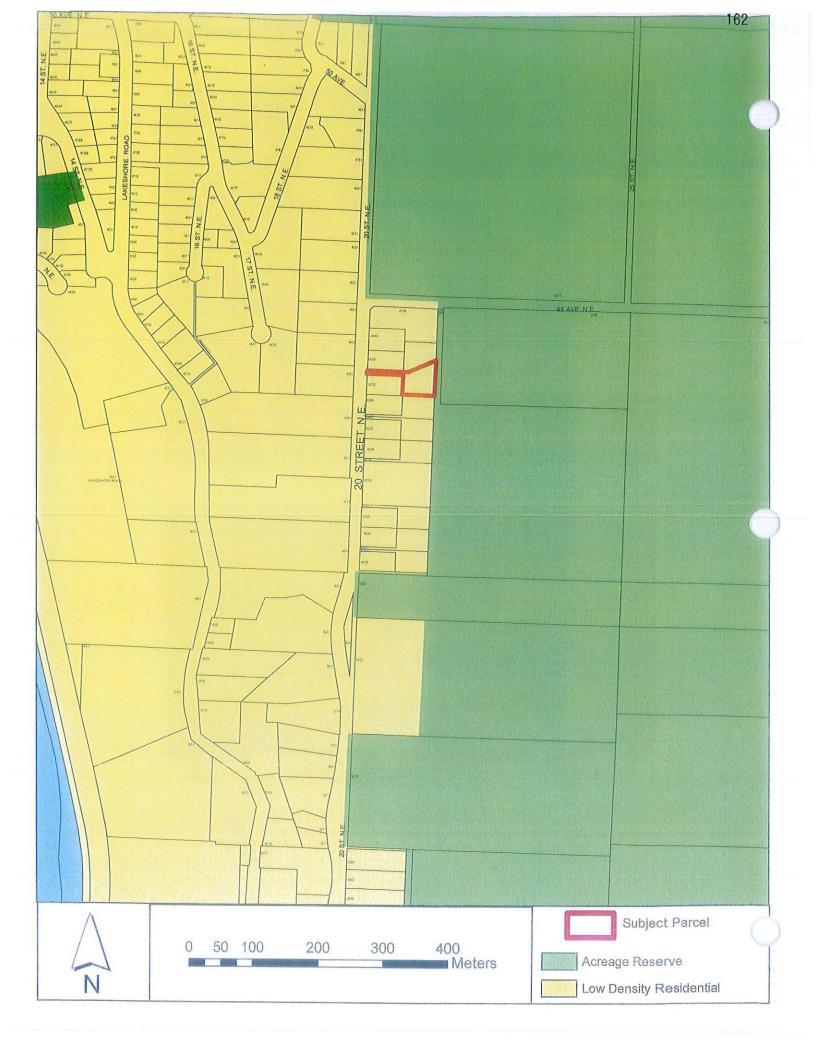
View looking southeast

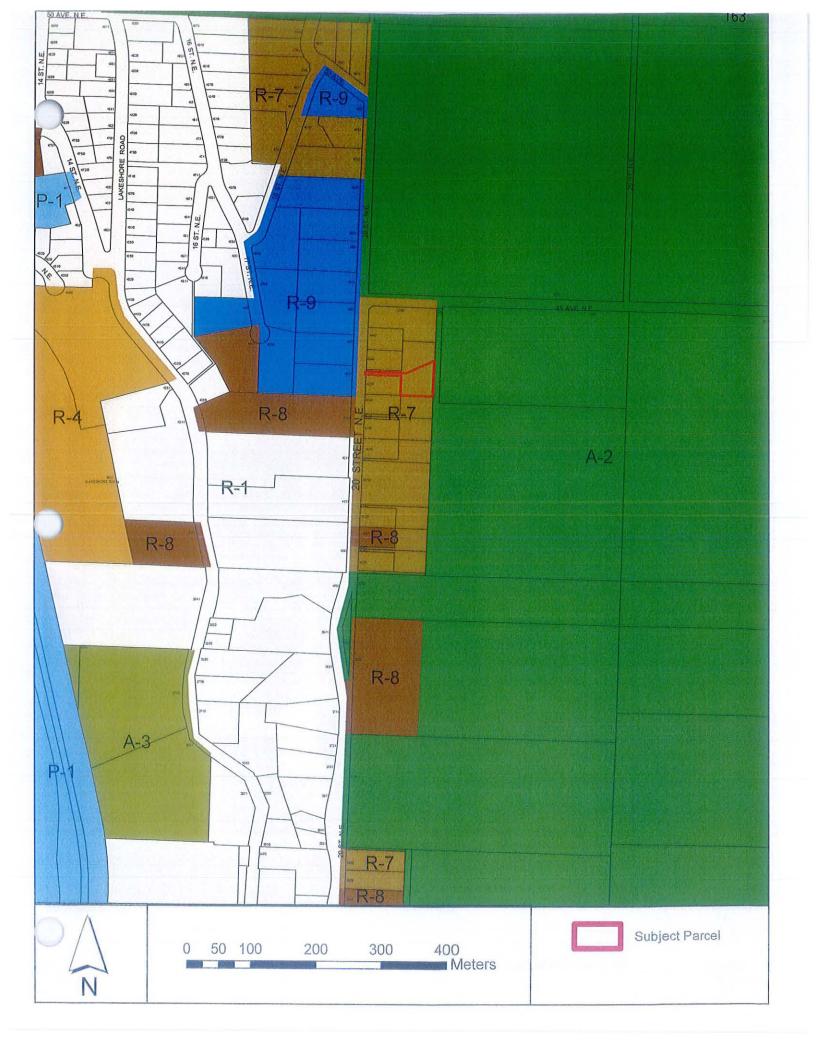


View of retaining wall under construction along property line



View of property to the south of the subject property







#### CITY OF SALMON ARM NOTICE OF PUBLIC HEARING

Notice is hereby given that the Council of the City of Salmon Arm will hold a Public Hearing in the Council Chambers at City Hall, 500 – 2 Avenue NE, Salmon Arm, British Columbia, on Monday, August 12, 2019 at 7:00 p.m.

#### Proposed Amendment to Zoning Bylaw No 2303:

**Rezone** Lot 1, Section 14, Township 20, Range 10, W6M, KDYD, Plan EPP47149 from R-1 (Single Family Residential Zone) to R-8 (Residential Suite Zone).

Civic Address: 741 2 Avenue NE

Location: Northeast of the intersection of 4 & 6 Street NE and 2 Avenue/West of 8 Street NE

Present Use: Vacant land

Proposed Use: Single family dwelling with suite

Owner/Applicant: Gagnon, G. R. & Morgan, K.

Reference: ZON-1151/ Bylaw No. 4346



The files for the proposed bylaws are available for inspection between the hours of 8:30 a.m. and 4:00 p.m., Monday through Friday, excluding holidays from July 30 to August 12, 2019 both inclusive, in the office of the Corporate Officer at City Hall, 500 - 2 Avenue NE.

Those who deem their interest affected by the proposed bylaws are urged to review the file available in the Development Services Department (or telephone 250-803-4010) to obtain the facts of the proposal prior to the Public Hearing.

Erin Jackson, Director of Corporate Services

### CITY OF SALMONARM

| To: | His Worship Mayor Harrison and Members of Council |
|-----|---------------------------------------------------|
|-----|---------------------------------------------------|

Date: July 8, 2019

Subject: Zoning Bylaw Amendment Application No. 1151

Legal: Lot 1, Section 14, Township 20, Range 10, W6M, KDYD, Plan EPP47149 Civic: 741 – 2 Avenue NE Owner/Applicant: G.R. Gagnon & K. Morgan

#### MOTION FOR CONSIDERATION

- THAT: a bylaw be prepared for Council's consideration, adoption of which would amend Zoning Bylaw No. 2303 by rezoning Lot 1, Section 14, Township 20, Range 10, W6M, KDYD, Plan EPP47149 from R-1 (Single Family Residential Zone) to R-8 (Residential Suite Zone);
- AND THAT: Final Reading of the Zoning Amendment Bylaw be withheld subject to Ministry of Transportation and Infrastructure approval.

#### STAFF RECOMMENDATION

THAT: The motion for consideration be adopted.

#### PROPOSAL

The subject parcel is located at 741 – 2 Avenue NE (Appendix 1 and 2). The proposal is to rezone the parcel from R-1 (Single Family Residential) to R-8 (Residential Suite) to permit a *secondary suite* within a *single family dwelling*.

#### BACKGROUND

The subject parcel is designated High Density Residential in the City's Official Community Plan (OCP) and zoned R-1 (Single Family Residential) in the Zoning Bylaw (Appendix 3 & 4). The subject parcel is located in a residential neighbourhood just bordering the commercial area along the Trans Canada Highway. There is presently one R-8 zoned parcel nearby and a number of R-4 (Medium Density Residential) zoned parcels within the vicinity of the subject parcel.

This property was created via a three lot subdivision in 2015 and parcel width variances were also issued to reduce the minimum parcel width from 14.0 m (45.9 ft) to 12.7 m (41.6 ft) for the three lots. The subject property is long and narrow, approximately 58 m (164 ft) long by 13 m (43 ft) wide with an area of approximately 0.18 acres. The subject parcel is currently vacant, see site photos in Appendix 5. The applicant wishes to build a house with a secondary suite on the lower floor. The suite is proposed to be  $89 \text{ m}^2$  (964 ft<sup>2</sup>), see Appendix 6. The plans indicate a double car garage and a driveway width of 7.3 m (24 ft). The minimum dimensions of a parking space are 5.8 m (19 ft) x 2.6 m (8.5 ft); thus, the driveway can easily accommodate two cars, in addition to the garage parking. Overall, the subject parcel meets the specifications to permit a *secondary suite* within the proposed R-8 zone.

#### Secondary Suites

Policy 8.3.25 of the OCP provides for the consideration of *secondary suites* in High Density Residential designated areas subject to compliance with the Zoning Bylaw and the BC Building Code.

ZON-1151

#### COMMENTS

Ministry of Transportation & Infrastructure

MOTI has granted preliminary approval.

Engineering Department

Only one 6 m wide access is permitted. Dedicated onsite parking for the secondary suite is required.

#### **Building Department**

BC Building Code will apply. No concerns with proposed zoning.

Fire Department

No concerns.

#### Planning Department

The proposed R-8 zoning of the subject parcel is consistent with the OCP and is therefore supported by staff. The site plan provided indicates that the R-8 Zone requirements can be met, including the provision of onsite parking. Any development of a *secondary suite* requires a building permit and is subject to meeting Zoning Bylaw and BC Building Code regulations.

Prepared by: Denise Ackerman Planner, Development Services

en

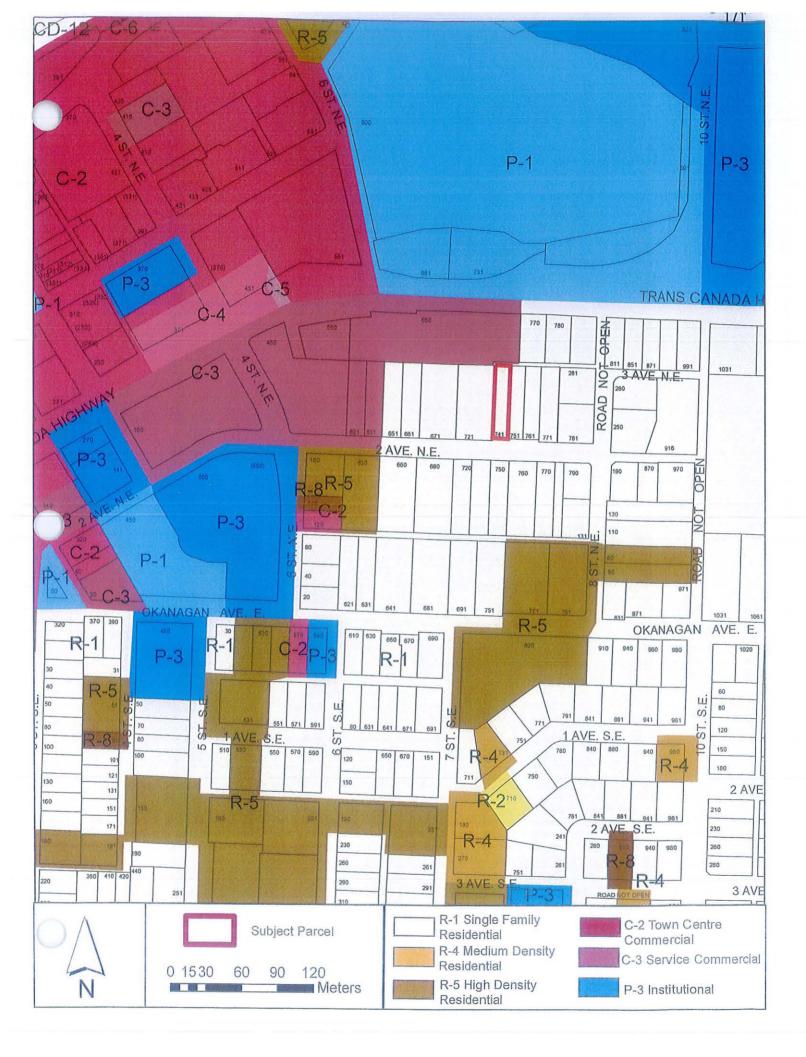
Reviewed by: Kevin Pearson, MCIP, RPP Director of Development Services

July 8, 2019









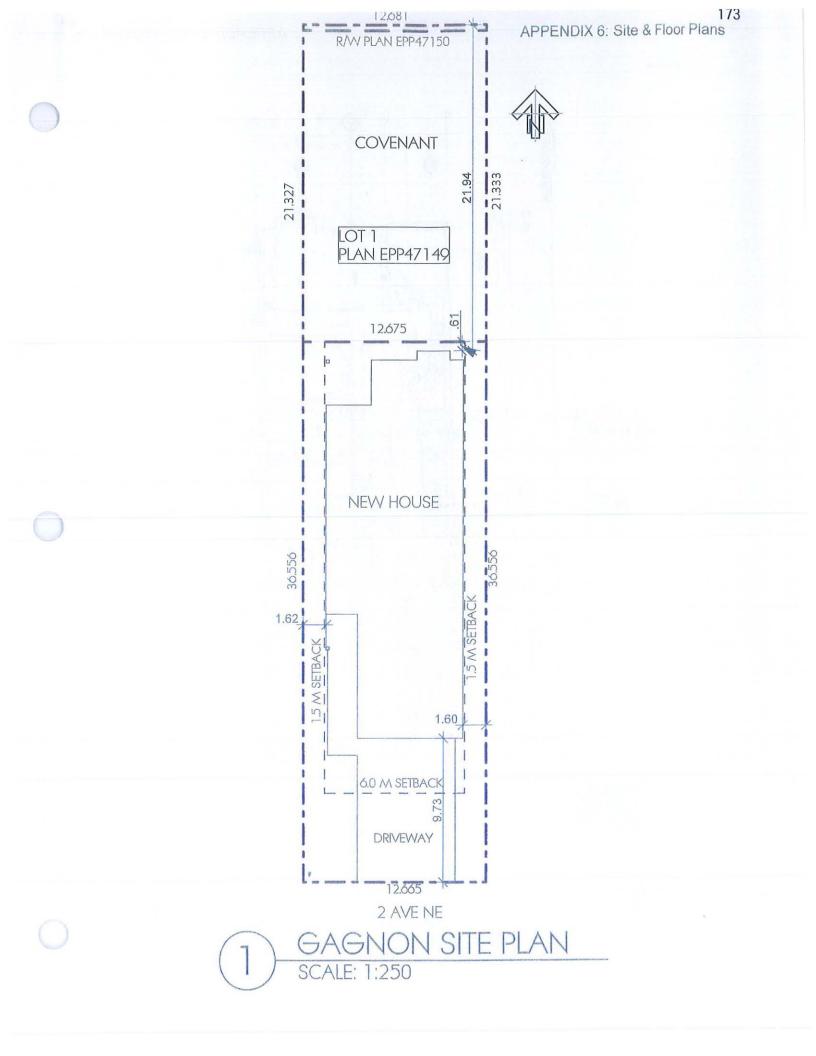
172



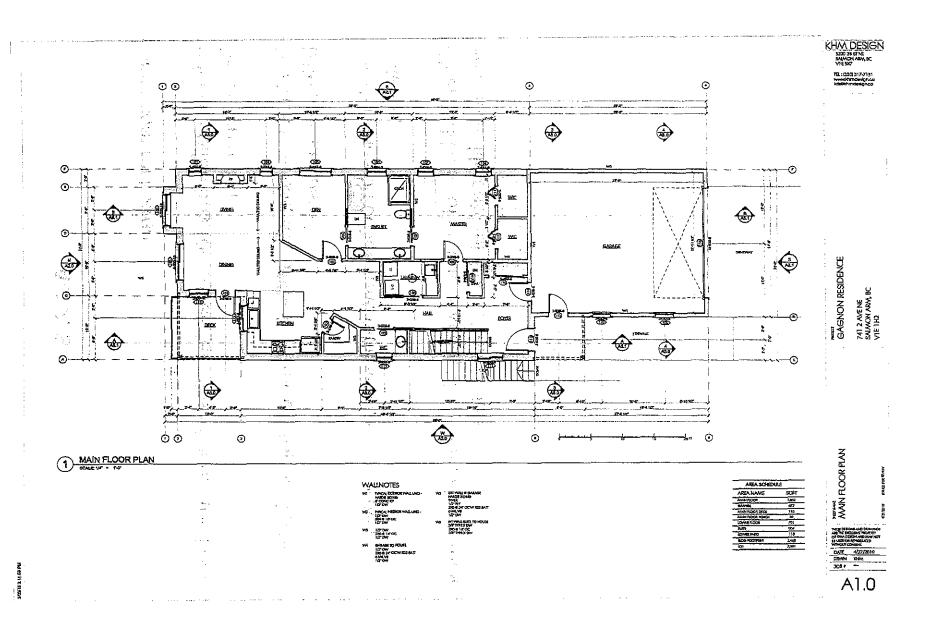
View facing north towards the rear parcel line.



View facing south towards the front parcel line.



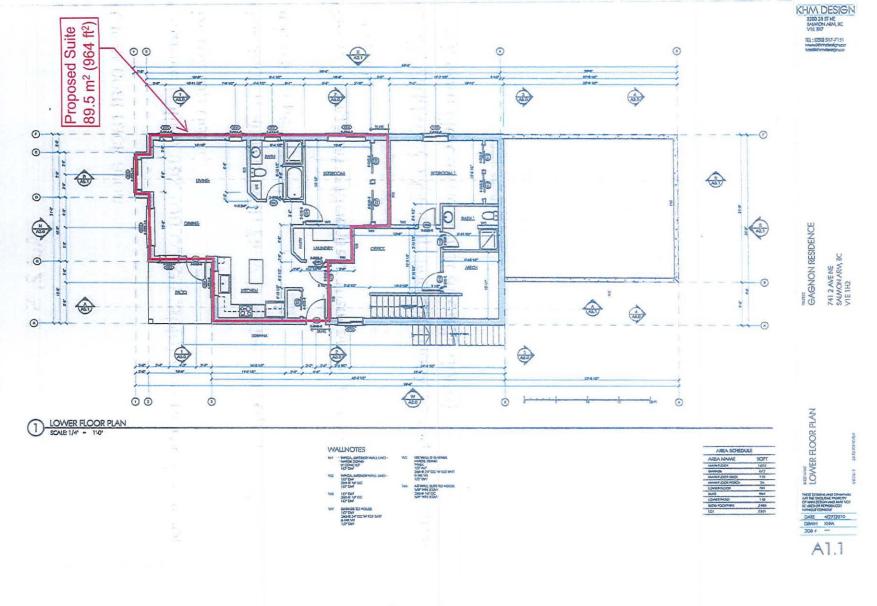
174 APPENDIX 6: Site & Floor Plans



.

1000

175 APPENDIX 6: Site & Floor Plans



Indies IN C SIVER

# 1/6

# THIS PAGE INTENTIONALLY LEFT BLANK

1.0.1

# CITY OF SALMON ARM

Date: August 12, 2019

Moved: Councillor

Seconded: Councillor

THAT: the bylaw entitled City of Salmon Arm Zoning Amendment Bylaw No. 4346 be read a third time.

[ZON-1151; Gagnon, G.R. & Morgan, K.; 741 - 2 Avenue NE; R-1 to R-8]

#### Vote Record

- □ Carried Unanimously
- $\Box$  Carried
- Defeated
- Defeated Unanimously Opposed:
  - □ Harrison
  - □ Cannon
  - Eliason
  - 🗆 Flynn
  - □ Lavery
  - □ Lindgren
  - Wallace Richmond

# **CITY OF SALMON ARM**

## **BYLAW NO. 4346**

#### A bylaw to amend "District of Salmon Arm Zoning Bylaw No. 2303"

WHEREAS notice of a Public Hearing to be held by the Council of the City of Salmon Arm in the Council Chambers at City Hall, 500 – 2 Avenue NE, Salmon Arm, British Columbia, on 2010 at the hear of 700 mm and a state of the Luke 21 and August 7, 2010

, 2019 at the hour of 7:00 p.m. was published in the July 31 and August 7, 2019 issues of the Salmon Arm Observer;

AND WHEREAS the said Public Hearing was duly held at the time and place above mentioned;

NOW THEREFORE the Council of the City of Salmon Arm in open meeting assembled enacts as follows:

1. "District of Salmon Arm Zoning Bylaw No. 2303" is hereby amended as follows:

Rezone Lot 1, Section 14, Township 20, Range 10, W6M, KDYD, Plan EPP47149 from R-1 (Single Family Residential Zone) to R-8 (Residential Suite Zone), attached as Schedule "A".

#### 2. SEVERABILITY

If any part, section, sub-section, clause of this bylaw for any reason is held to be invalid by the decisions of a Court of competent jurisdiction, the invalid portion shall be severed and the decisions that it is invalid shall not affect the validity of the remaining portions of this bylaw.

#### 3. ENACTMENT

Any enactment referred to herein is a reference to an enactment of British Columbia and regulations thereto as amended, revised, consolidated or replaced from time to time.

#### 4. EFFECTIVE DATE

This bylaw shall come into full force and effect upon adoption of same.

# 5. CITATION

Ì

This bylaw may be cited as "City of Salmon Arm Zoning Amendment Bylaw No. 4346"

| READ A FIRST TIME THIS               | 22              | DAY OF                | July        | 2019        |
|--------------------------------------|-----------------|-----------------------|-------------|-------------|
| READ A SECOND TIME THIS              | 22              | DAY OF                | July        | 2019        |
| READ A THIRD TIME THIS               |                 | DAY OF                |             | 2019        |
| APPROVED PURSUANT TO SECTI<br>ON THE | ON 52 (3) (a) O | F THE TRANS<br>DAY OF | PORTATION A | ACT<br>2019 |

For Minister of Transportation & Infrastructure

ADOPTED BY COUNCIL THIS

DAY OF

2019

MAYOR

CORPORATE OFFICER

#### City of Salmon Arm Zoning Amendment Bylaw No. 4346



SCHEDULE "A"

 $\langle \cdot \cdot \rangle$ 

# CITY OF SALMON ARM

Date: August 12, 2019

Moved: Councillor Wallace Richmond

Seconded: Councillor Cannon

THAT: the Regular Council Meeting of August 12, 2019, be adjourned.

#### Vote Record

- Carried Unanimously
- □ Carried

•

- □ Defeated
- Defeated Unanimously Opposed:
  - Harrison
  - □ Cannon
  - Eliason
  - 🗆 Flynn
  - □ Lavery
  - □ Lindgren
    - □ Wallace Richmond

THIS PAGE INTENTIONALLY LEFT BLANK

)

# INFORMATIONAL CORRESPONDENCE - AUGUST 12, 2019

| 1.  | Building Department - Building Statistics - July 2019                                                          | Ν   |
|-----|----------------------------------------------------------------------------------------------------------------|-----|
| 2.  | Building Department – Building Permits – Yearly Statistics                                                     | Ν   |
| 3.  | A. Reid – email dated July 13, 2019 – New panhandling bylaw                                                    | Ν   |
| 4.  | A. Priefer – email dated July 14, 2019 – Bag ban                                                               | Ν   |
| 5.  | S. Campolin – email dated July 14, 2019 – Panhandling fines                                                    | Ν   |
| 6.  | D. Gregory – email dated July 17, 2019 – Salmon Arm approved \$50 fine for people                              | Ν   |
|     | sitting on sidewalks asking for money                                                                          |     |
| 7.  | A. Arcand – letter dated July 18, 2019 – Intersection at 3 <sup>rd</sup> Street South West and 5 <sup>th</sup> | А   |
|     | Avenue South West                                                                                              |     |
| 8.  | P. Martin – email dated July 18, 2019 – Sidewalk fines                                                         | Ν   |
| 9.  | M. and R. Moerike – letter dated July 26, 2019 – Letter of October 31, 2018                                    | Ν   |
| 10. | J. Funfer – email dated July 29, 2019 – Paper                                                                  | A   |
| 11. | A. Kirkpatrick – email dated July 29, 2019 – Accessibility not                                                 | A   |
| 12. | K. Spalding – email from August 5, 2019 – Canoe cottages                                                       | N   |
| 12. | P. McIntyre-Paul, Secretariat for the Sicamous-to-Armstrong Rail Trail Governance                              | N   |
| 10. | Advisory Committee and Technical Operational Committee c/o The Shuswap Trail                                   | 1 1 |
|     |                                                                                                                |     |
|     | Alliance – media release dated July 26, 2019 – Governance partners move planning and                           |     |
| 14  | technical consultation forward for Sicamous-to-Armstrong Rail Trail                                            | А   |
| 14. | G. Arsenault, Green Emerald Construction Inc. – email dated August 1, 2019 –                                   | A   |
| 1 7 | Regarding Utility Billing date after issuance of building permit (Policy 7.22)                                 | N   |
| 15. | A. Singh, UBCM President – letter dated July 22, 2019 – Gas Tax Agreement                                      | Ν   |
| 17  | Community Works Fund Payment                                                                                   | ът  |
| 16. | Dr. Sue Pollock, Dr. Karin Goodison, Dr. Silvina Mema, and Dr. Kamran                                          | Ν   |
|     | Golmohammadi, Medical Health Officer, Interior Health letter dated July 25, 2019 –                             |     |
|     | Heat and Smoke Community Planning                                                                              |     |
| 17. | G. Mandziuk, President and Chief Executive Officer, Thompson Okanagan Tourism                                  | А   |
|     | Association - letter dated July 16, 2019 - "Drive for Sustainability"                                          |     |
| 18. | R. Fraser, Mayor, District of Taylor to the Honourable Rob Fleming, Minister of                                | Ν   |
|     | Education - letter dated July 15, 2019 - Provincial Support for Libraries                                      | х т |
| 19. | L. Ackerman, Mayor, City of Fort St. John to the Honourable Rob Fleming, Minister of                           | Ν   |
|     | Education – letter dated July 15, 2019 – Provincial Support for Libraries                                      |     |
| 20. | M. O'Halloran, Deputy Corporate Officer, Municipality of North Cowichan - letter                               | Ν   |
|     | dated July 15, 2019 – UBCM Resolution – Regional Management of Forestry                                        |     |
| 21. | B. Beamish, Mayor, Town of Gibsons to the Honourable Rob Fleming, Minister of                                  | Ν   |
|     | Education – letter dated July 16, 2019 – Provincial Support for Libraries                                      |     |
| 22. | L. Michetti, Mayor, Corporation of the Village of Pouce Coupe to the Honourable Rob                            | Ν   |
|     | Fleming, Minister of Education – letter dated July 19, 2019 – Provincial Support for                           |     |
|     | Libraries                                                                                                      |     |
| 23. | L. Hall, Mayor, City of Prince George to the Honourable Rob Fleming, Minister of                               | Ν   |
|     | Education – letter dated July 23, 2019 – Provincial Support for Libraries                                      |     |
| 24. | D. McKerracher, Mayor, District of Elkford to the Honourable Rob Fleming, Minister of                          | Ν   |
|     | Education – letter dated July 24, 2019 – Provincial Support for Libraries                                      |     |
| 25. | B. Dingwall, Mayor, City of Pitt Meadows - letter dated July 24, 2019 - District of West                       | Ν   |
|     | Vancouver Council Resolution regarding "Confirming Municipal Jurisdiction to                                   |     |
|     | Regulate Single-Use Items"                                                                                     |     |
|     |                                                                                                                |     |

| N = No Action Required | S = Staff has Responded |
|------------------------|-------------------------|
| A = Action Requested   | R = Response Required   |

- 26. B. Dingwall, Mayor, City of Pitt Meadows to the Honourable Rob Fleming, Minister of N Education– letter dated August 2, 2019 – City of Victoria's resolution requesting provincial support for libraries
- 27. British Columbia Utilities Commission letter dated August 1, 2019 British Columbia N Utilities Commission – An Inquiry into the Regulation of Municipal Energy Utilities – Regulatory Timetable Establishment

S = Staff has Responded R = Response Required

# CITY OF SALMONARM

## CITY OF SALMON ARM BUILDING DEPARTMENT REPORT JULY 2019

#### LAST YEAR (2018) CURRENT MONTH YEAR-TO-DATE

CURRENT YEAR (2019) CURRENT MONTH YEAR-TO-DATE

|    |                                         | NO.        | VALUE     | NO.    | VALUE      | NO. | VALUE     | NO.   | VALUE      |
|----|-----------------------------------------|------------|-----------|--------|------------|-----|-----------|-------|------------|
| 1  | New Single Family Dwellings             | 1 <u>4</u> | 4,430,000 | 79     | 25,346,999 | 6   | 2,620,000 | 28    | 9,740,000  |
| 2  | Misc. Additions etc. to SFD's           | 9          | 276,000   | 67     | 2,520,084  | 13  | 640,738   | 53    | 2,323,038  |
| 3  | New Single Family Dwellings with suites |            |           |        |            | 5   | 1,570,000 | 11    | 4,018,000  |
| 4  | New Secondary/Detached Suites           |            |           |        |            | 3   | 35,000    | 9     | 569,600    |
| 5  | New Modulars/MH's (Factory Built)       |            | -         | 6      | 1,270,000  | н   | -         | 5     | 1,160,000  |
| 6  | Misc. Additions etc. to Modulars/MH's   |            |           | 5      | 15,155     | 3   | 18,500    | 10    | 66,770     |
| 7  | MFD's (# Units)                         | 2 (7)      | 1,400,000 | 8 (27) | 4,700,000  |     | -         | 1 (2) | 500,000    |
| 8  | Misc. Additions etc. to MFD's           |            |           | 1      | 1,500      | 3   | 124,600   | 7     | 230,600    |
| 9  | New Commercial                          |            |           | -      | -          | -   | _         | 2     | 6,460,000  |
| 10 | Misc. Additions etc. to Commercial      | 2          | 670,000   | 9      | 831,800    | 3   | 18,300    | 13    | 372,853    |
| 11 | New Industrial                          | 1          | 245,000   | 5      | 545,000    | -   | -         | 3     | 3,343,998  |
| 12 | Misc. Additions etc. to Industrial      |            | -         | 4      | 2,067,000  |     | <u> </u>  | 3     | 1,285,000  |
| 13 | New Institutional                       | <u> </u>   |           | 1      | 100,000    |     | <u> </u>  | 2     | 586,033    |
| 14 | Misc. Additions etc. to Institutional   | 1          | 5,000     | 3      | 49,000     | 1   | 5,000     | 5     | 136,000    |
| 15 | Signs                                   | 6          | 25,665    | 23     | 93,874     | 5   | 55,550    | 27    | 241,389    |
| 16 | Swimming Pools, Pool Buildings          | -          |           |        |            |     |           | 1     | 70,000     |
| 17 | Demolitions                             |            |           | 5      |            | 3   |           | 14    |            |
| 18 | Temporary Trailers, A & B Permits       |            |           | 5      |            | -   | -         | 2     | -          |
| 19 | Misc. Special Inspections, etc.         | 2          | -         | 8      |            | 7   | -         | 26    | -          |
|    | TOTAL PERMITS ISSUED                    | 37         | 7,051,665 | 229    | 37,540,412 | 52  | 5,087,688 | 222   | 31,103,281 |

MFD's - Apartment, Row, Duplex, Strata (# of dwelling units created) Farm building values not included

| r    |                                                                                                                                                                                |            |            |            |            |            |            |            | ······     |            | ······     |            |
|------|--------------------------------------------------------------------------------------------------------------------------------------------------------------------------------|------------|------------|------------|------------|------------|------------|------------|------------|------------|------------|------------|
|      | BUILDING PERMITS - YEARLY           JAN         FEB         MAR         APR         MAY         JUNE         JULY         AUG         SEPT         OCT         NOV         DEC |            |            |            |            |            |            |            |            |            |            |            |
| 2001 | 585,500                                                                                                                                                                        | 11,938,550 | 12,265,250 | 12,842,790 | 13,534,790 | 14,712,550 | 16,330,650 | 17,717,625 | 19,031,075 | 19,895,255 | 21,318,855 | 21,458,195 |
| 2002 | 585,500                                                                                                                                                                        | 1,952,500  | 3,340,850  | 3,821,240  | 5,455,840  | 6,411,690  | 8,844,690  | 10,932,510 | 15,780,890 | 16,705,600 | 17,738,200 | 17,923,700 |
| 2003 | 130,110                                                                                                                                                                        | 920,780    | 2,974,020  | 4,486,120  | 5,993,320  | 13,294,120 | 15,555,250 | 17,937,005 | 20,318,920 | 22,000,340 | 24,005,740 | 24,782,360 |
| 2004 | 430,700                                                                                                                                                                        | 1,506,500  | 5,903,780  | 8,379,104  | 10,122,768 | 12,086,319 | 14,779,343 | 21,598,763 | 30,371,023 | 33,614,173 | 34,957,458 | 35,881,343 |
| 2005 | 1,072,000                                                                                                                                                                      | 2,269,650  | 4,344,750  | 6,806,152  | 12,110,482 | 28,031,457 | 29,985,585 | 34,743,645 | 37,600,445 | 42,915,856 | 45,525,611 | 47,576,746 |
| 2006 | 815,550                                                                                                                                                                        | 3,224,468  | 8,012,449  | 11,501,929 | 16,084,809 | 20,066,533 | 23,714,194 | 26,370,890 | 36,479,806 | 37,278,358 | 42,332,995 | 43,077,170 |
| 2007 | 1,531,087                                                                                                                                                                      | 3,901,669  | 16,148,674 | 22,413,118 | 27,232,134 | 32,401,472 | 35,657,297 | 42,829,750 | 51,945,799 | 55,703,387 | 65,885,802 | 66,289,555 |
| 2008 | 1,797,604                                                                                                                                                                      | 4,203,429  | 12,947,058 | 27,647,379 | 33,857,533 | 36,582,025 | 39,759,375 | 42,395,454 | 45,412,474 | 50,699,301 | 53,383,541 | 53,522,880 |
| 2009 | 409,369                                                                                                                                                                        | 864,839    | 2,039,460  | 5,207,311  | 6,763,615  | 7,800,085  | 9,677,455  | 11,579,746 | 18,882,737 | 20,713,554 | 23,523,664 | 24,337,664 |
| 2010 | 1,518,563                                                                                                                                                                      | 2,708,062  | 5,931,546  | 10,081,816 | 12,260,236 | 13,526,546 | 16,597,121 | 18,790,511 | 19,848,804 | 21,174,632 | 22,953,692 | 27,249,702 |
| 2011 | 568,645                                                                                                                                                                        | 2,003,976  | 5,063,837  | 7,449,773  | 9,471,416  | 11,761,850 | 12,794,028 | 14,222,970 | 18,194,801 | 19,682,061 | 30,563,013 | 31,934,415 |
| 2012 | 2,189,660                                                                                                                                                                      | 3,128,562  | 4,794,040  | 6,337,260  | 10,000,544 | 12,120,246 | 17,883,185 | 24,375,078 | 26,118,787 | 26,493,820 | 28,130,500 | 28,666,430 |
| 2013 | 881,740                                                                                                                                                                        | 1,440,110  | 13,907,060 | 15,814,195 | 17,433,454 | 20,194,778 | 23,204,628 | 24,180,485 | 26,567,302 | 29,195,224 | 30,890,086 | 31,231,349 |
| 2014 | 665,304                                                                                                                                                                        | 2,806,404  | 8,075,941  | 20,789,869 | 27,574,834 | 29,877,686 | 33,456,523 | 41,971,923 | 42,784,769 | 44,804,191 | 46,460,471 | 47,707,993 |
| 2015 | 1,172,285                                                                                                                                                                      | 1,853,539  | 3,894,754  | 6,750,389  | 8,575,425  | 18,388,180 | 20,475,407 | 26,442,225 | 29,143,303 | 31,248,595 | 35,417,465 | 37,368,595 |
| 2016 | 1,268,865                                                                                                                                                                      | 2,298,280  | 4,987,625  | 8,904,610  | 12,253,660 | 16,279,464 | 19,265,124 | 23,811,029 | 29,823,014 | 36,084,949 | 40,154,959 | 41,418,659 |
| 2017 | 1,183,280                                                                                                                                                                      | 2,841,725  | 7,219,495  | 11,761,657 | 18,136,656 | 23,823,576 | 30,793,243 | 36,066,891 | 52,130,226 | 59,858,542 | 63,366,686 |            |
| 2018 | 1,970,104                                                                                                                                                                      | 3,943,104  | 10,028,787 | 14,363,122 | 20,252,322 | 30,488,747 | 37,540,412 | 40,421,060 | 55,689,215 | 59,634,580 | 64,988,531 | 66,797,572 |
| 2019 | 6,060,645                                                                                                                                                                      | 6,835,345  | 10,699,845 | 18,074,843 | 22,220,523 | 26,015,593 | 31,103,281 |            |            |            |            |            |

.

1

| From:    | noreply@civicplus.com                                                                                                                       |
|----------|---------------------------------------------------------------------------------------------------------------------------------------------|
| Sent:    | Saturday, July 13, 2019 6:50 PM                                                                                                             |
| То:      | Alan Harrison; Chad Eliason; Debbie Cannon; Kevin Flynn; Louise Wallace-Richmond; Sylvia Lindgren; Tim Lavery; Carl Bannister; Erin Jackson |
| Subject: | Online Form Submittal: Mayor and Council                                                                                                    |

# Mayor and Council

| First Name                 | Anna-Maria                                                                                                                                                                                                                                                                                                                                                                                                                                                                                                                                                                                                          |  |  |  |  |
|----------------------------|---------------------------------------------------------------------------------------------------------------------------------------------------------------------------------------------------------------------------------------------------------------------------------------------------------------------------------------------------------------------------------------------------------------------------------------------------------------------------------------------------------------------------------------------------------------------------------------------------------------------|--|--|--|--|
| Last Name                  | Reid                                                                                                                                                                                                                                                                                                                                                                                                                                                                                                                                                                                                                |  |  |  |  |
| Address:                   | Terraces on Broadview                                                                                                                                                                                                                                                                                                                                                                                                                                                                                                                                                                                               |  |  |  |  |
| Return email address:      | · · ·                                                                                                                                                                                                                                                                                                                                                                                                                                                                                                                                                                                                               |  |  |  |  |
| Subject:                   | New panhandling bylaw                                                                                                                                                                                                                                                                                                                                                                                                                                                                                                                                                                                               |  |  |  |  |
| Body                       | I am absolutely disgusted by the recent passing of a bylaw to<br>institute a \$50 fine for panhandling. If someone is relying on<br>panhandling to make ends meet (often just to eat, since our<br>housing prices are so steep they are likely homeless) it is cruel<br>to remove their source of income and heartless to charge them<br>a fine on top of that. If homeless people and panhandlers are a<br>problem for the city, there should be initiatives to provide<br>cheaper housing and more support for the local food bank.<br>Thank you Councillor Lindgren for voting against this disgusting<br>bylaw. |  |  |  |  |
| Would you like a response: | No                                                                                                                                                                                                                                                                                                                                                                                                                                                                                                                                                                                                                  |  |  |  |  |

#### Disclaimer

Written and email correspondence addressed to Mayor and Council may become public documents once received by the City. Correspondence addressed to Mayor and Council is routinely published within the Correspondence Section of Regular Council Agendas.



| From:<br>Sent: | noreply@civicplus.com<br>Sunday, July 14, 2019 9:35 PM                                         |
|----------------|------------------------------------------------------------------------------------------------|
| To:            | Alan Harrison; Chad Eliason; Debbie Cannon; Kevin Flynn; Louise Wallace-Richmond; Sylvia       |
| Subject:       | Lindgren; Tim Lavery; Carl Bannister; Erin Jackson<br>Online Form Submittal: Mayor and Council |

# Mayor and Council

| First Name                 | Amanda                                                                                                                                           |  |  |  |  |
|----------------------------|--------------------------------------------------------------------------------------------------------------------------------------------------|--|--|--|--|
| Last Name                  | Priefer                                                                                                                                          |  |  |  |  |
| Address:                   | 187 okanagan ave SE                                                                                                                              |  |  |  |  |
| Return email address:      | · · · · · · · · · · · · · · · · · · ·                                                                                                            |  |  |  |  |
| Subject:                   | Bag ban                                                                                                                                          |  |  |  |  |
| Body                       | Please read the following article.<br>https://www.msn.com/en-ca/news/canada/victorias-plastic-bag-<br>ban-quashed-by-bc-court/ar-AAEc4lw?ocid=sf |  |  |  |  |
| Would you like a response: | Yes                                                                                                                                              |  |  |  |  |

#### Disclaimer

Written and email correspondence addressed to Mayor and Council may become public documents once received by the City. Correspondence addressed to Mayor and Council is routinely published within the Correspondence Section of Regular Council Agendas.

| From:    | noreply@civicplus.com                                                                                                                       |
|----------|---------------------------------------------------------------------------------------------------------------------------------------------|
| Sent:    | Sunday, July 14, 2019 6:26 PM                                                                                                               |
| То:      | Alan Harrison; Chad Eliason; Debbie Cannon; Kevin Flynn; Louise Wallace-Richmond; Sylvia Lindgren; Tim Lavery; Carl Bannister; Erin Jackson |
| Subject: | Online Form Submittal: Mayor and Council                                                                                                    |

# Mayor and Council

| First Name                 | Sarah                                                                                                                                                                                                                                                                          |  |  |
|----------------------------|--------------------------------------------------------------------------------------------------------------------------------------------------------------------------------------------------------------------------------------------------------------------------------|--|--|
| Last Name                  | Campolin                                                                                                                                                                                                                                                                       |  |  |
| Address:                   | 13555 Surrey BC                                                                                                                                                                                                                                                                |  |  |
| Return email address:      |                                                                                                                                                                                                                                                                                |  |  |
| Subject:                   | Panhandling fines                                                                                                                                                                                                                                                              |  |  |
| Body                       | What gives you the right to fine people who are simply doing<br>what they need to do to survive? The new panhandling fines<br>target the most vulnerable people and will do absolutely<br>nothing to curb homelessness. Disgusting. You should be so<br>ashamed of yourselves. |  |  |
| Would you like a response: | Yes                                                                                                                                                                                                                                                                            |  |  |

#### Disclaimer

Written and email correspondence addressed to Mayor and Council may become public documents once received by the City. Correspondence addressed to Mayor and Council is routinely published within the Correspondence Section of Regular Council Agendas.

| From:<br>Sent:<br>To: | noreply@civicplus.com<br>Wednesday, July 17, 2019 7:15 PM<br>Alan Harrison; Chad Eliason; Debbie Cannon; Kevin Flynn; Louise Wallace-Richmond; Sylvia<br>Lindgren; Tim Lavery; Carl Bannister; Erin Jackson |
|-----------------------|-------------------------------------------------------------------------------------------------------------------------------------------------------------------------------------------------------------|
| Subject:              | Online Form Submittal: Mayor and Council                                                                                                                                                                    |

# Mayor and Council

| First<br>Name               | Darren                                                                         |
|-----------------------------|--------------------------------------------------------------------------------|
| Last<br>Name                | Gregory                                                                        |
| Address:                    | 5474 Cory Road                                                                 |
| Return<br>email<br>address: |                                                                                |
| Subject:                    | Salmon Arm approves \$50 fine for people sitting on sidewalks asking for money |
| Body                        | Darren Gregory                                                                 |
|                             | 5474 Cory Road                                                                 |
|                             | Wynndel BC, V0B2N1                                                             |

July 17th, 2019

Mr. Greg Kyllo, MLA-Shuswap Parliament Buildings Victoria, BC V8V 1X4 Email: greg.kyllo.MLA@leg.bc.ca

Sir:

The idea of fining the vulnerable in Salmon Arm, prompts this response. As you are MLA for the region, I feel it's incumbent upon you to publicly respond to this travesty by supporting those in the streets over the callous in the community that would demand such a thing of impoverished human beings.

How's this punishing the vulnerable thing we have running now in BC working out?

I'm sick to death of those we've allowed into seats of power taking steps like this, only serving to continue victim-blaming those we've tossed to that curb as a society in BC on the whole.

https://www.cbc.ca/news/canada/british-columbia/salmon-arm-council-approve-50-dollar-fine-sitting-street-

1.5207277?fbclid=IwAR3RAktfC9s7jjTChbPhOXVf19sivHYsXMVQJsbmMui9g7REQuh3tH\_uGts

Both the Elected and those we EMPLOY as public servants, municipal, Provincial, and Federal, alongside public citizens who from armchairs dictate towards those in the streets as though we're dogs, can't continue to pursue the tactics that we know are a failing as much as the total failing of social and drug policy in Canada has been.

Do you, sir, know the root causes of this problem?

If so-great. If not? Why not?

Do we get our money's worth as taxpayers from this bunch? Those leaders we elect and those we allowed reign in the public service who created the inept policies that have taken us to the state we're now together as a Province stuck with?

Not even close.

Our Public Service is responsible for drafting, implementing, monitoring, adjusting, and informing us on public policy.

In BC, under past Right-Wing rule, this situation was allowed to unravel and our paid public servants and those we've elected to represent us (all of us) generated the outcomes over 2 decades that we're seeing as problems in our space today.

How's that working out for us? For those who now have to put a CUP down on the sidewalk to get a dime or two, I'd say, it's not working out at all.

We've become at the level of governance a twisted society that PROMOTES the early death of our most vulnerable.

Yes, PROMOTES the early death of those we throw-away.

What's that called?

What's the outcome of the past twenty years in BC called, if we're being truthful about

#### ourselves?

"Genocide by attrition occurs when a group is stripped of its human rights, political, civil and economic. This leads to deprivation of conditions essential for maintaining health, thereby producing mass death."

https://cdn2.sph.harvard.edu/wp-content/uploads/sites/125/2014/03/4-Fein.pdf

I'll say it: WE'RE BEING CULLED.

Why the hell the phones aren't ringing off-of the BC Government walls over this-astounds me.

In March, advocates like myself presented the above as a concern to the United Nations Enable Program.

They did not leave behind the "G" word in the final statement that the Special Rapporteur for Disability left for us all to mull-over.

But she saw where our psycho-socially disabled are being let down-and that includes the reality that our prisons are full to the rafters with those of us who have ended up disabled with our psycho-social mental health conditions-some of us falling from a greater height than most would think.

I'm a former BC social service worker and former BC paramedic.

I'm one of the lucky of us (First Responders). I may be stricken and still dysfunctional due to PTSD, Depression, and SUD that went untreated for far too long: But the experience has taught me the hard way about the ways and means of governance.

And the lessons are ugly lessons. In my own life, as with the lives of those in the streets in Salmon Arm, I've had to accept that those we elect and those we employ in governments don't have our backs-only their own.

I was never compensated for work-caused PTSD as a paramedic.

I ended up on assistance and I served, honourably, for 16 years. Now on CPP-Disability, I can assure you that I know many in this boat and none of us are responsible for putting ourselves today where we are.

Trauma issues are rampant in those we've discarded. RAMPANT.

I do not want pity personally from anyone.

But I will stand up for myself and others.

As, sir, should you.

I share to say: We're all, each one, that ONE bad thing coming at us in life from ending up

precisely where these folks being fined are now in Salmon Arm.

We, BC advocates, had to call on the United Nations to come to CANADA to be heard after YEARS of hoping to persuade a change in direction in public policy under rule of the Party you pledge allegience to, and under rule of those they planted into our public service who now hold the reigns of power as authoritarians far too-tightly.

We've had to learn the hard way, my fellow advocates and I and we tried. We really did.

We all took our cases to the highest levels allowed in BC:

Only to be met with, for me, over a decade of slammed doors and lack of care-even when First Responders started killing our selves (I survived my own suicide attempt in 2015).

"There but for the grace" people. "Can easily-too-easily Go I."

Neither Provincial Disability Benefits for those no longer able to work, nor our Canada Pension Plan provides an income that's enough to meet REAL costs of living.

I'm living by the grace off my Elder Mom. Eighty years old. Who's expected now to use HER retirement income to support herself, and well-over half of me financially.

There is something seriously wrong with that.

When she dies, heaven-now-forbid?

I'm that guy-overnight-with that cup.

Do the HEALTHY living among us TRULY believe that THEY could never end up here?

Ask all I've now met from the First Responder world who've ended up in the same predicament as me:

As citizens, we abuse these people.

We've representatives in government.

How many of us floating around on here besides myself and fellow advocates would dare write to the United Nations Human Rights people?

Only a handful of us were willing to do that.

And I did so because I'm sick of talking to slammed doors.

We've new politicians at the helm in BC. But have we kicked out of Victoria those who we employ as leaders in the public service who GENERATED all this mess?

NOPE.

They'll walk with impunity if they have their way into a cushy retirement, they think, sooner or later.

Not on this advocates watch now will they get away with this.

I'll drag them all to the Hague, one-by-one, myself if need be.

We had to call on the United Nations to be heard-the disabled in our Province.

PLEASE LET THAT SINK IN.

To protect our human rights, and to protect as healthy citizens with our insistence, those most vulnerable in the society:

Sir: This isn't about CHARITY

I fight for others because I'm living this nonsense alongside them now.

It's a frank act, or set of acts, of self-defense to support the social welfare of those who've not made it in the society. In fact, as a representative of the people:

This is your servants duty.

"Then they came for me? There was nobody left to fight."

https://www.ohchr.org/EN/NewsEvents/Pages/DisplayNews.aspx?NewsID=24481&LangID=E

If I were down and out today on the street with a cup in Salmon Arm and some twit came along, sanctioned to do so or otherwise, demanding that I pay a fine like this?

This is my response as it would be:

"I, Mr. psycho-socially disabled Canadian, fallen, yes, from grace as YOU (society) define that: I'm dying in the street right under your noses and you're not lifting a finger. GENOCIDE by ATTRITION. That's what you support."

Let THAT sink in.

Look up the penalty for participation in commission of a genocide in Canada.

And don't think for a second we're not complicit as public citizens.

And those BELOW those leading in the public service right now better wake up, because we're very serious as advocates as to how far we're willing to go now to deal deal with issues of violation of human rights: Don't think for a minute that those above will protect those working the front-lines for the BC Government.

Over 20 years? Past governence placed the weakest working front line out here for us to contend with, all blind to the reality that regardless of what their bosses might think:

It is these front-line workers, and your own duty, to protect the public PERSONALLY from vioations that cause harm.

Taking \$50 out of a cup for a fine from an impoverished disabled citizen?

Thus we called on the U.N. in March.

My further response to a fine, imposed by a twit bylaw minion, would be this as well:

"Fine me the Fifty. Take it out of the cup once there's enough in there to cover it."

"Until I get that much: Back off, and get out of my sunshine."

"It's all I have today to enjoy and right now? You're taking that away from me too."

"I was just doing my job and following orders of those above me."

Some in the front-lines and in your own position will perhaps try to use for a defense.

That hasn't been a valid defense, for International Courts, since the Eichmann trial outed that excuse for what it is.

Please stand with those on the streets with a cup.

We've stood for those making this hell for others in BC now long enough.

Regards,

Darren Gregory www.traumarecoverybc.com

Would Yes you like a response:

#### Disclaimer

Written and email correspondence addressed to Mayor and Council may become public documents once received by the City. Correspondence addressed to Mayor and Council is routinely published within the Correspondence Section of Regular Council Agendas.

**Dear Sirs** 

# RE: Intersection at 3<sup>rd</sup> Street South West and 5<sup>th</sup> Avenue South West

After visiting the information meeting at the Prestige in reference to the new at the corner of  $3^{rd}$  St. SW and  $5^{th}$  Ave. SW. it becomes apparent that some attention to the intersection might be worth considering. Various issues comes to attention – like traffic flows here, pedestrian cross walks, and signage to stop vehicles on  $5^{th}$  Ave.

The pedestrian flow along 5<sup>th</sup> Ave. SW is discontinued between the Okanagan (condo) and 3<sup>rd</sup> Street. This sidewalk is adjacent to the newly excavated property. There is good reason to address this sidewalk issue while the work is ongoing.

Traffic flow parallel to TCH and 10<sup>th</sup> make the Fifth Avenue corridor important to transportation in the South West Quadrant of Salmon Arm. The 3<sup>rd</sup> St. and 5<sup>th</sup> Ave. (SW) intersection has become busier in recent years. There is a total of one hundred and three existing properties (94 at Cambridge, one from alley behind CC1 and 8 residents from the Rockwood) adjacent to the intersection. And parking in front of the Roots & Blues building.

I look at the other cars coming onto the intersection from the north when I leave my home on  $3^{rd}$  Street and wait for the other driver to invite me to cross the intersection. If the intersection was a four way stop the traffic would flow better.


Because 3<sup>rd</sup> Street has no access to the west on TCH the commercial vehicles serving Centenoka Mall wanting to go west need to come to 5<sup>th</sup> Avenue to travel west. Stop signs at this intersection stopping traffic going east and going west would make it safer.

I hereby am asking that the city consider making 5<sup>th</sup> ave. and 3<sup>rd</sup> st. a 4 way stop intersection.

Yours sincerely,

Anthony Arcand

303 650 3<sup>rd</sup> street SW Salmon Arm B.C. V1E 1P6



| From:<br>Sent:<br>To: | noreply@civicplus.com<br>Thursday, July 18, 2019 10:06 AM<br>Alan Harrison; Chad Eliason; Debbie Cannon; Kevin Flynn; Louise Wallace-Richmond; Sylvia<br>Lindgren; Tim Lavery; Carl Bannister; Erin Jackson |
|-----------------------|-------------------------------------------------------------------------------------------------------------------------------------------------------------------------------------------------------------|
| Subject:              | Online Form Submittal: Mayor and Council                                                                                                                                                                    |


# Mayor and Council

| First Name                 | Pat                                                                                                                                                                                                                                                                                                                                           |
|----------------------------|-----------------------------------------------------------------------------------------------------------------------------------------------------------------------------------------------------------------------------------------------------------------------------------------------------------------------------------------------|
| Last Name                  | Martin                                                                                                                                                                                                                                                                                                                                        |
| Address:                   | 3640 Jackson Road Canyon B.C. V0B 1C1                                                                                                                                                                                                                                                                                                         |
| Return email address:      |                                                                                                                                                                                                                                                                                                                                               |
| Subject:                   | Sidewalk fines                                                                                                                                                                                                                                                                                                                                |
| Body                       | Your recent decision to fine people having to resort to<br>panhandling is heartless. You need to find a better way than<br>that. People need compassion and assistance. Be a leader in<br>that and not a "let them eat cake" advocate. I have always<br>loved Salmon Arm and this drastically changes my view of your<br>community. Thankyou. |
| Would you like a response: | Yes                                                                                                                                                                                                                                                                                                                                           |

#### Disclaimer

Written and email correspondence addressed to Mayor and Council may become public documents once received by the City. Correspondence addressed to Mayor and Council is routinely published within the Correspondence Section of Regular Council Agendas.

Mark and Reta Moerike 151-11 Street S.E. Salmon Arm, B.C. V1E 4J5



July 26, 2019

Dear Mayor A. Harrison and Council;

RE: Letter of October 31st, 2018

Hello,

Thank you for your follow-up on my letter of October 31<sup>st</sup>, 2018. I received two phone calls from City employees in early December 2018 and an in-person response by Councillor, Tim Lavery. All three were professional and kind.

In late January 2019, we received a letter in the mail indicating the City of Salmon Arm would be installing a catch basin in the alley between 10<sup>th</sup> and 11<sup>th</sup> Streets S.E.

In the spring 2019, a City crew installed a catch-up basin in the location designated by the City.

It is with great delight I report that this system is effective in managing the large pooling of water that was occurring in this area of the alley. Our neighbour is also thankful he no longer parks in deep mud after each rain storm.

Beyond the resolution of my water concern, I also wanted to take a moment to thank members of Council (with special gratitude to Tim Lavery) and the City of Salmon Arm for excellent handling of my concern. While I am a person that can be forthright, it is a rarity that I complain to the City about specific issues. Further contact will be unlikely, but at least I feel confident as a citizen of this fine city that concerns will be met with due diligence.

With gratitude,

molif "

Reta Moerike

-----Original Message-----From: Julie Funfer Sent: Monday, July 29, 2019 12:32 PM To: Caylee Simmons Subject: Paper

#### Hello!

The other day, I went into Healthy Spot Pet Nutrition & Supply and was informed that they must now charge for paper bags. I was quite upset, as this business has NEVER used plastic bags at the till and are a very environmentally aware company. I totally support the new ban on plastics and am a big fan of it, but I feel bad for SMALL businesses such as this that get punished for something they have always had in place (I say always, because I used to shop at their Vernon store). Is there no way to grandfather them in for something like this? The paper bags they use make great gift bags afterwards as their store logo is removable. I personally just return mine to their store. It's just too bad that the "plastic" ban effects those that never used them. If you've never been in there or met the owners, go see them (Andrea & John). Before we could do it here, they used to collect people's empty dog food bags and then pay to send them to a recycling centre that would take them so that they wouldn't end up in the land fill. They also use wind power. They really need to be commended on the efforts they ALREADY had in place.

Again- I'm in no way against the plastic bag ban- I LOVE IT. I love the new composting system too!! Kudos!!

Sincerely, Julie Funfer

Sent from my iPhone



------ Original message ------From: Anne Kirkpatrick Date: 2019-07-29 11:33 AM (GMT-08:00) To: Alan Harrison, Rob Niewenhuizen Subject: Accessibility...not

# Hello once again,

Have just returned from another distressing scenario at Blackburn Park - a woman struggling to maneuver her wheelchair along 5th St.SW, between the fairgrounds and Blackburn Park. Being forced to ride on the road behind parked cars and then having to twist through cement barriers to get around the speed bumps and negotiate rough gravel to regain the road, she did not like like she was having fun... <u>Should</u> <u>anyone have to endure such assaults to comfort, safety and dignity in</u> <u>this town!</u>

Upcoming provincial legislation will soon make such city-designed barriers to accessibility illegal. Our town is full of them, (don't get me started!) But as long as your priorities put accessibility well below dog parks, nothing will be done. Since both of you seem bright, charming and aware, we are absolutely mystified that you <u>intentionally</u> marginalize people who would benefit so much from so little.

You will no doubt have lots of reasons why a short path is far too great an undertaking this decade., (or why a shingle snafu means the picnic shelter will be further postponed?...). Whatever your sentiments and excuses, current reality and your lack of action or real plans is your real measure. Don't know monkeys from organ grinders but the buck stops with you two. ACT! Sincerely, Anne Kirkpatrick and friends

Wheelchair/walker view from 10th Ave sidewalk. Feel welcome yet?

Difficult even for unsteady strollers. Why ARE the barriers still there???

 $\left(11\right)$ 

Only wheelchair-accessible accessibility to the fairgrounds, alas the lock.

From: Karen Spalding Sent: August 5, 2019 12:34 AM To: Alan Harrison Subject: re: Canoe cottages

Hello Mayor Harrison

I hope the council stands by the commitment to have the cottages at Canoe removed. The owners will always resist loosing their cottage whether they receive more extensions or not. They have had plenty of notice this was going to occur and should not be able to drag it out forever. The buildings are an eye sore. Regardless of whether the city has the money currently to do something with the beach, as a resident I should be able to walk along the shoreline without feeling like a trespasser.

Karen Spalding









Media Release: July 26, 2019

# Governance partners move planning and technical consultation forward for Sicamous-to-Armstrong Rail Trail

The Shuswap - North Okanagan - Splatsin of the Secwepemc Nation, British Columbia -

Planning for the Sicamous-to-Armstrong Rail Trail continues to move forward with adoption of a communications plan and engagement of technical expertise at the recent Rail Trail Governance Advisory meeting on July 19th.

Technical Operational Committee staff members presented a communications plan that will include launch of a dedicated web page to post information updates, establishment of a simple and direct email contact, consultation with stakeholders along the corridor including agriculture, business, and private properties, and a series of public information sessions to be scheduled in the fall.

Advisory chair, Splatsin Kukpi7 (Chief) Wayne Christian spoke to the importance of engaging the public and good communications. "Let's learn from the lessons on the Okanagan Rail Trail related to planning ahead, and let's get out on the trail so we know what we are talking about with the public."

The fourteen member Sicamous-to-Armstrong Rail Trail Governance Advisory is made up of representatives from Splatsin of the Secwepemc Nation, the Columbia Shuswap Regional District, and the Regional District of North Okanagan, and includes the communities of Sicamous, Enderby, Armstrong, Spallumcheen Township, Salmon Arm, Lumby, and Coldstream. It is learning from and building on the success of the new Okanagan Rail Trail between Vernon and Kelowna.

The Technical Operational Committee also reported that the Shuswap Trail Alliance, who are coordinating the day-to-day administration of the project, have entered into a sub-consulting agreement with Urban Systems Limited to engage Thomas Simkins, Engineering Project Manager for the Okanagan Rail Trail. Simkins will act as lead Technical Design Consultant and Engineer-on-Record for the Sicamous-to-Armstrong project.

"The efficiencies and cost savings this provides the northern rail trail project is considerable," said Shuswap Trail Alliance Executive Director, Phil McIntyre-Paul. "Okanagan Rail Trail leadership are providing us with invaluable support and direction."

Technical planning for the rail trail includes assessments for First Nations archeological and cultural heritage values, geotechnical, rock scaling, water drainage, erosion, and environmental management, as well as structural, safety, road crossings, and agricultural considerations. Consultation with adjacent agricultural operators will be initiated this fall through the Agricultural Land Commission upon formal submission of an application from the Technical Committee.

1







Splatsin Kukpi7 (Chief) Wayne Christian, RDNO Chair Mayor Kevin Acton, and CSRD Chair Director Rhona Martin also formally signed the recently adopted Memorandum of Understanding between the Inter-Jurisdictional partners. The MoU outlines the three governments' commitment to work together, strengthen relationships, and ensure the linear integrity of the Sicamous-to-Armstrong Rail Trail is preserved.

"We at the RDNO board are very happy to have preserved such an important linear corridor and are extremely excited about how enthusiastic and energetic our partners are to see it being brought online for the further health of our citizens, as well as the health of our economy," said Lumby Mayor, Kevin Acton, Chair of the Regional District of North Okanagan. "People investing in this amazing opportunity will surely see the benefit in years to come."

The Governance Advisory also updated on fundraising efforts for the capital development. News on results of a major Federal-Provincial infrastructure grant application for the Rail Trail are still pending.

The Inter-Jurisdictional partners gratefully acknowledge the funding support of the Province of British Columbia's Rural Dividend Program for the planning and design phase of the rail trail project. The grant was also made possible through Economic Opportunity fund investments from CSRD Area E and the District of Sicamous on behalf of the inter-regional partners.

For more information on Shuswap Trails, the Sicamous-to-Armstrong Rail Trail, or to make a donation, visit <u>www.shuswaptrailalliance.com</u>.

#### Photo (see next page): Sicamous-to-Armstrong Rail Trail Strengthens Relationships and

**Communication** - CSRD Chair Director Rhona Martin (Area E), Splatsin Kukpi7 (Chief) Wayne Christian, and RDNO Chair Mayor Kevin Acton (Lumby), sign the recently adopted Sicamous-to-Armstrong Rail Trail Memorandum of Understanding. The MoU outlines the three governments' commitment to work together, strengthen relationships, and ensure the linear integrity of the Sicamous-to-Armstrong Rail Trail is preserved. Looking on (I. to r.) are RDNO Area F Director Denis Delisle, CSRD Area C Director Paul Demenok, Sicamous Mayor Terry Rysz, CSRD Area D Director Rene Talbot, Township of Spallumcheen Councilor Todd York, Enderby Councilor Tundra Baird, Armstrong Councilor Shirley Fowler, Coldstream Director Rick Fairbairn, and Splatsin Councilor Shawn Tronson.

For more information contact:

Phil McIntyre-Paul Secretariat for the Sicamous-to-Armstrong Rail Trail Governance Advisory Committee and Technical Operational Committee c/o The Shuswap Trail Alliance 250-804-1964 phil@shuswaptrails.com www.shuswaptrails.com









July 29, 2019 – CSRD Chair Director Rhona Martin (Area E), Splatsin Kukpi7 (Chief) Wayne Christian, and RDNO Chair Mayor Kevin Acton (Lumby), sign the recently adopted Sicamous-to-Armstrong Rail Trail Memorandum of Understanding, with members of the Rail Trail Governance Advisory looking on.

From: Green Emerald Construction
Sent: August-01-19 4:42 PM
To: Carl Bannister; Alan Harrison
Subject: Regarding Utility Billing date after issuance of building permit.

Dear Mayor and Council,

We ask that you revisit District of Salmon Arm Policy 7.22, regarding timing of water and sewer user fees after Building Permit Issuance.

Some of todays homes we build may take one year to eighteen months from date of permit to occupancy of the owner.

The policy states "Single Family Dwellings and Detached Housing Owners will be billed for annual utilities from the time the Occupancy Permit is issued or from a date four (4) months after the issuance of the building permit, whichever is first." This may have made sense long ago when houses were smaller and simpler but not anymore.

Some of the challenging lots in Salmon Arm may take four months just to prep the site for construction depending on weather. Larger Custom Homes built to the new building codes often take at least one year after that to get to final occupancy, and the sewer and water being used. The way the Policy is enforced, we are paying for a long period without using the services. Can that date be changed to a more reasonable period such as 10 months?


Thank you for considering this. Sincerely,

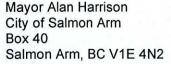
Gary Arsenault



Green Emerald Construction Inc.

2100 45th Ave. N.E. Salmon Arm, BC, V1E 2A3 Tel 250-833-5855 Fax 250-833-5815 office@greenemeraldinc.com www.greenemeraldinc.com July 22, 2019





Dear Mayor Alan Harrison:

#### RE: GAS TAX AGREEMENT COMMUNITY WORKS FUND PAYMENT

I am pleased to advise that UBCM is in the process of distributing the first Community Works Fund (CWF) payment for fiscal 2019/2020. An electronic transfer of \$1,226,999.42 is expected to occur within the next 30 days. These payments are made in accordance with the payment schedule set out in your CWF Agreement with UBCM (see section 4 of your Agreement). UBCM is also making an additional onetime payment towards CWF funding approved for disbursement by the Federal government under Budget 2019 to supplement the fiscal 2018/2019 allocation.

CWF is made available to eligible local governments by the Government of Canada pursuant to the Administrative Agreement on the Federal Gas Tax Fund in British Columbia. Funding under the program may be directed to local priorities that fall within one of the eligible project categories.

First CWF Payment: \$400,212.36 CWF One-Time Payment: \$826,787 Total EFT Transfer: \$1,226,999.42

Further details regarding use of CWF and project eligibility are outlined in your CWF Agreement and details on the Gas Tax Agreement can be found on our website at www.ubcm.ca.

For further information, please contact Gas Tax Program Services by e-mail at gastax@ubcm.ca or by phone at 250-356-5134.

Very best,

**Arjun Singh UBCM** President

CC: Chelsea Van de Cappelle, Chief Financial Officer



Union of BC



July 25, 2019

Dear Community Leaders and Staff Members,

The heat season had an early start this year and the probabilistic temperature forecast from Environment Canada indicates Western Canada will be facing above normal temperatures this summer<sup>1</sup>. The hottest time period is approaching and Interior Health has some recommendations that can prevent and reduce the negative health impacts of extreme heat.

Climate change has led to more drastic temperature shifts and overall increase in temperatures and several communities in the Interior of British Columbia are at risk for extreme heat events<sup>2</sup>. Community and individual adaptation can reduce health impacts of heat. Please consider this document as a guide to integrate heat related responses into your respective organizational activities and processes.

Environment and Climate Change Canada defines an **extreme heat event** for the Interior of British Columbia as two or more consecutive days with temperatures greater than or equal to 35°C with minimum overnight temperatures greater than or equal to 18°C. Additional factors, such as exposure to high humidity, direct sunlight and lack of wind, can compound stress on the body. Furthermore, the number of days heat lasts is a differentiating factor on injury caused by extreme heat; the strain on the body increases as heat days extend. Some groups are more susceptible to heat than others.

#### Who Is At Risk for Health Impacts of Heat

People most at risk of heat-related illness include:

- Older adults
- People who live alone or are socially isolated
- Infants and children
- People who are physically active outdoors
- People who work outdoors
- People with heart problems and breathing difficulties
- People on certain medications

It is important to know that everyone can be affected by extreme heat. Symptoms of heavy sweating, nausea, headache, general weakness, dizziness and fainting are early signs of heat illness. If milder symptoms of heat illness are experienced, relief from heat can reduce symptoms. Untreated, mild symptoms can quickly escalate to heat stroke, which is a medical emergency.

**Call 911** if you or a person you are caring for has high body temperature, confusion or is unconscious. If possible, move the individual to a cool and shaded environment and apply cool water to the skin.

#### Short Term Relief from Heat

There are some actions that you and your organization can take to prepare for this heat season. Identify air conditioned venues in your community that are accessible to the general public. These spaces can serve as short term "heat relief centers". Reach out to the owner/manager of the venue to explore the possibility of publicly identifying the space as a place to go if an extreme heat event is declared in the community.

INTERIOR HEALTH Office of the Medical Health Officers 505 Doyle Avenue Kelowna, BC VIY 0C5

<sup>&</sup>lt;sup>1</sup> <u>https://weather.gc.ca/saisons/image\_e.html?img=s234pfe1t\_m1\_cal&bc=prob</u> June, 2019

<sup>&</sup>lt;sup>2</sup> IPCC, 2014: Climate Change 2014: Impacts, Adaptation, and Vulnerability. Part A: Global and Sectoral Aspects. Contribution of Working Group II to the Fifth Assessment Report of the Intergovernmental Panel on Climate Change. Cambridge University Press, Cambridge, United Kingdom and New York, NY, USA, pp 1132.

Some examples of potential venues:

- Community and recreation centers
- Museums
- Libraries
- Shopping malls
- Movie theatres
- Swimming pools
- Parks with shaded areas
- Local businesses (coffee shops, restaurants)

It is also important to check on neighbours, older adults, children and others for signs of heat-related illness. Make sure they are staying cool and drinking enough water. Special attention should be given to those who are unable to leave their home due to illness or disabilities.

#### **Heat Information Resources**

The following resources have additional information that can help individuals and communities deal with health impacts of extreme heat.

| Heat and Health                                                                                                                                           | Description                                                                                                                    |
|-----------------------------------------------------------------------------------------------------------------------------------------------------------|--------------------------------------------------------------------------------------------------------------------------------|
| Health Canada → Extreme heat: Heat wave                                                                                                                   | Canadian climate change and extreme heat information.                                                                          |
| Health Canada → Brochure: <u>Protect yourself from</u><br>extreme heat                                                                                    | Heat related illness and actions individuals can take to prepare for extreme heat.                                             |
| Health Canada → <u>Fact sheet: staying healthy in the</u><br><u>heat</u>                                                                                  | 3 one-page infographics: "Signs and Symptoms",<br>"Who's at Risk" and "Safety Tips".                                           |
| Heat Alert Response Planning                                                                                                                              | Description                                                                                                                    |
| BCCDC → <u>Developing a Municipal Heat response plan:</u><br>a guide for medium sized municipalities                                                      | In-depth information on the development of a municipal heat response plan including pre-season preparation and implementation. |
| Regional Heat Alerts                                                                                                                                      | Description                                                                                                                    |
| Government of Canada → <u>Weather App</u>                                                                                                                 | Weather app for Android and IOS devices.                                                                                       |
| Government of Canada $\rightarrow$ <u>Public Weather Alerts for</u><br><u>Canada</u> and <u>How to use public weather alert maps and</u><br><u>tables</u> | Weather alerts across Canada; how to interpret the different weather alerts.                                                   |

#### Wildfires and Smoke Pollution

There are times when other natural events may occur at the same time as extreme heat events. The heat season is usually associated with wildfires due to lack of rain and hot temperatures that dry up vegetation. This creates the perfect conditions for wildfires and during wildfires, smoke pollution occurs.

Wildfire smoke is a mixture of gases and fine particles that can cause irritation of eyes, respiratory system, and worsening of heart and lung disease. The length of exposure to wildfire smoke, as well as a person's age and underlying health conditions, determine the health impact. Children, older adults and those with respiratory conditions or other chronic illness are at higher risk from the effects of wildfire smoke. More Emergency Information can be found on <u>Interior Health's Website</u>. Reducing exposure to wildfire smoke is the best way to protect health.

INTERIOR HEALTH Office of the Medical Health Officers 505 Doyle Avenue Kelowna, BC VIY 0C5

#### **Relief from Smoke Exposure**

Actions that the public can take to reduce smoke exposure:

- Keep windows and doors closed when possible
- When at home ensure that air conditioners are on recirculate
- Seek out public spaces with cleaner air (i.e. shopping malls, community centres)
- Limit your time outside
- Reduce physical activity: the harder you breathe, the more smoke you inhale

#### **Smoke Information Resources**

There are some actions that you and your organization can take to support your community to stay healthy during wildfire smoke events.

#### Know and be able to share current information on wildfires and health

| Wildfires and Health                                                                                                                  | Description                                                                                                                                                                                                                  |
|---------------------------------------------------------------------------------------------------------------------------------------|------------------------------------------------------------------------------------------------------------------------------------------------------------------------------------------------------------------------------|
| Wildfires and Your Health – HealthLink BC                                                                                             | Information and links to resources for before during and after a wildfire (incl. stress and trauma)                                                                                                                          |
| Wildfire Smoke Response Planning - BCCDC                                                                                              | In-depth information for the public with a number of fact sheets regarding wildfire smoke and health.                                                                                                                        |
| Emergency Information Wildfires Page – Interior Health                                                                                | Variety of resources related to public health and wildfires.                                                                                                                                                                 |
| BC Air Quality         • Air Quality Health Index (AQHI)         • BC Particulate Matter (PM2.5) Data         • Smoky Skies Bulletins | Contains air quality information. Note that the AQHI<br>and particulate matter data is not available for all<br>communities. The Smoky Skies Bulletins are issued<br>when there is a higher likelihood of smoke in a region. |

#### > Consider Identifying 'Cleaner' Air Spaces in your community

A **Clean Air Space** is a room, area, or building that has an air filtration system that reduces the amount of pollution from wildfire smoke. A **Clean Air Shelter** is a 24/7 shelter with air filtered to reduce the amount of wildfire smoke that contains all amenities (bedding, sanitary facilities and food) so people can stay in the shelter until the smoke concentration has lowered to acceptable levels.

Individuals may be able to create clean air spaces at home by using air conditioners on recirculate. Also, buildings such as shopping malls and community centres may have appropriate air filtration to provide temporary relief.

| Clean Air Shelter Web Resources                                                                                            | Description                                                                                                 |
|----------------------------------------------------------------------------------------------------------------------------|-------------------------------------------------------------------------------------------------------------|
| <u>Clean Air Shelters</u> – Interior Health                                                                                | A quick guide to clean air shelters.                                                                        |
| Evidence Review: Home and community clean air<br>shelters to protect public health during wildfire smoke<br>events - BCCDC | In-depth considerations regarding home clean air shelters (HCASs) and community clean air shelters (CCASs). |

#### Incorporate smoke considerations into community event planning

When planning events in community, consider including a wildfire smoke plan. This may identify an alternate Clean Air Space event location. If the event is strictly outdoors, operational and monitoring measures can be used to reduce the risk to attendees (such as a reduction in playing time). Event organizers and coaches should be aware that people react differently to smoke and should pay special attention to younger, older and/or participants with respiratory or chronic illness.

It is important to anticipate natural events and consider the role your organization can play to support community members to stay healthy. It is also important to emphasize that heat-related illness can be a greater immediate threat to health than poor air quality.

Sincerely,

Jue Pollock

Dr. Sue Pollock, MSc, MD, FRCPC Medical Health Officer

Andisa

Dr. Karin Goodison, MD MPH, FRCPC Medical Health Officer

Jihing hur

Dr. Silvina Mema, MD MSc FRCPC Medical Health Officer

Kan Galadi

Dr. Kamran Golmohammadi, MD MSc FRCPC Medical Health Officer

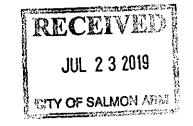
INTERIOR HEALTH Office of the Medical Health Officers 505 Doyle Avenue Kelowna, BC VIY 0C5



2280-D Leckie Road Kelowna, British Columbia VIX 6G6 totabc.org

July 16, 2019

Mayor and Council City of Salmon Arm Box 40 Salmon Arm, BC V1E 4N2



Dear Mayor Harrison and Councillors,

We were pleased to be part of the 2019 SILGA AGM & Conference (Southern Interior Local Government Association) this year in Penticton. Those in attendance had the opportunity to hear more about the Sustainable Tourism Destination Certification that the Thompson Okanagan region received from Biosphere and our subsequent World Travel Tourism Council "Tourism for Tomorrow Award" as a Sustainable Destination.

In the coming weeks we will be meeting with communities and stakeholders around the region to engage them in the process of aligning with this regional commitment through a Business Adhesion Program.

As mentioned during the SILGA Conference, we are asking all communities and regional districts in the Thompson Okanagan to join us in our "Drive for Sustainability" and show support by adding a badge of support to your websites.

We will be reaching out to your office by email to provide further information and a copy of the badge.

Sincerely, THOMPSON OKANAGAN TOURISM ASSOCIATION

Glenn Mandziuk, BA, MEDes, MCIP President and Chief Executive Officer





#### DISTRICT OF TAYLOR www.DistrictofTaylor.com

Box 300, Taylor, BC VOC 2K0

DISTRICT OFFICE 10007 - 100A Street

Phone: (250) 789-3392 Fax: (250) 789-3543

The Honourable Rob Fleming Ministry of Education PO Box 9045 Stn Prov Govt Victoria, BC V8W 9En EDUC.Minister@gov.bc.ca

Dear Minister Fleming,

Re: Provincial Support for Libraries

At the Regular Council Meeting held on June 17, 2019, District of Taylor Mayor and Council reviewed correspondence received from the City of Victoria requesting favourable consideration and a resolution of support to restore Provincial support for libraries.

Mayor and Council fully support the resolution passed by the City of Victoria to restore Provincial support for libraries and respectfully request that the Province of British Columbia restore library funding to a level that reflects both inflationary cost increases since 2009 and the value of this system to the Province.

The District of Taylor values the universal access to information and learning resources provided by libraries and believe that Provincial restoration of library funding supports Provincial initiatives to eliminate poverty, improve access to education, and address social justice in British Columbia.

Sincerely,

Rolf Fraser Mayor

Cc: Premier John Horgan via email: <u>premier@gov.bc.ca</u> MLA Dan Davies via email: <u>dan.davies.MLA@leg.bc.ca</u> UBCM Member Municipalities via email





City of Fort St. John 10631 100 Street | Fort St. John, BC | V1J 3Z5 250 787 8150 City Hall 250 787 8181 Facsimile

July 15, 2019 File # 0220-20 Via email: EDUC.Minister@gov.bc.ca

Honourable Rob Fleming Ministry of Education P.O. Box 9045 Stn Prov Govt Victoria, BC V8W 9E2

Dear Honourable Rob Fleming,

**Re: Provincial Support for Libraries** 

At the Regular Council meeting of July 8, 2019, the City of Fort St. John received a letter from the City of Victoria referred to in correspondence from the Districts of Houston and Sicamous requesting favorable consideration and resolutions of support to restore Provincial support for libraries.

By way of resolution, the City of Fort St. John and Council extends its support to all three funding models for public libraries in BC (associations, municipal, and regional) advocating for the restoration of library funding to support the BC Government's agenda to eliminate poverty, improve access to education, and address social justice in BC.

By this means, the City of Fort St. John supports an increase in library funding to a level that reflects inflationary cost increases since 2009, provides relief to municipal property tax payers as a result of redirected inflationary costs and restores the value of this system to the Province.

Sincerely

 Lori Ackerman Mayor

cc Premier John Horgan MLA Dan Davies UBCM Member Municipalities



7030 Trans-Canada Highway Duncan, BC V9L 6A1 Canada www.northcowichan.ca T 250.746.3115 F 250.746.3133

File: 0250-20-UBCM

JULY 15, 2019

#### VIA EMAIL: UBCM Members - All Elected Officials

Dear UBCM Members,

#### Re: UBCM Resolution – Regional Management of Forestry

This letter is to advise that North Cowichan Municipal Council passed the following resolution on June 19, 2019. Accordingly it has been submitted to the UBCM, and accepted for the 2019 Convention:

WHEREAS the forest industry in British Columbia has been on a steady decline in recent decades, with dozens mill closures, thousands of lost jobs and once-thriving rural communities experiencing severe economic decline – due in large part to corporate mismanagement, misguided government policies, and lack of public oversight;

AND WHEREAS many communities across British Columbia and globally have demonstrated that when local people are empowered to manage public forests and other common resources through community forest licenses, regional trusts and other community-based governance models, there are significant social, economic and environmental benefits;

THEREFORE BE IT RESOLVED that the Province of British Columbia explore the feasibility of:

- Adopting a new model of regionally-based forestry management that will empower local communities to engage in long term planning of the regional economies and ecosystems;
- Creating a Forest Charter passed by the Legislature that includes an overall vision, sustainability principles, and standards for our forests; and
- Appointing a Forester General to serve as a new independent officer who will report annually to the Legislature and work with the diverse regions of our province on local land planning processes.

UBCM Resolution – Regional Management of Forestry Page 2 of 2 July 19, 2019

Enclosed for your information is the paper *Restoring Forestry in BC*, which provides a strong basis for the resolution. Council requests your favourable consideration of this important issue at the upcoming Convention.

Yours Truly, MANK

Matt O'Halloran Deputy Corporate Officer

Enclosure



# **Restoring Forestry in BC**

The story of the industry's decline and the case for regional management

BY BOB WILLIAMS

January 2018



#### **RESTORING FORESTRY IN BC**

The story of the industry's decline and the case for regional management by Bob Williams

January 2018

#### **ABOUT THE AUTHOR**

BOB WILLIAMS was Minister of Lands, Forests and Water Resources in the BC government of Dave Barrett (1972–75) and Deputy Minister of Crown Corporations in the government of Mike Harcourt (1992–96). He has a degree in Community and Regional Planning, and in October 2017 was awarded an honorary Doctor of Laws by Simon Fraser University.

#### ACKNOWLEDGEMENTS

Thanks to the four anonymous reviewers of an earlier draft of this report. Special thanks to Ben Parfitt and Seth Klein for their reviews and edits. I would like to thank my friend and colleague Ray Travers, RPF, who has advised me on forestry matters ever since I was Minister of Lands, Forests and Water Resources. This work would not have been possible without his continuing deep knowledge and advice, which has helped so many of us who care about our forests.

The opinions and recommendations in this report, and any errors, are those of the author and do not necessarily reflect the views of the publishers or funders.

This report is available under limited copyright protection. You may download, distribute, photocopy, cite or excerpt this document provided it is properly and fully credited and not used for commercial purposes.

#### **PUBLISHING TEAM**

Jean Kavanagh, Seth Klein, Ben Parfitt, Terra Poirier Layout: Susan Purtell Copyedit: Grace Yaginuma

ISBN 978-1-77125-368-0



520 – 700 West Pender Street Vancouver, BC V6C 1G8 604.801.5121 | ccpabc@policyalternatives.ca

www.policyalternatives.ca

# Contents

| Preface                                                                                 |
|-----------------------------------------------------------------------------------------|
| Part 1: The decline of forestry in BC                                                   |
| Our own tragic statistics                                                               |
| The auditor general shows concern                                                       |
| Sweden shows us what to do                                                              |
| The bad deals in forestry continue9                                                     |
| What is the corporate game plan?                                                        |
| The forestry tenure system12                                                            |
| More about the landlord game13                                                          |
| Western Forest Products' sweet deal14                                                   |
| We used to manage locally, but no more                                                  |
| Dark D. A manufactured 17                                                               |
| Part 2: A new way forward                                                               |
| A legislature to highlight BC's great regions                                           |
| The need for a Forest Charter                                                           |
| The need for a BC forester general18                                                    |
| "Forestopia"—a better future                                                            |
| Story one: Local is better—the little town of Mission                                   |
| Story two: Local is better—Revelstoke is the new Mission                                |
| Story three: Local is better—Creston Community Forest is a model for the Columbia Basin |
| Story four: Creating the Columbia Basin Trust                                           |
| Conclusion                                                                              |
| Appendix: Charts from external sources27                                                |
| Bibliography                                                                            |

### Preface

I AM A CITY BOY, but my life was forever changed when, at the age of 19 after my first year of university, I opted for summer work in the Kootenays with the BC Forest Service. Our job was forest inventory—counting trees—and shedding light on what was there.

Our crew drove in our little Austin vans up to Slocan Valley and Nakusp, established our campsite on Kuskanax Creek, and hiked the entire region mapping its forests: virgin white pine in the Monashee Mountains, cedar/spruce in the wet regions, golden tamarack in the south.

I flew regularly in a 1927 Junkers biplane next to the most gutsy bush pilot in the region. I got to know and admire the local folk: loggers of the hinterland, Doukhobor families of the Slocan, Japanese people whose family members had been interned in prison camps, pioneers of the Boer War, children of British remittance men, tough men scarred by grizzlies. These were the wonderful working folks of the Arrow Lakes before their lands were flooded and tied into the greater Columbia River hydroelectric grid.

All this I got to know as well as the Forest Service that served them from its small green and white barns that characterized ranger stations in the villages and towns of Arrowhead, Nakusp and Slocan City. It was a rich, networked rural community where the local forest ranger presided, and it made an incredible positive impression on me, a kid from Vancouver's Eastside.

It is now all gone, replaced by absentee corporations, a distant and computerized government and the financialization of everything. I felt it was time to catalogue this decline and sketch out new hope for the future.

## Part 1: The decline of forestry in BC

WHY HAVE WE NOT BEEN HONEST WITH OURSELVES? We have a monumental failure on our hands forestry in British Columbia. Almost everything about forestry in BC is wrong, given that this marvellous resource is endowed to us by nature.

Since the Second World War, we have pretended that we have the right answers.

We have pretended that we've developed a scientifically sound base for sustainable forestry practice. We've pretended we have a successful industry. We've pretended we have a successful licensing and cutting program. We've pretended we get full value for our trees and that we have a proper and competitive system for selling timber and cutting rights. We've pretended we have good public and corporate managers alike. On all of these points, and more, we have failed.

Let's, in our own interest, finally face up to the ugly truths of forest policy history in this province. The truth is that we have had a policy of liquidating our forests. For several generations in coastal BC, we demolished great forests, clear-cut countless valleys and watched giant corporations come through and liquidate this great natural asset and then move on.

Throughout the postwar period, older generations saw a proliferation of sawmills on the BC coast and miles of log booms. Today, those buying expensive waterfront condos along False Creek would find it hard to believe that older generations in Vancouver were used to seeing a solid mass of log booms in the water between Cambie and Main Streets and sawmills in the heart of the city. The same pattern prevailed on the city's southern shores along the Fraser River as well as in North Vancouver, north Burnaby and Port Moody.

But now, much of that industry is gone. In the 25 years beginning in 1990 and ending in 2014, more than half of the coast's larger sawmills (56 per cent) closed their doors, and output fell by almost exactly the same.<sup>1</sup> It has been a program of liquidation, not sustainable forestry. The historic pattern from 1911 to 1989 is laid out for all to see in the seminal work *Touch Wood*.<sup>2</sup>

We are a remnant of what we once were, and the data are there to prove it.

For several generations in coastal BC, we demolished great forests, clear-cut countless valleys and watched giant corporations come through and liquidate this great natural asset and then move on.

<sup>1</sup> British Columbia Ministry of Forests, Lands and Natural Resource Operations, 2015.

<sup>2</sup> Drushka, Nixon and Travers, 1993.

#### **OUR OWN TRAGIC STATISTICS**

Statistics for the past two decades alone begin to spell out some of the current reality.

For example:

| · · · · · · · · · · · · · · · · · · ·     | 1997          | 2016          |
|-------------------------------------------|---------------|---------------|
| Forests as a percentage of provincial GDP | 4.5%          | 3.3%          |
| People directly employed                  | 85,000        | 59,900        |
| Forest revenue*                           | \$986,000,000 | \$746,000,000 |

Source: BC Stats, "B.C. Economic Accounts and Gross Domestic Product," https://www2.gov.bc.ca/gov/content/ data/statistics/economy/bc-economic-accounts-gdp. \*These figures are not adjusted for inflation.

Between 1990 and 2015, the number of large- and mediumsize sawmills in BC saw a 47 per cent decline.

Between 1990 and 2015, the number of large- and medium-size sawmills in BC declined from 131 to 70, a 47 per cent decline. Veneer mills went from 20 to 13, a 35 per cent decline; pulp mills went from 24 to 17, a 29 per cent decline; and the number of paper mills was halved from 12 to six.<sup>3</sup> Our mainstream media rarely report on this startling data anymore.

**Kootenay Forest Products** 

**Powell River Company** 

A few forestry company names that have disappeared:

Canadian White Pine

Crown Zellerbach

- MacMillan Bloedel
- Doman

.

- Eburne
- Eurocan .

Rayonier

Northwood

- Fletcher Challenge
- Weldwood
- Fraser Mills
- Measured against our peers

In a quiet way, the most damning report on the BC forest sector came out of the province of Ontario. The Finnish consulting company Jaakko Pöyry, one of the world's most highly regarded forest consultancies, undertook a review of the value-added forest industry in that province and compared it with that of other provinces and jurisdictions outside Canada.<sup>4</sup> Section five of the report-its conclusions on their qualitative benchmarking-is devastating for BC and is summarized here. The report was written in 2001, but if anything, an updated study would show BC faring even worse.5

- 4 Living Legacy Trust and Jaakko Pöyry Consulting, 2001.
- 5 British Columbia Ministry of Forests, Lands and Natural Resource Operations, 2015. According to the report, BC lost roughly half of its coastal sawmills in the years after the Ontario government commissioned the study.

<sup>3</sup> British Columbia Ministry of Forests, Lands and Natural Resource Operations, 2015.

#### Management capability

BC scored one out of five when it came to the education, skill level and management sophistication of executives and owners in each benchmark area and functional competences (for example, marketing, finance, operations, human resources and information technology). Quebec scored two; Ontario, 2.5; and Denmark, five. We were the worst.

#### Skill levels

This addressed the skills, experience, technical knowledge and expertise of the workforce and the availability of skilled support trades. A similar pattern prevailed, BC at the bottom again at one out of five.

#### Clustering

On the synergy between manufacturers, those that harvest the raw materials, equipment manufacturers and so on to develop secondary wood products, BC was once again at the bottom of the heap.

#### **Policy environment**

On government policies and programs that enhance the free-market conditions for business enterprises, BC was found the least competent.

#### Industry and market structure and accessibility

As for relations between primary and secondary producers and the overall competitiveness of secondary-wood-product manufacturers, our province once again came last. With its failed forest tenure system and lack of open log-markets, which would encourage domestic manufacturers to gain access to the right logs, it's hard to see how it could be otherwise.

#### Technology

Here Western Canada also lags behind.

#### Raw material

The consultants noted that in Western Canada, primary manufacturers look upon remanufacturers as competitors rather than customers, as it is the case elsewhere. And once again, they gave BC a failing grade: one in a possible score of five!

So there we have it. The best forestry sector consultants in the world put us at the bottom when compared to our peers.

For more statistics on BC's declining forestry sector and poor performance, see Appendix.

#### From a 2016 article in Truck LoggerBC:

Since 1987, about 50 sawmills [on the BC coast] have closed, where 27 of these closures occurred since 2004. BC coast lumber production has plunged from 4.7 billion board feet in 1987 to 1.4 billion board feet in 2015. With less than 30 sawmills left in operation, one may conclude that the BC coast has been a graveyard of sawmills over the last 30 years.

The good news is that all of the high cost mills have been closed. All of the remaining mills are survivors with better cost structures and increased output, where many have a reasonable chance of continuing on.\*

\* Russ Taylor, 2016.

#### THE AUDITOR GENERAL SHOWS CONCERN

A source as unbiased as the auditor general of BC has said we need to be far more diligent about these matters.<sup>6</sup> A 2012 audit of the forests ministry's management of timber concluded:

- The ministry has not clearly defined its timber objectives and therefore cannot assure that its management practices are effective.
- Existing management practices won't be able to offset the trend toward forests having a lower timber supply and less diversity in some areas.
- The ministry does not appropriately monitor and report its timber results against its timber objectives.

On ministry stewardship, the auditor general pointed out there is a significant gap between the total area the ministry replants and the total area suitable for replanting. He was also concerned about incomplete data entries by the private sector and the information system generally.

The report left the unmistakable impression that our forest policies are hopelessly flawed and both ill defined and ill measured. Over the years we have consciously lowered the bar for management, measurement and reporting of this great public resource.

Much of this off-loading of provincial stewardship expanded dramatically under Premier Bill Bennett (1975–86), whose government appointed Mike Apsey, former head of the Council of Forest Industries (a corporate lobbyist), as deputy minister of forests.

Today, most professional associations express great concern that their own problems and conflicts are detracting from what is really important—namely, defending the public interest by protecting our Crown forest resources.

Enough of this bad news. Let's look to our ultimate peers, the Swedes. What do they achieve, given they have the same amount of commercial forest land as BC?

#### SWEDEN SHOWS US WHAT TO DO

Sweden's annual tree growth in managed forests is well over double that in BC. Repeat: Sweden has an equivalent area of forest land and gets twice the growth that we achieve. Is there something we can learn here?

Sweden manages their lands in a scientific manner. We do not.

The standing stock in Swedish forests has increased dramatically from 2,300,000,000 cubic metres in 1950 to 3,900,000,000 cubic metres in recent years. BC forests have been in constant decline.

Sweden's success has been achieved by satisfactorily stocking, thinning and intensively managing their forests.<sup>7</sup> Let's be clear—there is huge payback from thoughtful, scientific management, payback that we in BC have never seen and never will if we continue our reckless course of liquidation.

On ministry stewardship, the auditor general pointed out there is a significant gap between the total area the ministry replants and the total area suitable for replanting.

<sup>6</sup> Office of the Auditor General of British Columbia, 2012.

<sup>7</sup> Tree thinning involves selectively logging trees amidst standing trees. The logged trees, which are generally small, are then taken to mills for processing, while the remaining standing trees are left to grow taller and bigger before harvesting years or decades down the road.

This demonstrates, of course, what can happen when we manage for value. By managing their forest lands in a continuous, careful manner—intensively stocking sites from day one and thinning two or three times during several rotations (i.e., holding off on the final cut over a longer period of time), Sweden has increased the value and volume of trees growing in its managed forests. Tree-thinning operations alone in Sweden produce 30 per cent of the annual cut. That level of performance is achieved on an actively logged and managed forest land base that is roughly equal to British Columbia's.

In BC we don't invest in thinning the forests we replant. This means we miss opportunities to work with both the initially lower-quality wood coming from thinning operations and then from the much higher-quality wood coming from trees that are logged from managed plantation lands decades down the road.

Ray Travers, a long-time BC civil servant with a masters degree in forest management and silviculture, argues that we should emulate Sweden by employing some of its effective on-the-ground practices. He believes we won't get there just by shifting to area-based tenures—the quick fix championed by BC's corporate forest interests. A values-based silviculture system in young forests combines high-level stocking (approximately 2,500 trees per hectare) and extended rotations (more than 100 years) and frequent light commercial thinning, each less than 30 per cent of the stand, along with other management requirements, Travers says.

This "growing for value" rather than our own "growing for volume" as practised in BC can, Travers believes, generate returns along the value chain from low-grade sawlogs at \$88 a cubic metre to high-grade logs at \$143 a cubic metre and veneers at \$325 a cubic metre. If BC produced more high-grade logs, this would bump the forestry return by over 60 per cent. We have a long way to go in BC in straight forestry terms to attain such values.<sup>8</sup>

#### THE BAD DEALS IN FORESTRY CONTINUE

That in British Columbia we have failed to extract sufficient value from our forests is undeniable. But there is more. In the early 1990s, the provincial government appointed the Forest Resources Commission to assess the state of BC's forests and forest management. Led by Sandy Peel, a former provincial deputy minister, the commission concluded based on overwhelming evidence that stumpage fees (the price the Crown charges for trees logged on public lands) "are not capturing the full value of the resource."<sup>9</sup> Peel went on to state:

In fact, the private transactions produce an asset value more than four times higher than that found for stumpage. This suggests that industry is capturing a much higher value from the forests than is the government.

The best recent example of this is the sale of TimberWest to two public-sector pension plans, one that's Canada-wide (run by the Public Sector Pension Investment Board) and one in BC (BC Investment Management Corporation). The lands involved run down the east side of Vancouver Island, adjacent to the north/south settlement pattern on the island's eastern shore. The pension funds recently acquired the lands—327,000 hectares in total or just over 10 per cent of all of Vancouver Island—for \$1 billion.<sup>10</sup> Curiously, the province does not show our own immensely

By managing their forest lands in a continuous, careful manner—intensively stocking sites from day one and thinning two or three times during several rotations, Sweden has increased the value and volume of trees growing in their managed forests.

<sup>8</sup> Travers, 2014.

<sup>9</sup> Peel, 1991.

<sup>10</sup> Hamilton, 2011.

valuable public lands, including the timber (some 20 million hectares), on its balance sheet. Think about that. Our own government is mute on the value of one of our most precious, largely publicly owned resources!

The lands acquired by TimberWest were first sold off in a deal between early industrialist Robert Dunsmuir to the Canadian Pacific Railway. These were Crown-granted fee simple lands with full property rights; one could say extreme property rights in that the land grant included the lands beneath lakes, for example. Much of the land was sold off over the years since the early grant but still covers 10 per cent of Vancouver Island.

#### WHAT IS THE CORPORATE GAME PLAN?

The lands in question, and others on the coast, are now being mined of their trees, which are exported in raw, unprocessed form at levels never before seen. As the number of mills on the coast has fallen precipitously, the number of raw logs exported by coastal forestry companies has skyrocketed.

In the four years beginning in 2013, the government allowed 26 million cubic metres of raw logs to be exported from BC, the highest four-year tally in provincial history.<sup>11</sup>

I would suggest that the real business plan for our forest corporations has been, for decades, to be the real landlord, the real rent collector of our public resource.

It works like this. Companies happily pay below-market rent to the government for the trees they cut. That discounted rent, in the form of low stumpage payments, allows the companies to make handsome profits. These days, the handsomest of those profits come from selling raw logs to out-of-country buyers.

But there's more to it than that.

Sandy Peel made this clear in 1991 when, as mentioned in the previous section, the provincial Forest Resources Commission that he led issued its report *The Future of Our Forests*.<sup>12</sup> Peel's professional estimate at the time was that the Crown collects only a quarter of the timber value. The real business of forest corporations is to be the rentier in economic terms. They collect the real rent the government leaves on the table.

If the companies then decide to get out of the two-by-four business, a low-value commodity, they sell the business but attach a value to the uncollected rent that the government has left on the table. That value is then multiplied by three, four, five, six or seven times the annual rent the government collects, and because we no longer have competitive bidding for our trees, the price is based on calculations of value—an estimate of market value. The lack of real-market tests means that the government underprices our timber sales to the big companies. And because the government has not done its job collecting the full rent from our forest lands or the trees cut on them, it means the company collects not only the conventional profits of its enterprise, but also some of the resource rent as well.

In normal business transactions, the profitability of a company determines its value to a great extent. In BC, however, because the province does not collect all of the stumpage revenues that

As the number of mills on the coast has fallen precipitously, the number of raw logs exported by coastal forestry companies has skyrocketed.

<sup>11</sup> Parfitt, 2017.

<sup>12</sup> Peel, 1991.

it should, when companies go to sell *their* assets, they take the value of the discount, apply it to the trees under their control to cut, and pass that added cost onto the buyer. It amounts to one giant markup that should have been collected all along in higher stumpage fees by the province, but instead is collected by the companies when they sell.

That is the real gravy. It has been going on for decades, but was not always so.

On a continuous basis through the 1970s and earlier, the province's forests ministry employed its own counsel, Clarence Cooper, to see that forestry companies never embedded the value of timber when their businesses were sold. There was a simple reason for this: the timber belonged to the people of BC, not the companies. Capitalization of the value of a Crown asset was seen to be virtually criminal. A corporation had to provide a breakdown of the assets being sold, and no amount was allowed for the timber. We maintained Crown ownership then.

Today, in many ways, harvesting the value of Crown assets is the primary game for many industry players, especially when they want to get out. We now have an industry that for the most part is in the cheap commodity lumber business. In the long run, however, the value of commodity lumber is in relative constant decline. Surges in US housing demand and a declining dollar help BC's commodity lumber industry. But the commodity lumber game's main focus has been to increase profits by decreasing the number of workers and pumping out more and more two-by-fours. Some managers estimate that future "ultra" mills may only need a hundred or so workers. So increasingly, the game is to collect the rent and multiply it significantly when you sell the company. This has not been a good deal for BC or forestry workers.

As noted earlier, coastal sawmill production has been more than halved in just 25 years. And as mills have closed, raw log exports have soared. It's a classic high-grading, cut-and-get-out exercise (harvesting the highest grade of timber and then moving on) for corporations that are not interested in the long run. As Sweden has shown us, forestry can be a long-term business.

In British Columbia there were forest industry corporate names that we assumed would be around forever, some of which were listed earlier. One of the most recent closures was Chick Stewart's Port Kells B mill, which he moved from Vancouver's False Creek in the 1970s to Langley because there were no more big logs left on the coast. Chick, now 88 years old, is also one of the last great independents on the coast: an iconic remnant of a former entrepreneurial breed that once dominated the industry. He is a proud example of entrepreneurial human capital that British Columbia has lost as the forest industry transformed.

So if most BC forest corporations are now rentiers, what does that really mean? It means that:

- Companies have largely replaced the forests ministry and collect much of the true value of our forest assets when those assets are sold.
- New entrepreneurial human capital is lost.
- There is little interest in moving into value-added projects, as research can be costly and risky, and there's already a decent or handsome return in just being a landlord.
- Corporations have little interest in long-term forestry/silviculture.
- For the government, rent income, which should have been used to replenish the resource by planting, thinning and managing, has been usurped by others.

The commodity lumber game's main focus has been to increase profits by decreasing the number of workers and pumping out more and more two-by-fours.

#### THE FORESTRY TENURE SYSTEM

The primary tenure system on the BC coast has been the Tree Farm Licence, or TFL. The tenure area is defined as a specific and usually large block of land.

In the province's Interior, the tenure system is primarily volume based, a floating volume over a sub-region. So instead of companies having logging rights for geographically defined areas (with TFLs), the province assigns volumes of timber they can cut from a large tract of forest called Timber Supply Areas (TSAs), in which other companies may also operate. In the Interior, there has been strong industry pressure to use the TFL coastal system, which is seen as a stronger property right for proponents. Interior logging giant West Fraser has been one of the keenest proponents of such change.

In the earliest days of issuing TFLs on the coast, there was an argument for combining private lands that logging companies owned with adjacent Crown lands to form large, integrated units where forest management was the primary objective. The goal of corporate proponents in the Interior is to expand their landlord rights over Crown lands and then sell the company, just as their counterparts on the coast have done. Fortunately, this kind of land grab is not advocated across the board in the Interior. In fact, the largest company operating there has taken a dissenting view.

On April 15, 2014, Don Kayne, the president and CEO of Canfor Corporation, wrote a letter to the *Vancouver Sun* in which he noted the Interior forest sector was undergoing a significant transformation in the wake of the mountain pine beetle epidemic, and "In our view, this is absolutely not the time for major changes to tenure administration." He continues:

Governments and industry must focus on understanding what timber is available and what adjustments are needed in primary manufacturing. We feel the benefits of the area based tenure are marginal at best and that there are many higher priorities that would yield greater positive impacts. More importantly, the public opposition to this proposal is a deal breaker.... Canfor would only support a fully transparent public process that is fair to all licensees and involves sufficient public involvement so we could be confident it has the support of British Columbians.

Instead, Kayne argues:

Government resources should be focused on maintaining the health of the interior forest sector, completing an updated forest inventory to support planning and decision making, resourcing smaller tenure holders and the BC Timber Sales program so they can access their tenure volume, and assisting communities with any necessary rationalizations in primary manufacturing.

These were incredible statements in the public interest coming from a major forestry company, and most British Columbians wouldn't have known about them because there was no subsequent news coverage. This was an extraordinary failure especially since the statements must have been endorsed by former premier Glen Clark, now president of the Jim Pattison Group responsible for Canfor.

This represents a significant shift for this province: the beginning of one major firm aligning some of its corporate interest with the public interest. Subsequently, the Supreme Court of Canada's precedent-setting decision in December 2014 in favour of the Tsilhqot'in First Nation meant any new TFL decisions would be extremely problematic. That unanimous decision, and others before our courts and legal tribunals, underscore our failure to deal honourably and forthrightly with First Nations. First Nations have borne the burden of decades of our misguided forest policies. Any credible change in direction must have First Nations at the forefront as we chart a new course.

The goal of corporate proponents in the Interior is to expand their landlord rights over Crown lands and then sell the company, just as their counterparts on the coast have done.

#### MORE ABOUT THE LANDLORD GAME

Every now and then the reality of some of our forest enterprises is exposed for the insider, landlord game that it is.

In the earliest days of the Social Credit government of W.A.C. Bennett (1952–72), Forests Minister Robert Sommers was convicted of bribery and corruption for his dealings with a senior British Columbia Forest Products employee in granting TFL licences. Prior to the court proceeding, a Liberal member of the opposition, Gordon Gibson Sr., argued that "money talks" in the granting of forest licences. Gibson, a long-time logger and forestry company worker, doggedly made his case both inside and outside the legislature about one of the crudest examples of the landlord game in the modern era. This case took ages to get to court under the province's then attorney general Robert Bonner. Bonner dragged his feet for years before proceeding with the case against his colleague, who eventually went to jail. BC Forest Products Corporation, which made the bribe, was never charged by the attorney general, and the TFL remained in place. The company simply kept its ill-gotten gains and passed them along to others when it was sold!

By this time, signs that the game was more than forestry became apparent to some critics.

The opposition forest critic in the 1960s (me) argued that it seemed strange that the CEO of the newly formed MacMillan Bloedel Corporation (the merger of Powell River Company with MacMillan and Bloedel Ltd.) was a former BC Supreme Court judge, John Valentine Clyne. I wondered out loud if Clyne's primary value was his political link with Victoria, and Clyne threatened to sue, advising me so by telegram. Instead, I invited him to run against me in Vancouver East. He declined.

At a later stage, as a minister in the Dave Barrett government (1972–75), I hired W.C.R. (Ray) Jones to lead Canadian Cellulose—the holding company for Crown-owned forestry companies. Jones told me that his dealings with Clyne after the amalgamation resulting in MacMillan Bloedel caused him to resign and move east to work for one of Canada's most-prominent business families, the Westons. Jones had established a fine paper-manufacturing plant for the Powell River Company on Annacis Island, which was a major, and still unequalled, movement toward value-added enterprises in the sector. Clyne, however, was not the least bit interested in pursuing that kind of work; he was more interested in the landlord game. A little later Robert Bonner, who held the attorney general post in the Social Credit government, became CEO at MacMillan Bloedel. Some things never change.

As minister, I was concerned about the cannibalization of the central coast's forest resources. The government, therefore, took over Crown Zellerbach's newsprint operations at Ocean Falls and undertook an inventory and analysis of the forest resources in the sub-region that included Ocean Falls, Bella Bella, Bella Coola, Rivers Inlet and the magnificent Dean and Kimsquit Valleys. The Kimsquit Valley was virgin mature forest. I flew over it by helicopter when the salmon were running, and we found ourselves flying amongst what seemed like thousands of eagles that had arrived for the huge salmon harvest.

For an urban lad, it was a breathtaking experience of the grandeur and life cycle on this coast. At the time, I felt I almost heard opera music celebrating the wonder of the experience. I also believed that we could carefully exploit the basin with modest logging that could benefit some industrial activity on the central coast for Ocean Falls, Bella Bella and Bella Coola, providing new employment in the small communities and new ferry service linkages for local economic development.

First Nations have borne the burden of decades of our misguided forest policies. Any credible change in direction must have First Nations at the forefront as we chart a new course.

And then the government changed.

The new Social Credit government of Bill Bennett (1975–86) closed the Ocean Falls mills, which then operated under a Crown holding company. The unallocated timber in the Kimsquit Valley was put up for bid by the new government, and Doman Industries won the bid with the promise of a new pulp mill in Nanaimo. They logged and logged and logged that magnificent valley and exported the raw logs to Asia. In fact, freighters waited at the river mouth to load the logs for transport directly across the Pacific. There were no new jobs or value-added opportunities: so much for providing employment on the central coast.

The devastation of the Kimsquit Valley was photographed by the local forest rangers, and speaking in the legislature I likened it to Jack London's *Valley of the Moon*. Doman then also threatened to sue me. It was the ultimate rent-collecting game by another corporate friend of the government. The pulp mill was never built. The tenure and cutting rights remained as company not Crown assets, and they continued to be transferred as company assets even after Doman Industries went bankrupt.

Later, Herb Doman, a founder of Doman Industries, got into serious financial difficulties. He advised Bill Bennett, now the former premier and a major Doman Industries shareholder, ahead of public knowledge that a major deal failed, which caused the share value to drop dramatically. Bennett sold his shares before anyone else, and was ultimately convicted of insider trading after a prosecution by the estimable Joe Arvay (a former civil servant).

#### WESTERN FOREST PRODUCTS' SWEET DEAL

In a July 2008 report, then auditor general John Doyle issued a damning review of decisions made by then BC forests minister Rich Coleman—decisions that bestowed enormous economic benefits to Western Forest Products. The report was titled *Removing Private Land from Tree Farm Licences 6*, *19 and 25: Protecting the Public Interest?*<sup>13</sup>

Tree Farm Licences typically encompassed enormous areas of Crown land, which forestry companies paid a token amount to hold on to—for example, one penny per acre per year. Companies also had privately owned land that was typically rolled into any new TFL and managed to the standards of the day. In return for gaining access to huge swaths of publicly owned timber in new TFLs, forestry companies agreed to send the timber they logged to their own manufacturing facilities to provide local employment (a quid pro quo arrangement known as *appurtenancy*). This applied equally to the small portions of private lands rolled into the TFLs.

The private land holdings within the TFLs were essentially seen as 100 per cent mortgaged to the Crown as security against the benefits that companies received for the exclusive use of the timber on TFL lands, most of which were owned by the Crown.

In 2003, the terrible reversal of this decades-long contract occurred with the passage of the provincial Forestry Revitalization Plan, which proved to be anything but revitalization. Under this statute, the tying of forest tenures such as TFLs to manufacturing facilities and employment was formally ended. As the auditor general noted, "Historically, most TFLs required timber manufacturing facilities as an appurtenance (addition).... The same entity had to own the mill and the licence."<sup>14</sup>

<sup>13</sup> Office of the Auditor General of British Columbia, 2008.

<sup>14</sup> Ibid., 19.

In 2004, Western Forest Products (WFP) applied to remove its private tenures just before Rich Coleman became forests minister. The company's request was granted before Coleman left the ministry in 2008, a deal that benefitted WPF's three TFLs on southern Vancouver Island—TFLs 6, 19 and 25.

The following timing is outlined on page 68 of the auditor general's report:

November 24, 2004. WFP applied for the removal of private lands from its TFLs.

June 16, 2005. Rich Coleman was appointed minister of forests and range.

April 28, 2006. WFP delivered an information package to the ministry, telling the provincial government that it was acquiring Cascadia Forest Products and intended to sell the private lands.

**December 20, 2006.** A briefing note for ministry staff was prepared recommending deletion of the private lands as the minister wanted.

The value of these lands at the time of approval was estimated by the ministry at \$150 million.<sup>15</sup>

The auditor general concluded, "The ministry's process for making its recommendations to the Minister was not well-defined," with little analysis or evaluation done, and using unsupported statements about WFP's financial health. And "the Minister, as the final check in the process and the statutory decision-maker, did not do enough to ensure that adequate consideration was given to the public interest."<sup>16</sup>

The minister's decision gifted Western Forest Products with enormous financial benefits. After three years, the company would be able to export raw logs from the TFLs, a privilege worth hundreds of millions of dollars because offshore log markets are often worth 50 per cent more than local markets.

Some gift indeed!

This is the landlord game—often played offstage and resulting in giveaways of massive proportions.

#### WE USED TO MANAGE LOCALLY, BUT NO MORE

In the past, the BC Forest Service was a venerable institution that served the public well. It did so for 100 years. Forest Service staff were highly disciplined and for many decades quite decentralized into various "macro-regions," such as Nelson Forest District, which covered both the East and West Kootenays. Within that region (as was the case in the province's other macro-regions), small ranger stations were plentiful in tiny communities like Nakusp, Arrowhead and Rock Creek. This was in the days of public working circles and rangers working with local loggers. The decentralized nature of operations meant that public servants with the Forest Service were actively involved in local forest-management decisions and seen to be serving the interests of local communities.

Responsibility for the Nelson district has now been transferred to Kamloops, hundreds and hundreds of kilometres away. Cutting rights have been transferred to larger and larger corporations, and governance happens in the provincial capital, Victoria—again very far away. Victoria, in turn, transfers much of its responsibilities to the large corporations, which become more financialized

Restoring Forestry in BC

This is the landlord game—often played offstage and resulting in giveaways of massive proportions.

<sup>15</sup> Ibid., 2.

<sup>16</sup> Ibid., 29.

and largely under the control of big money. As a result of this centralized, financialized, stifling pattern, we find the net gains from our publicly owned forests significantly reduced and local know-how, care and responsiveness removed.

That is, local entrepreneurial capacity is ignored because of corporate control of the resource, human capital is not productively engaged and moves on, and regional development is lost.

The challenge is to unravel this mess. For all intents and purposes, the bureaucracy has become privatized, research is increasingly commissioned by corporations, and the provincial knowledge base has declined rapidly compared to other jurisdictions. The "redefined" industry should, by any measure, get a failing grade.

The initial problem is that facts are not getting out to the public. Data and information are often terribly out of date, inventory is unfinished and undefined goals prevail. Even worse, to underscore the abandonment of an active public service to protect a public resource, the Forest Service was eliminated on its 100th anniversary, in 2012. Staff were integrated into a large centralized bureaucracy, much of it in Victoria.

Thoughtful essayists like Wendell Berry make the point that "industrial economics has clouded our being so much that it has almost stifled the imagination."

Out of great concern about the state of forestry in BC, I decided to team up with three highly regarded professionals and together we toured much of the province over the past several years.<sup>17</sup> We concluded that BC needs a forester general as we believe the harsh realities of this failed sector could best be revealed by an officer of the legislature as soon as possible.

For far too long, we have been hiding the facts as corporate control of our forest resources has expanded, and we have accepted absentee management in both the public and private sectors.

We make the case for the forester general in the next section.

The challenge is to unravel this mess. For all intents and purposes, the bureaucracy has become privatized, research is increasingly commissioned by corporations, and the provincial knowledge base has declined rapidly compared to other jurisdictions.

<sup>17</sup> The team included Ray Travers, RPF (Registered Professional Forester); Denis O'Gorman, MA in Planning; and Fred Parker, RPF. We did these tours because we all felt passionately about the future of our forests and forest industry. We spent time in Prince George, the Cariboo region, Revelstoke, Creston, Nakusp, Midway, Maple Ridge and various communities on Vancouver Island.

### Part 2: A new way forward

#### A LEGISLATURE TO HIGHLIGHT BC'S GREAT REGIONS

A decentralized approach or, more positively, empowering our regions was a goal shared by longterm civil servant Alistair Crerar and me. In the early 1990s, before the Mike Harcourt government was elected, Crerar, who was my former deputy minister and one of BC's finest public servants, prepared a paper for me on how decentralization could work.

We agreed that the grand macro-regions of the province needed more control over forestry governance and other natural resources. But how should we begin? Crerar suggested starting with a standing committee of the legislature. The route he proposed was to create multiple standing committees composed of MLAs from each separate region. Each committee would fund the planning exercise in their region and then regional resource plans would be forwarded by the standing committee of the House for approval. It was, and is, a brilliant practical first step in reform.

Nothing is risk-free, and the risk here is that committees might vary wildly in approach and partisan politics could influence outcomes. Having decentralized regional committees could result in diverse outcomes around the province, but people could see what worked and what didn't in various regions and how lessons learned in one region might apply elsewhere. Regionalization would also ensure that power rested with the communities most directly affected by forest management decisions and not with bureaucrats in Victoria.

The likely regions would be the Kootenays, the Central Interior, the Northern Interior, Vancouver Island and the Coast. A finer-tuned pattern might identify the Okanagan and the Lower Mainland as regions.

The goals of decentralizing would be to:

- Maintain or enhance the environment and sustainability.
- Involve the public at the local level in planning, claims, management and stewardship.
- Capture the rent of natural resources.
- Raise real income.
- Provide fulfilling jobs.

Regionalization would also ensure that power rested with the communities most directly affected by forest management decisions and not with bureaucrats in Victoria.

- Create an acceptable level of economic growth.
- Improve equity and fairness.

This is a tall but appropriate order given the value of our Crown forest lands. In the end, the regions would compete toward excellence rather than enduring the one-size-fits-all approach, which has resulted in such inadequate outcomes in recent decades.

Crerar and I saw decentralization as the beginning of our province's regions being free to manage their own economies, while understanding the limits to growth and design by nature.

These regions (which may be segregated further) would have regional foresters, who with local citizen input would report to the standing committee of the legislature and the forester general (see below), providing a feedback loop that empowered people in the regions. Regional committees would include representatives of local First Nations, who would participate in planning processes as equal partners with their non-Indigenous neighbours.

We believed this would be a great step toward more local control, democratizing the sector and bringing First Nations to the table as true partners. Equally important, citizens could tell their elected representatives what they want from our province's iconic resource.

#### THE NEED FOR A FOREST CHARTER

The colleagues I travelled the province with and I concluded that BC needs a Forest Charter to articulate overall goals and a purpose for this resource. Forester Ray Travers is drafting such a charter.

BC's auditor general demonstrated there are no established substantial principles to help us best steward this grand resource. The charter must include an up-to-date resource inventory based on science-based forest practices. This would correct a dangerous drift in oversight of our public forest resources that accelerated in 2002 when the Gordon Campbell government (2001–11) repealed sections 2, 3 and 4 of the *Forestry Act*, which required the chief forester to maintain an inventory of the province's forest lands. Later, the same government disbanded the Forest Service's internationally renowned research branch. The charter should re-establish such important practices and move toward the better results achieved by our peers in Sweden (and similarly in Finland) and emulate them to a greater degree.

The goal should include increased volumes of timber and getting more value from our forests with expansion and increases annually. Stewardship and monitoring must again become public sector functions to reassert public interest in this critical industry.

#### THE NEED FOR A BC FORESTER GENERAL

British Columbians are the custodians of the most important forests in Canada. Our commercial forests are equal in area to all the forested lands in Sweden. We have the benefit of a more southern latitude so one may reasonably assume we have much better results in this sector. We do not.

We showed earlier in this paper that we only do half as well as Sweden in terms of volume, value, employment, productivity, research and management (silviculture). In all of these important areas, we lag behind.

Decentralization would be a great step toward more local control, democratizing the sector and bringing First Nations to the table as true partners. We no longer have a Forest Service. Our admired cadre of uniformed public servants were dismissed on the institution's 100th anniversary. We no longer even receive an annual report from their remnant group or its ministry.

Increasingly, the job of managing this public treasure has been shuffled off to the corporate private sector. The system of local management from countless ranger stations throughout the province has completely disappeared. Now, instead of proper reporting to British Columbians, we get inadequate or misleading comments from the minister or staff. The legislature has become a forum for bafflegab rather than informed discussion and debate. Our supposed democratic structure fails us all.

In other policy areas where the system has failed us, we were able to create new servants of the legislature (and ultimately the public) rather than employ more bureaucrats who are servants of the party in power. We believe that the way forestry management has evolved in BC has failed us and, therefore, we must have a forester general responsible to all of us for this iconic resource.

We have made this kind of change to protect children in the care of the state. And we have created other servants of the House, such as the ombudsman and the auditor general. Indeed, as we have shown in this paper, the auditor general has repeatedly reported about the inadequacy of the forests ministry in determining management principles or goals or even in serving the public interest. That should shock all concerned citizens.

From our travels around the province studying this sector, we believe the forester general should report to the legislature annually and also to new regional standing committees of the House composed of elected members of each of the grand macro-regions. The forester general would also be linked to regional foresters who would work with local representatives on regional planning processes. Working like this, we might establish policy and plans tailored to respective regions, which would be a dramatic change from the current and frequently unaccountable off-loading of management to the private corporate sector. The forester general would, in turn, be guided by the new Forest Charter and be accountable to the legislature, as are other independent officers like the auditor general.

"FORESTOPIA"—A BETTER FUTURE

In 1994, Michael M'Gonigle and Ben Parfitt wrote the excellent book *Forestopia: A Practical Guide* to the New Forest Economy. Their analysis echoes that of my colleague Ray Travers, who has said, "We start with the best timber in Canada, half of the country's volume, yet produce only 24 per cent of the sector's jobs and only a third of the value of Canada's manufactured forest products."

Despite this grim reality, M'Gonigle and Parfitt saw real signs of hope at the same time.

Chapter 5 of the book covers the Eco-Forestry Convention at the Big White ski resort near Kelowna, where speakers identified why the volume-to-value forestry mantra is so important for our future.

Others like Jim Smith, a former ministry of forests employee and professional forester with the Vernon Log Sort and Sales Yard, and Loni Parker, of the Revelstoke Community Forest,<sup>18</sup> spoke of how the industry could have a brighter and different future.

Restoring Forestry in BC

We must have a forester general responsible to all of us for this iconic resource. This role would also be linked to regional foresters who would work with local representatives on regional planning processes.

<sup>18</sup> A *community forest* is a forestry operation managed by a local government, community group, or First Nation for the benefit of the entire community.

Smith argued for the importance of labour over capital and how small loggers were generally the happiest. The book envisioned the critical shift from corporation to community and a shift toward real stewardship, the kind that Smith believes is possible in the Creston Community Forest.

These two authors celebrated the Swedish model and its success, emphasizing a point made by David Haley, a professor emeritus in the Faculty of Forestry at UBC, that BC's second-growth forests are mismanaged because of our shortened rotations, and there is other scientific knowhow that is currently ignored. M'Gonigle and Parfitt boldly argue for reform of log markets and local control of revenues, which would lead to a highly decentralized future that most of us would endorse. Finally, they envisioned a community economy. It really was a *forestopia* they hoped for—community-based control. These authors pulled no punches. They identified the need for significant, substantial change to forest practices in BC as demonstrated by fights in the woods throughout the province including at Clayoquot Sound.

M'Gonigle and Parfitt conclude, "In the absence of a new economic strategy, debates over the future of BC's forests will remain mired in unhealthy, unproductive skirmishes over one watershed to another." We need "an honest discussion of BC's forestry goals and how they mesh or clash with today's BC economy," because continuing with how things were would mean an impoverished future. (It was a prescient prediction 20 years ago, given the mill closures we have seen since.) A new vision for forestry where everyone can win is essential. There is an absolute need for an invigorated market to end the corporate landlord game and the usurping of capitalized Crown assets. Ray Travers has noted this is "hardly an unsettling suggestion for a free enterprise society."

Some 20 years ago, these authors argued that "British Columbia is on the verge of catastrophe or a new beginning." They called for the capacity to reinvent our economies and policies, saying, "If we take this opportunity, we can make peace and prosperity at home. The world is watching."

Several examples in *Forestopia* showed that a hopeful future for community forestry in BC was possible, namely in Mission, Revelstoke and Creston.

I have been interested in forestry in BC for decades, and in recent years I travelled with two registered professional foresters and a land planner to tour forestry-dependent communities in the Interior, the Kootenay region, along the coast and on Vancouver Island. From Mission in the Fraser Valley to Revelstoke and Prince George, we visited communities both large and small and spoke with people interested and involved in community forestry practices. We also visited the upper Columbia River area to meet people involved with the formation of the Columbia River Trust, in towns including Nakusp, Arrowhead and Fauquier.

#### STORY 1: LOCAL IS BETTER—THE LITTLE TOWN OF MISSION

In the early 1950s, the BC government embarked on a major transfer of Crown timber rights to the large forest corporations. These new licences gave the corporations monopoly control over millions of acres on the coast. The new licences were an amalgamation of small, semi-private tenures with massive Crown tenures. It was the first great enclosure of the commons in this province, where 94 per cent of our lands belong to the Crown.

At that time, an accountant and colleague of mine lived in Mission, where the Great Depression had been hard on this sprawling rural municipality. The town took over some 30 per cent of land parcels during the Depression and Second World War from families unable to pay their taxes. Most of the parcels were on the town's forested northern edge. When a group of local residents saw

A new vision for forestry where everyone can win is essential. There is an absolute need for an invigorated market to end the corporate landlord game and the usurping of capitalized Crown assets. that corporations were grabbing Crown land along the coast, they concluded it would be better to have a community tree farm on their northern fringe rather than some absentee forest-company landlord. This activist group convinced the city council that the city should amalgamate the lands they had taken in lieu of taxes with the Crown forest lands, which covered a wide swath of land to the mountains to the north.

Mickey Rockwell was the leader of the project. Mickey, like so many rural BC folk, was a great storyteller, and the Mission tree farm was one special success story. Locals like Mickey saw the potential of a community-owned and managed forest. There could be recreation space for kids to enjoy, thinnings that produced stakes for farmers and enhanced the future of the best trees, campsites for the locals to enjoy, and jobs in good forest management, silviculture and logging. All that and revenue for the town! No mean achievement.

In the process of getting to know the resource, the people of Mission realized that conventional planting of Douglas fir seedlings made no sense on their cold, windy crags. The best species they concluded was yellow cedar, the dominant mature species in their area. But there were no yellow cedar seedlings to be had as no one had generated this species on the West Coast. So Mickey and the folks decided to try to generate seedlings themselves, but failed. They tried again. One night, they put the seeds in the freezer rather than the fridge by mistake. *And presto.* Freezing the seeds was necessary for them to germinate. The folks in Mission achieved what no one else on the coast had—propagating valuable yellow cedar!

This Mission success story—the need, the capacity and the drive of local people to come up with better answers than distant corporations or academics—converted me into a committed regionalist.

#### STORY 2: LOCAL IS BETTER—REVELSTOKE IS THE NEW MISSION

Our group, which included professional land managers, decided in early 2012 to continue our discussion and research by touring various forest communities in the Kootenays, the Cariboo/ Prince George region and Vancouver Island. The journey commenced in Revelstoke, a small city tucked into the mountains in southeast BC.

Revelstoke intrigues me because I played a role in helping establish the community forest tenure when I was a deputy minister for Crown corporations. I had urged Philip Halkett, then the deputy minister of forests, to create the conditions for a community-based licence without which I feared the community would lose its sawmill and many local jobs. The community and the sawmill became holders of the licence.

The former long-time mayor of Revelstoke, Geoffrey Battersby, was the driving force behind the renaissance of this beautiful town and played a critical role founding its tree farm as a community enterprise. He was greatly responsible for the charming downtown, the amazingly successful Downie Street Mill and the community forest, as well as a community-mill entity to convert mill waste to energy. The forester who managed the community forest confided that he had arrived in Revelstoke with a private-sector bias but changed his mind with the opportunity to manage the forest for the longer term. He is now committed to the community-based approach.

All this happened in a region with very difficult terrain, in the Interior wet belt, and with a multiplicity of tree species. The community dealt with it all and came out well financially. Indeed, on our tour, we saw some of their products, including beautifully finished cedar selling for \$2,200 per 1,000 board feet. Jack Heavenor at the Gorman Brothers–owned mill was a formidable manager

**Restoring Forestry in BC** 

This Mission success story—the need, the capacity and the drive of local people to come up with better answers than distant corporations or academics converted me into a committed regionalist.

It proved again that local people using their skills and access to local resources can play a transformational role in their own communities. working with his community colleagues. They understood "value not just volume," in contrast to so many of their competitors. This was the next generation of what I had uncovered in Mission decades earlier. It kept one's hopes alive for the kind of reform desperately needed, proving again that local people using their skills and access to local resources can play a transformational role in their own communities.

#### STORY 3: LOCAL IS BETTER—CRESTON COMMUNITY FOREST IS A MODEL FOR THE COLUMBIA BASIN

Our group visited Kootenay communities including Nakusp, Kaslo, Castlegar, Midway and Creston. Creston was a joy, and another revelation about the benefits of community-based forestry, this time led by long-time BC Forest Service staffer Jim Smith.

First, a side story about Smith's background and some of the complications of his later career in the Forest Service.

Many years earlier, at the end of my term as minister of forests, I was mentoring a young assistant named Andrew Petter, who hailed from Nelson and was employed by Lorne Nicolson, the then housing minister. I told Andrew about one of the ideas I was considering—open dry-land log super-markets for public timber. Crown Zellerbach, a major forest landowner in Oregon, had embarked on such supermarkets and found that they significantly increased their returns.

Years later, young Andrew, now forests minister, remembered that discussion and decided to undertake a pilot project in Lumby, near Vernon in the Okanagan Valley. Smith and one of his Forest Service colleagues were put in charge. From day one it was a huge success. At first, they had a fairly limited number of tree species and timber grades, but over time there were requests for additional species and grades. Indeed, their yard sold almost 60 varieties of raw wood of varying quality due to market demand. At last BC had a real log market in the Interior of the province, and the financial returns were far higher than stumpage or revenue for Crown timber anywhere else in the province.

Strangely, the NDP government of the day found these high revenues disturbing. It was hard to believe except in our various fights with the US Congress; their politicians argued that our low, uncompetitive stumpage fees were a subsidy and they variously threatened, or achieved, duties on our forest products at the border. Over the years we had argued that those fees were not a subsidy, but Smith's good work in Lumby was providing fuel to the American softwood lumber lobby's claims. So what did our government do? It sent auditors and others to the Lumby Yard determined to show that the yard's numbers were faulty and too "high," which they confirmed. Smith and his colleague were let go, and the Lumby Yard was closed down. Despite that ghastly treatment, Smith carried on, and when we met with him years later in Creston, he was still a happy warrior and a great forester now running the successful community forest in Creston.

For those who don't know, Creston is a sunny orchard town on the edge of the East Kootenays whose main industry is the huge Columbia Brewery with its famous Kokanee brand. The brewery, of course, is always rightly concerned about the watershed that produces the water for its beer. The loggers in the area, who worked for absentee corporate landlords, were running roughshod over the local mountains leaving ugly scars and threatening the water supply for both the brewery and the community. Residents were furious and chased the loggers out of town.

A multi-stakeholder group subsequently established a new community forest with Smith as its forester. Smith knew that trust had to be established with the community, and fortunately, his interpersonal skills were substantial: it is hard not to like Jim. Better than that, however, Jim was a very creative forester. He showed us forests he had logged five years earlier where what I called "skinny high-line" intrusions and tiny "polka-dot" clear-cuts were no longer discernible. Even local wildflower meadows were untrammelled. The watershed was actually enhanced by the quality of Smith's work, and residents loved the guy and totally accepted his methods.

Our group of travelling forest researchers argued there was a case for the Columbia Basin Trust (see below) to get involved with this community enterprise. It made sense for the trust funds to be used for better management of critical watersheds, and Smith, the practical man that he is, saw that the trust's involvement could enhance their work. We believed in the possibility of providing a new model for managing our Crown forests and empowering the regions of our province. In Creston, we saw how the Columbia Basin Trust, expanded to include both forest and water management, could become the template for the other regions.

We had been overjoyed by what we saw in Revelstoke (and Golden), and were now convinced that community-led forestry was the right policy track. Our joint discussions resonated with everyone we met in the Kootenays and subsequently in the Cariboo/Prince George and Vancouver Island regions.

The hard reality is that forestry is still our secret failure in this province. The phony "good news" in our mainstream media continues to hide the evidence that confirms M'Gonigle and Parfitt's predictions. Nor does the media report on the good news in Mission, Revelstoke and Creston.

#### STORY 4: CREATING THE COLUMBIA BASIN TRUST

The Columbia Basin Trust was established in 1995 to compensate residents affected by the Columbia River Treaty, which led to three dams after the flooding in the upper Columbia River basin. Another great public servant, James Wood Wilson—a former BC Hydro executive director (and a former professor of mine)—was responsible for resettling people along the Arrow Lakes who were flooded out because of the Columbia River Treaty.

People in communities including Nakusp, Arrowhead, Needles, Fauquier and in between were uprooted and compensated for their land according to the law. Wilson, however, a sensitive, thoughtful man, was concerned that more had been lost by these settlers, and that a different kind of compensation was needed. He urged me to get involved, and I saw the chance to address Wilson's concerns and proposed the concept of the Columbia Basin Trust when I was deputy minister for Crown corporations in the Harcourt government (1992–96).

As I saw it, the trust would share the economic rent of this great waterway with the province. Its leaders would make future choices between new power and economic development versus the environment and other needs while a new Crown corporation, the Columbia Power Corporation, would undertake hydroelectric projects on the BC portion of the Columbia River system working in partnership with the trust. It would be a grand learning curve for the region's residents about their own economy.

At the time, Finance Minister Glen Clark chaired the Crown Corporations Cabinet Committee and heard the proposal to form the trust from our secretariat. He expressed some surprise, saying, "If we do that in the Columbia, people will want it in every river system in the province."

We had been overjoyed by what we saw in Revelstoke (and Golden), and were now convinced that community-led forestry was the right policy track. Smiling, I replied, "I hope so, Minister, I hope so." He laughed and gave approval to form this unique entity.

And so, the Columbia Basin Trust was born, with significant support from Marvin Shaffer, then an assistant deputy minister, and local MLA Corky Evans. Wilson later wrote a small memorable book about these folks losing their quality of life.<sup>19</sup>

Today, with rapid climate change and the need for greater integration of land, forest and water interests in the Creston Community Forest, it is clear that the trust's role should be expanded and empowered to link the management of forests and water on a more substantial scale, again becoming a pioneering model for greater regional empowerment and community control.

<sup>19</sup> Wilson, 1973.

### Conclusion

THE CHALLENGE WE FACE is to tell the truth about the state of forestry in BC. We no longer have annual reports from the ministry, we no longer have a Forest Service and we no longer have adequate data and reporting from either the public or private sectors. So what do we need?

- 1. We need a legislature that is fully informed about the status of our public forest resource.
- We need a forester general, an officer of the legislature who is non-partisan and reports to the House annually.
- 3. We need regional committees that also report to the House for each region of the province.
- 4. We need a Forestry Charter: legislation that will protect and preserve this great public resource to create value and jobs for British Columbians.

We must start at the top in the legislature, however, if citizens in all BC regions are to be empowered. This will make it easier for residents, communities and First Nations to play a transformational role in any regional/community empowerment process, especially if the courts are telling us this is the direction in which we must go. After all, our communities are closely tied to our forest resources. This will be a dramatic change, to democratize the centre in order to empower the communities within and regions encompassing our extensive public forests.

We need a forester general to manage and provide data and information and for monitoring and accountability, and who will also provide feedback to the regions. And we need a Forest Charter as the ultimate guide for us all. We need a provincial vision with sustainability principles, standards and goals, and we need a mission and purpose. We need modern forest practices based on science, and we can learn from our peers in Scandinavia and transfer some of their know-how as principles of the charter.

We must grow our forests for value rather than volume so that their value increases over time. We must extend rotations and undertake thinning. And when our forests are logged, we must increase the value from each log processed. Regions and communities should have more say, and stewardship and monitoring should become public-sector functions.

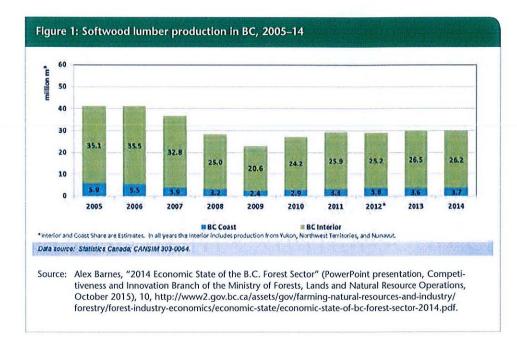
In a sense, we live between two extreme points of view: the status quo, which really represents liquidation and rent theft, and their main opponents, the total preservationists. Some choice!

In between is the evidence-based rational forester like Ray Travers, who, like his Scandinavian mentors, sees a solid science-based middle ground where forest and policy managers focus on value We need a forester general to manage and provide data and information and for monitoring and accountability. People and communities must be empowered at the local level in our diverse regions. both for the land and in industrial plants. New value in a growing forest, in managing the forest and in manufacturing products from our forests is linked and integral to our shared future prosperity.

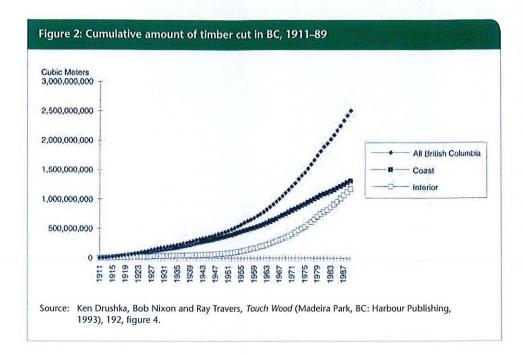
This approach requires real facts and measured results. It also requires real markets so that we are always geared to the highest and best use, and only strong market tests at every stage of the game can assure us of that. People and communities must be empowered at the local level in our diverse regions to work on these issues directly so that local creativity, energy, entrepreneurship and accountability shine through.

Some call that free enterprise. Others call it community enterprise. Some might call it both. It is all of the above, and some call that democracy.

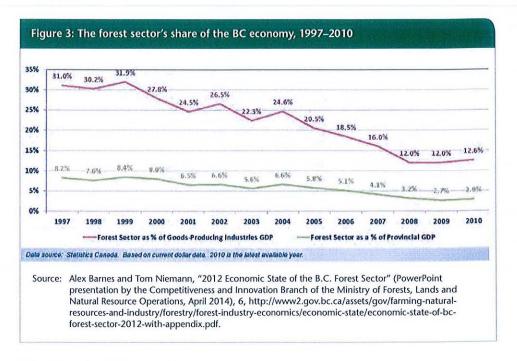
# Appendix: Charts from external sources



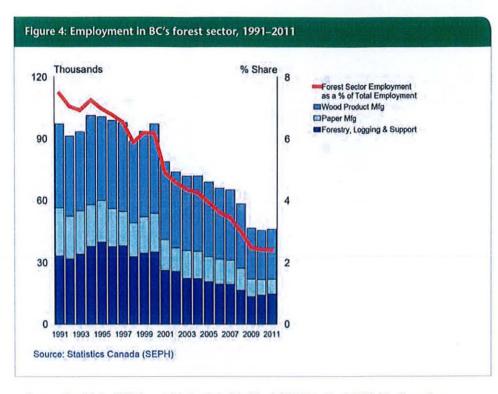
See the very small share of softwood lumber production in coastal BC compared to in the Interior from 2005 to 2014. (In 2014, production in coastal BC was 12 per cent to the Interior's 78 per cent.) See also the decline, from 5.9 million cubic metres in 2005 to 3.7 million cubic metres in 2014.



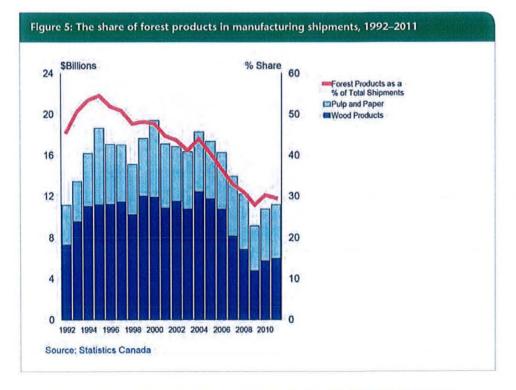
Timber cut on the BC coast was close to 100 per cent of the total volume logged in BC until about 1950.



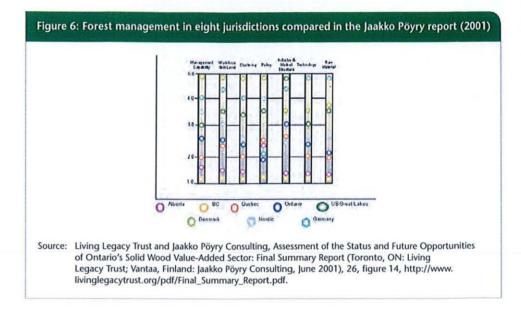
Percentages after 2010 become fairly stable.



Source: Dan Schrier, "BC's Exports Moving Out of the Woods," BC Stats, March 2012, http://www2.gov. bc.ca/assets/gov/data/statistics/trade/bcs\_exports\_moving\_out\_of\_the\_woods.pdf.

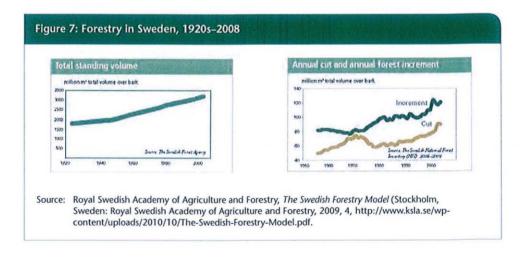


Source: Dan Schrier, "BC's Exports Moving Out of the Woods," BC Stats, March 2012, http://www2.gov. bc.ca/assets/gov/data/statistics/trade/bcs\_exports\_moving\_out\_of\_the\_woods.pdf.



In the 2001 Jaakko Pöyry (a Finnish forest consulting company) forestry study conducted for the Ontario Living Legacy Trust, BC ranked lowest of the eight forest jurisdictions relative to our forest product competitors. This study compared the forest management performance of a number of provinces, US Great Lakes states and several northern European countries using seven forestry benchmarks.

BC ranked lowest in performance for all benchmarks compared to all other jurisdictions. BC's performance is probably worse today because of mills continuing to close and the related loss of work for contractors and of forest worker jobs. The ongoing depletion and degradation of our forests is continuing to affect our competitiveness.



Sweden's timber inventory (standing volume) has been increasing since 1920 because they grow more timber than they log. (In BC, the opposite is true. Our standing timber volume is declining and our cut increasing. Sandy Peel, then chairman of the Forest Resources Commission, addressed the valuation of public timber in the April 1991 report *The Future of Our Forests*, which estimates that in 1991 BC timber from public lands was undervalued by two to four times.)

|                                   | Sweden*     | BC         | Ratio Sweden/BC |
|-----------------------------------|-------------|------------|-----------------|
| Commercial forest land ( Ha)      | 22, 335,000 | 22,000,000 | 1.02            |
| Total volume logged ( Cu.M.)      | 65,100,000  | 48,793,000 | 1.33            |
| Value of production ( \$Cdn)      | 29,213,749  | 13,126,093 | 2.23            |
| Direct forest industry employment | 85,000      | 46,800     | 1.82            |
| Log exports ( Cu.M)               | 2,500,000   | 2,702,000  | 0.93            |
| Log imports ( Cu.M.)              | 5,800,000   | 34036      | 170.41          |
| Annual growth rate Cu.M./Ha/year  | 5.5         | 3.3        | 1.67            |
| Annual growth/year million m³     | 122.7       | 72.6       | 1.69            |
| Percent private forest land       | 81%         | 3%         |                 |

Sources: Swedish Forestry Agency, Food and Agricultural Organization (UN), Statistics Canada, BC Stats, BC Ministry of Forests, Lands and Natural Resource Operations.

Statistics compiled by Ray Travers, RPF, in 2012.

#### BIBLIOGRAPHY

- Barnes, Alex. "2014 Economic State of the B.C. Forest Sector." PowerPoint presentation, Competitiveness and Innovation Branch of the Ministry of Forests, Lands and Natural Resource Operations, October 2015. http://www2.gov.bc.ca/assets/gov/farming-naturalresources-and-industry/forestry/forest-industry-economics/economic-state/economic-state-ofbc-forest-sector-2014.pdf.
- Barnes, Alex, and Tom Niemann. "2012 Economic State of the B.C. Forest Sector." PowerPoint presentation by the Competitiveness and Innovation Branch of the Ministry of Forests, Lands and Natural Resource Operations, April 2014. http://www2.gov.bc.ca/assets/gov/farming-natural-resources-and-industry/forestry/forest-industry-economics/economic-state/economic-state-of-bc-forest-sector-2012-with-appendix.pdf.
- British Columbia Ministry of Forests, Lands and Natural Resource Operations. *Major Primary Timber Processing Facilities in British Columbia: 2014*. Victoria, BC: Ministry of Forests, Lands and Natural Resource Operations, November 2015. http://www2.gov.bc.ca/assets/gov/farming-natural-resources-and-industry/forestry/fibre-mills/mill\_report\_2014.pdf.
- Drushka, Ken, Bob Nixon and Ray Travers. *Touch Wood*. Madeira Park, BC: Harbour Publishing, 1993.
- Hamilton, Gordon. "BC Supreme Court Approves TimberWest Sale." Vancouver Sun, June 28, 2011. http://vancouversun.com/news/staff-blogs/ bc-supreme-court-approves-timberwest-sale.
- Living Legacy Trust and Jaakko Pöyry Consulting. Assessment of the Status and Future Opportunities of Ontario's Solid Wood Value-Added Sector: Final Summary Report. Toronto, ON: Living Legacy Trust; Vantaa, Finland: Jaakko Pöyry Consulting, June 2001. http://www. livinglegacytrust.org/pdf/Final\_Summary\_Report.pdf.
- M'Gonigle, Michael, and Ben Parfitt. Forestopia: A Practical Guide to the New Forest Economy. Madeira Park, BC: Harbour Publishing, 1994.
- Office of the Auditor General of British Columbia. *Removing Private Land from Tree Farm Licences* 6, 19 and 25: Protecting the Public Interest? Victoria, BC: Office of the Auditor General, July 2008. http://www.cathedralgrove.eu/media/01-3-auditor-general.pdf.
- Office of the Auditor General of British Columbia. "An Audit of the Ministry of Forests, Lands and Natural Resource Operations' Management of Timber." PowerPoint presentation, Victoria, BC, February 2012. http://www.bcauditor.com/sites/default/files/publications/files/ Report%20Presentation.pdf.
- Parfitt, Ben. "The Great Log Export Drain: BC Government Pursues Elusive LNG Dreams as More Than 3,600 Forest Industry Jobs Lost to Raw Log Exports." *PolicyNote*, February 27, 2017. http://www.policynote.ca/log-export-drain/.
- Peel, A.L. (Sandy). The Future of Our Forests. Victoria, BC: Forest Resources Commission, April 1991. https://www.for.gov.bc.ca/hfd/pubs/Docs/Mr/Rc/Rc001/Rc001.pdf.

- Royal Swedish Academy of Agriculture and Forestry. *The Swedish Forestry Model*. Stockholm, Sweden: Royal Swedish Academy of Agriculture and Forestry, 2009. http://www.ksla.se/ wp-content/uploads/2010/10/The-Swedish-Forestry-Model.pdf.
- Schrier, Dan. "BC's Exports Moving Out of the Woods." BC Stats, March 2012. http://www2. gov.bc.ca/assets/gov/data/statistics/trade/bcs\_exports\_moving\_out\_of\_the\_woods.pdf.
- Taylor, Russell. "BC Coast Industry Competitiveness: Good News and Bad News." *Truck LoggerBC* 39, no. 1 (Spring 2016): 15. http://www.tla.ca/sites/default/files/truckloggerbc\_spring\_2016\_ final\_lowres.pdf.
- Taylor, Russell. "The State of B.C.'s Forest Products Industry: The Upside Has Started!" Presentation by the International Wood Markets Group for the Association of Professional Economists of BC, March 3, 2011. http://www.apebc.ca/resources/11-02-25%20BC%20 Forests.pdf.
- Travers, Ray. "Putting First Things First in BC's Public Forests: Tenure Reform Not the Answer." BC Forest Professional Magazine, July/August 2014. http://abcfp.ca/web/Files/magazine/ BCFORPRO-2014-4\_WholeMagazine.pdf.
- Wilson, James Wood. *People in the Way: The Human Aspects of the Columbia River Project.* Toronto: University of Toronto Press, 1973.

33



C C P A CANADIAN CENTRE for POLICY ALTERNATIVES BC\_Office

The Canadian Centre for Policy Alternatives is an independent, non-partisan research institute concerned with issues of social, economic and environmental justice. Founded in 1980, it is one of Canada's leading progressive voices in public policy debates.

520 – 700 West Pender Street Vancouver, BC V6C 1G8 604.801.5121 | ccpabc@policyalternatives.ca

www.policyalternatives.ca





# TOWN OF GIBSONS

PO Box 340 474 South Fletcher Road Gibsons BC | VON 1VO T 604-886-2274 F 604-886-9735

Info@gibsons.ca www.gibsons.ca

## OFFICE OF THE MAYOR | WILLIAM BEAMISH

July 16, 2019

0530-60

Honourable Rob Fleming Ministry of Education PO Box 9045 Stn Prov Govt Victoria BC V8W 9E2 EDUC.Minister@gov.bc.ca

#### **Re: Provincial Support for Libraries**

Dear Honourable Rob Fleming,

At the Regular Council meeting of July 9, 2019, the Town of Gibsons Mayor and Council, by way of resolution, supports the City of Victoria's resolutions advocating for the restoration of library funding to a level that reflects both inflationary cost increases since 2009 and the value of this system to the Province.

The Town of Gibsons believes public libraries provide crucial information and resource services to the citizens in our community, and sustainable funding is required for libraries to run effectively.

Sincerely, **Bill Beamish** 

Mayor

Cc: Premier John Horgan via email: <u>premier@gov.bc.ca</u> MLA Nicholas Simons via email: <u>nicholas.simons.MLA@leg.bc.ca</u> UBCM Member Municipalities via email

TOWN OF GIBSONS "Nature is our most valuable asset"





## **CORPORATION OF THE VILLAGE OF POUCE COUPE**

PO Box 190, Pouce Coupe, B.C. VOC 2C0 Telephone: (250) 786-5794 Fax: (250) 786-5257 www.poucecoupe.ca

July 19, 2019

Sent via email

Honourable Rob Fleming Minister of Education PO Box 9045 Stn Prov Govt Victoria, BC V8W 9E2 EDUC.Minister@gov.bc.ca

To the Honourable Rob Fleming,

**RE: Provincial Support for Libraries** 

At the Regular Council meeting of July 17, 2019, the Village of Pouce Coupe received correspondence from several municipalities titled "Request for Provincial Support for Libraries". At that meeting the Village of Pouce Coupe Council passed a resolution to support this provincial request.

The Village of Pouce Coupe Mayor and Council respectfully requests the Province of British Columbia's support and consideration to increase support to restore provincial funding for Libraries. Our Council strongly advocates for the restoration of library funding to a level that reflects both inflationary cost increases since 2009 and the value of this system to the Province.

Mayor Lorraine Michetti

Cc: Premier John Horgan premier@gov.bc.ca MLA John Rustad, John.Rustad.MLA@legbc.ca Member Municipalities



#### **OFFICE OF THE MAYOR**

1100 Patricia Blvd. | Prince George, BC, Canada V2L 3V9 p: 250.561.7600 | www.princegeorge.ca

July 23, 2019

Via email: EDUC.Minister@gov.bc.ca

The Honourable Rob Fleming Minister of Education P.O. Box 9045 Stn Prov Govt Victoria, B.C. V8W 9E2

Dear Minister Fleming:

#### RE: Provincial Support for Libraries

At the Regular Council Meeting of July 15, 2019, the City of Prince George Council unanimously passed a resolution endorsing the City of Victoria's request for Provincial support for libraries.

The City of Prince George Mayor and Council respectfully requests the Province of British Columbia's support and consideration to increase support to restore Provincial funding for Libraries. Our Council supports the restoration of library funding to a level that reflects both inflation cost increases since 2009 and the value of this system to the Province.

Sincerely,

Mayor Lyn Hall

cc:

Premier John Horgan <u>premier@gov.bc.ca</u> MP Todd Doherty <u>Todd.Doherty.C1A@parl.gc.ca</u> MP Bob Zimmer <u>Bob.Zimmer.C1@parl.gc.ca</u> MLA Shirley Bond <u>Shirley.Bond.MLA@leg.bc.ca</u> MLA Mike Morris <u>Mike.Morris.MLA@leg.bc.ca</u> UBCM Member Municipalities

District of Elkford P.O. Box 340 Elkford, B.C. V0B 1H0 P. 250.865.4000 • F. 250.865.4001 • info@elkford.ca • www.elkford.ca

July 24, 2019

Honourable Rob Fleming Ministry of Education PO Box 9045 Stn Prov Govt Victoria, BC V8W 9E2

Dear Honourable Rob Fleming:

#### Re: Provincial Support for Libraries

At the Regular Council Meeting of July 8, 2019, the District of Elkford received correspondence from the City of Victoria dated May 29, 2019 requesting favourable consideration and a resolution of support to restore Provincial funding for libraries. By way of resolution, the District supports advocating for the restoration of library funding to a level that reflects both inflationary cost increases since 2009 and the value of this system to the Province.

The District of Elkford values the vital services that public libraries provide and believes that Provincial restoration of library funding supports Provincial initiatives to eliminate poverty, improve access to education and address social justice in British Columbia.

rovincial Support for

ette

Sincerely,

Dean McKerracher Mayor

Cc: Premier John Horgan, via email: <u>premier@gov.bc.ca</u> MLA Tom Shypitka, via email: <u>tom.shypitka.MLA@leg.bc.ca</u> UBCM Member Municipalities via email

C:\Users\pmovAppData\Local\Microsoft\Windows\INetCache\Content\_O



City of Pitt Meadows

OFFICE OF THE MAYOR

July 24, 2019

File: 0400-50/19

District of West Vancouver 750 17th Street West Vancouver BC V7V 3T3 Sent via email: MayorandCouncil@westvancouver.ca

Dear Mayor and Council:

<u>Re: District of West Vancouver Council Resolution regarding "Confirming Municipal</u> Jurisdiction to Regulate Single-Use Items"

At the regular meeting of Council held on July 23, 2019, Pitt Meadows City Council reviewed correspondence received from the District of West Vancouver regarding their resolution pertaining to the regulation of single-use items.

Pitt Meadows fully supports this resolution and looks forward to the opportunity to support this initiative at the upcoming UBCM Convention.

Yours Truly,

WA Dugward

Mayor Bill Dingwall BGS, LL.B., CPHR

cc: Honourable George Heyman, Minister of Environment and Climate Change Strategy (sent via email)

Honourable Selina Robinson, Minister of Municipal Affairs and Housing (sent via email)

UBCM staff and member municipalities via email



City of Pitt Meadows

OFFICE OF THE MAYOR

August 2, 2019

File: 0400-50/19

The Honourable Rob Fleming Ministry of Education PO Box 9045 Stn Prov Govt Victoria, BC V8W 9EN EDUC.Minister@Kov.bc.ca

Dear Minister Fleming:

### Re: City of Victoria's resolution requesting provincial support for libraries

At our July 30, 2019 special meeting, Pitt Meadows City Council unanimously passed the following resolution with respect to the above:

## "THAT Council:

- A. Support the City of Victoria's resolution for the restoration of provincial library funding; AND
- B. Request that the Mayor write to the Minister of Education expressing Council's support of enhanced library funding."

Libraries are important cornerstones of a healthy community, giving all people equal access to information and resources, while at the same time providing a sense of place for gathering. Our Council is in full support of the City of Victoria's resolution and look forward to supporting it in September at the upcoming UBCM convention.

Yours Truly,

WS Angwall

Mayor Bill Dingwall BGS, LL.B., CPHR

158000v1

- Encl: May 29, 2019 correspondence from City of Victoria
- cc: MLA Lisa Beare via email <u>lisa.beare.mla@leg.bc.ca</u> Pitt Meadows City Council via consent agenda Victoria City Council via email <u>chavelka@victoria.ca</u> UBCM Member Municipalities via email



OFFICE OF THE MAYOR

THE CITY OF VICTORIA

May 29, 2019,

To The Union of British Columbia Municipalities,

I am writing on behalf of Victoria City Council, requesting favourable consideration and resolutions of support to restore Provincial support for libraries.

At the May 23, 2019 Council Meeting, Council approved the following resolution:

WHEREAS WHEREAS libraries are a social justice equalizer that provide universal access to information and learning materials irrespective of income levels;

WHEREAS libraries are now so much more than books, building community and a sense of inclusion;

WHEREAS restoring funding to libraries supports the BC Government's agenda to eliminate poverty, improve access to education, and address social justice in BC;

WHEREAS funding rates have been frozen since 2009 and inflationary costs have increasingly been put on municipal property tax payers which is a regressive approach to funding public libraries;

WHEREAS municipalities face downloading from upper levels of government and have few tools to raise funds,

THEREFORE BE IT RESOLVED that Council request the Mayor write to the Minister of Education, the Premier, and all local MLAs strongly advocating for the restoration of library funding to a level that reflects both inflationary cost increases since 2009 and the value of this system to the Province.

BE IT FURTHER RESOLVED that this resolution be forwarded to other municipalities in the Capital Regional District and across BC requesting their favourable consideration.

We eagerly look forward to your support on this matter.

Sincerely,

Lisa Helps Victoria Mayor

No.1 Centennial Square Victoria British Columbia Canada V8W IP6 Telephone (250) 361-0200 Fax (250) 361-0348 Email mayor@victoria.ca



Patrick Wruck Commission Secretary

Commission.Secretary@bcuc.com bcuc.com Suite 410, 900 Howe Street Vancouver, BC Canada V6Z 2N3 P: 604.660.4700 TF: 1.800.663.1385 F: 604.660.1102

August 1, 2019

Sent via email/eFile

BCUC MUNICIPAL ENERGY UTILITIES INQUIRY EXHIBIT A-1

#### Re: British Columbia Utilities Commission – An Inquiry into the Regulation of Municipal Energy Utilities – Regulatory Timetable Establishment

By Order G-177-19, dated August 1, 2019, the British Columbia Utilities Commission (BCUC) has established an inquiry to examine the regulation of energy utilities affiliated with municipalities and regional districts (Inquiry). The Inquiry will explore issues related to ownership structures and operational arrangements of utilities affiliated with municipalities and regional districts, including the appropriate regulatory status of such organizations under the *Utilities Commission Act* (UCA) in order to provide clarity to the BCUC, utilities and municipalities.

Section 1 of the UCA states that a "public utility" does not include "a municipality or regional district in respect of services provided by the municipality or regional district within its own boundaries", thus offering an exclusion from regulation to these entities under certain circumstances. However, energy services offered in affiliation with municipalities and regional districts are ever changing as local governments strive to achieve environmental and economic benefits for their communities. Ownership and operating structures to achieve these community benefits have become complex. Further, the BCUC has received questions and complaints from individual stakeholders regarding such entities and their need for regulation. Thus, the BCUC seeks to achieve clarity regarding the appropriate level of regulation required to meet the needs of stakeholders while respecting existing oversight tools and objectives at the local government level.

Upon the completion of this Inquiry, the BCUC will consider if it is appropriate or necessary to:

- i) seek advance approval from the Government of BC to offer a class of cases exemption to municipalities and regional district energy systems in certain circumstances; and/or
- ii) make a recommendation to the Government of BC to review the definition of a "public utility" within the UCA as it relates to such entities.

#### How to Participate

The BCUC encourages stakeholders to participate as interveners in this Inquiry and provide valuable insight and perspective to this proceeding. The BCUC understands that energy systems operated in affiliation with municipalities and regional districts may be reviewed and overseen by various other parties. Therefore, the BCUC encourages stakeholders to intervene to ensure the impact and effectiveness of such oversight is represented within this Inquiry. Interveners are able to file evidence, ask questions and make submissions on process. The BCUC Panel will carefully consider all submissions and filings as it prepares its final report for this Inquiry. A <u>Request to Intervene</u> can be submitted on the BCUC website. The deadline to request intervener status is <u>Thursday, September 12, 2019</u>.

1 of 2

Stakeholders who do not wish to intervene, may participate by submitting a <u>Letter of Comment</u> on the BCUC Website. Letters of Comment will be posted on the Inquiry's proceeding webpage and considered by the Panel in the Inquiry's report. The deadline to submit Letters of Comment is <u>Thursday</u>, <u>October 24</u>, 2019.

<u>Interested parties</u> may register with the BCUC to receive automated email notifications of all documents posted by the BCUC to the Inquiry's webpage.

#### About the BCUC

The BCUC is an independent regulatory agency of the Government of British Columbia that is responsible for regulating BC's energy utilities, the Insurance Corporation of BC's compulsory automobile insurance rates, intraprovincial pipelines and the reliability of the electrical transmission grid. We work hard to ensure British Columbians get value from their utilities with safe, reliable energy services and fair energy and basic auto insurance rates, while ensuring the entities we regulate have the opportunity to earn a fair return on their capital investments.

Sincerely,

Original signed by:

Patrick Wruck Commission Secretary

ML/jo Enclosure



Suite 410, 900 Howe Street Vancouver, BC Canada V6Z 2N3 bcuc.com P: 604.660.4700 TF: 1.800.663.1385 F: 604.660.1102

#### ORDER NUMBER G-177-19

#### IN THE MATTER OF the Utilities Commission Act, RSBC 1996, Chapter 473

and

British Columbia Utilities Commission An Inquiry into the Regulation of Municipal Energy Utilities

#### **BEFORE:**

D. M. Morton, Commissioner

on August 1, 2019

#### ORDER

#### WHEREAS:

- A. Section 1 of the *Utilities Commission Act* (UCA) defines a "public utility", in part, as "a person, or the person's lessee ... who owns or operates in British Columbia, equipment or facilities for the production, generation, storage, transmission, sale, delivery or provision of electricity ... or any other agent for the production of light, heat, cold or power to or for the public or a corporation for compensation";
- B. Section 1 of the UCA states that a "public utility" does not include "a municipality or regional district in respect of services provided by the municipality or regional district within its own boundaries" thus offering an exclusion from regulation to these entities under certain circumstances;
- C. In addition to directly owning and operating energy systems, there are several ownership and operational structures in which a municipality or regional district can participate in providing energy services, including: establishing a municipally-owned corporation, entering partnering or joint venture agreements, a franchise agreement or outsourcing operations of a fully owned municipal energy system to a third party;
- D. The ownership and operational structures now available to a municipality or regional district to provide energy services do not appear to be specifically addressed in the UCA and, as such, there appears to be ambiguity regarding whether these ownership and operational structures are "public utilities" or the exclusion to these ownership and operational structures continue, pursuant to the definition in section 1 of the UCA;
- E. In its role of administering the UCA, the British Columbia Utilities Commission (BCUC) is responsible for making findings with respect to the definition of a "public utility" and the applicability of, or exclusion to, regulation under the UCA;
- F. Recent BCUC proceedings including: Sustainable Services Ltd. Geothermal Energy System Status as a Public Utility under the UCA, Creative Energy Vancouver Platforms Inc. Reconsideration and Variance of Order G-88-16, and the Greater Vancouver Sewerage and Drainage District Application for an Exemption from Part 3

of the UCA, have brought forward issues and complaints related to matters of interpretation and paramountcy between the UCA and the *Community Charter* or *Vancouver Charter*;

- G. These proceedings have explored a range of issues related to ownership structures and operational arrangements now available to municipalities or regional districts including: the point at which "services" cease to be "provided by the municipality or regional district"; ownership structure of energy systems entities; the ability of a municipality to enter into a franchise agreement and levy franchise fees without prior BCUC approval subject to the public interest test pursuant to section 45(8) of the UCA; and the regulatory status of entities that own and operate equipment beyond municipal boundaries and whether they fall under the jurisdiction of the UCA or the *Community Charter;* and
- H. Given that the UCA contains an exclusion of a municipal or regional district energy system that is provided by the municipality or regional district within its own boundaries from the definition of a public utility under certain circumstances, and thereby regulation by the BCUC, the BCUC considers the establishment of an inquiry to review the municipal and regional district exclusion from the definition of public utility in section 1 of the UCA (An Inquiry into the Regulation of Municipal Energy Utilities) and a regulatory timetable are warranted.

NOW THEREFORE pursuant to section 82 of the UCA, the BCUC orders as follows:

- 1. An inquiry to review certain aspects of the municipal and regional district exclusion from the definition of public utility in section 1 of the UCA is established.
- 2. A regulatory timetable is established for the Inquiry into the Regulation of Municipal Energy Utilities, as set out in Appendix A to this order.
- Interveners who wish to participate in the Inquiry into the Regulation of Municipal Energy Utilities are to
  register with the BCUC by completing a <u>Request to Intervene Form</u>, by the date established in the regulatory
  timetable attached as Appendix A to this order and in accordance with the BCUC's Rules of Practice and
  Procedure.
- 4. The BCUC requests registered interveners provide written submissions to address the following:
  - Whether a utility affiliated, in some way, with a municipality or regional district is considered a
    public utility as defined by section 1 of the UCA. Forms of affiliation include, but may not be limited
    to:
    - a. The utility's assets are owned by a corporation of which the municipality or regional district is a shareholder or the sole shareholder;
    - b. The utility's assets are owned by a partnership of which the municipality or regional district is a partner, a limited partner or a general partner;
    - c. The utility's assets are owned by a third party, but the municipality or regional district has granted a franchise agreement, a licence and/or has enacted enabling bylaws to facilitate the construction and/or operation of the utility;
    - The utilities' assets are owned by a municipality or regional district but are operated by a third party; and
    - e. The municipality or regional district, by agreement with the utility owner, sets or approves the setting of rates for the utility.

5. Members of the public are invited to provide letters of comment for the BCUC's consideration, by the date established in the regulatory timetable attached as Appendix A to this order. Letters of comment must be in the Letter of Comment Form and be submitted on the BCUC's website, or submitted by email to commission.secretary@bcuc.com, mail, courier or personal delivery to the British Columbia Utilities Commission, 4th Floor, 900 Howe Street, Vancouver, BC, V6Z 2N3.

DATED at the City of Vancouver, in the Province of British Columbia, this 1<sup>st</sup>

day of August 2019.

**BY ORDER** 

Original signed by:

D. M. Morton Commissioner

Attachment

British Columbia Utilities Commission An Inquiry into the Regulation of Municipal Energy Utilities

## **REGULATORY TIMETABLE**

| Action                                                | Date (2019)            |
|-------------------------------------------------------|------------------------|
| Intervener registration                               | Thursday, September 12 |
| Intervener written submissions and letters of comment | Thursday, October 24   |
| Further process                                       | To be determined       |