

Galmon Lem

Fruit Farms at Salmon Arm c.1910

City of Salmon Arm Community Heritage Register

Final Report 10 February 2010



Alexandra Avenue c. 1930



SS Andover at Salmon Arm 1909 (C.E. Woodbridge photo)



Contents

ntroduction .	•	•	•	•		3
Historical Context Sta	tement					4
Thematic Framework	•				•	12
Summary of Communi	ty Cons	ultation				13
Statements of Significa	nce	•				18
Next Steps .						88
Appendices .			•	•	•	90



Aerial view of Salmon Arm in 1928 (Salmon Arm Museum 2007.20.23)

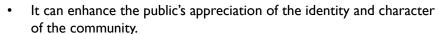
Introduction

The City of Salmon Arm has begun the process of creating a Heritage Register to document the significance of its historic places and put in place a framework for planning which takes into account these important heritage resources. This report is the synthesis of the historical context, thematic framework and community consultation which were used to inform the creation of the city's first 15 statements of significance to be placed on the B.C. Register of Historic Places.

The City of Salmon Arm's Heritage Register is an official list of historic places, specific to the community, which have been identified by the local government as having heritage value or heritage character. The development of the Heritage Register will enable the City to understand and identify the significance of its historic places, to monitor heritage properties for proposed changes, and to integrate heritage conservation activities into other local government land use planning processes.

The Register will also ensure the inclusion of the community's historic places on the British Columbia Register of Historic Places, the official provincial listing of historic places that have been formally recognized for their heritage value by the provincial or local governments. Listings on the BCRHP may also be included on the Canadian Register of Historic Places, a register of registers which is the most important Internet-based heritage tool in Canada.

While listing on a Heritage Register does not include designation or other protection, it does have a number of benefits:



- It can facilitate public access to heritage information.
- It provides a means of informing property owners and prospective buyers of a property's heritage value.
- It can facilitate the integration of heritage conservation into community planning and play a role in enhancing community sustainability.
- It provides a tool for determining eligibility for heritage programs and incentives.
- It provides eligibility for special provisions within the BC Building Code Heritage Building Supplement for heritage properties.
- It allows a local government to consider protective action such as temporarily withholding demolition permits and building and development approvals, ordering heritage inspections, or monitoring changes in properties through a licensing and permit application process in order to discuss possibilities for incentives and voluntary protection of a heritage resource.



Front Street c.1930 (BCAR b-04521)

Historical contexts:

- Identify and explain the major themes, factors and processes that have influenced the history of an area
- Their objective is to provide a framework to investigate and identify heritage resources
- They are not intended to be a detailed account of all aspects of the history of an area
- They are not intended to replace histories designed to serve other purposes



Constable Johnnie James and his wife Jennie 1915 (Salmon Arm Museum 1983.12.50, HJ Perrier photo)

Historical Context Statement

"We need to...retain a sense of who we were in the past." This observation by a participant at a heritage presentation held in Salmon Arm in November 2008 reflects the widespread appreciation that this community of 17,500 is more than people and buildings in the present day. By whatever measure, Salmon Arm comes across as one of the most committed communities in British Columbia to a self concept that links yesterday and today into a meaningful whole.

The principal attributes animating the history of Salmon Arm will inevitably differ depending on who is reflecting on the past, but six stand out as having broad-based relevance across time. Together these six explain why it is this southern interior community puts high expectations on itself and on others to value the past alongside today.

I. Enduring First Nations presence

The First Nations presence goes back thousands of years and continues to contribute to Salmon Arm's diversity. The traditional territory of the Shuswap people, who call themselves the Secwepemc, extends over a much larger area than Salmon Arm. As happened to First Nations across British Columbia, they were with the arrival of Europeans vying for their land confined to reserves. Shuswap chiefs' protests that the reserves allotted them were too small and laid out "in some places against our will, as if we had been slaves and had no rights to our lands," were without effect. By 1877 fears were growing that the Shuswap and their neighbours the Okanagan might resort to open conflict as was occurring south of the border. While cooler heads prevailed and additional reserves were laid out, including west of Salmon Arm in 1884-85, the tension made a much larger point about the unfairness of actions benefiting newcomers at the expense of indigenous peoples.

Despite First Nations long being kept out of sight, their presence surfaced from time to time on Salmon Arm sensibilities, as with "a half rotted dugout Indian canoe" concealed in the bullrushes around a small lake that was unearthed, together with "several stone axes," in the late 19th century. ³ Local Shuswap subsequently shared stories passed down to them of raiding parties from the south who had been repelled at that location.

I Feedback offered at City of Salmon Arm, Public Presentation on draft Salmon Arm Heritage Strategy, November 6, 2008, quoted in *Heritage Strategy:The City of Salmon Arm* (Kelowna: Hobson & Associates, 2009), 79.

² Petition in seven Shuswap chiefs to BC Superintendent of Indian Affairs, I.W. Powell, late 1874 or early 1875, quoted in Cole Harris, *Making Native Space: Colonialism, Resistance, and Reserves in British Columbia* (Vancouver: UBC Press, 2002), 84.

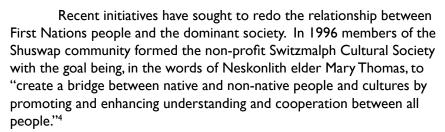
Roland A. Jamieson, "J.D. 'Jack' McGuire of Salmon Arm: The early years, 1889-1909," Okanagan History 53 (1980): 32.



Tappen Bay, Shuswap Lake 1913 (Salmon Arm Museum 1983.10.16, F. Duncan photo)



Summer on the Shuswap 1916 (Salmon Arm Museum 1987.110.01, N.S. (Dick) Richards photo)



2. Bounteous natural setting

From the earliest times to the present day, Salmon Arm residents have valued their proximity to nature. The city's name, which speaks to its location on the Salmon River arm of Shuswap Lake, reminds residents on a daily basis of the interplay between themselves and the natural world.

As well as enjoying the natural setting on an individual basis, Salmon Arm residents, young and old, have done so collectively. Efforts to save as much as possible of Shuswap Lake's foreshore go back at least to 1962. A Shuswap Naturalists Club was formed in 1970, the Salmon Arm Bay Nature Enhancement Society in 1988, and the Shuswap Trail Alliance Society in 2005. Whatever the time of year, Salmon Arm's downtown wooden wharf, reputedly the longest freshwater wharf in North America, offers a view of both a bird sanctuary and an ecological reserve.

Salmon Arm's bounteous natural setting has encouraged retirees into the area. They have come in such large numbers that in 2006 Salmon Arm was the 6th largest mid-size urban centre in Canada in terms of persons 65 years and older. Almost a quarter of Salmon Arm's population (22.6%) was in that category.

3. Transportation node

Roughly halfway between Vancouver and Calgary and north of the Okanagan Valley, Salmon Arm was a latecomer compared to some other locations in British Columbia's southern interior. Early explorers did not pass by. It was neither a long lived fur trade post nor on a gold rush route.

Salmon Arm originated and thereafter benefited from its location on the transportation lines that soon spanned the young province. Long before Salmon Arm came into existence, Shuswap Lake provided First Nations people with a critical means of transport. It was the construction of the Canadian Pacific Railway in 1884 and trains arriving a year later that gave the impetus to non-First Nations settlement. The provincial Williams Directory of 1890 described Salmon Arm as "a



Rocky Mountain Ranger Boys leaving for WWI 1915 (Salmon Arm Museum, H.J. Perrier photo)

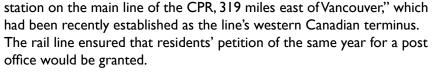
⁴ Mary Thomas, quoted in Heritage Strategy: The City of Salmon Arm (Kelowna: Hobson & Associates, 2009), 23.



Salmon Arm CPR station 1913 (Salmon Arm Museum 1977.99.158, H.J. Perrier photo)



SS Andover 1909 (Salmon Arm Museum 1977.99.40, R. Lingford photo)



Salmon Arm's status as a transportation node was signaled by its train station becoming the core around which the city formed. With the railway came private enterprise. Dutch Charlie's, a brewery and gambling house, opened in the late 1880s. The first hotel opened in 1895, a decade prior to Salmon Arm being incorporated as a municipality. In 1906 the first bank arrived and the next year the Salmon Arm Observer began publishing, continuing to do so into the present day. The public attributes associated with a town having easy access to transportation all made their appearance, including a drug store in 1909. Salmon Arm was incorporated as a city on March 12, 1912.

While never far from view, Salmon Arm's status as a transportation node again came to the fore in the years of midcentury. By this time streets were being paved and sidewalks becoming commonplace. The major event was the completion of the Rogers Pass section of the Trans-Canada Highway in 1962. Salmon Arm now became a service centre along the way. Easier access made more visible than ever Salmon Arm's bounteous natural setting, attracting both tourists and retirees.

4. Economic opportunity

Unlike many British Columbian communities dependant on a single economy, Salmon Arm residents have had options that have waxed and waned over time.

Excellent farmland accessible by the new rail line turned attention early on to agriculture. The Salmon Valley was surveyed for settlement in 1887 with the first settler arriving a year later. The relatively small overall land base meant that large land developers did not move in, as occurred farther south in the Okanagan Valley. Rather it was individuals who made the running.

The appeal of the Salmon Arm area with its rich delta soil was enhanced by greater annual rainfall at 15 inches (370 mm) than in other parts of the Okanagan Valley. There it ranged from 13" (320 mm) at Vernon to 11" (280 mm) at Kelowna and 10" (250 mm) at Penticton. It was even less at some other southern interior locations, such as Kamloops with just 8" (200 mm). As a consequence, irrigation was not as necessary around Salmon Arm, particularly at lower levels, as it was at these other locations.

The earliest farms, or 'ranches' as they were sometimes termed, tended to be relatively simple affairs. The farmhouse might be a single



Meet me at the S-A-F-E 1915 (Salmon Arm Museum 1983.14.92, H.J. Perrier photo)



Six year old Gravenstein apple tree c.1909-1914 (Salmon Arm Museum 1983.14.92, R. Lingford photo)



Salmon Arm Farmer's Exchange feed store 1914 (Salmon Arm Museum 1983.14.103, R. Lingford photo)



John (Jack) Thornton's mine on Mount Ida 1913 (Salmon Arm Museum 1987.43.17)

room with walls of logs and a ladder to the second floor containing sleeping accommodations for the children. One of the challenges, especially for those new to the occupation, was to find the most suitable crops. The Kamloops Inland Sentinel newspaper reported from Salmon Arm in 1894 that "the principal interest is the raising of vegetables, for which there is an excellent market." Many families added cows and chickens to the mix. The downsides soon became evident, ranging from uncooperative weather at a time vegetables should be ripening to American competition from south of the border to the expense of getting produce to market, the railway's rates not being as competitive as they might have been. While some moved on, leaving in their wake, as the local teacher put it, "forsaken homesteads," others persevered.

Valleys west of Salmon Arm were increasingly given over to dairying and general farming, the higher benches to the east to fruit growing. It was farmers acting together who sometimes took the initiative to construct roads to get their products to market or, in the case of grain, to the nearest flour mill. Fruit growing created its own infrastructure. In 1907 growers addressed the difficulties of selling fruit, which was mostly apples, by joining together to form common packing and marketing facilities. The industry, however, never turned to irrigation which might have led to higher yields. A severe winter in 1949-50 with clear weather and temperatures down to -38° F killed off many trees. The natural disaster accelerated the subdivision of orchards into smaller holdings or wholly residential use.

Lumbering also gave economic opportunity. From early on small mills, some of them gradually expanding in size and purpose, provided lumber for local purposes and also railway ties and poles. A blacksmith shop that was founded in 1912 expanded into a major North American manufacturer of sawmill equipment. Lumber and, later, plywood manufacturing took off after the Second World War. Today wood product manufacturing includes log homes.

Tourism came into its own both generally in British Columbia and in the Salmon Arm area in the buoyant economic times following the Second World War that saw major improvements in roads making it easier to travel for pleasure. Shuswap Lake's sandy beaches have encouraged recreational tourism, the lake itself being conducive to water sports including house boating and power boating.

^{5 &}quot;Salmon Arm Notes," Inland Sentinel, February 23, 1894.

⁶ Jessie McQueen to BC Superintendent of Education Stephen D. Pope, September 7, 1896, quoted in Jean Barman, Sojourning Sisters: The Lives and Letters of Jessie and Annie McQueen (Toronto: University of Toronto Press, 2003), 162; also available online at http://atlanticportal.hil.unb.ca/acva/en/mcqueen/



Clean up day in Salmon Arm, Montebello Hotel 1913 (Salmon Arm Museum 1977.99.28, R. Lingford photo)



Feeding the ducks at Little Lake 1909 (Salmon Arm Museum 1983.14.72, R. Lingford photo)

5. Commitment to community

Compared to many other towns and cities around British Columbia, Salmon Arm's history has been characterized by committed residents there to stay. A teacher observed as early as 1894:"They are a contented lot—those Salmon Armers, & have great faith in the future of their Valley." A woman writing over a century later felt much the same way. "I have always felt that growing up in Salmon Arm was like winning the lottery of places to call home."

Of course, not everyone stayed over the long, or even the shorter, term. Some found farming not to their liking, others were tempted away by another occupation or transferred as part of their job. Some could not abide the mosquitoes ever present in the summer during the early years or simply wanted a change. All the same, many, perhaps most, stuck with Salmon Arm. The commitment to community that early developed among residents very likely figured into decisions whether or not to remain.

One of the imperatives for male settlers thinking of settling down, whatever the location, was to find a wife. Some of those committed to the community becoming Salmon Arm turned to the nearest newspaper, the Inland Sentinel, to plead their case: "Wanted – Twenty-seven marriageable young ladies to pay a visit to Salmon Arm. None need apply who do not want to take a rancher." Two months later one of them followed up with another notice:

Mr. F.W. McGregor, of Fairview ranch, Salmon Arm, late of the SENTINEL staff, is erecting a handsome residence. Mr. McGregor intends to take unto himself a wife. It is pleasing to know that the advertisement placed in the SENTINEL a short time back is producing such fruit. And still there's more to follow. ¹⁰

A gossipy letter written a year and a half later by a farmer's wife suggests that McGregor, if indeed the reference is to his wife, may have gotten more than he bargained for: "Mrs. Bessie Savage McGregor is also in an interesting situation, or thinks she is, she told me for a fact when she had only "gone a week past the time." By the way she started in, I think she intended to spend the nine months in bed, with intervals of visiting, but I told her that bed in the daytime was the worst possible place for her, and so scared her out of it."

Annie Gordon to her mother, April 10, 1894, quoted in Jean Barman, Sojourning Sisters: The Lives and Letters of Jessie and Annie McQueen (Toronto: University of Toronto Press, 2003), 148; also online at http://atlanticportal.hil.unb.ca/acva/en/mcqueen/

⁸ Joan (Nancollas) Lyons, "Salmon Arm Memories," Okanagan History 69 (2005): 20.

^{9 &}quot;Salmon Arm Notes," Inland Sentinel, November 18, 1893.

[&]quot;Salmon Arm Notes," Inland Sentinel, January 19, 1894.

II Annie Gordon to Jessie McQueen, September 7, 1895, in McQueen Correspondence, on line at http://atlanticportal.hil.unb.ca/acva/en/mcqueen/



Light opera performance of Girl of the Bandolier 1915 (Salmon Arm Museum 1983.10.160, J.F. Leonard photo)

The commitment to community meant giving priority to the three imperatives of schools, churches, and medical care. The first school opened in 1890, a second followed five years later, and others not long after. A Methodist minister arrived in 1894, to the delight of this same farmer's wife living about four miles from the Salmon Arm train station: "It is a great Methodist settlement, no liquor allowed, about seventy five families in the valley....They are a very good class of people, and the land is among the best in B.C."

The Catholics, Presbyterians, and Anglicans were not far behind. The first doctor set up shop early in the new century, a private hospital opened in 1912. A telephone system began operation in 1911. Other city amenities soon followed, including a fire department in 1913 and both electricity and a municipal water system in 1914. By the time of Salmon Arm's incorporation as a municipality in 1905 and as a city in 1912, or shortly thereafter, the basic infrastructure encouraging long term commitment to community was in place.

Community commitment has also characterized the economy. As early as 1896, farmers formed the Fruit Growers' Association and the Salmon Arm Farmer's Association. In 1907 fruit growers organized themselves cooperatively as the Salmon Arm Farmers' Exchange, which five years later packed over 20,000 boxes of apples and over 2,000 boxes of plums and pears. In 1915 dairy farmers followed suit by forming the Salmon Arm Co-operative Creamery Association, which like the fruit growers soon constructed its own processing plant. Boxes of the principal crop of apples dispatched cooperatively peaked in 1946 at 456,000, just prior to the disastrous winter of 1949-50 which resulted in fruit growing's decline to such an extent that the Exchange closed its last packing house in 1958.

Among other organizations, the Farmers' and Women's Institutes long contributed to sociability in Salmon Arm, much as they did in many other British Columbian and Canadian communities. The Salmon Arm Farmers' Institute, founded in 1898, was one of a number of groups for men, whereas the Women's Institute, on its formation in 1909 being the first in the British Columbian interior, became a major means for women to channel their commitment to community. Just four years later some forty members proudly posed for a group photo. Numbers were so large chairs were especially purchased for the monthly meeting, being shunted to whichever of the larger homes in the community it was being held. Membership peaked at over a hundred, by which time meetings took place in public buildings around town. In 1922 the WI

¹² Jessie McQueen to her mother, August 18, 1894, quoted in Jean Barman, Sojourning Sisters: The Lives and Letters of Jessie and Annie McQueen (Toronto: University of Toronto Press, 2003), 150; also online at http://atlanticportal.hil.unb.ca/acva/en/mcqueen/

constructed Institute Hall, which then became a centre for community activities ranging from banquets to dances to bake sales to Boy Scout and Girl Guide meetings. Due to costs of upkeep, Institute Hall was sold in 1964 and subsequently demolished. The Women's Institute turned its attention to the construction of a community retirement home, Pioneer Lodge, which opened in 1982. The Salmon Arm Women's Institute disbanded in 1992 due to, as put in its final resolution, "advancing years (the average age of members is eighty-five) and varying degrees of health problems." ¹³

One of the other longest lived ways in which commitment to community has manifested itself is the much loved Salmon Arm Fall Fair. Initiated by the local Fruit Growers' Association, it began in 1897 as an agricultural exhibit giving residents the opportunity to show off the many products – vegetables, fruits, grain, flowers, dairy products – being produced on local farms. Horse raising and athletic competitions contributed to its appeal, as did the addition a year later of livestock and fancywork exhibits and, in 1909, a baby show. The Women's Institute began to serve tea, while service clubs ran a carnival and sold hot dogs and ice cream. The mid-20th century saw such additions as a logging show, midway and commercial exhibits, and expansion to two and then three days among other annual events encouraging a sense of community.

Sports and the arts have encouraged a sense of community. Hockey, curling, lacrosse, baseball, softball, and soccer have all long been played. The Salmon Arm Memorial Arena, constructed as a provincial centennial project, opened its doors in 1958. Live theatre got a permanent home in 1980, the visual arts in 1994. Among annual events is a Roots and Blues Music Festival attracting up to 15,000 visitors and residents in August of each year.

6. Attention to heritage and history

The commitment to community characterizing Salmon Arm extends, very importantly, to heritage and history. Interest in built heritage has centered on the R.J. Haney Heritage Village. The Haney farmhouse constructed in 1910 was donated to the city in the mid-1980s, being municipally designated as a heritage site in 1991. Other buildings were moved nearby, creating a main street. The resulting 40-acre site is a combination of older buildings and models or replicas with the Haney farmhouse at its heart. Moved buildings include a log farmhouse from the 1890s, Chinese cook house from about 1900, church from 1911, school from 1918, private home from the mid 1920s, and gas station from 1927. Exhibits in the heritage village turn attention to such diverse aspects of Salmon Arm's past as conifer seeds and an



Haney Heritage Village 2005 (Duncan Myers photo)

¹³ Extraordinary resolution passed at May 1992 meeting of Salmon Arm Women's Institute, quoted in Yvonne McDonald, "Salmon Arm Women's Institute," Okanagan History 57 (1993): 63.



Haney House 2005 (Duncan Myers photo)



Haney House 2005 (Duncan Myers photo)

operetta originally performed in 1915. The volunteer energy and time expended by individuals and community groups to make the R.J. Haney Heritage Village the site it is today exemplifies community commitment.

Interest in Salmon Arm's history is long lived. Local historian Ernest Doe published History of Salmon Arm, 1885-1912 (Salmon Arm: Salmon Arm Observer, 1947) and a successor Centennial History of Salmon Arm (Salmon Arm: Salmon Arm Observer, 1971), which are models for their meticulous research. Subsequent histories include A Salmon Arm Scrapbook (Salmon Arm: Salmon Arm Museum and Heritage Association, 1980) and Denis Marshall's Salmon Arm's Historic Routes and the People Behind the Names (Salmon Arm: Okanagan Historical Society, 1995), Fleeting Images of Old Salmon Arm: Coming of Age Through a Camera Lens (Salmon Arm: Salmon Arm Branch, Okanagan Historical Society, 1998), and Photographic Memory: Salmon Arm's Past in Essays and Pictures (Salmon Arm: Salmon Arm Branch, Okanagan Historical Society, 2007).

Salmon Arm's history is also valued in other forms. Residents have played an important ongoing role in British Columbia's best regional history organization, the Okanagan Historical Society founded in 1925, contributing numerous articles to its annual journal Okanagan History on aspects of the past. From 1983 Salmon Arm has had a regional director on the OHS board. A separate Salmon Arm branch of the OHS was formed in 1989. The annual Salmon Arm Fall Fair has not lost sight of its original function of recognizing residents' personal achievements from produce to animals to crafts. One of its newer elements is Memory Lane containing both displays and interactive exhibits reminding visitors of everyday life in earlier times.

The origins of the Salmon Arm Museum, now located in the R.J. Haney Heritage Village, go back in time to four residents offering to share their collections with the general public on the condition a fire-proof building was constructed to house them. A non-profit society was formed in 1963 and a specially constructed building opened four years later. The museum's archives contain the papers of Salmon Arm historian Ernest Doe and an excellent collection of photographs from the early 20th century, on which Denis Marshall partially drew for his Fleeting Images book. Respect for history and heritage runs deep in Salmon Arm.

Historical themes:

- Put a resource historically in place and time
- Unite a variety of actions, events, functions, people, place and time
- Prevent the concentration on any one particular type of resource, period or event in history
- Ensure that a broad range of heritage resources is considered, touching on many aspects of the region's history
- Flow across all peoples, places, and time periods

Thematic Framework

The following six themes have been developed specifically for the City of Salmon Arm to enable a concise understanding of its heritage context and its heritage resources:

- I. Enduring First Nations presence
 - Role as first inhabitants
 - Contribution to culture
 - · Learning from the past
 - · Local knowledge and wisdom
- 2. Bounteous natural setting
 - Appreciation for the beauty of the region
 - Economics potential of the natural setting
 - Recreation potential
 - Sustainability
- 3. Transportation node
 - Contributor to early community growth
 - Water craft on Shuswap Lake
 - Canadian Pacific Railway
 - Roads and highways
 - Current contribution to the profile of the place
- 4. Economic opportunity
 - Stable economy over time
 - Agricultural importance
 - Ecomonic contribution to present built environment
 - Lumbering
 - Tourism
 - Diversity of retail opportunities
- 5. Commitment to community
 - History of co-operatives
 - Cooperation as a current key strength
 - Diverse cultural makeup
 - · Arts and culture
 - · Education and health
- 6. Attention to heritage and history
 - · Importance to community's quality of life





Values workshop September 2009

Summary of Community Consultation

A heritage values workshop was held in Salmon Arm on 25 September 2009. The purpose of the workshop was to have participants review the preliminary work developed by the team, and to have an opportunity to express their community heritage values generally, and as related to heritage sites specifically. The workshop was designed based on the fact that one of the most important concepts in current heritage planning and assessment is that of values-based management. Heritage value describes how communities such as Salmon Arm recognize the significance of the resources which embody its heritage character.

A compilation of the material gathered at the workshop can be found in Appendix A.

1.0 Review of Previous Work

As a starting point, participants were asked to review the previously identified heritage values from the Salmon Arm Heritage Strategy report (See Appendix B). They were asked to consider the following question: Is the list complete? Is there anything that should be added to this list?

2.0 Breakout Session I

The goals of breakout session I were to have participants review the historical context statement and thematic framework prepared by the consultant team based on a synthesis of previous research. The historical context statement is intended to identify the broad patterns and stories of a community, while the thematic framework is a succinct listing of important themes developed to assist in the selection and assessment of heritage resources.

Participants were asked to consider the following questions:

- a. After reviewing the historical context statement and the thematic framework, are there any key stories or values we have missed?
- b. Why are the identified themes important to the history of Salmon Arm and to you as a community?

The participants were led through a theme-by-theme analysis, and were easily able to find heritage values that were related specifically to each theme. The resulting information has reinforced the themes and the related historical context. An understanding of why the broad themes are important to the community was established, and the values grouped according to themes.



Values workshop September 2009

The following is a summary of the values placed by participants on each theme:

Enduring First Nations Presence

Participants valued the fact that First Nations have always lived here, and that their continued presence imparts a cultural diversity and a wisdom that is valued by the community.

Bounteous Natural Setting

This theme was valued for both the area's beauty and for the economic potential of the natural setting - including resource extraction and recreation - as well as for the potential of the area's natural resource to contribute to sustainability.

Transportation Node

This theme was valued for the role of transportation in Salmon Arm's growth as a community and as a current contributor to the high profile of the city and the region.

Economic Opportunity

This theme was considered significant for the ways in which a relatively stable economy, including a wide diversity of retail opportunities, was important in allowing the community to grow historically, as well as being critical to Salmon Arm's current viable economy.

Commitment to Community

Participants valued this theme because it both represents the past - through the use of co-operatives and other means to work together for the betterment of the community - and in the present, as one of the City's key strengths. This theme is also valued for the important and recognized role of arts and culture to Salmon Arm. It also includes ideas about arts and culture, other specific cultures, such as the Finns, Chinese, Japanese and the role of education and health in the evolution of Salmon Arm

Attention to Heritage and History

This theme was considered to be valuable because heritage is so important to the life of the community, both through the conservation of physical attributes and through other means, such as oral histories, traditions and art. It is also valued for its role in community pride.

3.0 Breakout Session 2

This session was designed to have participants relate the values and themes discussed in breakout session one to specific historic places in Salmon Arm. In this way, community values are engaged as the criteria in selecting sites for the Heritage Register. Participants were also asked to address many aspects of heritage, beyond buildings, including natural features, landscapes, views, industrial sites and others. Also important was to have the participants articulate why a particular resource was important, based on historical, cultural, aesthetic, educational, scientific, social and spiritual values.

Participants were asked to consider the following questions:

- a. Thinking broadly about heritage, what are some of the places in Salmon Arm that represent the identified themes and values?
- b. Why are these places important to the community?

While general locations dominated the group discussions at the beginning of the session, the participants were able to move from the more general places and their values to specific buildings and their values. This was important given the criteria for downtown commercial and residential buildings be the focus of this phase of the register.

The following table summarizes the identified places and their associated values as identified by the participants:

What (historic place)	Why (significance or value)	
Art Gallery	Cultural and historic hub, centre through the times Architectural significance, Enderby brick	
Old Courthouse	Highly visible building with historical significance	
Downtown core	Gathering place through times, pedestrian oriented, compact, ambiance Urban quality and space: potential for seating areas Spend time in town Residential character: integrated with commercial, small scale residential Economic vitality	
Municipal Hall		
Orchards	Reminder of early fruit growing industry	
Sinclair House 1491 16 St. NE		
1651 2 Ave. NE	House on former B.W. Ball farm, built by Ball/Colter 1910-12	
Harris Street historic neighbourhood	Collection of historic houses, character street, lovely walking route	

Mount Ida and surrounding	Backdrop to town
mountains	Spiritual and First Nations relevance
	Geological source of significance
Foreshore	Prime community resource: ecosystem, recreation, accessibility, biodiversity
Wharf	Historical significance. Lake access while protecting biodiversity
McGuire Lake	Natural gateway to town Theme of community: town on the water surrounded by mountains
Salmon River Valley	Origins of agricultural community, roots of agriculture
Shuswap Lake	Our identity: centre of Shuswap Lake, salmon bearing lake Historical means of transportation Recreational paradise, source of artistic inspiration
Fairgrounds and Blackburn Park	Historical and current identity: Roots and Blues Festival, Fall Fair
Canoe Beach	Historical access to lake
Forests	Source of clean air, source of economic activity
Green throughout community	Source of lushness that Salmon Arm is identified with
Merchants Block	An element defining the town's historic centre, built 1929
	Value due to its character and history
CPR Station	Has not changed architecturally
Reid House	1916 Eaton's catalogue house
550 6 St. SE	Haydock House, built 1912
Peter Street	Trees
Baptist Church	An early church
Wood's House	
Memorial Arena	Money to build it raised by veterans in memorial to WWII (similar to Salmar)
Salmar Classic	Community owned Value due to its character and history
McGuire Lake brick houses	Possibly Enderby brick, unique building material
Mt. Ida Hall	, , ,
Masonic Hall	
5421 70th Street SW	Not many working barns like this, in good shape, being used properly
Agriculture and greenspace	"Aaahh" moments, the reason we're here
Viewscapes:Tank Hill coming into town, the doughnut looking from Blackburn part to Mt. Ida	"Aaahh" moments, the reason we're here
Kault Hill East	Defining viewscape tied to water flow/green
Water flow from Mt. Ida	Sub-irrigates the Salmon Valley farms, the water source is a value, it keeps things green, promotes vegetation

Salmon Valley farms	Green, viewscape, economic value		
Salmon Arm estuary	Ecological significance, world class viewscape, visually defines Salmon Arm. Tourism/economic opportunity		
Surrounding hills	Greenscape, viewscape Moratorium on development an important part of the natural and social value to the community		
Foothills Road	Historic corrugated log road (due to water flow)		
Black cottonwoods along rivers	Bird perching, salmon spawning, ecological importance Aesthetics, viewscape		
The Ponds	Connected to streams Ecological, aesthetic, agricultural values		
Significant trees: willows, poplars by waterfront walkway	Historical planting, aesthetic values		
91-1st Street E	Good example of building style in that neighbourhood		
Community gathering places: Wharf, Blackburn Park	Community gathering		
Cenotaph	Community gathering, historical, storytelling, memorial values		
Neighbourhood residential streets	Character streets, clusters of old homes, lovely walking routes		
Green pockets, greenway corridors, old trails in remnant orchards throughout city	Ecological, recreational/park, tourism, historical, spiritual values Greenways liaison committee is inventorying		
Haney Heritage House and its site	Important site for community heritage and learning		
Canoe	Historic homes, United Church, community hall Needs a little workshop and walkabout		
The Mill (Fed. Co.)	Historical, economic values		
Gleneden	Ski jump, stone wall Historical values		

Statements of Significance

The following Statements of Significance have been prepared for The City of Salmon Arm Community Heritage Register:

- I. Municipal Hall
- 2. Court House
- 3. Post Office
- 4. Merchants Block
- 5. Bank of Hamilton
- 6. Haydock House
- 7. Baptist Church
- 8. Bank Manager's House
- 9. Lyman House
- 10. R.H. Neelands House
- 11. Collier House
- 12. M.M. Carroll House
- 13. Matthews House
- 14. 171 | Street SE
- 15. Presbyterian Manse
- 17. Drummond House
- 18. Buckell House
- 19. Wood House
- 20. Salmon Arm Consolidated High School
- 21. Fair Grounds
- 22. Bromham House
- 23. Sinclair House
- 24. Hillcrest Manor
- 25. Gorse House
- 26. Reader House I
- 27. Jimmy Day House
- 28. Reader House II
- 29. Robinson House
- 30. Leech House
- 31. R.J. Haney Heritage House
- 32. CPR Railway Station
- 33. Salmar Theatre

Statements of Significance Continued

- 34. W.K. Smith House
- 35. Richmond House
- 36. Simpson House
- 37. (Number not used)
- 38. Canoe United Church
- 39. Victory Hall
- 40. Wharf and Marine Park
- 41. McGuire Lake Park
- 42. Old Section of the Cemetery
- 43. Kuusisto road
- 44. Laitinen Farm
- 45. (Number not used)
- 46. MacLeod Farm
- 47. Dodd/Hanna Orchards
- 48. Peterson Farm
- 49. Ball House

Municipal Hall 31 Hudson Avenue NE (formerly Hudson Street) Salmon Arm, B.C. 1928

Description

The Municipal Hall is a one-storey brick building with a gable roof located within a grouping of three institutional buildings - the Municipal Hall, Court House and Post Office - on Hudson Avenue NE in downtown Salmon Arm, B.C.



September 2009, Dave Harper photo

Values

The Municipal Hall is significant for its historical, aesthetic and social values.

Built in 1928, Salmon Arm's original Municipal Hall is valued as the first permanent home of the council of the District Municipality of Salmon Arm since the City's inception in 1912. Municipal Council had previously met in such diverse sites as the Exchange Building, the Agricultural Hall and the Bank of Hamilton. The building was no longer used for local government purposes after the consolidation of the Village of Salmon Arm (formerly known as the City of Salmon Arm) with the District Municipality in 1970.

The Municipal Hall, together with the Court House and Post Office, have historical value through their connection as three institutions representing three levels of government in close proximity to one another. As a group, the formal relationship of the buildings to each other, at the intersection of Hudson Avenue NE and Shuswap Street NE in the core of the downtown, is important for its representation of a civic precinct of buildings with related historical and current uses.

Also important is the location of the building, the earliest government building to be constructed, situated in the southwest corner of the Agnes McGuire property in the downtown core of Salmon Arm, at the then prominent intersection of Shuswap Street and Okanagan Avenue. Here, streets parallel or perpendicular with the lakeshore and railway tracks and associated with the initial development of Salmon Arm meet the later survey grid.

Constructed by local builder William Reader, the building is important aesthetically for its Arts and Crafts influenced design style and the brick building material, thought to be sourced from the Enderby brickyard. The complex floor plan indicates the spatial requirements for early municipal departments. Overall, the building is domestic in scale and style. While thought to be "the best they could [do] with the means available" the building retains a small town charm and is unique as a municipal building.

The building has social value through its ongoing community use, first as a municipal hall and later as the local Senior's Drop-In Centre.

Character Defining Elements

Site:

- Location in an enclave on Hudson Avenue in downtown Salmon Arm
- Surrounding landscape features of trees, shrubs and lawn
- Siting facing south onto Hudson Avenue NE
- Relationship to the Court House and Post Office across Hudson Avenue NE

Building:

- L-shaped floor plan
- Gable roof with gable dormers and brick chimney
- Gabled front entry with decorative half-timbering
- Shingle roof material
- Brick construction material
- Wood framed windows

Court House 20 Hudson Avenue NE Salmon Arm, B.C. 1930

Description

The Court House is a two-storey brick and stucco building with gable dormers, located within the grouping of three institutional buildings - the Municipal Hall, Court House and Post Office - on Hudson Avenue NE in downtown Salmon Arm, B.C.



September 2009, Dave Harper photo

Values

Constructed in 1930 and officially opened in 1931, the Provincial Building and Courthouse has historical value through its use as the justice centre for the region.

The Court House, together with the Municipal Hall and Post Office, have historical value through their connection as three institutions representing three levels of government in close proximity to one another. As a group, the formal relationship of the buildings to each other, at the intersection of Hudson Avenue NE and Shuswap Street NE in the core of the downtown, is important for its representation of a civic precinct of buildings with related historical and current uses.

Also important is the siting of the buildings in the southwest corner of the Agnes McGuire property where streets parallel or perpendicular with the lakeshore and railway tracks meld with the later survey grid.

Built by local contractor William Reader, the building is important aesthetically for its original angled floor plan and imposing facade with gable dormers, half timbering and decorative details. A landmark in downtown Salmon Arm, the overall design reflects the building's use as a "symbol of justice, law and order", with equally significant interior Mission wood detailing. The building's form was also functional, housing court room, judge's chambers, jury room and cell block in the basement (along with the furnace and coal rooms).

Cultural value is found in the use of B.C.-sourced construction materials and the use of local crafts-manship. The building has social value through its long-term community service, as the location of a government agent, game warden, public works, forestry and agriculture departments, and the RCMP.

Character Defining Elements

Site:

- Location in an enclave on Hudson Avenue in downtown Salmon Arm
- Relationship of the building to the Post Office and Municipal Hall
- Siting facing south on Hudson Avenue NE
- Adjacent landscaped open space with trees and lawn

Building:

- Angled floor plan created by addition of third section
- Gable roof with three symmetrical gable dormers; half timbering in two of the gables
- · Brick and stucco exterior cladding
- Arched entryway and portico
- Double-hung wood sash windows
- · Ornamental details such as decorative eave brackets and carved bargeboards

Post Office 70 Hudson Avenue NE Salmon Arm, B.C. 1937

Description

The Post Office is a one-storey flatroofed brick building with parapet, located within the grouping of three institutional buildings - the Municipal Hall, Court House and Post Office - on Hudson Avenue NE and Shuswap Street NE in downtown Salmon Arm, B.C.



September 2009, Dave Harper photo

Values

Although the contract for construction was awarded in 1935, the project was plagued with delays. Opened without fanfare in 1937, the Post Office is historically significant both as an indication of the presence of the federal government in the then Village of Salmon Arm, and marks the community attaining the social and economic status it sought for 50 years since the arrival of the Canadian Pacific Railway in 1885. The building has adapted to the growing city over the years, with a 1948 lobby renovation to accommodate an additional 224 postal boxes. After the Post Office was moved to a new location in 1974, the building continued to function as a valued social and cultural landmark in the historic hub. It was the location of the Okanagan Regional Library for almost twenty years, and currently houses the Shuswap Art Gallery Association and the Shuswap District Arts Council offices.

The building is important for its design by architect Thomas W. Fuller, son of Thomas Fuller, Chief Architect of the Dominion of Canada, who designed the parliament buildings in Ottawa. Following in his father's footsteps, T.W. Fuller was employed by the Federal Department of Public Works in Ottawa, designing many notable public buildings throughout Canada. He filled the position of Chief Architect from 1927 to 1937.

The Post Office, together with the Court House and Municipal Hall, have historical value through their connection as three institutions representing three levels of government in close proximity to one another. As a group, the formal relationship of the buildings to each other, at the intersection of Hudson Avenue NE and Shuswap Street NE in the core of the downtown, is important for its representation of a civic precinct of buildings with related historical and current uses.

Also important is the asymmetrical siting of the building in the southwest corner of the Agnes McGuire property. The front of the building faces south west in a corner created by Hudson Avenue and McLeod Street (created in the first city survey in 1906) in an area of the city where earlier streets parallel or perpendicular with the lakeshore and railway tracks meet the later survey grid.

Built by local contractor William Reader, the building is important aesthetically for its rendition of a classic post office form in local materials, possibly built from Enderby brick. The presence of the basement reflects the needs of a postal operation, while the square massing, flat roof, parapet and raised entry are Art Deco influenced and have a restrained design typical of small-town federal postal structures in the 1930s.

Character Defining Elements

Site:

- Location in an enclave on Hudson Avenue in downtown
- Asymmetrical siting with the front door facing the intersection of Hudson Avenue and McLeod

Street

Building:

- Square floor plan and cubic massing
- Flat roof with raised stepped brick parapet and horizontal band detail
- Brick building material
- Arched wood windows
- Front door above grade with entry stairs

Merchants Block 118-148 Lakeshore Drive NE Salmon Arm, B.C. 1929

Description

The Merchants Block is a two-storey horizontal commercial-styled building spanning almost a block along Lakeshore Drive in Salmon Arm, B.C.



September 2009, Dave Harper photo

Values

Constructed in 1929, the Merchants Block is historically important for its presence on Front Street in the early business district of Salmon Arm. Flanking the street and facing the railway line and lake, the building represents the economic development of the community both before and after the fire of February 1929. Razing a number of downtown buildings, including retail and commercial establishments, homes and barns, reconstruction was almost immediate. The Merchants Block opened in June 1929, just four months after the fire that swept the street.

The building is a reminder of the improvements made to Salmon Arm's domestic water supply and fire fighting capabilities after its reconstruction, and shows the resiliency of the city in its ability to rebuild itself after difficulties, the result of its economic diversity. The building is also valuable for its association with the fruit-growing industry and having E. A Palmer and Co., a produce company, as one of its prime tenants and part owner (Mrs. Emma A. Palmer and sons) in the original building. Other retail businesses located in the "New Merchants Block" were representative of the economic drivers of that time period and included the Home Bakery, Glasgow Store, The Furniture Store, and E.A. Palmer & Co. Produce. The building is valued for its continued use as a location for retail establishments up to the present day.

The Merchants Block is valued for its contribution to the economic vitality of the downtown. It is a landmark that is a defining element of Salmon Arm's historic town centre and key contributor to the character of the Lakeshore Drive streetscape.

The building is also important for its design and construction materials. In response to the threat of fire, the new, commercially-styled building was constructed of poured concrete. It has a distinctly commercial character, typical of buildings of its era, seen in the two-storey construction, horizontal form to accommodate retail storefront, recessed entries and design details such as columns and parapet. The building design, constructed as a block-long entity, suggests a permanent presence along the street. Later adjoining buildings, constructed by local contractor William Reader, were modelled after the Merchants Block.

Character Defining Elements

Site:

- Location along Lakeshore Drive facing the lake
- At-grade retail entryways
- Minimal setback from the street

Building:

- Two-storey poured concrete structure divided by building trim
- · Horizontal massing and symmetrical facade
- Flat roof with horizontal parapet and gable parapet over the main entry
- Arched main entryway with keystone detailing
- Recessed entryways
- Glazed storefronts and transom windows along the upper storey

Bank of Hamilton 190 Hudson Avenue NE Salmon Arm, B.C. 1910

Description

The Bank of Hamilton building is a twostorey, rectangular, stucco-clad building with a corner entry, located on the southwest corner of Alexander and Hudson Streets in the downtown area of Salmon Arm.

Values

The Bank of Hamilton has historical value as the first financial institution to open in Salmon Arm, establishing itself in 1906, a time when the community was undergoing its first wave of economic prosperity. The building itself, constructed in 1910 on a prominent downtown corner lot at Alexander and Hudson Streets, is representative of the importance of this first bank in the growing community.

The building has social value as the home of "the Hamilton", a branch of a banking institution originating in Hamilton, Ontario, and a presence in a number of smaller British Columbia communities prior to the First World



September 2009, Dave Harper photo



Bank of Hamilton (Salmon Arm Museum 1979.123.1.A, photographer/date unknown)

War. While not a large bank, it was well established and highly regarded in the community, having a large and loyal customer base. The bank had a series of managers until 1923 when, under the management of Frank Pearson, the bank merged with its rival, the Canadian Bank of Commerce.

Constructed by the contracting firm of Gibbard and Boutwell, the Bank of Hamilton building is representative of an early commercial building in growing provincial towns. Its two-storey, wood frame, rectangular structure lends the building a sense of importance and landmark status on the street corner, while the diagonal corner entrance opening directly onto the street creates a sense of community.

Character Defining Elements

Site:

Location on the corner of Alexander and Hudson Streets

Building

- At-grade relationship to the street
- Diagonal corner entry
- Two-storey rectangular form, and vertical massing
- Double row of windows

Haydock House 550 6 Street SE Salmon Arm, B.C. Circa 1906

Description

The Haydock House is a one-storey, wood framed rectangular house with a hipped roof. It is surrounded by a lush garden and is located southeast of the original downtown in Salmon Arm.

Values

The Haydock House is valued for its historical and aesthetic significance, particularly for its relationship to the early planning and expansion of Salmon Arm and its transportation infrastructure just after incorporation.

This home is thought to be the earliest dwelling in the Haydock Subdivision. It is an area of Salmon Arm that developed during a period of city-building and economic expansion. In 1912 the citizens of the downtown area, one square mile in size, voted to remove their properties from the District Municipality of Salmon Arm. Not long after this, the subdivision became part of the newly formed City of Salmon Arm. The addition to the Haydock house is thought to be dated the same year.







laydock House 1998, Marg Russell photo

The subdivision is significant for its proximity to Old Auto Road (originally Automobile Road), a new, more direct route designed specifically for the automobile to ease travel from Salmon Arm to Enderby and other southern interior towns. At the time of construction, automobile travel was becoming commonplace. Land speculators anticipated that, with the completion of the new road and easy automobile access to neighbouring communities, property values would increase. Possibly built before the residential subdivison, the house was a reach towards the future and may have been built in anticipation of the new auto route, set back from Sixth Street and oriented towards the current back

The house is important for its association with Frank Haydock, an early realtor in Salmon Arm, a member of the Board of Trade and a councillor in the first local government after incorporation. His Haydock subdivision was re-aligned in order to allow the all-important new auto route to establish the grades and standards deemed necessary by the provincial government.

The house was created in two sections at separate times, and now consists of an older log section joined to the newer 1912 section to create a hip-roofed, L-shaped dwelling. The siting of the current house relative to the adjacent streets indicates that the first log section was likely constructed prior to the creation of the Haydock Subdivision. The overall design of the newer section of the house, combined with the updated first section, reflects the modest, one-storey, middle class homes that were being built in the new subdivision.

Character Defining Elements

Site:


- Location south of downtown in the older neighbourhood known as Haydock Subdivision
- Proximity to Auto Road
- Setback from 6th Avenue

Building:

- L-shaped plan with two sections joined by roof
- Log construction of earlier section
- Horizontal massing and rectangular form
- Hipped roof with brick chimney
- Horizontal wood siding
- Original wood windows
- Verandah with shed roof
- Views north to valley



Haydock subdivision plan 1912 (City of Salmon Arm)



Looking toward the valley, 1913-14 (photographer unknown)

\ Haydock House

Baptist Church 191 2 Avenue NE Salmon Arm, B.C. 1909

Description

The Baptist Church is a simple gable-roofed church building prominently sited on the northwest corner of the intersection of 2nd Avenue NE and Alexander Street NE in Salmon Arm.



September 2009, Dave Harper photo

Values

The Baptist Church (now Salvation Army) is significant for its historical, social, and cultural values, primarily as a marker of the early and enduring role of church organizations in the community.

Constructed by volunteer labour in 1909, the building has social and spiritual value as an important example of the early settler social cohesion that was centred on Christian fellowship. Local residents Barney Peters and Preacher C.H. Calhoun logged the trees that were milled into lumber for the church, while the congregation held work bees until the building was completed. The church was constructed at a time when automobile travel was becoming commonplace in Salmon Arm, and land speculators anticipated that, with the completion of new roads and easy automobile access to neighbouring communities, property values would increase.

The church's simple gable form and original materials (wood framing siding, and roofing) and communal construction make it an example of typical local building practice in the frontier. Its simple form as seen in early photographs is absolutely typical of early churches of modest means in the smaller towns of British Columbia, with details such as the gable-roofed front entry that indicate its function as a religious institution. The building is important for exemplifying the physical adaptability of the wood frame structure, with entry door locations and additions easily accommodated.

The Baptist Church is important in the cultural history of the town for the typical story of adaptive re-use, as the original building has continued to be used for religious and community functions, including the Church of Christ, Lions Club and Salvation Army.

The siting is an important record of the growth of a small church precinct on the southern outskirts of the original town, later forming a precinct connecting the commercial downtown and the residential area south of what is now Okanagan Avenue NE.


Character Defining Elements

Site:

- Location on 2nd Avenue between original downtown core and early residential area south of Okanagan Avenue
- · Original unchanged siting

Building:

- · Simple gable form of original portion of building
- · Rectangular shape
- Simple regular window punched openings down the sides of the hall
- Original wood structure



Salmon Arm 1909-1911 (R. Lingford photo).

Baptist Church

Bank Manager's House 660 2 Avenue NE (formerly Harris Street) Salmon Arm, B.C. 1911

Description

The Bank House is the I-I/2 storey bungalow located mid-block on the south side of Harris Street in Salmon Arm, prominent for is generous verandah surrounding the main floor of the house.



September 2009, Dave Harper photo

Values

The Bank Manager's House is valued primarily for its aesthetic and cultural significance, particularly for anchoring the row of significant houses along this south side of Harris Street.

This house, built in 1911, is an excellent example of Edwardian bungalow design found throughout the Province, noted for its aesthetic inspired by the Arts and Crafts movement, and suited to the wood building products readily at hand in the Province. It is an excellent example of the informal style of housing inspired by the Arts and Crafts movement in North America, using modest materials to form a sophisticated coherent whole. It is valued also for the extent of original exterior material: shingle siding, wood trim, wood door and windows.

The house is also important for its relaxed placement into the side slope of Lyman Hill; achieving both a low profile, and a basement at ground level on the low (west) side of the house.

The Bank Manager's House is significant for its location at the low end of Harris Street (aka "Snob Hill" and "Mortgage Hill"); it defines the beginning of the street's distinctly superior residential character. Its generous garden and Craftsman bungalow form, are typical of homes for the well-to-do middle class in towns across the Province, and serve to announce that Harris Street among their number. It is important example of being the location of choice for the town's business elite: the house was built by the Bank of Commerce as a residence for its branch manager, the first being A.J. Marlow. It is also important for having the builder known - the contractors Vanderest and Parkes.

Character Defining Elements

Site:

- Mature planting
- · Generous yards around the house
- Views to town centre and lake beyond

House:

- Low hip-roofed form with shallower-pitched section over verandahs
- Verandah element on north, east and west facades of the house
- Verandah details: shingled low wall with wide board cap, closely spaced chamfered posts supporting solid timber beam, exposed rafters, tongue-and-groove soffit, wood facia board
- Original wall cladding and details: shingles, wide trim, wood windows complete with original glazing divisions and glass
- Hip-roofed dormers with original exposed rafters without facia board, and original tongue-and-groove soffits, original shingle siding, original wood trim and wood windows

Lyman House 680 2 Avenue NE (formerly Harris Street) Salmon Arm, B.C. 1908

Description

The Lyman House is the 2-storey house located mid-block on the south side of Harris Street in Salmon Arm, easily identified by its barn-shaped Dutch Colonial roof form.

Values

The Lyman House, likely built in 1908, is valued primarily for its social and cultural significance, and particularly for its outstanding aesthetics.

The house is an outstanding example of a singular design effectively sited and detailed to convey a sense of prominence, contributing to the locally important grouping of houses on Harris Street that together make the street a highly-valued heritage section of the city. With its comparatively rare Dutch Colonial-styled form, the house helps distinguish the street as a place of distinction. It is important for being well-preserved and maintained, exhibiting much of the original exterior material, as well as carefully replicated material: shingle and beveled siding, generous wood trim, wood doors and windows.

The house is important for its sympathetic additions that are compatible with the original house form, materials, and detailing, and is a fine example of active owner interest in the history and character of their house.

The house is culturally significant for its siting on Harris Street (aka "Snob Hill" and "Mortgage Hill"), for its generous garden, and its form and style, which though more rare in well-to-do middle class neighbourhoods across the Province, is found in numbers in the Lower Mainland. Lyman House is important for its association with the developer of this residential area on the hillside: it was built by land speculator I.M. Lyman, who developed the Lyman View subdivision of the Lyman Hill area, marketing it as superior residential property with running water (from a spring uphill on the G.R. Merton property).

Character Defining Elements

Site

- Mature planting, and traditional landscaping
- · Generous yards around the house
- Views to town centre and lake beyond

House

- Barn-shaped roof form roofed form
- Verandah on north (front) facade
- Original window bays on east and west facades
- · Original exterior materials and replicated materials
- Original parts of doors and windows, and replicated parts
- Hip-roofed dormers with original exposed rafters without facia board, and original tongue-andgroove soffits, original shingle siding, original wood trim and wood windows



September 2009, Dave Harper photo

R.H. Neelands House 671 2 Avenue NE (formerly Harris Street) Salmon Arm, B.C. Circa 1911

Description

The R.H. Neelands House is the one-and-a-half-storey bungalow located mid-block on the north side of Harris Street in Salmon Arm, identified by its front verandah under a gabled area facing the street.



February 2009, Deborah Chapman photo

Values

The R.H Neelands House, likely built in 1911, is valued primarily for its cultural and aesthetic significance, and particularly for its contribution to the cluster of fine homes from the early 20th Century on Harris Street that are still standing.

The house is a good example of a bungalow house from the early 1900s era, contributing to the locally important grouping of houses on Harris Street (also known as "Snob Hill" and "Mortgage Hill") that together make the street a highly-valued heritage section of the city. It is important for having much of the original exterior material intact.

The house is culturally important for its idiosyncrasy, seen in the unusal front porch and front door placement, with almost no windows facing the street. Such unusual design often indicates an owner/builder tailoring the house to their own particular needs. It helps convey the story of Neelands being one of the earliest - if not the earliest - carpenters in the area, and who developed at least several other properties on Harris Street besides this house for himself and family.

The Neelands House is aesthetically important for is mostly original exterior materials, form and detailing.

Character Defining Elements

Site

- Situation overlooking the town centre and lake
- · Generous yards around the house

House

- Cross-gable roof form
- Deep verandah on south (front) facade under second floor plate
- Original window door and window openings (locations)
- · Remaining original exterior doors and windows
- Original shingle cladding on second floor gable ends
- Original beveled siding on main floor wall areas
- Visible roof purlins at eaves; exposed timber within the house
- Tongue-and-groove eave soffit material supported by purlins
- · Remaining original wood trim, including water tables, facia, bargeboards, and mouldings



Collier House 720 2 Avenue NE (formerly Harris Street) Salmon Arm, B.C. 1927

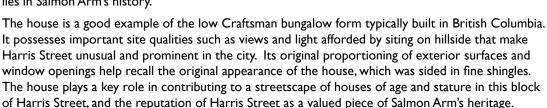
Description

The Collier House is a 1-1/2 storey cross-gabled house mid-block on the south side of Harris Street in Salmon Arm.

Values

The Collier House is important for its contribution to the Harris Street group of houses

of physical significance, and for it association with the Collier family, one of the more prominent families in Salmon Arm's history.



The Collier Houseis socially significant as a good example of the pride taken by today's owners in the personal history of the house, in this case in the identification of the house with the early prominent family, the Colliers.

Sited on Harris Street (aka "Snob Hill" and "Mortgage Hill"), the house is culturally significant as exemplifying the taste of the well-to-do in the early city. It is important for its generous garden and its Craftsman bungalow form, which are typical of homes for the well-to-do middle class in towns across the province. Its location important as the place of choice for the town's elite: the Colliers owned the major grocery store in town; the second owner was hospital Matron B.M. Clarke.

The house is important for its association with Collier family, prominent in the early commercial history of the town, and Royal Canadian Navy Vice Admiral Laurence (Andy) Collier CCM, DSC, CD¹, who, after his naval career, also served as Commissioner of the Canadian Coast Guard, and President of BC Ferry Corporation. It is also important for having the builder known: William Reader, who later built another house for the Colliers, and for the oral history regarding the designer: that the house was reputedly planned by Kathleen Collier.

Character Defining Elements

Site:

- Views of the town, and lake beyond
- Setting of broad lawns surrounding the house on sides with views
- Extensive mature planting in the rear of the property

Building:

- · Original proportioning of exterior surfaces and window openings
- Original wood knee braces supporting gable end eaves
- Tripartite delineation of gabled elevations: base, main floor wall area, upper floor wall area
- Cross-gabled roof form, and original bargeboard and tongue-and-groove soffit material
- Front porch form and original post details

¹ Commander of the Order of Military Merit (CCM), Distinguished Service Cross (DSC) Canadian Forces' Decoration (CD)



September 2009, Dave Harper photo

M.M. Carroll House 721 2 Avenue NE (formerly Harris Street) Salmon Arm, B.C. 1909

Description

The M.M. Carroll House is the I-I/2-storey house located mid-block on the north side of Harris Street in Salmon Arm, easily identified by its strong gable form parallel with the street.

September 2009, Dave Harper photo

Values

The M.M. Carroll House is valued primarily

for its aesthetic and cultural significance, particularly for its contribution to the heritage value of the cluster of houses on the north side of Harris Street to complement the important houses that line the south side of the block.

This house, likely built in 1909, is an excellent example of pre-First World War bungalow design found throughout the Province, and suited to the wood building products readily at hand. It is an excellent example of the informal style of housing using modest materials to form a sophisticated coherent whole. It is valued also for the extent of original exterior material: general use of beveled siding, shingle siding in the top overhung gable end walls, wood trim and posts, wood door and windows.

The house is also important for its placement into the side slope of Lyman Hill (aka "Snob Hill" and "Mortgage Hill"), affording great views over the commercial town centre and the lake beyond.

The Carroll House's generous garden and bungalow form are typical of homes for the well-to-do middle class in towns across the Province, and serves to announce that Harris Street among their number. It is an important example of being the location of choice for the town's aspiring middle class: the first owners were R.H. Neelands, developer (also the house's builder), Mr. Currie, and M.M. Carroll (plumber and tin-smith, impresario, undertaker and theatre owner).

Character Defining Elements

Site:

- Mature planting
- Generous yards around the house
- · Views to town centre and lake beyond
- Sideyard driveway to garage behind

House:

- Gable roof form with extensions at the top floor level
- Slight lessening of roof pitch near main roof eaves
- Front verandah, with bevel-sided half walls, with cased posts, mouldings and curved cased beams.
- Verandah details: shingled low wall with wide board cap, closely spaced chamfered posts supporting solid timber beam, exposed rafters, tongue-and-groove soffit, wood facia board.
- Original wall cladding and details: shingles, wide trim, wood windows complete with original glazing divisions and glass, original and/or replicated mouldings
- Twin symmetrically placed octagonal dormers with original double-hung windows complete with upper lite multi-panes.
- Original exterior wood detailing: beveled siding, shingling, board, tongue-and-groove soffits.
 Original shingle siding, original wood trim and wood windows

Matthews House 251 5 Street SE Salmon Arm, B.C. 1912

Description

The large gable-roofed house prominent on the west side of the street when viewed from near 4th Avenue SE, and 5th Street SE.

Values

Matthews House is significant for its aesthetic, social, cultural and historical importance.



September 2009, Dave Harper photo

Matthews House is physically important for its adaptation to its changed address and approach. Originally built for local merchant R.B. Matthews in 1912, the reverse plan importantly reveals that the house was initially approached from Peters Street (now 4th Street) before there was a 5th Street. The property's eastern boundary (now 5th Street) was once the western edge of farmland (an early Lingford photograph shows a farm's west and south boundaries on what are now the road alignments for 5th Street SE and 4th Avenue, making the property is an important marker showing the early growth of the city.

The house culturally significant due to its unusually large size, an indicator of well-to-do middle class families in the area in early years (news of its immanent building was reported in the local newspaper). The house's unusual form and materials (concrete block wall construction) are an example of particular local builder's practice (a similarly constructed house was built in the Salmon Valley) quite rare in the Province.

The house is important in the social history of the town. Well documented is the second known owner, Bob Skelton, Manager of the Salmon Arm Co-operative Creamery and city mayor. Of even greater fame is a later incarnation as "Gabe's Bunkhouse" during the 1970s. The boarding house was something of a legend for its excellent and generous-portioned meals, open to the public as well as the serving its residents.

Character Defining Elements

Site:

- Unusual location at the L-shaped intersection of 2nd Avenue SE and 4th Street SE
- Mature evergreen plantings on 4th Street side of the house (the original front yard)

- Gable roof form, with lower-sloped "skirts" at eaves
- Two gable-roofed dormers one front, one back mid-length on main roof, each with same lowersloped eave details as found on main gable
- · Original or replicated trim detail



Denise Cook Design • Birmingham & Wood • Jean Barman • Deborah Chapman

171 | Street SE Salmon Arm, B.C. Circa 1913

Description

171 I Street SE is a one-and-a-half storey wood frame house with a distinctive turret on the west side of 1st Street in the southeast quadrant of Salmon Arm.

Values

The house at 171 1st Street SE is important for historical, social, cultural and aesthetic significance, particularly its role in helping define the residential enclave between 1st and 5th Streets as the area of greatest concentration of homes in the early years of the city.

The house is culturally important as evidence of property speculation typical of most small towns in British Columbia in the years immediately preceding the First World War. It is an excellent example of a modest middle class house from the city's early



September 2009, Dave Harper photo

decades, located in the "smart" part of town, surveyed in 1906. The house is associated with the emerging merchant and entrenpreneurial class in Salmon Arm that arose during the era of city-building, community pride and economic development after incorporation in 1912. This association remained part of its early history with local business owners (sawdust and fuel supply, bakery) and management (Salmon Arm Farmer's Exchange, Overwaitea Foods) being typical residents of the house.

The house is a good example of an Edwardian bungalow representative in many of the province's smaller communities. Its wood siding and trim are typical for wood frame housing of the era, as are the subordinate shed additions constructed off the back of the original house. The atypical centrally-located octagonal two-storey turret element is an important distinguishing feature.

The house is socially important for its for its continued viability through adaptive re-use, exemplifying the potential value of the older homes for non-residential contemporary use. Its good physical condition and level of preservation of original materials are signs of appreciation for its heritage, and vote of confidence for the future of its older area.

Character Defining Elements

Site:

- Location on 1st Street SE
- Generous south sideyard
- Small setback from the street
- White picket fencing

- The original wood windows and trim
- · Original bevel siding with narrow exposure and trim
- Original mouldings
- Front verandah with its own roof element

Presbyterian Manse 341 Beatty Avenue NW Salmon Arm, B.C. 1901

Description

The Presbyterian Manse is a two-storey wood frame house located mid-block on north side of Beatty Street in the residential area northwest of the city centre, located between the railroad tracks and the lakeshore, in Salmon Arm.



September 2009, Dave Harper photo

Values

The Presbyterian Manse is important for the historical, cultural, and social values, particularly for its siting in association with the first location of the Presbyterian Church.

The Manse is important for its association with the Presbyterian Church, one of early institutions that supported settler life. It is one of the last remaining remnants of early settlement, clearly seen standing next to Presbyterian Church in an early Lingford photograph. It was constructed in 1901 as the residence for the Reverend W. Gold (who supervised the construction) and his family, a date substantiated by the United Church archives.

The Manse is important for being typical of early substantial housing in the pioneering towns of BC. Its simple late-Victorian detailing utilizes materials readily found in what was at the time a remote area. The house is important for not being particularly well-suited to the climate (no covered front porches to mitigate the heat of summer, or provide entry shelter in winter), an indicator of the traditional domestic architecture of the time making do with simple forms and designs. The slightly ornamented detailing is indicative of the relative importance of its occupants' use as the Manse.

The Manse is significant for being one of the earliest remaining houses in Salmon Arm located away from most of the early housing. Its close connection to the Canadian Pacific rail line and the road to the west makes it socially significant as a reminder of the early residential settlement between the CPR tracks and the lake.

Character Defining Elements

Site:

- Original location and siting
- Mature landscaping

Building:

Simple L-shaped two-storey form

- Front door facing the street
- Original double-hung wood windows, especially the sash divided in two by vertical mullion
- Original bevel wood siding and trim
- Original wall shingling in gable ends
- Original moulding at shingling/siding juncture

Drummond House 250 8 Street NE Salmon Arm, B.C. 1939

Description

Drummond House is a one-and-a-half-storey, cross-gable house perched on the corner of 2 Avenue NE and 8 Street NE in Salmon Arm, British Columbia, identified by its low bungalow form and its unusual orientation towards the intersection. The historic place includes the building and the surrounding property.



City of Salmon Arm photo

Values

Constructed in 1939, Drummond House is valued for its aesthetic, cultural and historic significance within the community, particularly for its membership in the Harris Street group of heritage houses and its association with prominent figures in the history of Salmon Arm.

Drummond House is a good example of the low pre-World War II style bungalow commonly constructed in British Columbia during this era. The excellent viewscape afforded by the siting of the building on the hillside and alignment of the property contributes to the site qualities. It is valued for having some of the original exterior features maintained, including the trellises and the brick chimney, as well as having the original structure intact.

The house is culturally significant for its siting at the end of this section of 2 Avenue NE (formerly Harris Street) on what was historically referred to as Snob Hill and Mortgage Hill. The building plays a key role in contributing to a streetscape of houses of age and stature in this block of 2 Avenue NE. The house adds to the reputation of this street as a valued piece of Salmon Arm's heritage.

The house is important historically both for the person who constructed it and the people who lived within it. The building was constructed by a local and well known contractor William (Billy) Reader who also built the Collier House on the same street, as well as the current Shuswap Art Gallery Association (SAGA) Public Art Gallery building, the Old Courthouse building, and the original Municipal Hall along Hudson Avenue NE downtown, all of which are considered important heritage buildings in Salmon Arm. Dr. W.A. (Fred) Drummond and wife Mrs. Kathleen Drummond were the original owners of the house. Dr. Drummond practiced medicine in Salmon Arm for seventeen years, beginning in 1939 when he moved from Ashcroft to assist local medical practitioner Dr. S.E. Beech.

Character Defining Elements

Key elements that define the heritage character of Drummond House include:

Site:

- Views of the City and Shuswap Lake
- Set back from the intersection of 2 Avenue NE and 8 Street NE, with large front yard
- Landscaping, with mature trees surrounding the house

- Cross-gabled roof form
- Delineated window panels, with large panel on base and smaller panels above Brick chimney
- Northwest southeast alignment of the house, providing views of Shuswap Lake and Downtown
- Brick Chimney

Buckell House 6491 Okanagan Avenue NE Salmon Arm, B.C. Circa 1914

Description

Buckell House is a two-and-a-half storey, wood frame structure located along the north side of the most westerly segment of Okanagan Avenue in the South Canoe area of Salmon Arm, British Columbia. Buckell House is located in the centre of a large agricultural property and is identified by its ecru coloured exterior and its foursquare structure with a large, wrap-around verandah.



City of Salmon Arm photo

The historic place includes the house and the surrounding rural acreage.

Values

Constructed circa 1914, Buckell House is valued for its aesthetic, historic and cultural significance within the community, particularly as an example of Edwardian foursquare construction and its association with the early fruit growing industry in Salmon Arm.

Buckell House is an excellent example of Edwardian era foursquare construction, with its original form tactfully maintained over the years. The symmetrical layout, hipped roof and hipped dormers on the east and west roofs are features that exemplify this form of construction, which was common throughout British Columbia prior to World War I.

The wrap-around verandah, beveled wooden siding, multi-pane windows on the upper floor and the brick chimney add to the aesthetic value of the house to the community. The aesthetic value of Buckell House is also found in its siting on a large agricultural property in rural Salmon Arm. The house is surrounded by an oasis of mature trees, with pastoral views beyond.

The house is valued by the community for its historic connection to the first owner, Dr. William Robert (W.R.) Buckell. Dr. Buckell was a medical doctor who took an active interest in fruit orchard farming.

The cultural significance of the house lies in its association with the early fruit growing industry in Salmon Arm. The term 'Little England' was sometimes used to describe this part of Salmon Arm during early years of settlement due to the influx of settlers from England. Many of the new houses built in 'Little England' during this era were homesteads for fruit orchards. The site on which Buckell House sits has been kept large, serving to maintain the rural nature of the area and a connection to the agricultural history of Salmon Arm through time.

Key elements that define the heritage character of Buckell House include:

Site:

- · Large, rural site with pastures
- Generous yards surrounding house
- Mature trees
- Location in the South Canoe area of Salmon Arm historically referred to as "Little England"
- · Adjacent to rural properties used for agriculture

- Foursquare style
- Hipped roof with symmetrical hipped dormers
- Brick chimney
- Multi-pane windows on the upper floors
- · Beveled wooden siding
- Verandah extending along the entire north and west sides of the building
- · Some original exterior building materials

Wood House 490 10 Avenue SE Salmon Arm, B.C. 1921

Description

Wood House is a two-storey, wood-frame structure located on the south side of 10 Avenue SE across from the intersection of 5 Street SE and 10 Avenue SE in Salmon Arm, British Columbia. It is identified by its blue exterior, prominent verandah and its wide, cross-gable form. The historic place includes the building and the surrounding property.



2009, Dave Harper photo

Values

Originally constructed in 1894 and reconstructed on the current site in 1921, Wood House is valued for its aesthetic and cultural significance within the community, particularly as a preserved example of Edwardian construction and its association with the lumber industry in Kault and early agriculture in Salmon Arm.

Wood House has an unusual history, as it was originally constructed on a different site as part of the Genelle Bros. Lumber Mill operation and later moved to its current location and reconstructed in 1921. Some locals have also called it the mill manager's house, which can be attributed to its original use by the Genelle Bros. Lumber Mill and the Columbia River Lumber Company in Kault, British Columbia. Originally built as a hip-roof bungalow with decorative trim facing Shuswap Lake at Kault, the Wood family enlarged the structure, adding cross gables and a wrap-around porch when it was reassembled.

As an example of Edwardian style construction in the interwar period, the reconstructed house represents a movement away from the elegance of the Victorian era to a more functional design that serves an agricultural use. It has a large, shallow-pitched verandah that extends around much of the perimeter of the house. The shed-roof dormer extends from the gable end onto the verandah. There are also two large gable dormers. The shingles on the dormers and gables add to the aesthetic significance of the house. Some of the original building materials on the core structure are visible, including the windows, mouldings and decorative hinges.

Wood House is situated in the middle of the property and is surrounded by a generous yard. The house has pastoral views to the south and a view of Fly Hills to the north.

The agricultural history of Salmon Arm is associated with the site on which the Wood House sits. The property is part of what used to be a much larger acreage that was purchased and cleared by brothers Edward Stuart Wood, an educator who worked in Kamloops and James A. Wood, a Methodist Minister. An orchard was created by the Wood brothers and was one of the early apple orchards in Salmon Arm.

Key elements that define the heritage character of Wood House include:

Site:

- · Expansive yard
- · Pastoral views to the south and sight lines to Fly Hills
- Mature vegetation
- Decorative landscaping

•

- Wide gable roof form with appearance of a shallower vertical profile
- Symmetrical gable dormers and a shed-roof dormer over the north verandah
- · Verandah extending around the north and east sides of the building
- Brick chimney
- Boxed window with decorative woodwork
- · Boxed bay window
- Wooden shingles on dormers and gable ends

Salmon Arm Consolidated High School 451 Shuswap Street SW Salmon Arm, B.C. 1922

Description

The Salmon Arm Consolidated High School is a large two-storey structure with a hipped roof located adjacent to the playing fields at the corner of 5 Avenue SW and Shuswap Street SW in Salmon Arm, British Columbia.

Values

The Salmon Arm Consolidated High School is



City of Salmon Arm photo

valued as a reminder of the growing population and economic stability of Salmon Arm, and for the changes to the building over time that allowed it to accommodate the changing population. The school was built in 1922 by both the City and the District of Salmon Arm because the growing population at the time necessitated the creation of additional elementary school space and high school classrooms. Throughout the 1940s, overcrowding forced classes to be held in temporary quarters as bylaws for new school construction were defeated by the public, likely for monetary reasons. In 1950, the construction of a new junior-senior high allowed the building to become the elementary school. Additions were made to the building, including classrooms, offices, library and gymnasium (1967) and a library annex (c. 1970).

Its original layout and design are typical of school buildings from the early 1920s. Originally consisting of five classrooms and a laboratory, an office, recreation rooms, cloak rooms, and washrooms, the school was considered "one of the finest high schools in the province" in its time. Windows, ventilation, woodwork and electrical fixtures of high quality were included in its construction. Forward thinking officials opted to have the building designed with the main entrance at one end, so an additional wing could be added if necessary. The building is also important for its use of materials - original brick, with less expensive stucco selected for the 1950 addition.

The building has value for its ongoing use as an educational facility throughout the history of Salmon Arm, and for its continued ownership by the public school district (now the North Okanagan-Shuswap School District). In 2003, despite strong protests from parents, students, and educators, the school closed its doors and soon after, the building was leased to the Salmon Arm Partners in Community Leadership Association, a registered charity. The building is still owned by the North Okanagan-Shuswap School District and is currently used for community programs.

Salmon Arm Consolidated High School is valued for its location near the earliest residential area of Salmon Arm.

Character Defining Elements

Key elements that define the heritage character of the Salmon Arm Consolidated High School include:

Site:

- Location south of downtown adjacent to older neighbourhood
- Proximity to adjacent playing and sports fields

- Horizontal massing and tripartite facade with recessed central portion
- Two-storey brick structure
- Shallow hipped roof
- Horizontal banding and vertical columns
- Gabled entrances
- One-storey library annex addition adjacent to Shuswap Street SE
- Continued use as an educational facility

Fair Grounds 351 3 Street SW, 421 5 Avenue SW, 441 3 Street SW, 481 5 Avenue SW, 511 5 Avenue SW, 471 10 Avenue SW Salmon Arm, B.C. Circa 1911

Description

The Fair Grounds encompasses six properties along 5 Avenue SW, 3 Street SW and 10 Avenue SW in Salmon Arm, British Columbia, including five properties to the north and one large property to south of 5 Avenue SW. The historic place includes a small arena, barns, stock sheds, a log building and the properties on which the buildings sit. The Fair Grounds are currently used for various community events including fairs and music festivals.

Values

The Fair Grounds date back to 1911 and are valued for their aesthetic, cultural, social and historic significance within the community, particularly for their association with long-standing community groups and organizations and their use in annual festivals and other community-based activities.

The aesthetic value of the Fair Grounds lies in its open spatial qualities and the rustic nature of the buildings on the site.







ity of Salmon Arm photo

Prior to 1911, the Fair Grounds were used for agricultural purposes. Agriculture was one of the primary driving forces in the early growth of Salmon Arm. After being purchased in 1911 by the Salmon Arm and Shuswap Lake Fall Fair Association, an influential local organization, the grounds to the north of 5 Avenue SW gradually evolved over the years, hosting exhibitions and other community events.

351-3 Street SW is valued as the location of the Salmon Arm Memorial Arena, constructed in 1957 and designated as a 1958 centennial project. The arena is still valued as a centre used by many sports clubs and organizations, including those associated with indoor soccer, archery, football, baseball and dancing. The Arena is also use during the Children's Festival held in July each year.

441 - 3 Street SW, a site currently owned and operated by the Salvation Army of Canada, is valued as the location of the original Fall Fair Agricultural Hall, which was constructed in 1912. The Hall was used for Fall Fair exhibits during the Association's early years and later used as a drill hall for the "C" Company of the Rocky Mountain Rangers. The original Hall burned down in 1949.

The log building located on the north part of 471 - 10 Avenue SW (also known as the Burstyk property) is significant for its current use as the administration office for the Salmon Arm Folk Music Society and for its historic use as a cross-cultural youth centre and the Shuswap Christian School. The totem pole located on this property is also significant. The relocated totem, commissioned by the Ruth family, is said to convey the legend of the Shuswap and has served as a landmark for decades.

The social value of the Fair Grounds is in its use for annual community events. Some of these events

include the Salmon Arm Fall Fair, the Roots and Blues Music Festival, Relay for Life, the Demolition Derby and the Rodeo. The events held on the Fair Ground represent the importance of celebrating the agricultural history of Salmon Arm, promoting the economic development of the Shuswap Region, and supporting charitable organizations. The Fair Grounds have a long-standing history of providing a place to embrace and honour the social cohesion of the community.

Character Defining Elements

Key elements that define the heritage character of the Fair Grounds include:

Site:

- Large, open spaces
- Use for community events
- Interspersed with barns and other structures that reflect the agricultural history of the properties
- Centrally located within the City

- · Simple, non-modernized forms
- · Community-oriented use of structures
- Cater to variety of events

Bromham House 1670 10 Street SW Salmon Arm, B.C. Circa 1905

Description

Bromham House is a one-and-a-half-storey, wood frame building located mid-block on the east side of 10 Street SW in Salmon Arm, British Columbia, easily identified by its bright yellow and red exterior colours and its prominent front verandah and bay window. The historic place includes the house and the surrounding landscaped lot.



Ken Schultis and Anne Kirkpatrick photo

Values

Constructed circa 1905, Bromham House is valued for its aesthetic and cultural significance, particularly for its association with the agricultural lifestyle in the early 1900s and as an example of an historic building that has been tactfully maintained and enhanced over the years.

The style of the house represents a building form and character which was common in many other smaller farming communities in British Columbia at the time. Originally a simple rectangular massing, the structure has been enlarged and sided with three different types of siding, evidence of the era of modification and materials available at each renovation. The bay window on the south side of the house and the large bay-style sunroom distinguish it from other houses along the street and are considered important features. The multi-paned design of the windows, along with the building's good physical condition and substantially preserved original form and materials, also contribute to its overall significance as a heritage resource.

The house is surrounded by considerable yards with mature weeping willows and other plantings. The willows are estimated to have been planted in the 1940s, adding to the overall heritage significance of the property. The decorative landscaping is valued because it creates a welcoming atmosphere that complements the aesthetic qualities of the building. The stonework along the driveway leading to the rear of the building is important because it establishes the house as a focal point, rather than the garage and parking areas. The large front verandah also serves to create an enhanced social atmosphere at the front of the house not common among newer residences.

The house borders agricultural lands to the east providing pastoral views and contributing to the cultural importance of the house. The house has strong links to early agriculture in Salmon Arm as one of the early homesteads outside of the residential core. Originally constructed by Frank Bromham, the house has passed to a number of owners including George Ruggles, Mrs. N.B.E. Hopkins, District Agriculturalist William MacGillivray, Arthur Horsley and current owners Ken Schultis and Anne Kirkpatrick.

Key elements that define the heritage character of Bromham House include:

Site:

- Mature plantings
- Generous yards surrounding the house
- Pastoral views of the bordering agricultural lands
- Side yard driveway to parking behind house

- Cross gable roof form, with front of gable facing street
- Prominent bay window on south side of house
- Brick chimney
- Cross-framed windows with multiple panels
- Large covered verandah facing street
- · Wood trim around windows and exterior doors

Sinclair House 1501 16 Street NE (formerly 1620 Lakeshore Road NE) Salmon Arm, B.C. 1904

Description

Sinclair House is a two-and-a-half storey, wood frame structure located on a medium-sized property fronting both Lakeshore Road NE and 16 Street NE in Salmon Arm, British Columbia. Sinclair House can be viewed from 16 Street NE and is easily identified as the tall, white building with the prominent verandah and two-storey bay projection. The historic place includes the house the surrounding property.



City of Salmon Arm photo

Values

Constructed in 1904, Sinclair House is valued for its historical, cultural and aesthetic significance within the community, particularly for its first owner Donnel Sinclair and for its association with early settlement in Salmon Arm.

Construction of the house was commissioned by Mr. Sinclair in 1904, with the Haines brothers receiving the contract. The house was constructed using timber from the original acreage and was termed by the Enderby newspaper as the largest residence in this part of the country. Mr. Sinclair planted one of the earliest orchards in Salmon Arm on 138 acres of land and received his letters patent for his claim in 1904.

Mr. Sinclair is a notable figure in the early history of the community, serving on the first municipal Council of Salmon Arm in 1905 and periodically again until 1919. Known as a one of the finest breeders of Clydesdales and Short-horns in Canada, Sinclair was an active member of the community. The legacy of the Sinclair family, three generations of which occupied the house, lives on through the structure that still stands today. The nearby greenspace that runs parallel to the south property line connecting 16 Street NE to Lakeshore Road was named Sinclair Park to honour the Sinclair family.

The house is valued for its aesthetic significance. The house is an example of a transitional style of construction, displaying Victorian influences with a movement towards Edwardian era form and style. The two-storey bay projection and the relatively tall vertical massive are remnants of the Victorian style architecture common at the end of the 19th Century. The simple, cross-gable roof form, beveled wooden siding, and shallow-pitched verandah are examples of Edwardian era construction. The unusual design on the gable end trim or decorative barge and wavy pattern on the window sills add to the aesthetic qualities of the house.

The site on which Sinclair House sits is all that remains of the once vast acreage and orchards. The open spatial qualities of the site, generous yards surrounding the house and the mature vegetation embody the rural nature of Sinclair House and its connection to the agricultural history of Salmon Arm.

Key elements that define the heritage character of Sinclair House include:

Site:

- Open spatial qualities
- Generous yards surrounding the house
- Decorative landscaping

- Large, wrap-around verandah with square support posts
- · Two-storey gable protection on the south face of the building
- Wooden shingles on gable ends
- Beveled wooden siding
- · Decorative barge on gable ends
- Wavy-patterned sills on the windows
- Cross-gable roof form

Hillcrest Manor 551 21 Street SE Salmon Arm, B.C. Circa 1915

Description

Hillcrest Manor is a two-storey, wood frame structure located along the west side of 21 Street SE in the Hillcrest area of Salmon Arm, British Columbia. With its bright yellow exterior colours and prominent Dutch hipped roof, Hillcrest Manor can be seen from both 20 Street SE and 21 Street SE. The historic place includes the house the surrounding landscaped lot.



City of Salmon Arm photo

Values

Constructed circa 1915, Hillcrest Manor is valued for its aesthetic, cultural and historic significance within the community, particularly for its historic association with the Hillcrest Poultry Farm.

Designed by architect W.D. Chown to be an "English country house", Hillcrest Manor is an example of foursquare construction with a prominent Dutch hipped roof structure. While most of the original exterior building materials have been removed, the form of the main structure has remained primarily intact. The tall vertical profile of house, multi-pane windows and the brick chimney situated on the apex of the roof add to the aesthetic value of the structure and its significance as a heritage building within the community.

The cultural value of Hillcrest Manor is in its association with Hillcrest Poultry Farm, an early poultry operation in Salmon Arm. The farm was owned and operated by Dick Richards and included egg sales and a hatchery.

Hillcrest Manor is one of the older houses in a group of heritage homes on what was historically referred to as Wellings Lane and/or Hillcrest Road. Hillcrest Manor used to be accessed from 20 Street SE (formerly Hillcrest Road) before the original property was subdivided. Like many other houses built outside of the original townsite of Salmon Arm, Hillcrest Manor is associated with early agricultural development and used to be part of a much larger acreage. The cluster of nearby heritage homes, which includes Robinson House, represents an important part of the early growth of the community and strengthens the historical value of Hillcrest Manor.

Character Defining Elements

Key elements that define the heritage character of Hillcrest Manor include:

Site:

- · Location on Hillcrest Road and to the northeast of Merton Hill
- Proximity to other heritage homes along 20 Street SE (Hillcrest Road)

- Dutch hipped roof
- Brick chimney covering the apex of the roof
- Multi-pane windows
- Original form of the structure maintained
- Tall, vertical profile

Gorse House 931 Old Auto Road S.E. Salmon Arm, B.C. Circa 1948

Description

Gorse House is a one-storey, brick-walled structure with an internal wood frame. It is located near the top of Cherry Hill on the north side of Old Auto Road in Salmon Arm, British Columbia and is easily identified by its bright red brickwork and shingles, which stands in contrast to the surrounding forest. The historic place includes the house and the surrounding forested lot.



City of Salmon Arm photo

Values

Constructed circa 1948, Gorse House is valued for its historic and aesthetic significance within the community, in particularly for its proximity and association with Old Auto Road and as an example of brick residential construction.

Gorse House is significant for its proximity to Old Auto Road (formerly Automobile Road), a new and more direct route at the time, designed specifically for the automobile to ease travel from Salmon Arm to Enderby and other southern interior towns. During the time when the house was constructed, automobile travel was already a well-established mode of transportation. Land speculators anticipated that, with the completion of the new road and easy access to neighbouring communities, property values would increase.

Gorse House is significant as a rare surviving example of brick residential construction. It has an unusual low, bungalow form with an interior wood construction. The walls, constructed of bricks from the Enderby Brickyard, are uncommonly thick. The hipped roof is enhanced by the extended roof section over the corner entrance. The house has been well maintained and remains an important representation of a form and character of dwelling not uncommon following World War II.

The house is surrounded by undeveloped, forested land, and is afforded an excellent view of Salmon Arm and Fly Hills. The aesthetic qualities of the building and the property lie in the generous yards and mature forests surrounding the house and in the orientation of the house itself which focuses on viewscapes, rather than social interaction.

The house is significant for its association with the Gorse family. P.A. Gorse, father of the builder, owned and operated P.A. Gorse and Sons Ltd., a supplier of building materials in the region. The company purchased Enderby Brickyard, which had a significant role in the history of residential brick construction in Salmon Arm.

As one of the first dwellings constructed on Cherry Hill, in what is sometimes referred to as the Cumberland Park subdivision, Gorse House is valued for its contribution to one of the later expansion areas of Salmon Arm. The property has historic connections to F.W. Clingan, who purchased the 22 acre Cherry Hill property in 1912. Clingan served on the municipal Council as Alderman in 1914 and Mayor in 1919 and 1920. He also served on the Fall Fair and Water Committees and was elected President of the local Liberal Association. Clingan's legacy of propelling Salmon Arm into a new age through the development and enhancement of new roads, including Old Auto Road (originally Automobile Road), is recognized as an important piece of the history of Salmon Arm.

Key elements that define the heritage character of Gorse House include:

Site:

- Mature forests
- Generous yards surrounding house
- Proximity to Old Auto Road

- Hipped roof structure, with a composite element of the corner entrance
- Low bungalow design
- Two brick chimneys
- Simple hollow brick form
- · Wood framing on the interior of the house
- Orientation and siting of the house to maximize viewscapes

Reader House I 91 I Street SE Salmon Arm, B.C. Circa 1914

Description

Reader House I is a one-and-a-half-storey, wood frame structure located along the west side of I Street SE near the intersection of Okanagan Avenue and I Street SE in Salmon Arm, British Columbia. Reader House I is identified by its modest, cross gable form and prominent bay window. The historic place includes the building and the surrounding property.

Values

Constructed circa 1914, Reader House I is valued for its aesthetic and historic significance within the community, particularly for its role in helping define the residential enclave between I Street SE and 5 Street SE as the area of greatest concentration of homes in the early years of the community.

Reader House I is a good example of Edwardian style bungalow form common throughout British Columbia during this era. The cross-gable form and wide, bay windows



City of Salmon Arm photo



Salmon Arm Museum, Bedford Collection

on the front and side of the building represent modest residential construction that catered to the working class in the province during this period. The wooden shingles on the gable ends and the brick chimney add to the aesthetic value of the house.

The house is valued historically as it is believed to have been constructed by local and well known contractor William (Billy) Reader as a personal residence. Reader built another personal residence on Shuswap Street known as Reader House II and other residential properties on the Heritage Register including the Collier and Drummond Houses. Reader also built non-residential structures including the current Shuswap Art Gallery Association (SAGA) Public Art Gallery, Old Courthouse and the original Municipal Hall buildings, all of which are considered important heritage buildings in Salmon Arm.

The house was also owned and occupied by John Bernard (JB) Duxbury, a notable figure in the history of Salmon Arm. Mr. Duxbury and his partner, Mait Kersey, opened and operated 'Stedman's Five to a Dollar' store on Hudson Street in Downtown Salmon Arm.

Character Defining Elements

Key elements that define the heritage character of Reader House I include:

Site:

- Location on I Street SE in one of the first residential areas established in Salmon Arm
- Proximity of other heritage homes along I Street SE and downtown Salmon Arm

- Cross gable roof form
- · Wooden shingles on the gable ends
- Brick chimney
- Wide bay windows

Jimmy Day House 51 I Street SE Salmon Arm, B.C. Circa 1909

Description

Jimmy Day House is a small, two-storey, wood frame structure located on the west side of I Street SE near the intersection of Okanagan Avenue and I Street SE in Salmon Arm, British Columbia. The house is identified by its wide, horizontal wooden siding and simple gable form with an overhanging second floor. The historic place includes the house and the surrounding property.



City of Salmon Arm photo

Values

Constructed circa 1909, Jimmy Day House is valued for its historic, cultural and aesthetic significance within the community, in particular its role in helping define the residential enclave between 1 Street SE and 5 Street SE as the area of greatest concentration of homes in the early years of Salmon Arm.

Jimmy Day House is an unusually small building with a cross-gable form with the gable end orientated towards the street. Its wooden siding, bay windows and the subordinate, shallower-pitched section off the back of the house exemplify a modest approach to residential construction catered to the working class in the province during this era. The brick chimney and the wood shingles on the gables are important distinguishing features and add to the overall aesthetic qualities of the house.

It is an excellent example of a modest working class home from the City's early decades, located in what was historically referred to as the "smart" part of town. Jimmy Day House is reported in the Salmon Arm Observer as the first home constructed on what was then called 1st Avenue. Originally one storey in height, the house was raised and the lower floor inserted, which has contributed to the 'top-heavy' look of the house. This approach to transforming the house to a larger structure was likely done as a cost-saving measure.

Jimmy Day House is important historically for its association with James "Jimmy" Day. Jimmy Day was a painter and decorator in the Salmon Arm area before he joined a building and construction firm with J.L. Jackson and James L. Parker. The Jackson and Parker firm was responsible for the construction of a number of buildings throughout Salmon Arm, including the first Anglican Church on Shuswap Street, a number schools in Salmon Arm and Canoe, and the Montebello Hotel. Mr. Day and his wife Daisy also operated the Coronation Hotel on Shuswap Street. Mr. Day was involved politically in Salmon Arm, sitting on municipal Council from 1929 to 1944, and chairing the social welfare and fire committees.

Character Defining Elements

Key elements that define the heritage character of Jimmy day House include:

Site:

- Located in one of the first areas of residential development in Salmon Arm
- Mature trees
- Close to the downtown area
- Close proximity to other heritage buildings

- · Unusually small residential building structure
- Simple, cross gable roof form
- Overhanging appearance of the second floor
- · Wide, horizontal wooden siding
- Wooden shingles

Reader House II 230 Shuswap Street SE Salmon Arm, B.C. Circa 1922

Description

Reader House II is a one-and-a-half-storey, wood frame house located on the corner of Shuswap Street and 2 Avenue SE in Salmon Arm, British Columbia, identified by its blue exterior colours and prominent gable form and dormers. The historic place includes the house and the surrounding property.



City of Salmon Arm photo

Values

Constructed prior to the spring of 1922 by William Reader as his personal residence, the house is valued for its aesthetic and historical significance within the community, particularly for its historical association with prominent community members, William (Bill) Reader and Dr. Eve Gulliford.

Reader House II is valued for its aesthetic qualities and as a good example of the post World War I style of construction with Craftsman influences. The simple gable roof form is complemented by a gable dormer on the side of the house fronting Shuswap Street and a wider, shed-roof dormer on the rear of the house. The verandah extends around a corner of the house as a shallower-pitched roof section. The windows are boxed in with protruding sills. The bay window on the side of the house, beveled siding on the lower floor, and shingles on the upper floor gable ends and dormers adds to the aesthetic qualities of the house. The wooden stringcourse, exposed rafter tails and support beam extensions to the edge of the gable ends are also significant as examples of Craftsman influences on the overall design of the building. The aesthetic qualities of the site are exemplified by the siting of the house close to Shuswap Street and the large, well-established trees common in this part of the City.

Reader House II is valued historically for its association with William Reader, a local and well known contractor, who also built the current Shuswap Art Gallery Association (SAGA) Public Art Gallery, the Old Courthouse, and the original Municipal Hall along Hudson Avenue NE downtown, all of which are considered important heritage buildings in Salmon Arm.

Reader House II is also valued for its association with Dr. Eve Gulliford, Salmon Arm's first female medical doctor. 'Dr. Eve', as she was known, also served on the School Board, was president of the hospital medical staff for a time, and was instrumental in keeping the McGuire Lake property for the hospital. Furthermore, she was influential in the establishment of McGuire Lake Park.

It is significant that Reader House II was also the residence of Harry and Lois Higgins. Mr. Higgins is a former Principal of J.L. Jackson Junior High School, and known for his herpetological work with the University of Victoria, and Mrs. Higgins is a long-time, well-respected member of the arts community in Salmon Arm.

Character Defining Elements

Key elements that define the heritage character of Reader House II include: Site:

- House close to Shuswap Street with parking at the rear of the house
- Mature vegetation
- Generous yards surrounding house

- · Single gable roof form with shallower-pitched section over inset verandah
- Prominent shed-roof and gable dormers
- · Beveled wooden siding and banding
- Boxed windows with sills
- Wooden shingles on dormers and gable ends
- Verandah element on the west façade of the house with wood support posts
- Chimney element
- Bay-style window on lower floor
- · Wood frame structure

Robinson House 401 20 Street SE Salmon Arm, B.C. Circa 1912

Description

Robinson House is a two-storey, wood frame structure located along the west side of 20 Street SE in the Hillcrest area of Salmon Arm, British Columbia. Tucked in behind the other houses fronting 20 Street SE, Robinson House is situated on a large parcel with the gable end facing the street. The historic place includes the house and the surrounding property.



City of Salmon Arm photo

Values

Constructed circa 1912, Robinson House is valued for its aesthetic and historic significance within the community, particularly as an example of Edwardian era construction and its historical use as a rest home.

The Edwardian form and style of construction common in British Columbia during this era is represented by the Robinson House. Some of the features that exemplify this style of construction are the saddlebag dormers and the simple gable form. There are two smaller gables off the south facade of the building.

Robinson House is valued for its association with Frank Henry Robinson, the first owner of the house. Mr. Robinson sat as a Director on the Salmon Arm Co-operative Creamery Association, Salmon Arm Farmers' Exchange and Farmers' Institute Boards, and was also a member of the Masonic Lodge. The house is also significant for its association with Henry Victor Hooper, an active fruit farmer for twenty five (25) years in Salmon Arm. Mr. Hooper, who lived in the house following the Robinsons, was a municipal alderman, school trustee and Director and President of the Salmon Arm Farmers' Exchange. Mr. Hooper was also a member of the United Church and was involved with the Horticultural Society.

From 1957 to 1981, Robinson House served as the Starcrest Rest Home, a group home for residents, many of whom were on Social Assistance. One of the group homes' later owners, the Boumas, considered the paying tenants to be part of their family. For this reason, Robinson House is valued by the community as the historic location of a long-standing and prevalent institution within community.

The aesthetic qualities of the house lie in rustic character and the rural nature of the property on which it sits. The siting and orientation of the house on the original acreage was likely chosen to maximize the quality of the views of the original townsite and the surrounding landscape. The placement of Robinson House still affords spectacular views of Salmon Arm, Shuswap Lake and the surrounding hills.

Hillcrest Manor can be found along this section of 20 Street SE, which enforces and enhances the historic character of the site and Robinson House.

Character Defining Elements

Key elements that define the heritage character of Robinson House include: Site:

- Mature vegetation
- Generous yards surrounding house
- Location to the west of Hillcrest Road and northeast of Merton Hill
- Majority of the site is set back from the street frontage

- Wide, simple gable form perpendicular to 20 Street SE
- · Two smaller, intersecting gables on the south face of the building
- Saddlebag dormers
- Wooden shingles on the roof
- Brick chimney
- Beveled wooden siding
- · Orientation and siting of the house to maximize viewscapes

Leech House 1890 20 Avenue NE Salmon Arm, B.C. Circa 1909

Description

Leech House is a one-and-a-half-storey, wood-frame structure, currently serving as a Bed and Breakfast. It is situated on the south side of 20 Avenue NE, north of Hoadley Park on what is commonly referred to as "Leech Hill" in Salmon Arm, British Columbia. The historic place includes the building and the surrounding landscaped lot.



Carol Hostman photo

Values

Constructed circa 1909, Leech House is valued for its historic, aesthetic, scientific and cultural significance within the community.

Of particular cultural significance is Leech House's association with early settlement in the Shuswap area. Tyn-y-Coed is the Welsh name given to the house by its builder, Daniel Leech, meaning 'house in the woods'. The house was constructed at a time when obtaining certain building materials was often a challenge. For example, bricks were hauled by horse and sleigh from Enderby Brickyard in the winter of 1908-1909 to construct the fireplace and chimney.

The house is important scientifically for its association with the development of agricultural practices in the region. In 1928, Mr. Leech represented Canada as a delegate at a meeting of the World Dairy Congress in London, England. He strongly believed in the use of scientific knowledge as a basis for agricultural practice and, in conjunction with Dominion Experimental Farms, he operated his farm as an Illustration Station using these principles.

Leech House is also valued historically for its association with the Hoadley family who occupied the house starting in the 1940s through to 1965. Winifred Daisy Hoadley, daughter of William Ernest Hoadley, was a prominent teacher in Salmon Arm for many years and past Worthy Matron of the Shuswap Eastern Star. William Hoadley was also a long-standing teacher in the province and a former Master of the Masonic Order. Hoadley Park immediately south of the property was named so to honour the Hoadley family's presence in Salmon Arm and the contributions they made to the community.

Valued for its aesthetic qualities, Leech House continues as a 'house in the woods' one hundred years later. The placement of the building among mature coniferous trees and generously landscaped yards sets it apart from the surrounding residential properties. The large bay window, exterior building materials, form and detailing, and the simple gable form and verandah are representative of houses built in the early 1900s. The verandah on the front of the house is significant because it represents a time when the interface between indoor and outdoor space was appreciated for its social value.

Character Defining Elements

Key elements that define the heritage character of Leech House include: Site:

- House set back from and perpendicular to the road
- Mature vegetation
- Generous yards surrounding house
- Decorative landscaping
- Relationship and proximity to Hoadley Park

- Gable roof form with shallower-pitched section over verandah
- Verandah element on the west façade of the house with wood support posts
- Brick fireplace and chimney
- Large bay-style window on lower floor
- Wood frame structure
- · Original siding and shingle façade on gable ends

R.J. Haney Heritage House 75 I Highway 97B NE Salmon Arm, B.C. 1910

Description

R.J. Haney Heritage House is a prominent two storey building located on a farm acreage preserved within the Agricultural Land Reserve in the northeast quadrant of Salmon Arm, British Columbia. The house is easily identified by its landmark position at the end of the entrance to R.J. Haney Heritage Village. The historic place includes the house and adjacent gardens and grounds.

Values

The house was originally constructed in 1908 and rebuilt in 1910 by R.J. Haney after it was destroyed in a fire. R.J. Haney Heritage House is valued for its historical, aesthetic and cultural importance, particularly through its association with Robert James Haney, a prominent local farmer and money lender in the early days of Salmon Arm's development.

The house is valued for its location next to the road to the nearby community of Enderby. Constructed in 1896, local farmers voluntarily built the road in order to gain access to the Columbia Flouring Mills in Enderby, Mr. Haney and other farmers in Salmon Arm grew wheat and needed access to the neighbouring community. Remnants of the road bed can be found on R.J. Haney's property along Canoe Creek.

Exhibiting a hybrid architectural style, the house takes its cue from the Arts and Crafts architectural movement. The Arts and Crafts inspired form and detailing including its horizontal massing, gable roof, knee braces, covered verandah and shingle cladding, and has not changed architecturally since its construction. The site's natural landscape features and sympathetically designed gardens planted

in 2001 serve to buffer the house from the R.J. Haney Heritage Village development, isolating and visually protecting the structure.

R.I. Haney Heritage House is valued by the community for its location within R.I. Haney Heritage Village, a forty acre parcel owned by the City of Salmon Arm and treasured as a community park. Social value is found in the house's connection to a time when mixed farming was a profitable venture in the community. The house also has value as the community's first municipally designated heritage home, having been declared a Municipal Heritage Site in 1991.



Duncan Myers photc



Deborah Chapman 61

Key elements that define the heritage character of R.J. Haney Heritage House include:

Site:

- Located parallel to Canoe Creek, on route to Enderby
- · Remnants of the original Salmon Arm-Enderby road bed
- · Generous yard, open space, and heritage gardens surrounding the building
- Mature plantings bordering the site
- Views of neighbouring agricultural fields and the Trans Canada Highway

Building:

- Front door facing the highway
- Above grade relationship to surrounding gardens
- Horizontal, square massing
- Wood frame and concrete foundation
- Shake clad, gable roof
- Original wood knee braces supporting gable end eaves
- Shingle exterior cladding
- Front and back verandahs on the main floor
- · Screened sleeping porch on the second floor at the rear of the house
- Original proportioning of exterior surfaces and window openings
- Original wooden frame sash windows in a variety of configurations
- · Original wood mouldings and trim
- Leaded glass bay window associated with interior staircase
- Original and replicated interior stained glass windows

Deborah Chapman 62

CPR Railway Station 331 Lakeshore Drive NE Salmon Arm, B.C. 1913

Description

The CPR Railway Station is a two-storey, rectangular wooden building with deep overhangs formed by a shallow pitched sidegable roof, with board and shingle cladding defining the exterior. The building is located on the south side of the railway tracks adjacent to the former foreshore of Shuswap Lake in Salmon Arm, British Columbia. The historic place includes the building, the surrounding platforms and the railway tracks.



City of Salmon Arm photo

Values

Constructed in 1913, the CPR Railway Station is valued by the community for its historical, aesthetic and cultural significance, particularly as a focal point for the railway's profound, and likely most important, influence on the early development of Salmon Arm.

It was the choice to construct the Canadian Pacific Railway tracks around Shuswap Lake in 1885 that gave the impetus to the settlement of Salmon Arm. By 1890, the community had a station which became the core around which Salmon Arm grew. The rail line ensured that residents' petition of the same year for a post office would be granted, replacing the CPR baggage man who acted as postmaster.

The second of Salmon Arm's railways stations, the building is important for its location, having replaced the original station on the north side of the tracks, which was constructed in 1890. Flooding in 1894 submerged the tracks on both sides of town, and the municipal Council chose the south side (the "right side of the track") for the new station, a deliberate response to the threat of flooding from Shuswap Lake at high water season.

The CPR Railway Station is important for its association with early economic development in Salmon Arm and the Salmon Valley. The railway became a lifeline for Salmon Arm and other nearby communities as a means of shipping agricultural products as railway stops evolved into viable towns.

The CPR Railway Station has aesthetic value expressed by its architectural design and in its details, and was considered thoroughly modern for its time. The configuration of the station is representative of early rail travel in British Columbia, including ladies' and general waiting rooms, express and baggage rooms, and a station agent's office extension with windows to either side for viewing up and down the tracks.

While similar to many railway stations around the province, local knowledge reveals that the building was created from a modified plan of a No. I station, making it at once singular yet recognizable. Details such as clerestory windows, shingle siding, cornerboard trim and elaborate brackets help give the building its aesthetic appeal. The station has not changed architecturally, with its original structure and detailing still intact.

The building also has value for its nostalgic reminder of rail travel in Salmon Arm. Passenger service stopping in Salmon Arm ended in 1990. The Salmon Arm Railroad Association, which has obtained copies of the original drawings of the CPR Railway Station, embodies a continued interest in the building and rail travel in general.

Key elements that define the heritage character of the CPR Railway Station include:

Site:

- Located in the downtown area of Salmon Arm, on the south side of the CPR tracks
- · Open space and platform surrounding the building
- Parallel relationship to railway tracks

- At-grade relationship to the platform
- · Horizontal, rectangular massing
- Station agent's extension with double set of windows on three sides
- Wood frame and concrete foundation
- Dutch-hipped roof
- Half-timbering in the gable ends
- · Double hung wood frame windows in a variety of configurations
- Shingle exterior cladding with cornerboards
- Decorative eave brackets

Salmar Theatre 360 Alexander Street NE Salmon Arm, B.C. 1949

Description

The Salmar Theatre is a two-storey Art Deco style building with a half-culvert proscenium located mid-block on Alexander Street in downtown Salmon Arm, British Columbia. The historic place includes the building on its footprint.

Values

Constructed in 1949 by the newly incorporated Salmon Arm Community Association, the Salmar Theatre (now the Salmar Classice Theatre) was built to replace the outdated Rex Theatre. Surplus revenues from the Theatre were directed to the construction of the Salmon Arm Memorial Arena, which fulfilled the need for a skating and hockey arena, and commemorated the Veterans of World War II. The Theatre is valued for its role in the creation of this memorial to those Salmon Arm residents who had served in World War II. The building was constructed using a Quonset design



City of Salmon Arm photo



City of Salmon Arm photo

developed during the War and later used extensively in Canada and the United States for theatre purposes. The wartime design was used in at least one other building in Salmon Arm: the bowling alley on Ross Street which has since been demolished. Likely used because it was a less expensive option, the Quonset design reflects the post-War economic situation in many small communities in the province.

The Salmar Theatre has cultural value through ongoing upgrades and renovations that make possible its continued use as a theatre and small concert venue and for filling the role served by the original Rex Theatre, an indication of the importance and long-standing presence of the arts in Salmon Arm. Renamed to the Salmar "Classic" Theatre when a new movie theatre was constructed, the Salmar name is an ongoing reminder of the history of the building.

The Salmar Theatre is valued by residents for its character, history and ownership by the Salmon Arm Community Association. The Association was incorporated in 1949 (now known as the Salmar Community Association) and continues to be involved in community projects including sports and recreation, health care and the arts.

Aesthetic value is found in the building's unique form and construction materials. The front of the building facing Alexander Street is an Art Deco facade, characteristic of theatre design during the period, and is of frame and stucco construction. The contrasting Quonset structure is circular in shape and constructed corrugated steel sheets bolted together into half circle arch form and now painted with a mural that is well-integrated with the form. The interior is now insulated with a special material designed to ensure maximum efficiency in heating, while producing the best acoustic atmosphere.

Character Defining Elements

Key elements that define the heritage character of the Salmar Theatre include:

Site:

- Location mid-block on Alexander Street in downtown Salmon Arm
- Zero setback from sidewalk

- Horizontal massing
- Art Deco design style seen in details such as the arched and stepped parapet
- · Horizontal glazing in the front facade of the Theater
- Marquee and sign
- Quonset design for theatre space
- Matching exit stairs
- · Mural on rear of building
- Continued community use

W.K. Smith House 681 Okanagan Avenue NE Salmon Arm, B.C. 1938

Description

W.K. Smith House is a one-and-a-half storey, wood frame house located on its original lot fronting the north side of Okanagan Avenue at the base of what was historically referred to as 'Merton Hill Road' in Salmon Arm, British Columbia. The house is identified as a relatively small, blue-grey coloured residential structure that is clearly visible from the road. The historic place includes the site and the building.



ity of Salmon Arm photo

Values

Constructed in 1938, W.K. Smith House is valued by the community for its historic, cultural and aesthetic significance, particularly for its association with William Reader and William Kirkwood (W.K.) Smith.

W.K. Smith House is valued for its historic association with its builder William Reader, a local and well known contractor. William Reader also built the current Salmon Arm Arts Centre (historically the Post Office), the Old Courthouse, and the original Municipal Hall along Hudson Avenue NE downtown, all of which are considered important historic buildings in the community and are listed on the Community Heritage Register.

The house is a good example of the low, pre-World War II style bungalow commonly constructed in British Columbia during this era. The house is significant for its siting on one of the original lots of the Lyman Addition to the 'McGuide Annex', one of the early subdivisions that contributed to the development of the Salmon Arm townsite near the downtown. The house plays an important role in contributing to the heritage character of the subdivision extending north and northeast along 2 Avenue NE (historically Harris Street) and adds to the reputation of this area as a valued piece of Salmon Arm's heritage.

W.K. Smith House is valued for its association with its first owner, and the person to whom it owes its name, W.K. Smith. William and his wife Jean Bisset Smith were well known and influential community members during their tenure in Salmon Arm. Upon their arrival to Salmon Arm, the Smiths opened and operated a bakery on Lakeshore Drive (historically called Front Street) from 1938 to 1944. W.K. Smith served in a civic capacity for nearly 15 years, representing the community as an Alderman from 1940 to 1951 and as Mayor from 1952 to 1955. Smith also played a part in the community's acquisition of its first fire truck and served on the Fire Brigade. As the unofficial ambassador for Salmon Arm, Smith would often place welcome cards on the windshields of tourists.

Key elements that define the heritage character of the W.K. Smith House include:

Site:

- One of the original lots of the subdivision referred to as the Lyman Addition
- Located directly south of a series of heritage homes along 2 Avenue NE (Harris Street)
- Fronts the north side of Okanagan Avenue, one of the key transportation corridors in the history of Salmon Arm (located at the base of what was historically referred to as Merton Hill Road)

- · Association with its builder William Reader
- Association with its first owner and occupant William Kirkwood Smith
- Representative of the low, bungalow form of residential construction occurring in the pre-World War II era
- · Cross-gable roof form with gable dormer on north side of the house
- Setback from the road and surrounded by mature trees

Richmond House 1550 15 Avenue SE Salmon Arm, B.C. Circa 1920 Description

Richmond House is a one-and-a-half storey, wood frame structure currently being used as a bed and breakfast (A la Maison Richmond). The house is located near the southeast corner of the intersection of 15 Street SE and 15 Avenue SE on what is commonly referred to as Richmond Hill in the Hillcrest area of Salmon Arm, British Columbia. The house is identified by its shingled gable dormers facing



City of Salmon Arm photo

15 Avenue SE and its prominent front porch and posts. The historic place includes the building and the property on which it sits.

Values

Constructed circa 1920, Richmond House is valued for its historic, cultural and aesthetic significance within the community, particularly for its association with the Richmond family and as a well maintained example of residential construction common to the era in which it was built.

The house is important for its association with the Richmond family, in particular its original owners Wilmar Field and Elizabeth Anne Richmond. Wilmar and Elizabeth commissioned William H. Ireland, who also constructed the Canoe United Church, to build the house in support of an orchard and mixed farm that they would come to establish on their acreage, consisting of approximately 20 acres of undeveloped land. Wilmar was well known for having predicted his own passing and assisted with the construction of the second Pentecostal church in Salmon Arm. He also cleared land for and built Richmond Road, which was to become the nearby section of 15 Street SE.

Like other examples of Edwardian style construction in the interwar period in the community, Richmond House represents a movement away from the elegance of the Victorian era to a more functional design that serves an agricultural use. Although the eastern part of the house was added in 1983, many elements of the house are in their original form or have been extremely well-maintained and enhanced to preserve the building's heritage character. The front porch and posts, stained glass window and other windows on the main part of the house are original, as is much of the interior woodwork and edge grain fir flooring. The shingles on the dormers add to the aesthetic significance of the house. Also of significance is the siting of Richmond House, which takes advantage of passive solar heating and cooling principles.

Key elements that define the heritage character of Richmond House include:

Site:

- · Location on Richmond Hill in the Hillcrest area of Salmon Arm
- Proximity to Richmond Road (now 15 Street SE)
- · Remainder of what used to be a much larger acreage containing an orchard and mixed farm
- View of the Salmon Valley

- · Edwardian style construction in the interwar period
- Simple, gable roof form with gable dormers
- Covered front porch facing the road, which supports social interaction between the residents or guests and pedestrians
- Many original building materials and elements, including the front porch and posts, interior woodwork and flooring, and windows
- · Orientation of the house to take advantage of passive solar heating and cooling principles
- Thoughtful renovations and enhancements that do not detract from the heritage character of the building

Simpson House 5051 11 Street NE Salmon Arm, B.C. 1903

Description

Simpson House is a one-and-a-half storey, wood frame house located on the east side of 11 Street NE in the Raven area of Salmon Arm, British Columbia. The house is visible from the road and is identified by its prominent stone-faced bay on its southwest corner. The historic place includes the site and the building.

Values

Constructed for Dr.A.H. Simpson in 1903, Simpson House is valued for its historic and aesthetic significance within the community, particularly for being one of the oldest residences in the Raven area of Salmon Arm.

The house is situated on a parcel of land that was originally part of a much larger acreage historically used for orchards, pasture and other agricultural uses. The Raven neighbourhood has grown and developed around Simpson House but its continued presence serves as a reminder of



Salmon Arm Museum photo



Maureen Defoe photo

the agricultural history of the area. Although this part of Salmon Arm was not known as the most ideal for orchards or other farming operations, the house still represents a time when the area was being farmed by early settlers.

Simpson House is important for its somewhat unusually steep-pitched hipped roof. It is a fairly simple design, with gable dormers on the south and north sides of the house and a shallower-pitched verandah on its east side. The brick chimney and the mature trees surrounding the house add to the aesthetic value of the historic place.

After being constructed, the house passed to various community members, including Mrs. Frances Edwardes and husband George Hamilton S., after whom the nearby Edwardes Point was named. The property was also associated with the Fraser, Davidson and Herb Turner families.

Character Defining Elements

Key elements that define the heritage character of the Simpson House include:

Site:

- Remainder of a much larger homestead from 1894
- Association with early agriculture and orchards
- Location within the Raven neighbourhood, surrounded by contemporary residential development
- Mature trees

- Steeply-pitch hipped roof structure
- Brick chimney
- · Shallower-pitched verandah
- · Gable dormers on south and north sides of the house

Canoe United Church 6861 50 Street NE Salmon Arm, B.C. 1921

Description

Canoe United Church is a simple gable-roofed church building located on the west side of 50 Street NE near the entrance to Canoe. Sited on a 669 m² property fronting 50 Street NE, the church is clearly visible from the road. Signage on the front of the building and next to the road identifies it as the Canoe United Church. The historic place includes the building and the small lot on which it is located.



City of Salmon Arm photo

Values

Constructed by local contractor William H. Ireland in 1921, Canoe United Church is valued for its historic, social and cultural significance within the community, particularly for its association with its first minister Reverend John Dinnage Hobden and for being the first church constructed in Canoe.

As the first purpose built structure to house a place of worship in Canoe, the church remains a symbol of the role religious institutions played in creating complete communities. Established as the Canoe Methodist Church, it was not until 1925 that the Methodists, Presbyterians and Congregationalists amalgamated to form the Canoe United Church. Prior to its construction, the first church services of the interdenominational church dating to 1888 were held in peoples' homes.

The Church is important historically for its association with its first minister, Reverend J.D. Hobden. In 1934, Hobden was appointed as the first director of the first branch of the John Howard Society in Vancouver, British Columbia. Hobden received national fame for his involvement and work in prison reform, as well as other social issues, and in 1974 he received the Order of Canada for the social issues and reform to which he dedicated his life.

Character Defining Elements

Key elements that define the heritage character of Canoe United Church include:

Site:

Location near the entrance of Canoe

- Simple gable form common to churches constructed during this period
- Shingles on gable ends
- · Association with its first minister J.D. Hobden

Victory Hall 7210 51 Street NE Salmon Arm, B.C. 1919

Description

Victory Hall is a one storey, wood frame structure located on the northeast corner of the intersection of 51 Street NE and 72 Avenue NE in the community of Canoe in Salmon Arm, British Columbia. Victory Hall, also known by its current name – North Canoe



City of Salmon Arm photo

Community Hall – is a relatively tall, white building with a sign on the gable facing 51 Street NE identifying it as "North Hall". The historic place includes the building and site on which it sits.

Values

Constructed in 1919, Victory Hall is valued for its historic, cultural and social significance within the community, particularly for its role in commemorating the 'Empire's victory in World War I' and for its historic use as a place of public worship and continued use for social gatherings and other events.

The hall was constructed to commemorate victory in World War I and continues to honour the Canoe residents who served in both World Wars.

Victory Hall is significant for its historic use as a place of public worship by various congregations, including the Methodists, Presbyterians and Anglicans. The hall proved to be an important resource, as the various congregations used it on an interim basis until they managed to construct churches to meet their respective long term needs.

The hall would have been an integral part of creating a complete community within Canoe, historically, serving the different social, cultural and social needs of Canoe residents. Given that the timber and other building materials, construction costs, furniture, and the land on which the hall sits were all donated by community members, it is evident that the public recognized the importance of constructing such a place. The land was donated by John Haakon Lund.

Victory Hall has continued to function as an important social and cultural resource within Canoe over the years, housing the dramatic club, the badminton club, whist drives and dances, as well as events featuring the music of local bands and artists, including the Armstrong Serenaders, Melody Four, Frank Farmer and Lawrence Ramsey. It has also been used by Federated Coop Mill for lumber grading classes.

Character Defining Elements

Key elements that define the heritage character of Victory Hall include:

Site:

- An original lot of one of the first subdivision additions to the townsite of Canoe
- Location within the 'heart' of the community of Canoe

Building:

- Purpose of its construction to commemorate the 'Empire's victory in World War I'
- Historic use by various congregations, including the Methodists, Presbyterians and Anglicans
- · Historic and ongoing use as a place for social, educational and cultural gatherings and other events
- Originally sited on land and planned, constructed and furnished by labour, money and other resources donated by the Canoe residents, including John Haakon Lund

Wharf and Marine Park 750 Marine Park Drive NE 814 Marine Park Drive NE Salmon Arm, B.C. 1907

Description

Wharf and Marine Park is comprised of two properties encompassing a community park, and a wharf and marina that extend into the Salmon Arm Bay of Shuswap Lake. The wharf and park are located at the end of Marine Park Drive north of the railway tracks near the downtown area of Salmon Arm, British Columbia. The historic place encompasses the park, wharf, marina, breakwater and the various buildings and structures.

Values

Wharf and Marine Park, which dates back to the construction of the first government wharf in 1907, is valued for its historic, social, cultural, scientific and aesthetic significance within the community, particularly as one of the iconic features of Salmon Arm and its historic and enduring use as a place for community members to come together to celebrate various annual events and momentous occasions.



City of Salmon Arm photo



ty of Salmon Arm photo

Wharf and Marine Park is important for its proximity the downtown area and the railway, and it is believed that during the construction of the Canadian Pacific Railway, crews were supplied by sternwheelers in the general area where the wharf sits today. The original government wharf was valued by community members during Salmon Arm's early history as a symbol of continued growth and development. The Enderby Progress newspaper reported in 1907 that citizens were pleased to see that construction of the wharf would be going ahead, and its construction was seen as an important component of what it would take to promote continued expansion and growth of the town. The wharf may have opened up additional opportunities for water transportation to and from other communities in the area.

750 Marine Park Drive NE contains the Brighouse Nature Centre, operated by the Salmon Arm Bay Nature Enhancement Society (SABNES). The Centre is significant for the role it plays in increasing the community's awareness and knowledge of the natural environment within the Salmon Arm Bay. The adjacency of the parklands to the Salmon Arm Bay provides visitors with an opportunity to view the wildlife and experience the natural processes that have been occurring in the bay long before Salmon Arm was settled.

The park to the south of the wharf is significant as the site of cultural and social events and recreational activities. Historically, the surrounding lands were used for various sports, including tennis played on grass courts, cricket, golf, badminton and lawn bowling. The special events that have been held on the Wharf and Marine Park, such as the Children's Festival on Canada Day, the Twilight Market, the Shuswap Dragon Boat Festival, the Salmon Arm Centennial celebrations and Wednesdays on the Wharf, add to the historic place's importance to the community.

The gazebo is significant because it was originally from the 1986 World Exposition on Transportation and Communication (Expo 86) held in Vancouver, British Columbia, and was purchased by the City (District at that time) for the park. The gazebo, gardens and mature trees add to the aesthetic value of Wharf and Marine Park.

Character Defining Elements

Key elements that define the heritage character of Wharf and Marine Park include:

Site:

- Location near the downtown and the railway
- Historic use for various sports activities
- Historic and enduring use by the community as a park and as a place for social and cultural events
- Variety of species of mature trees
- · Landscaping and gardens

Building:

- Use of Brighouse Nature Centre for public education and awareness of Salmon Arm Bay
- Gazebo from Expo 86
- · Importance of the wharf in the early development and growth of the community
- Wharf is one of the iconic features of Salmon Arm

McGuire Lake Park 500 6 Street NE 501 10 Street NE 681 Trans Canada Highway NE 731 Trans Canada Highway NE Salmon Arm, B.C. Natural Feature Description

McGuire Lake Park is a series of four properties, one of which contains McGuire Lake, historically referred to as "Little Lake" and "Mrs. McGuire's Lake", located along the north side of the Trans Canada Highway between 6 Street NE and 10 Street NE in the downtown area of Salmon Arm, British Columbia. McGuire Lake Park is an easily accessible neighbourhood park that is clearly visible from the highway. The historic place includes the lake and surrounding parklands, the fountain and the mature willow trees.

Values

McGuire Lake Park is valued for its historic, cultural, social and aesthetic significance within the community, particularly for its association with the McGuire family and as one of the iconic features within Salmon Arm that has served as an important community resource throughout history.







ity of Salmon Arm photo

McGuire Lake is a natural lake, as evidenced from some of the earliest photographs of the area. The mature willow trees surrounding the lake, however, are significant because they were planted by Bob Harvey and other members of the Salmon Arm Kinsmen Club, which represents a recognition by community members of role the lake and park would play in the future of Salmon Arm. To this day, the park is still valued by the community as a centrally-located public park.

The park is valued for its association with the McGuire family who likely cleared the area around the lake and, in particular, Agnes McGuire, for whom the lake was named. Agnes McGuire received the letters patent on the original homestead, including the area around the lake and land to the west into the current downtown. Jack D. McGuire, son of Alexander and Agnes McGuire, planted an orchard around the lake in 1902, later known as the 'Turner Orchard' after Robert Turner and Sons. The McGuire family was involved in other early enterprises in the downtown core, opening McGuire's General Store and post office.

The park is significant for being the remainder of a much larger piece of property, the western portion of which was subdivided off the McGuire homestead in 1906 to create the townsite of Salmon Arm. The proximity of McGuire Lake to the original townsite is important as well, as the Fire Department of the time pumped water from the lake to fight fires in the downtown, such as the fire of 1929 that resulted in the destruction of a large section of the buildings along Front Street (currently Lakeshore Drive).

Although it was not McGuire Lake 'Park' until May 14, 1980, when it was officially designated as a park by Mayor Lund to celebrate Salmon Arm's 75th Anniversary, the lake and surrounding lands have been an important community resource throughout most of Salmon Arm's history. When the 'stock sheds' arena burned down in 1942, the lake served as an outdoor skating area. The Shuswap Lake General Hospital was constructed just east of the lake in 1959, taking advantage of the aesthetics of the natural feature. From the first illuminated fountain that was installed in 1965 by the Salmon Arm Kinsmen

Club as a community service project, to the 1978 referendum that resulted in the District purchasing two properties to add to the park's land base, the enduring social and recreational role of McGuire Lake Park has been confirmed by the community. The wooden pavilion, constructed in 1998 to honour the friendship between the City of Salmon Arm and its Sister City, Inashiki, Ibaraki, Japan, and the current fountain add to the cultural and aesthetic value of the park.

Character Defining Elements

Key elements that define the heritage character McGuire Lake Park include:

Site:

- Part of what was a much larger homestead encompassing portions of the downtown area
- · Association with the McGuire family, particularly Agnes McGuire
- · Historically surrounded by orchards planted by the McGuire family
- Location close to downtown and visible from the Trans Canada Highway
- Willow trees surrounding the lake planted in 1967
- Wooden pavilion honouring friendship between City of Salmon Arm and Sister City
- · Fountain in the lake
- Continued use as a public park
- · Historic use as an outdoor skating area

Old Section of the Cemetery 2160 Foothill Road SW 2270 Foothill Road SW Salmon Arm, B.C. 1894

Description

The Old Section of the Cemetery is the original part of the Mt. Ida Cemetery located midway along the south side of Foothill Road at the base of Mt. Ida in Salmon Arm, British Columbia. The entrance to the Mt. Ida Cemetery is identified by signage on Foothill



City of Salmon Arm photc

Road. The historic place includes the old or original section of the cemetery, generally bounded by the entrance and exit roads, and the head stones and other grave markers.

Values

Established in 1894, the Old Section of the Cemetery is valued for its historic, cultural and aesthetic significance within the community, particularly as the last resting place of some of Salmon Arm's pioneering families.

The larger tract of land encompassing the cemetery was originally owned by James Wesley Allan, who received his letters patent in 1890, one acre of which was purchased in 1894 by Methodist community members for the purpose of establishing a cemetery. As reported in the Salmon Arm Observer in 1909, ownership of the cemetery passed to the municipality in March of that year. This transfer is important, as it may mark the date when the cemetery became a 'community' cemetery. Even when the City of Salmon Arm split from the District Municipality in 1912, it is believed that upkeep was a shared responsibility between the two local governments, which may represent a recognition that the cemetery would continue to serve the whole Salmon Arm community.

The Old Section of the Cemetery is significant for being the final resting place of notable families in the early history of Salmon Arm, including members of the McGuire family, Alexander and Agnes McGuire, and their sons Charles and Jack D. McGuire. The family owned and operated McGuire's General Store in the downtown area. It is also important that different cultures, such as the Finnish and Chinese settlers, are represented within the Old Section of the Cemetery. The variety of head stones and grave markers, including tablet stones, urns, table top markers, open books, lambs, obelisks, crosses and concrete coping, adds to the heritage character of the cemetery.

There is aesthetic value in the Old Section of the Cemetery, set on a grassy knoll shaded by maple trees, which stands in contrast to uniformity of the newer sections of the cemetery. Its location on the 'foothills' of Mt. Ida, an important natural feature within Salmon Arm, adds to the character of the historic place.

Character Defining Elements

Key elements that define the heritage character of the Old Section of the Cemetery include:

Site:

- Location at the base of Mt. Ida
- Association with notable families from Salmon Arm's early history
- Location on a grassy knoll with maple trees
- · Variety in the head stones and grave markers
- Segments of Salmon Arm's early cultural influences represented

Kuusisto Road Northern-Most 1,400 Metres of 50 Street NW Salmon Arm, B.C. 1915

Description

Kuusisto Road is the northern-most approximately 1,400 metres of the 50 Street NE road right-of-way in the Gleneden area of Salmon Arm, British Columbia. It can be viewed by driving to the end of the paved surface of 50 Street NW at its intersection with 50 Avenue NE, then driving up the gravel road identified as 'Kuusisto Road' by the street sign. The historic place includes the road right-of-way and the various remnants of settlement.

Values

Kuusisto Road is valued for its historic, cultural and aesthetic significance within the community, particularly for the Finnish settler after whom it is named. Frans Kuusisto.

Frans Kuusisto, also known to some as Frank Kusisto, was one of the first Finnish settlers to come to the area, and was followed



ity of Salmon Arm phote



Cindy Malinowski photo

by other pioneering Finns who settled in Gleneden after working on the "Luopala Division" of the Canadian Pacific Railway between Kamloops and Revelstoke. Frans received his letters patent for an 80 acre homestead in 1915 and married Lempi Hissa, and together they established one of the early farms in area. This connection to early agriculture and Finnish settlement in Gleneden make Kuusisto Road culturally significant within the context of Salmon Arm's history.

There is still evidence of early land development and agriculture along Kuusisto Road, as seen in the remnants of stone fences that were constructed from stones cleared from the fields. A nearby wagon road, Gleneden Hall and an old root cellar from the pioneering days add to the cultural and aesthetic value of the road.

It is important that Kuusisto Road is considered to be one of the last 'country roads' in Salmon Arm. It is used by horseback riders and local residents.

Character Defining Elements

Key elements that define the heritage character of Kuusisto Road include:

Site:

- Association with Frans Kuusisto
- Association with nearby remnants of the pioneering days, including a stone fence
- Association with early agricultural in Salmon Arm

Laitinen Farm 2131 50 Street NW 2291 50 Street NW Salmon Arm, B.C. Circa 1895 Description

Laitinen Farm is comprised of two rural properties totalling 28 hectares (70 acres) in area and is located on the west side of 50 Street NW (historically Gleneden Road) in the Gleneden area of Salmon Arm. The farm contains active grazing land, some of the original barns and a relatively new residence. The farm is visible from the road. The historic place includes the site and the barns.

Values

Established between 1884 and 1897, Laitinen Farm is valued for its historic, social and cultural significance within the community, particularly for having received its Century Farm Award and its association with Kusta Laitinen, the settler who obtained the letters patent for the land in 1897.

Kusta Laitinen settled in Gleneden because it reminded him of Finland. The resemblance of Gleneden to Finland may have contributed



City of Salmon Arm photo



City of Salmon Arm photo

to additional Finnish settlement in the area. Kusta Laitinen established the farm as an orchard, growing 22 varieties of apples, and constructed a packing house on the property, which provided local employment. The driveway through the centre of the property is believed to have been an unofficial road called Gus Laitinen Hill after Kusta Laitinen's son Gus. The farm is culturally significant because it was a place where new Finnish settlers to the area could come for social gatherings and seek advice from the Laitinen family, with respect to receiving their own letters patent and establishing farms and orchards.

Laitinen Farm received its Century Farm Award in 1995 in recognition of its more than 100 years of active farming. As one of the original orchards and farms in Gleneden, the enduring agricultural use of Laitinen Farm embodies the importance agriculture has played in the development of Salmon Arm and the continued role it will play in the future. It is significant that some of the original barns are standing and are still used today.

Character Defining Elements

Key elements that define the heritage character of Laitinen Farm include:

Site:

- · Perceived resemblance of land to Finland
- Association with the Laitinen family, in particular Kusta Laitinen
- Contains active grazing land
- Farmed for more than 100 years, receiving its Century Farm Award in 1995

Buildings:

Original barns still used for agriculture

MacLeod Farm¹ 3421 30 Street SW Salmon Arm, B.C. 1894

Description

MacLeod Farm, commonly referred to as Edgemont Farms, is a large acreage (23 hectares, 57 acres) containing actively farmed land, agricultural buildings and a two storey, wood frame house, and is located on the northwest corner of the intersection of 30 Street SW and Foothill Road in Salmon Arm, British Columbia. Although the house is not clearly visible from the road due to its location near the centre of the farm, it is identified by its wedgwood blue exterior. The historic place includes the house, agricultural buildings and the acreage on which the structures are sited.

Values

Constructed by Armstrong contractor William T. Holtby in 1894, the house on MacLeod Farm and the farm itself are valued for their historic, cultural and aesthetic significance within the community. In particular, the house is significant as one of the few remaining examples of pre-1900

City of Salmon Arm photo



City of Salmon Arm photo

residential construction in the community, and the farm is significant for its association with the MacLeod family.

The farm was originally homesteaded by one of the early settlers and pioneers in the area, William Wesley Shaw. Its other common name, Edgemont Farms, is believed to have been given by the next owner of the farm, Charles Ehlers. MacLeod Farm is important for its historic and continued use for active farming and as a symbol of the importance agriculture had in Salmon Arm's early days and continues to have today.

MacLeod Farm is valued for its association with John Walter MacLeod, who took over ownership and operation of the farm in 1911. MacLeod was active in the community and was involved in various local organizations, including sitting as a director on the Board of the Salmon Arm Farmers' Exchange for 17 years and on the Salmon Arm Creamery Board. He was also a member and officer of the Farmer's Institute and served on District Council from 1932 to 1935. The farm is still in the MacLeod / McLeod family over 100 years later and has passed to John and Lois McLeod.

The house on MacLeod Farm has been added to in the past but the original structure with the hipped roof is still clearly identifiable. The gable dormers on the second storey and the extensive, shallower-pitched, wrap-around verandah add to the aesthetic value of the house, as do the surrounding mature trees and landscaped yard. Described by the Inland Sentinel in 1894 as the "best in the valley", the house may have been somewhat more prestigious than other residences associated with farms in the province during this period. The exterior of the house has been maintained in such a way that has preserved its heritage character.

Character Defining Elements

Key elements that define the heritage character of MacLeod Farm include:

Site:

- Extensive plantings and landscaping around the house
- Of a sufficient area to support active agriculture
- Association with the MacLeod / McLeod family, particular John Walter MacLeod
- · Symbol of the enduring role of agriculture within the community

Buildings:

- Association and occupation by various members of the MacLeod / McLeod family
- Brick chimney
- Characteristic of, but possibly more prestigious than, residential construction associated with farms during this era
- · Wrap-around verandah with shallower-pitched roof
- Slightly elongated hipped roof form
- Gable dormers on second storey
- Pre-1900 construction
- · Agricultural use of accessory buildings on the farm

¹ The MacLeod Family changed the spelling of its surname to McLeod in the mid 1940s

Dodd/Hanna Orchards 3181 II Avenue NE Salmon Arm, B.C. 1907

Description

Dodd/Hanna Orchards is a 4 hectare (10 acre) parcel of land northeast of the intersection of the Trans Canada Highway and 30 Street NE fronting 11 Avenue NE in the North Broadview area of Salmon Arm, British Columbia. The farm contains orchards that extend onto adjoining properties to the north and east, a house, and a farmer's market and garden centre. The historic place includes the buildings and the site.



Sity of Salmon Arm phote

Values

Originally established in 1907 by Edwin and Sarah Dodd, great- grand parents of the present Hanna family, Dodd/Hanna Orchards is valued for its historic and cultural significance within the community, particularly for its continuous association with the Hanna family and as one of the oldest active orchards in Salmon Arm.

Although the letters patent for the original acreage were received as early as 1899, the orchards were not established until 1907 when Edwin and Sarah Dodd took ownership. The orchards are still active 106 years later and in recognition of this achievement, Dodd/Hanna Orchards received its Century Farm Award in 2007. Over time, the historic place has evolved to include other enterprises, including a thriving expanded farm sales and garden centre business, but Dodd/Hanna Orchards symbolizes the enduring presence of orchards and agriculture within the community.

The house on the property is significant, as the original Arts and Crafts inspired, wooden shake clad house is still standing, although it has been renovated, stuccoed and added to over the years as various family members have occupied it. It was constructed circa 1922 by Fred Dodd, son of Edwin and Sarah, and is an integral part of the continued operation of the orchards. Ownership passed to Adella Hanna, daughter of Edwin and Sarah. Members of the Hanna family currently reside in the house.

Dodd/Hanna Orchards is also important for its association with James Cuthbert (Bert) and Adella (Della) Hanna. Bert Hanna served on the municipal Council for six years, was a member of the Salmon Arm Farmers' Exchange and a governor of the British Columbia Fruit Growers Association.

Character Defining Elements

Key elements that define the heritage character of Dodd/Hanna Orchards include:

Site:

- Received its Century Farm Award in 2007
- Active orchards covering most of the site
- Continued agricultural use, including fruit growing, the farmer's market and garden centre
- · Association with the Dodd/Hanna family

Buildings:

- Arts and Crafts inspired original design
- Original structure incorporated into the current residence, which is occupied by members of the Hanna family
- Gable dormers on second storey
- Agricultural use of accessory buildings on the farm

Peterson Farm 5540 35 Street NE Salmon Arm, B.C. 1912

Description

Peterson Farm is currently a 4 hectare (10 acre) parcel of land containing the original homestead, various farm buildings, and part of a larger orchard that extends northward onto adjoining parcels of land. The farm is located on the east side of 35 Street NE (historically called Peterson Road) on what is sometimes referred to as the 'Broadview Bench Lands' or 'the Limit' in Salmon Arm, British Columbia. Peterson Farm can be identified by its orchards, which are clearly visible from the road and are one of the last remaining orchards in the area. The historic place includes the property and the various buildings.

Values

Established in 1912, Peterson Farm is valued for its historic and cultural significance within the community, particularly for its association with the Peterson family and as an enduring symbol of the integral role orchards played in the early history of economic and social development in Salmon Arm.



City of Salmon Arm photo



ty of Salmon Arm photo

Peterson Farm is important for its historic and continued ownership and operation by members of the Peterson family. The land was originally given to Ed Peterson in 1912 as an in-kind payment for the work he and his partners, Erik Anderson (Wessman), Anton Swanberg and Ed's brother Ivor Peterson, did to clear and develop 40 acres of farmland for Sam Greenwood. It is significant that 5540 – 35 Street NE and the three parcels to the north that were given to Ed Peterson and his partners in payment are still primarily in their original 10 acre form.

Ed and the Peterson family continued to make notable contributions to the development of the community throughout its history, forming first the Peterson Brothers Co-operative Association, then incorporating into Peterson Brothers (Salmon Arm) Limited. The family was involved in important projects throughout Salmon Arm, including developing farmland, cutting the logs for the Canoe Community Hall foundation, installing the original 30 Street NE (Broadview) water line, cutting railway ties for the CPR, constructing logging roads on Fly Hills, and excavating for the construction of the South Canoe Dam and various schools in Salmon Arm. In addition to their commercial enterprises, the Peterson family is also significant for their involvement with various organizations, including the Okanagan Historical Society, the Joint Water Board, the Salmon Arm Museum and Heritage Association, the Photography Club, the Salmar Community Association and the Salmon Arm Farmers' Exchange.

The site on which Peterson Farm is located is also significant for being one of the largest orchards in the area at one point in time, historically encompassing up to 150 acres of active orchards for many years, growing apples, pears, cherries, peaches and apricots. The location of the farm on the bench lands is important, as this area has proved throughout history to be some of the best orchard lands in the area. The somewhat unique position of these lands within the context of the Salmon Arm area (i.e. situated on a bench away from low-lying areas near the lake's edge and the surrounding hills and

Mt.lda) create a comparatively warm microclimate that supports the growing of fruits. These ideal climatic characteristics proved to be an important feature of the site, as it fared better than most other orchards in the area during the deep freeze of 1949-1950.

It is significant that Peterson Farm is still owned, occupied and operated by the grandson of Ed Peterson, Allan Peterson and his wife Laura, who live in the homestead, the original log structure of which has since been covered by new materials. Peterson Farm received its Century Farm Award on September 8, 2012.

Character Defining Elements

Key elements that define the heritage character of Peterson Farm include:

Site:

- Parcel is in its original 10 acre form
- · Contains some of the orchards that were developed by the Peterson family in its early history
- Location next to 35 Street NE (Peterson Road)
- Location on the Broadview Bench Lands, which are ideally suited for orchards due to the microclimate
- Association with the Peterson family
- Received its Century Farm Award

Buildings:

- · Simple gable form of the original homestead intact
- Use of accessory buildings to support the orchard and other components of the Peterson family business

Ball House 1651 2 Avenue NE Salmon Arm, B.C. Circa 1910 Description

Heart's Haven or the Ball House is a distinctive, one-and-a-half storey Craftsmanstyle bungalow facing Okanagan Avenue NE in the Upland Estates subdivision of Salmon Arm. The house is distinctive for its generous mature gardens and verandah on three facades of its main floor.



Photo Maureen Shaff

Values

The Ball House is valued primarily for its aesthetic, historic, and social values. It is an excellent example of a Craftsman-influenced, Edwardian bungalow design found throughout the province. Inspired by the Arts and Crafts movement, construction called for wood products readily available in the Shuswap region. These modest construction materials form a sophisticated and coherent whole. The Ball House is valued for the quantity of exterior material remaining, including bevel siding, wood trim, wood doors, windows, and an extensive three-sided verandah with sloping floors.

The house is historically valued for being the residence of Maud and William Ball and for its association with a 10-acre orchard or "fruit ranch." From 1905 to 1912 local land speculators were busy acquiring and subdividing properties and advertising to a national market. The Ball family purchased their land at the height of this economic boom from W.F. (Frank) Buchan in 1910. The sale included a partially built house, a democrat buggy, stump puller, haul seeder, cultivator, hoe, raker, sleigh and several shovels. The total price was \$3,700.

With hired help, William Ball finished the home. Lumber was purchased from J. Kernaghan Lumber Co. Ltd. and Brayden-Johnston Sawmill Co. at Salmon Arm West. The Balls named their home "Heart's Haven," carving the name into cement block at the entrance to the home. The house remained in the family until 1977.

William Ball immersed himself in community life. He sat on City Council for a number of years and was involved in the Salmon Arm Co-operative Creamery Association and the Salmon Arm Farmers' Exchange Packing House. He built the "Ball Block" on the corner of Palmer St. and Alexander Avenue, leasing it to several tenants at different times including Ruth, Warren and Carroll's (feed, furniture and undertaking), Tom Middleton's Tavern Inn, Sugars Greenwood Hardware, and the Red Cross Association.

Socially valued, the bungalow form and generous garden were typical of homes for the well-to-do middle class in towns across the province. The house has enduring social value as an anchor for the subdivision that surrounds it and for its current public use as a licensed bed and breakfast.

Character Defining Elements

Site:

- Mature plantings with shade trees oriented to take advantage of passive summer cooling principles
- Generous yards around the house
- Views to the lake beyond
- Portions of original circular driveway
- Curved sidewalk from the front of the house to the kitchen porch.

Buildings:

- · One-and-one half storey Craftsman influenced bungalow design
- Low hip-roofed form with shallower-pitched section over verandahs

- Verandah surrounds the south and west facades, and half of the east facade of the house
- Verandah details include bevel-sided low walls; original cladded (or is it clad posts) posts, mouldings, curved cased support beams, and tongue-and-groove soffits
- · Original and replicated bevel wall cladding
- Original glazing in kitchen, dining room and bathroom windows
- Wood shingles on front and back dormers





Photo credit: Salmon Arm Museum & Heritage Association

AC Taylor, Kamloops

circa 1914-1924

Pictured is Emile Buttett (sp) in the bottom picture lower right hand corner

Next Steps

As part of Salmon Arm's creation of its community Heritage Register, an historical context and thematic framework were developed with community input as part of this process. The context and themes can be used as tools or a framework to assist in ongoing initiatives for heritage conservation. These documents are values-based, community owned, flexible documents, and can change as Salmon Arm continues its exploration and documentation of its heritage through the Heritage Register and other heritage programs.

The following are steps that can be taken by the City of Salmon Arm and the local community to continue with heritage initiatives.

Continue with additional phases of the Heritage Register in order to capture the full range of the community's resources.

Consult with local heritage groups and societies. This provides additional input into the conservation process and ensures that the values of the wider community are being met.

Raise awareness of local heritage resources as an ongoing activity to foster a sense of stewardship. This should be done through the support of the wider community as well as key people and heritage organizations.

Continue to educate the community about the Heritage Register as an important community planning tool, what it can accomplish, and what it does not do - limit the ability of an owner to change for develop a property. This initiative may also help bring on-side those property owners who chose not to be included in the first stage of the register.

Continue to add to the list of heritage places, using a values-based process and a broad definition of heritage.

Other initiatives for the City to consider include:

- Continue to implement the City's Heritage Strategic Plan
- Encourage the Columbia-Shuswap Regional District to undertake heritage planning activities and potentially a Heritage Register
- Promote ongoing interpretation and commemoration activities
- Provide advice on development which might affect heritage places
- Provide local history and geographical information
- Provide advice on funding for heritage conservation
- Promote the value of owning a heritage-listed property
- Enforce the provisions of the amended OCPs and any planning processes adopted which concern heritage conservation

- Prepare an interactive website featuring heritage places
- Ensure that interpretive programs provide memorable educational and recreational experiences that will help the public understand the meaning and relevance of the region's heritage resources, and foster a sense of stewardship
- Promote the creation of comprehensive interpretive plans with full community input to serve as the backbone of interpretive and educational program planning and direction
- Investigate and implement opportunities for the interpretation, commemoration and celebration of significant associations between people and place
- Create heritage walking and driving tours throughout the region
- Continue community outreach and education with regard to heritage

Interpretation can be used as a way of conserving an historic place through an understanding of the historic values. Interpretation is a way of commemorating heritage values and fostering community pride, tourism and business opportunities. Interpretation presents intangible heritage values, such as memories, associations, events and stories not covered in the treatment of physical aspects of historic resources.

Where conservation of the physical fabric is not feasible, where heritage values are intangible, or where heritage fabric is missing, a program of recording, commemoration and interpretation should be implemented as a way of preserving and presenting the tangible and intangible heritage values of the place. Sites that are not listed on the Heritage Register can still be interpreted and commemorated, furthering the heritage goals of the community, such as increased tourism, greater public understanding and interest in heritage conservation matters.

The Heritage Legacy Fund of British Columbia offers a potential source of funding for the interpretation of the City's heritage resources.

Appendix A

Compiled results from values workshop breakout session 1.

Missing from the themes

- · Arts and culture
- Other specific cultures, such as the Finns, Chinese, Japanese
- The role of education and health in the evolution of Salmon Arm

Identified community heritage values

Values related to the theme enduring First Nations presence

- · importance of their lands, both economically and environmentally
- foundation of community history
- · cultural diversity
- · spiritual philosophy regarding land management
- traditional wisdom
- they were here first
- honour and knowledge
- it is important that this value/story is told, guided and directed from First Nations leadership
- · a central reality to the story of the region
- Salmon Arm understood as being in Shuswap territory by First Nations leadership
- raises questions of politics and healing
- appreciation for our older (pre-contact) history

Values related to the theme bounteous natural setting

- setting draws everyone here, it is a major attraction
- important views
- places like this are few and far between
- migratory routes and hub on a global scale, eg. salmon, birds (note this converges with the idea of transportation hub)
- attachment to the natural landscape means a stronger sense of place and less transience (a mixed history for Salmon Arm)
- · climate, a mild northern climate with moisture
- includes the 'working' forest
- climate
- local geology and evidence of its processes
- confluence of ecologies seen in the area's diverse biogeoclimatic zones
- our potential for sustainability with regard to food
- reminders of our physical environment through iconic landscape features such as Bastion Mountain and Mount Ida
- pure environment, the air, water, soil
- a very beautiful place
- the natural setting has been and is the economic resource base of the region
- active, outdoor lifestyle
- appreciation for the natural landscape

Values related to the theme transportation node

- major contributor to Salmon Arm's regional profile
- community growth was spawned by the railroad and Trans Canada Highway
- transportation critical to the growth of the town
- · created an economic hub
- · connectivity to other places
- community as a key migratory route
- the coming of the railroad was the catalyst to opening up settlement
- a migration and meeting point (convergence)
- the city's regional role and importance on Shuswap Lake
- confluence of five valleys and different cultures

Values related to the theme economic opportunity

- accounts for the current viability of the community
- explains the different economies that have shaped the town
- · diversity of economies builds resilience
- immigrants were typically granted 160 acre plots, a quarter-section
- agriculture was important the city shipped crops such as vegetables and grain
- historically it was affordable to locate here
- · economic opportunity allowed us to survive the depression because we were diverse
- we've grown gradually to reach a critical capacity now
- retail diversity was huge
- the co-op was big
- what happened?
- our opportunities stabilize the economy of our town
- variety not a one-industry town
- a 'grey' town, old money is supporting our town (eg. retirement centre)
- early economy was the foundation for the growth of the community

Values related to the theme commitment to community

- we value the re-purposing of buildings for new uses
- community's reputation for cultural dynamism is dependent on our volunteers
- the city's attention to community centres the community, helps to define our identity, builds awareness of resources
- the community binds us together
- gives us common values, goals, and an appreciation of our history
- it is one of our key strengths
- historic co-op story
- small town cohesiveness
- · 'we care' attitude
- · retirement growth interested in the history of the community
- community confidence, self-knowledge is based on past successes
- arts and culture raises community profile and attracts people to the community
- · arts and culture enriches the community culturally, socially and economically

Values related to the theme attention to heritage and history

- we're not like Nelson, Victoria or Enderby, we don't have buildings
- much of our history is on film
- we are dependent on oral history
- we are a group determined to preserve our heritage
- the loss of a few historic buildings eg. the demolition of the McGuire House was a turning point
- heritage speaks to the life of the community in that place eg. Salmon Arm Elementary School/Downtown Activity Centre
- we value places that educate the community about the past, eg. the cemetery
- preserves the past for future generations
- adds to our historical awareness
- local pride
- heritage is an educational tool
- · telling the story of our history informs the story we want to become

Appendix B

Information on community values extracted from the Salmon Arm Heritage Strategic Plan and adopted by Council

Community values: what makes Salmon Arm special?

- Setting/natural beauty
- McGuire Lake, proximity to Shuswap Lake
- Transport node; i.e. the railway, the highway, the lake, etc.
- The downtown
- The foreshore area/a natural reserve
- Patchwork of different cultures and people; i.e. the First Nations
- High density of culturally interested people in a country setting
- Settled by farmers and orchardists; which is reflected in the buildings
- Salmon Valley; still working agricultural area
- · Diversity of vegetation with great climate; very green and lush
- Success of Roots and Blues Festival, the Fall Fair and the Haney Heritage Village
- Long history of community volunteerism
- Very strong cultural events for the size of the community
- Recreational facilities, i.e. pool, arena, sport fields, McGuire Lake- hockey
- Salmar Society; a unique organization
- Functioning Downtown core; unique
- Community Spirit

What is Salmon Arm's heritage?

- Physical beauty/ 'green'
- Nature reserve
- Vibrant downtown core
- Valuing volunteerism
- Building strength in the arts/cultural community
- Artistic expression from different periods
- · Keeping waterways healthy
- Keep community spirit
- Green corridors/connections
- Sense of ownership
- Intertwining agriculture and urban
- Canoe Beach/assessable and free
- Fletcher Park/playground
- Enclaves seen in buildings and landscapes
- Neighbourhoods and town life
- Orchard houses (within newer subdivisions)
- Major green (areas) available near downtown
- Recreation facilities
- High consciousness of heritage values
- Train station
- Council receptive to community requests/needs/wants

Appendix C
Powerpoint from Values Workshop